

Ceylon Government Gazette

Published by Authority.

No. 6,243 — THURSDAY, MAY 21, 1908.

PART I.—General: Minutes, Proclamations, Appointments, and General Government Notifications. | PART III.—Provincial Administration.
 PART II.—Legal and Judicial. | PART IV.—Land Settlement.
 PART V.—Mercantile, Marine, Municipal, Local, &c.

Separate paging is given to each Part in order that it may be filed separately.

Part IV.—Land Settlement.

	PAGE	PAGE
Final Orders	627	Preliminary Notices

FINAL ORDERS.

Order under Section 4, Sub-section (1), of "The Waste Lands Ordinances of 1897, 1899, 1900, and 1903," declaring Lands to be Crown Property.

In the matter of the lands commonly called or known as Hikgahahena, Bokolahena, situate in the village of Miella, in the Kandaboda pattu of the Matara District, in the Southern Province, and of "The Waste Lands Ordinances of 1897, 1899, 1900, and 1903."

WHEREAS in pursuance of section 1 of the said Ordinances it was duly notified on April 12, 1906, that if no claim to the lands commonly called or known as Hikgahahena, Bokolahena, situate in the village of Miella in the Kandaboda pattu of the Matara District, in the Southern Province, containing in extent 3 acres 2 roods and 36 perches, and shown as lots 72d and 72f in preliminary plan No. 174 and in the annexed certified tracings therefrom, was made to Walter Ernest Wait, Special Officer appointed under section 28 of the said Ordinances, within the period of three months from the date specified in such notice, such lands would be deemed the property of the Crown, and dealt with on account of the Crown (*vide* Notice No. 2,402):

And whereas (1) Seyadu Alia Markar Segu Slemma Lebbe Marikar, (2) Segu Meera Lebbe Slemma Lebbe, and (3) Ismail Lebbe Markar Adam Bawa, all of Miella, made claim thereto; and whereas the said claimants have withdrawn their claims to the said lands, I, Walter Ernest Wait, Special Officer appointed under section 28 of the said Ordinances, under and by virtue of the powers vested in me in that behalf by section 4 of the said Ordinances, do hereby on March 16, 1908, order and declare under section 4, sub-section (1), of the said Ordinances, that the said lands, as more fully described herein below, are the property of the Crown.

Description of the Lands referred to.

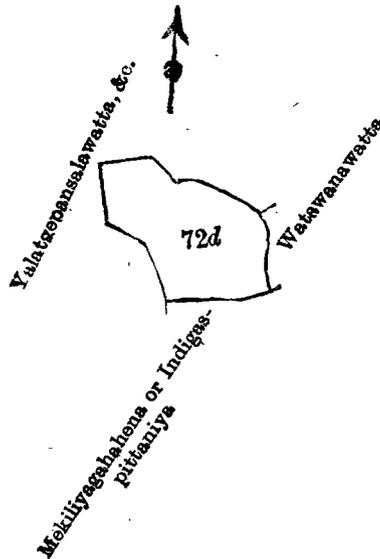
The following lots situated in the village Miella, in the Kandaboda pattu of the Matara District, in the Southern Province, as described in the annexed certified tracings:—

I.

Preliminary plan 174.

Lot.	Name of Land.	Extent.		
		A.	R.	P.
72d	Hikgahahena	2	3	8

and bounded as follows: on the north by Yalatgepansalawatta, &c., claimed by S. Terunnanse; on the east by Watawanawatta claimed by G. P. Kiri Appu and others; on the south by Mekiliyagahahena or Indigaspitaniya sold by the Crown under the Waste Lands Ordinances to Ismail Lebbe Markar Adama Bawa and another; and on the west by Yalatgepansalawatta, &c., claimed by S. Terunnanse.



Scale of 8 Chains to an Inch.

Situation : Miella village in Kandaboda pattuwa.
Preliminary plan 174.

Lot.	Name of Land.	Extent. A. R. P.
72d ..	Hikgahahena ..	2 3 8

Field sheet O ²⁰ 23—31

Surveyor-General's Office,
Colombo, February 11, 1908.

J. B. M. RIDOUT,
for Surveyor-General.

II.

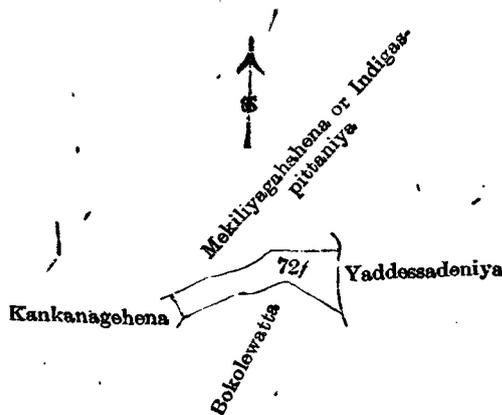
Preliminary plan 174.

Lot.	Name of Land.	Extent. A. R. P.
72f ...	Bokolahena ..	0 3 28

and bounded as follows : on the north by Mekiliyagahahena or Indigaspittaniya sold by the Crown under the Waste Lands Ordinances to Ismail Lebbe Markar Adam Bawa and another ; on the east by Yaddessadeniya claimed by Y. Don Sidoris and others ; on the south by Bokolewatta claimed by M. L. Abdul and others ; and on the west by Kankanagehena claimed by Mira Lebbe Abdul.

March 16, 1908.

W. E. WAIT,
Special Officer.



Scale of 8 Chains to an Inch.

Situation : Miella village in Kandaboda pattuwa.
Preliminary plan 174.

Lot.	Name of Land.	Extent. A. R. P.
72f ..	Bokolahena ..	0 3 28

Field sheet O ²⁰ 23—31

Surveyor-General's Office,
Colombo, February 11, 1908.
Matara S. O. 1,457

J. B. M. RIDOUT,
for Surveyor-General.

Order under Section 4, Sub-section (1), of "The Waste Lands Ordinances of 1897, 1899, 1900, and 1903," declaring Lands to be Crown Property:

In the matter of the lands commonly called or known as Mahahena, Mahahenewatta, and Baduwattakoratuwa, situate in the village of Miella, in the Kandaboda pattu of the Matara District, in the Southern Province, and of "The Waste Lands Ordinances of 1897, 1899, 1900, and 1903."

WHEREAS in pursuance of section 1 of the said Ordinances it was duly notified on April 12, 1906, that if no claim to the lands commonly called or known as Mahahena, Mahahenewatta, and Baduwattakoratuwa, situate in the village of Miella, in the Kandaboda pattu of the Matara District, in the Southern Province, containing in extent 6 acres 1 rood and 2 perches, shown as lots 74, 74e, 74a in preliminary plan No. 174 and in the annexed certified tracings therefrom, was made to Walter Ernest Wait, Special Officer appointed under section 28 of the said Ordinances, within the period of three months from the date specified in such notice, such lands would be deemed the property of the Crown, and dealt with on account of the Crown (*vide* Notice No. 2,402):

And whereas (1) Seyadu Alia Markar Segu Slema Lebbe Markar, (2) Segu Meera Lebbe Slema Lebbe, and (3) Ismail Lebbe Markar Adam Bawa made claim thereto, and whereas the said claimants have withdrawn their claims to the said lands, I, Walter Ernest Wait, Special Officer appointed under section 28 of the said Ordinances, under and by virtue of the powers vested in me in that behalf by section 4 of the said Ordinances, do hereby on March 16, 1908, order and declare under section 4, sub-section (1), of the said Ordinances, that the said lands, as more fully described herein below, are the property of the Crown.

Description of the Lands referred to.

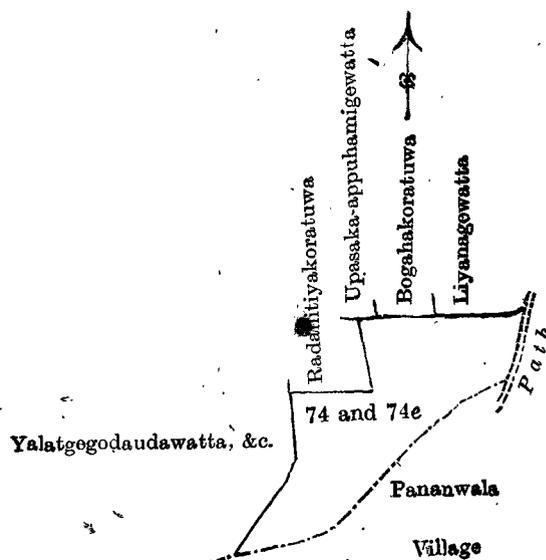
The following lots situated in the village of Miella, in the Kandaboda pattu of the Matara District, in the Southern Province, as described in the annexed certified tracings:—

I.

Preliminary plan 174.

Lot.	Name of Land.	Extent.		
		A.	R.	P.
74 ..	Mahahena ..	4	3	4
74e ..	Mahahenewatta ..	0	1	26
		5	0	30

and bounded as follows: on the north by Radahitiyakoratuwa belonging to Ismail Lebbe Marikar Adam Bawa and another, Upasaka Appuhamigewatta belonging to Seyado Ali Markar Segu Slema Lebbe Markar. Bogahakoratuwa, belonging to ditto, Liyanagewatta belonging to ditto; on the east by a path, the village limit of Panawela; on the south by the village limit of Panawela; on the west by Yalatgedaudawatta, &c., claimed by G. Matheshamy and others.



Scale of 8 Chains to an Inch.

Situation: Miella village in Kandaboda pattuwa.

Preliminary plan 174.

Lot.	Name of Land.	Extent.		
		A.	R.	P.
74 ..	Mahahena ..	4	3	4
74e ..	Mahahenewatta ..	0	1	26
		5	0	30

II.

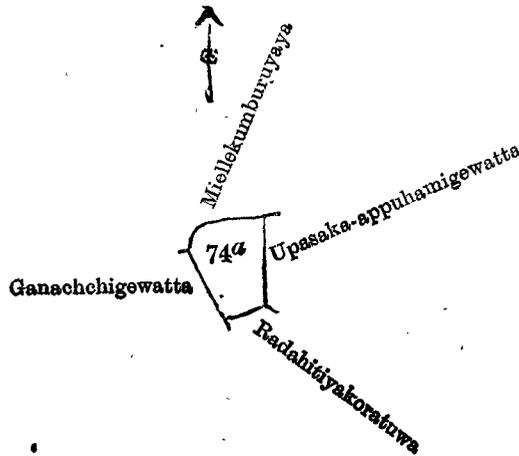
Preliminary plan 174.

Lot.	Name of Land.	Extent. A. R. P.
74a	Baduwattakoratuwa	1 0 12

and bounded as follows: on the north by Miellekumburuyaya claimed by Don David Dahanayaka; on the east by Upasaka Appuhamigewatta belonging to Seyadu Alia Marikar Segu Slema Lebbe Marikar; on the south by Radahitiyakoratuwa belonging to Ismail Lebbe Marikar Adam Bawa and another; on the west by Ganachchigewatta claimed by G. Matheshamy and another, Miellekumburuyaya claimed by Don David Dahanayaka and another.

March 16, 1908.

W. E. WAIT,
Special Officer.



Scale of 8 Chains to an Inch.

Situation: Miella village in Kandaboda pattuwa.

Preliminary plan 174.

Lot.	Name of Land.	Extent. A. R. P.
74a	Baduwattakoratuwa	1 0 12

Field sheet O 20
23-31

Surveyor-General's Office,
Colombo, February 11, 1908.
Matara S. O. 1,458

J. B. M. RIDOUT,
for Surveyor-General.

**Order under Section 4, Sub-section (1), of "The Waste Lands Ordinances of 1897, 1899, 1900, and 1903,"
admitting Land to be Private Property.**

In the matter of the land commonly called or known as Dodangahahena, situate in the village of Miella, in the Kandaboda pattu of the Matara District, in the Southern Province, and of "The Waste Lands Ordinances of 1897, 1899, 1900, and 1903."

WHEREAS in pursuance of section 1 of the said Ordinances it was duly notified on April 12, 1906, that if no claim to the land commonly called or known as Dodangahahena, situate in the village of Miella, in the Kandaboda pattu of the Matara District, in the Southern Province, containing in extent 1 acre 1 rood and 23 perches, and shown as lot 4a in preliminary plan No. 174 and in the annexed certified tracing therefrom, was made to Walter Ernest Wait, Special Officer appointed under section 28 of the said Ordinances, within the period of three months from the date specified in such notice, such land would be deemed the property of Crown, and dealt with on account of the Crown (*vide* Notice No. 2,402):

And whereas (1) Segu Meera Lebbe Slema Lebbe of Miella, (2) Seyado Alia Marikar Segu Slema Lebbe Marikar of Miella, made claim thereto, and I, Walter Ernest Wait, Special Officer appointed under section 28 of the said Ordinances, made due inquiry into such claim; and whereas the said 2nd claimant has withdrawn his claim to the said land; I, with the consent of His Excellency the Governor, do hereby admit the claim of the said 1st claimant to the said land, as more fully described herein below, under section 4, sub-section (1), of the said Ordinances.

Description of the Land referred to.

The following lot situated in the village Miella, in the Kandaboda pattu of the Matara District, in the Southern Province, as described in the annexed certified tracing :

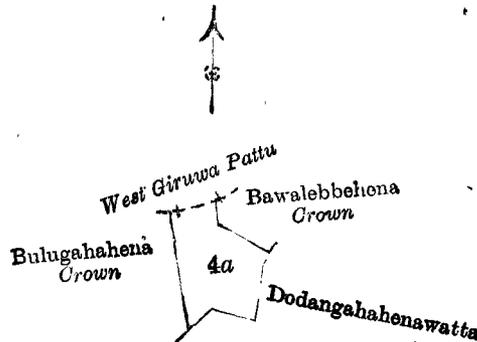
Preliminary plan 174.

Lot.	Name of Land.	Extent.	
		A.	R. P.
4a	Dodangahahena	1	1 23

and bounded as follows : on the north by the limit of the West Giruwa pattu ; on the east by Bawalebbehena belonging to the Crown, Dodangahahenewatta claimed by Don David Dahanayaka and others ; on the south by Dodangahahenewatta claimed by Don David Dahanayaka and others ; and on the west by Bulugahahena belonging to the Crown.

March 16, 1908.

W. E. WATT,
Special Officer



Scale of 8 Chains to an Inch.

Situation : Miella village in Kandaboda pattu.

Preliminary plan 174.

Lot.	Name of Land.	Extent.	
		A.	R. P.
4a	Dodangahahena	1	1 23

Field sheet O 23—31

Surveyor-General's Office,
Colombo, February 11, 1908.

Matara S. O. 1,459

J. B. M. RIDOUT,
for Surveyor-General.

Order under Section 4, Sub-section (1), of "The Waste Lands Ordinances of 1897, 1899, 1900, and 1903."

In the matter of the lands commonly called or known as Dangahakankanangehena, Dangahahena, and Kankanangehena, situate in the village of Miella, in the Kandaboda pattu of the Matara District, in the Southern Province, and of "The Waste Lands Ordinances of 1897, 1899, 1900, and 1903."

WHEREAS in pursuance of section 1 of the said Ordinances it was duly declared and notified on April 12, 1906, that if no claim to the lands commonly called or known as Dangahakankanangehena, Dangahahena, and Kankanangehena, situate in the village of Miella, in the Kandaboda pattu of the Matara District, in the Southern Province, containing in extent 4 acres and 10 perches, and shown as lots 72, 72b, and 72c in preliminary plan No. 174, was made to Walter Ernest Wait, Special Officer appointed under section 28 of the said Ordinances, within the period of three months from the date specified in the said notice, such lands would be deemed the property of the Crown, and dealt with on account of the Crown (*vide* Notice No. 2,402) :

And whereas (1) Seyadu Alia Marikar Segu Slema Lebbe Markar, (2) Segu Meera Lebbe Slema Lebbe, and (3) Ismail Lebbe Markar Adam Bawa made claim thereto, and I, Walter Ernest Wait, Special Officer appointed under section 28 of the said Ordinances, made due inquiry into such claim ; and whereas the said 2nd and 3rd claimants have withdrawn their claims to the said lands ; and whereas I and the said 1st claimant, with consent of His Excellency the Governor, came to an agreement in writing concerning the said land, under section 4, sub-section (1), of the said Ordinances, whereby it was ordered, in pursuance of the agreement afore-mentioned, that the said 1st claimant, Seyadu Alia Marikar Segu Slema Lebbe Markar, should pay to the said Special Officer a sum of Thirty Rupees and Fifty cents (Rs. 30.50) as purchase amount for the said lands, and whereas the said first claimant, Seyadu Alia Marikar Segu Slema Lebbe Markar, has paid the amount as agreed upon, and the said 1st claimant, along with Meera Lebbe Abdu, is hereby declared to be the purchasers of the said lands, as more fully described herein below.

Description of the Lands referred to.

The following lots situated in the village of Miella, in the Kandaboda pattu of the Matara District, in the Southern Province, as described in the annexed certified tracings :—

I.

Preliminary plan 174.

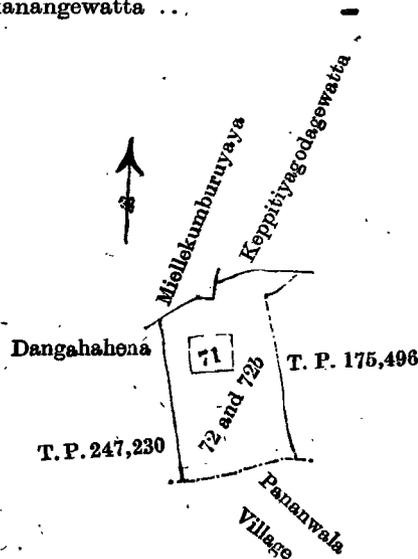
Lot.	Name of Land.	Extent.		
		A.	R.	P.
72 ..	Dangahakankanagehena ..	3	2	14
72b ..	Dangahahena ..	0	1	6
		<u>3</u>	<u>3</u>	<u>20</u>

and bounded as follows : on the north by Miellekumburuyaya claimed by Don David Dahanayaka and others, Keppitiyagodagewatta claimed by I. Don Siyadoris and others ; on the east by T. P. 175,496 ; on the south by the village limit of Pananwala ; on the west by Dangahahena granted at half-improved value to Mira Lebbe Abdu and others (T. P. 247,230).

NOTE.—The following lot lying within the above boundaries is excluded from this order, and its extent of 37 perches is not included in the acreage of 3 acres 3 roods and 20 perches given above.

Preliminary plan 174.

Lot.	Name of Land.	Extent.		
		A.	R.	P.
71 ..	Kankanangewatta ..	0	0	37



Scale of 8 Chains to an Inch.

Situation : Miella village in Kandaboda pattu.

Preliminary plan 174.

Lot.	Name of Land.	Extent.		
		A.	R.	P.
72 ..	Dangahakankanagehena ..	3	2	14
72b ..	Dangahahena ..	0	1	6
		<u>3</u>	<u>3</u>	<u>20</u>

Lot excluded.

71 ..	Kankanangewatta ..	0	0	37
-------	--------------------	---	---	----

Field sheet O 20
23—31

Surveyor-General's Office,
Colombo, February 11, 1908.

J. B. M. RIDOUT,
for Surveyor-General.

II.

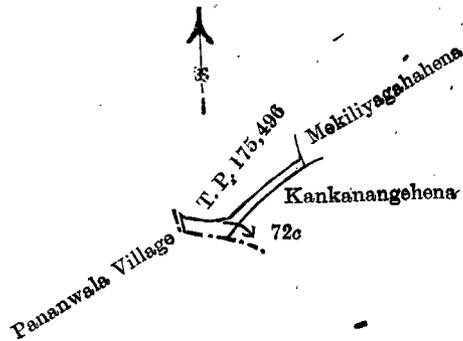
Preliminary plan 174.

Lot.	Name of Land.	Extent.		
		A.	R.	P.
72c ..	Kankanangehena ..	0	0	30

and bounded as follows : on the north by T. P. 175,496 ; on the east by Mekiliyagahahena, &c., sold by the Crown under the Waste Lands Ordinances to Ismail Lebbe Marikar Adam Bawa and another, Kankanangehena claimed by M. L. Abdul ; on the south and west by the village limit of Pananwala.

W. E. WAIT,
Special Officer.

March 16, 1908.



Scale of 8 Chains to an Inch.

Situation : Miella village in Kandaboda pattuwa.

Preliminary plan 174.

Lot.	Name of Land.	Extent.	
		A.	R. P.
72c	Kankanangehena	0	0 30

Field sheet O ²⁰_{23—31}

Surveyor-General's Office,
Colombo, February 11, 1908.
Matara S. O. 1,460

J. B. M. RIDOUT,
for Surveyor-General.

Order under Section 4, Sub-section (1), of "The Waste Lands Ordinances of 1897, 1899, 1900, and 1903," admitting Lands to be Private Property.

In the matter of the land commonly called or known as Radahitiyakoratuwa, situate in the village of Miella, in the Kandaboda pattu of the Matara District, in the Southern Province, and of "The Waste Lands Ordinances of 1897, 1899, 1900, and 1903."

WHEREAS in pursuance of section 1 of the said Ordinances it was duly notified on April 12, 1906, that if no claim to the land commonly called or known as Radahitiyakoratuwa, situate in the village of Miella, in the Kandaboda pattu of the Matara District, in the Southern Province, containing in extent 1 acre and 20 perches, and shown as lot 74d in preliminary plan No. 174 and in the annexed certified tracing therefrom, was made to Walter Ernest Wait, Special Officer appointed under section 28 of the said Ordinances, within the period of three months from the date specified in such notice, such land would be deemed the property of Crown, and dealt with on account of the Crown (*vide* Notice No. 2,402) :

And whereas (1) Seyado Alia Markar Segu Slemma Lebbe Markar, (2) Segu Meera Lebbe Slemma Lebbe, and (3) Ismail Lebbe Markar Adam Bawa, all of Miella, made claim thereto, and I, Walter Ernest Wait, Special Officer appointed under section 28 of the said Ordinances, made due inquiry into such claim; and whereas the said 2nd claimant has withdrawn his claim to the said land; I, with the consent of His Excellency the Governor, do hereby admit the claim of the said 1st and 3rd claimants to the said land, as more fully described herein below, under section 4, sub-section 1, of the said Ordinances.

Description of the Land referred to.

The following lot situated in the village of Miella, in the Kandaboda pattu of the Matara District, in the Southern Province, as described in the annexed certified tracing :

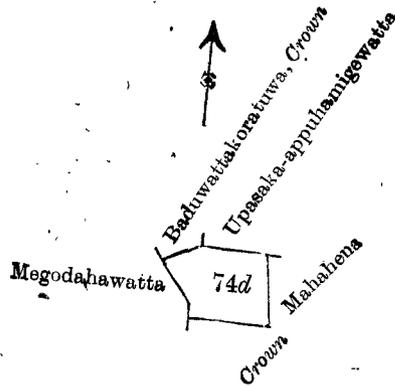
Preliminary plan 174.

Lot.	Name of Land.	Extent.	
		A.	R. P.
74d	Radahitiyakoratuwa	1	0 20

and bounded as follows : on the north by Baduwattekoratuwa belonging to the Crown, Upasaka Appuhamigewatta belonging to Seyado Alia Markar Segu Slemma Lebbe Markar; on the east and south by Mahahena belonging to the Crown; and on the west by Megodahawatta claimed by M. Abdu and others.

March 16, 1908.

W. E. WAIT,
Special Officer.



Scale of 8 Chains to an Inch.

Situation : Miella, village in Kandaboda pattu.

Preliminary plan 174.

Lot.	Name of Land.	Extent.
		A. R. P.
74d ..	Radahitiyakoratuwa ..	1 0 20

Field sheet O ²⁰
23—31

Surveyor-General's Office,
Colombo, February 11, 1908.
Matara S. O. 1,461

J. B. M. RIDOUT,
for Surveyor-General.

Order under Section 4, Sub-section (1), of "The Waste Lands Ordinances of 1897, 1899, 1900, and 1903."

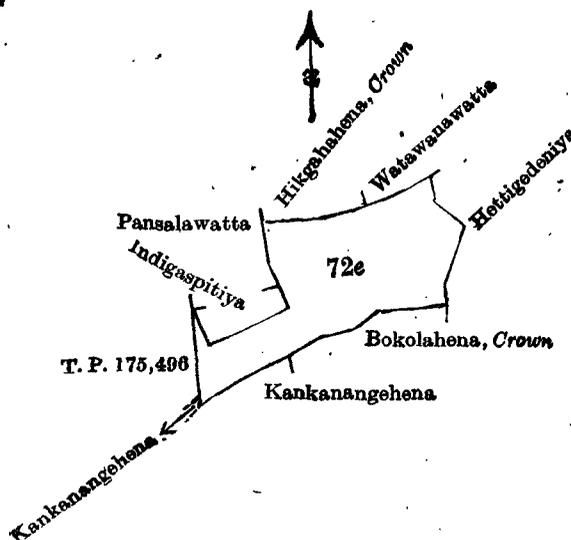
In the matter of the land commonly called or known as Mekiliyagahahena *alias* Indigaspittaniya, situate in the village of Miella, in the Kandaboda pattuwa of the Matara District, in the Southern Province, and of "The Waste Lands Ordinances of 1897, 1899, 1900, and 1903."

WHEREAS in pursuance of section 1 of the said Ordinances it was duly declared and notified on April 12, 1906, that if no claim to the land commonly called or known as Mekiliyagahahena *alias* Indigaspittaniya, situate in the village of Miella, in the Kandaboda pattu of the Matara District, in the Southern Province, containing in extent 4 acres 1 rood and 27 perches, and shown as lot 72e in preliminary plan No. 174, was made to Walter Ernest Wait, Special Officer appointed under section 28 of the said Ordinances, within the period of three months from the date specified in the said notice, such land would be deemed the property of the Crown, and dealt with on account of the Crown (*vide* Notice No. 2,402) :

And whereas (1) Seyado Alia Markar Segu Slema Lebbe Markar, (2) Segu Meera Lebbe Slema Lebbe, (3) Ismail Lebbe Markar Adam Bawa, all of Miella, made claim thereto, and I, Walter Ernest Wait, Special Officer appointed under section 28 of the said Ordinances, made due inquiry into such claim ; and whereas the said 2nd claimant has withdrawn his claim to the said land ; and whereas I and the said 1st and 3rd claimants, with consent of His Excellency the Governor, came to an agreement in writing concerning the said land, under section 4, sub-section (1), of the said Ordinances ; whereby it was ordered, in pursuance of the agreement aforementioned, that the said 1st and 3rd claimants should pay to the Special Officer a sum of Thirty-four Rupees (Rs. 34), as purchase amount for the said land ; and whereas the said 1st and 3rd claimants have duly paid the said amount agreed upon, the said 1st and 3rd claimants are hereby declared to be purchasers of the said land commonly called or known as Mekiliyagahahena *alias* Indigaspittaniya, situate in the village of Miella, in the Kandaboda pattu of the Matara District, in the Southern Province, containing in extent 4 acres 1 rood and 27 perches, shown as lot 72e in preliminary plan No. 174 and in the annexed certified tracing therefrom, and bounded as follows ; on the north by Higgahahena belonging to the Crown, Watawanawatta claimed by G. P. Kiriappu ; on the east by Hettigedeniya claimed by Y. Don Siadoris and others ; on the south by Bokolahena belonging to the Crown, Kankanangehena claimed by Mira Lebbe Abdul ; and on the west by Kankanangehena belonging to Seyado Alia Markar Segu Slema Lebbe Markar, T.P. 175,496, Indigaspitiya claimed by A. S. S. Levvai and others, Pansalawatta claimed by Somana Terunnanse.

March 16, 1908.

W. E. WAIT,
Special Officer.



Scale of 8 Chains to an Inch.

Situation: Miella village in Kandaboda pattuwa.

Preliminary plan 174.

Lot.	Name of Land.	Extent. A. R. P.
72e	Mekiliyagahahena alias Indigaspittaniya.	4 1 27

Field sheet O 20
23—31

Surveyor-General's Office,
Colombo, February 11, 1908.
Matara S. O. 1,462

J. B. M. RIDOUT,
for Surveyor-General.

Order under Section 4, Sub-section (1), of "The Waste Lands Ordinances of 1897, 1899, 1900, and 1903."

In the matter of the land commonly called or known as Diyanewattehena, situate in the village of Miella, in the Kandaboda pattu of the Matara District, in the Southern Province, and of "The Waste Lands Ordinances of 1897, 1899, 1900, and 1903."

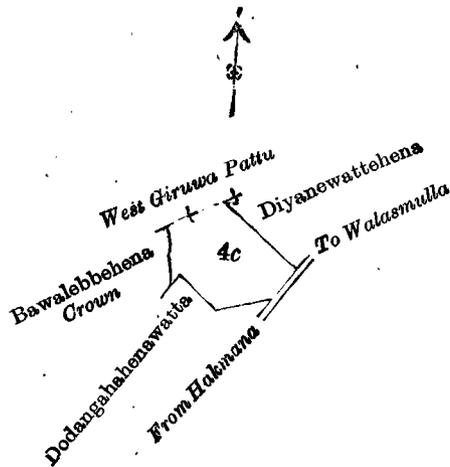
WHEREAS in pursuance of section 1 of the said Ordinances it was duly declared and notified on April 12, 1906, that if no claim to the land commonly called or known as Diyanewattehena, situate in the village of Miella, in the Kandaboda pattu of the Matara District, in the Southern Province, containing in extent 1 acre 1 rood and 38 perches, and shown as lot 4c in preliminary plan No. 174, was made to Walter Ernest Wait, Special Officer appointed under section 28 of the said Ordinances, within the period of three months from the date specified in the said notice, such land would be deemed the property of the Crown, and dealt with on account of the Crown (*vide* Notice 2,402):

And whereas (1) Seyado Alia Marikar Segu Slemma Lebbe Marikar of Miella, (2) Segu Meera Lebbe Slemma Lebbe of Miella made claim thereto, and I, Walter Ernest Wait, Special Officer appointed under section 28 of the said Ordinances, made due inquiry into such claim; and whereas the said 2nd claimant has withdrawn his claim to the said land; and whereas I and the said 1st claimant, with consent of His Excellency the Governor, came to an agreement in writing concerning the said land, under section 4, sub-section (1), of the said Ordinances; whereby it was ordered, in pursuance of the agreement afore-mentioned, that the said 1st claimant should pay to the Special Officer, a sum of Twenty-two Rupees and Fifty Cents (Rs. 22-50), as purchase amount for the said land, and whereas the said amount has been duly paid, the said 1st claimant, Seyado Alia Marikar Segu Slemma Lebbe Marikar, along with Omaru Lebbe Marikar Mohammado Casim, are hereby declared to be the purchasers of the said land commonly called or known as Diyanewattehena, situate in the village of Miella, in the Kandaboda pattu of the Matara District, in the Southern Province, containing in extent 1 acre 1 rood and 38 perches, shown as lot 4c in preliminary plan 174 and in the annexed certified tracing therefrom, and bounded as follows: on the north by the limit of Giruwa pattu; on the east by Diyanewattehena claimed by S. A. Marikar and others, the high road from Walasmulla to Hakmana; on the south by Dodangahahenewatta claimed by Don David Dahanayaka and others; and on the west by Buwalebbehena belonging to the Crown.

March 16, 1908.

W. E. WAIT,
Special Officer.

D 2



Scale of 8 Chains to an Inch.

Situation : Miella village in Kandaboda pattuwa.

Preliminary plan 174.

Lot.	Name of Land.	Extent. A. R. P.
4c	Diyaneuwattehena	1 1 38

Field sheet O ²⁰
23—31

Surveyor-General's Office,
Colombo, February 11, 1908.

Matara S. O. 1,463

J. B. M. RIDOUT,
for Surveyor-General.

Order under Section 4, Sub-section (1), of "The Waste Lands Ordinances of 1897, 1899, 1900, and 1903," admitting Lands to be Private Property.

In the matter of the lands commonly called or known as Upasaka Appuhamigewatta, Bogahakoratuwa, Liyanagewatta, situate in the village of Miella, in the Kandaboda pattu of the Matara District, in the Southern Province, and of "The Waste Lands Ordinances of 1897, 1899, 1900, and 1903."

WHEREAS in pursuance of section 1 of the said Ordinances it was duly notified on April 12, 1906, that if no claim to the lands commonly called or known as Upasaka Appuhamigewatta, Bogahakoratuwa, Liyanagewatta, situate in the village of Miella, in the Kandaboda pattu of the Matara District, in the Southern Province, containing in extent 2 acres 2 roods and 30 perches, and shown as lots 74b, 74c, 74f in preliminary plan No. 174 and in the annexed certified tracings therefrom, was made to Walter Ernest Wait, Special Officer appointed under section 28 of the said Ordinances, within the period of three months from the date specified in such notice, such lands would be deemed the property of Crown, and dealt with on account of the Crown (*vide* Notice No. 2,402) :

And whereas (1) Seyadu Alia Markar Segu Slemma Lebbe Markar, (2) Segu Meera Lebbe Slemma Lebbe, (3) Ismail Lebbe Markar Adam Bawa, all of Miella, made claim thereto, and I, Walter Ernest Wait, Special Officer appointed under section 28 of the said Ordinances, made due inquiry into such claim; and whereas the said 2nd and 3rd claimants have withdrawn their claims to the said land, I, with the consent of His Excellency the Governor, do hereby admit the claim of the said 1st claimant to the said lands, as more fully described herein below, under section 4, sub-section (1), of the said Ordinances.

Description of the Lands referred to.

The following lots situated in the village Miella, in the Kandaboda pattu of the Matara District, in the Southern Province, as described in the annexed certified tracings :—

Preliminary plan 174.

Lot.	Name of Land.	Extent. A. R. P.
74b	Upasaka Appuhamigewatta	1 1 14

and bounded as follows : on the north by Miellakumburuyaya claimed by Don David Dahanayaka and others ; on the east by Bogahakoratuwa belonging to Seyadu Alia Markar Segu Slemma Lebbe Markar ; on the south by Mahahena belonging to the Crown, Radahitikoratuwa belonging to Ismail Lebbe Markar Adam Bawa and another ; and on the west by Baduwattakoratuwa belonging to the Crown.



Scale of 8 Chains to an Inch.

Situation : Miella village in Kandaboda pattuwa.

Preliminary plan 174.

Lot.	Name of Land.	Extent. A. R. P.
74b ..	Upasaka Appuhamigewatta ..	1 1 14

Field sheet O ²⁰ 23—31

Surveyor-General's Office,
Colombo, February 11, 1908.

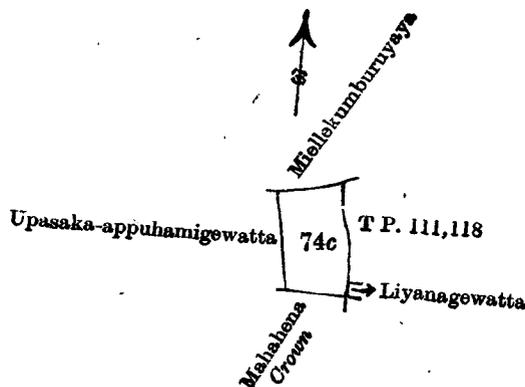
J. B. M. RIDOUT,
for Surveyor-General.

II.

Preliminary plan 174.

Lot.	Name of Land.	Extent. A. R. P.
74c ..	Bogahakoratuwa ..	1 0 24

and bounded as follows : on the north by Miellakumburuyaya claimed by Don David Dahanayaka and others, T. P. 111,118, Liyanagewatta belonging to Seyadu Alia Markar Segu Slema Lebbe Markar ; on the south by Mahahena belonging to the Crown ; and on the west by Upasaka Appuhamigewatta belonging to Seyadu Alia Markar Segu Slema Lebbe Markar.



Scale of 8 Chains to an Inch.

Situation : Miella village in Kandaboda pattu.

Preliminary plan 174.

Lot.	Name of Land.	Extent. A. R. P.
74c ..	Bogahakoratuwa ..	1 0 24

Field sheet O ²⁰ 23—31

Surveyor-General's Office,
Colombo, February 11, 1908.

J. B. M. RIDOUT,
for Surveyor-General.

III.

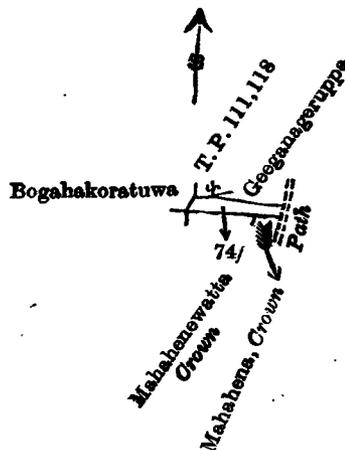
Preliminary plan 174.

Lot.	Name of Land.	Extent. A. B. P.
74f ..	Liyanagewatta ..	0 0 32

and bounded as follows : on the north by T. P. 111, 118, Geegonageruppa claimed by A. S. S. Levvai and others ; on the east by a path ; on the south by Mahahena belonging to the Crown, Mahahenawatta belonging to the Crown ; and on the west by Bogahakoratuwa belonging to Seyadu Alia Markar Segu Slema Lebbe Markar.

March 16, 1908.

W. E. WAIT,
Special Officer.



Scale of 8 Chains to an Inch.

Situation : Miella village in Kandaboda pattu.

Preliminary plan 174.

Lot.	Name of Land.	Extent. A. B. P.
74 f ..	Liyanagewatta ..	0 0 32

Field sheet O 20
23—31

Surveyor-General's Office,
Colombo February 11, 1908.
Matara S. O. 1,464

J. B. M. RIVOUT,
for Surveyor-General.

Order under Section 4, Sub-section (1), of "The Waste Lands Ordinances of 1897, 1899, 1900, and 1903," declaring Lands to be Crown Property.

In the matter of the lands commonly called or known as Bulugahahena, Bawalebbehena, situate in the village of Miella, in the Kandaboda pattu of the Matara District, in the Southern Province, and of "The Waste Lands Ordinances of 1897, 1899, 1900, and 1903."

WHEREAS in pursuance of section 1 of the said Ordinances it was duly notified on April 12, 1906, that if no claim to the lands commonly called or known as Bulugahahena, Bawalebbehena, situate in the village of Miella, in the Kandaboda pattu of the Matara District, in the Southern Province containing in extent 2 acres and 7 perches, and shown as lots 4 and 4b in preliminary plan No. 174 and in the annexed certified tracing therefrom, was made to Walter Ernest Wait, Special Officer appointed under section 28 of the said Ordinances, within the period of three months from the date specified in such notice, such lands would be deemed the property of the Crown, and dealt with on account of the Crown (*vide* Notice No. 2,402) :

And whereas (1) Seyadu Alia Markar Segu Slema Lebbe Markar of Miella, (2) Segu Meera Lebbe Slema Lebbe of Miella, made claim thereto, and whereas the said claimants have withdrawn their claims to the said lands, I, Walter Ernest Wait, Special Officer appointed under section 28 of the said Ordinances, under and by virtue of the powers vested in me in that behalf by section 4 of the said Ordinances, do hereby on March 16, 1908, order and declare under section 4, sub-section (1), of the said Ordinances, that the said lands, as more fully described herein below, are the property of the Crown.

Description of the Lands referred to.

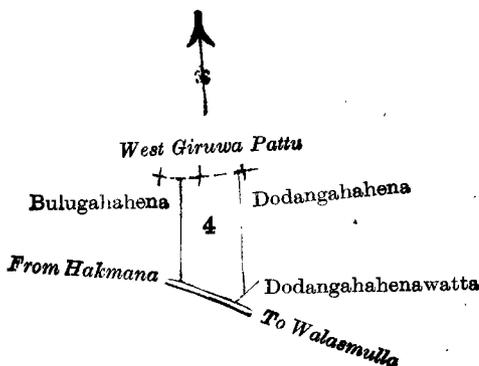
The following lots situated in the village of Miella, in the Kandaboda pattu of the Matara District, in the Southern Province, as described in the annexed certified tracings :—

I.

Preliminary plan 174.

Lot.	Name of Land.	Extent.		
		A.	R.	P.
4	Bulugahahena	1	1	0

and bounded as follows : on the north by the limit of the West Giruwa pattu; on the east by Dodangahahena belonging to Segu Meera Lebbe Slema Lebbe, Dodangahahenewatta claimed by Don David Dahanayaka; on the south by the high road from Walasmulla to Hakmana; and on the west by Bulugahahena claimed by M. Mahadali Lebbe.



Scale of 8 Chains to an Inch.

Situation : Miella village in Kandaboda pattuwa.

Preliminary plan 174.

Lot.	Name of Land.	Extent.		
		A.	R.	P.
4	Bulugahahena	1	1	0

Field sheet O 20
23—31

Surveyor-General's Office,
Colombo, February 11, 1908.

J. B. M. RIDOUT,
for Surveyor-General.

II.

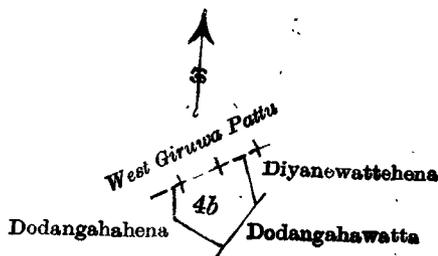
Preliminary plan 174.

Lot.	Name of Land.	Extent.		
		A.	R.	P.
4b	Bawalebbehena	0	3	7

and bounded as follows : on the north by the limit of the West Giruwa pattu; on the east by Diyanawattchena sold by Crown under the Waste Lands Ordinances to Seydo Alia Markar Segu Slemma Lebbe Markar and another, Dodangahawatta claimed by Don David Dahanayaka and others; on the south and west by Dodangahahena belonging to Segu Mira Lebbe Slema Lebbe.

March 16, 1908.

W. E. WAIT,
Special Officer.



Scale of 8 Chains to an Inch.

Situation : Miella village in Kandaboda pattuwa.

Preliminary plan 174.

Lot.	Name of Land.	Extent.		
		A.	R.	P.
4b	Bawalebbehena	0	3	7

Field sheet O 20
23—31

Surveyor-General's Office,
Colombo, February 11, 1908.
Matara S. O. 1,465

J. B. M. RIDOUT,
for Surveyor-General.

Order under Section 4, Sub-section (1), of "The Waste Lands Ordinances of 1897, 1899, 1900, and 1903."

In the matter of the land commonly called or known as Ihalakumbureiswetiya, situate in the village of Wattegedera, in the Katugampola Meda Pattu Korale East of the Katugampola hatpattu of the Kurunegala District, in the North-Western Province, and of "The Waste Lands Ordinances of 1897, 1899, 1900, and 1903."

WHEREAS in pursuance of section 1 of the said Ordinances it was duly declared and notified on June 7, 1907, that if no claim to the land commonly called or known as Ihalakumbureiswetiya, situate in the village of Wattegedera, in the Katugampola Meda Pattu Korale East of the Katugampola hatpattu of the Kurunegala District, in the North-Western Province, containing in extent 1 acre, and shown as lot 20 in preliminary plan No. 217, was made to Walter Ernest Wait, Special Officer appointed under section 28 of the said Ordinances, within the period of three months from the date specified in the said notice, such land would be deemed the property of the Crown, and dealt with on account of the Crown (*vide* Notice No. 2,749) :

And whereas Wasalamudiyanselage Bandara Mahatmaya of Wattegedera made claim thereto, and I, Walter Ernest Wait, Special Officer appointed under section 28 of the said Ordinances, made due inquiry into such claim; and whereas I and the said claimant came to an agreement in writing concerning the said land, under section 4, sub-section (1), of the said Ordinances; whereby it was ordered, in pursuance of the agreement afore-mentioned, that the said claimant should pay to the Settlement Officer a sum of Fifteen Rupees (Rs. 15) as purchase amount for the said land on or before March 31, 1908; and whereas the said claimant has duly paid the said amount agreed upon by the due date, the said claimant is hereby declared to be the purchaser of the said land, as more fully described herein below.

Description of the Land referred to.

The following lot situated in the village of Wattegedera, in the Katugampola Meda Pattu Korale East of the Katugampola hatpattu of the Kurunegala District, in the North-Western Province, as described in the annexed certified tracing :—

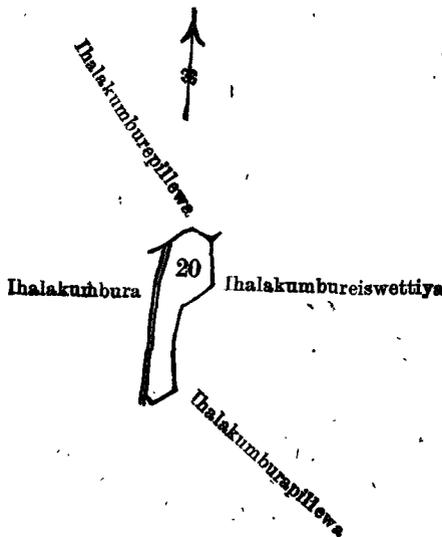
Preliminary plan 217.

Lot.	Name of Land.	Extent.		
		A.	R.	P.
20	Ihalakumbureiswetiya	1	0	0

and bounded as follows : on the north by Ihalakumburepillewa claimed by Jayasinha-arachchilage Migel Appu hamy; on the east by Ihalakumbureiswetiya claimed by Wasala Mudiyanseleage Bandara; on the south by Ihalakumburepillewa claimed by Wasala Mudiyanseleage Bandara; on the west by Ihalakumbura claimed by Wasala Mudiyanseleage Bandara.

April 14, 1908.

W. E. WAIT,
Special Officer.



Scale of 8 Chains to an Inch.

Situation : Wattegedera village in Katugampola Meda Pattu Korale East.

Preliminary plan 217.

Lot.	Name of Land.	Extent.		
		A.	R.	P.
20	Ihalakumbureiswetiya	1	0	0

Field sheet I 18¹⁸—26

Surveyor-General's Office,
Colombo, March 16, 1907.
Kurunegala S. O. 72

C. MEADEN,
for Surveyor-General.

**Order under Section 4, Sub-section (1), of "The Waste Lands Ordinances of 1897, 1899, 1900, and 1903,"
declaring Lands to be Crown Property.**

In the matter of the lands commonly called or known as Hiriwalehenyaya, Atuwahanenyaya, and Kahatagahahena, situate in the village of Elapahala, in the Yagam pattu of the Central Pitigal korale of the Chilaw District, in the North-Western Province, and of "The Waste Lands Ordinances of 1897, 1899, 1900, and 1903."

WHEREAS in pursuance of section 1 of the said Ordinances it was duly notified on February 16, 1906, that if no claim to the lands commonly called or known as Hiriwalehenyaya, Atuwahanenyaya, and Kahatagahahena, situate in the village of Elapahala, in the Yagam pattu of the Central Pitigal korale of the Chilaw District, in the North-Western Province, containing in extent 410 acres 2 roods and 11 perches, and shown as lots 2 and 10 in preliminary plan No. 75 and in the annexed certified tracing therefrom, was made to Howard Orme Fox, Special Officer appointed under section 28 of the said Ordinances, within the period of three months from the date specified in such notice, such lands would be deemed the property of the Crown, and dealt with on account of the Crown (*vide* Notice No. 2,365) :

And whereas (1) J. Peter Fernando of Chilaw, (2) Ranarumage Mitiya, (3) Rankiranpedige Wattuwar (4) Ranarumage Kiriya, (5) Getayadurayalage Petta, and (6) J. P. Silva of Chilaw made claim thereto; and whereas the said claimants have withdrawn their claims to the said lands, I, Howard Orme Fox, Special Officer, appointed under section 28 of the said Ordinances, under and by virtue of the powers vested in me in that behalf by section 4 of the said Ordinances, do hereby on March 20, 1908, order and declare under section 4, sub-section (1), of the said Ordinances, that the said lands, as more fully described herein below, are the property of the Crown.

Description of the Lands referred to.

The following lots situated in the village of Elapahala, in the Yagam pattu of the Central Pitigal korale of the Chilaw District, in the North-Western Province, as described in the annexed certified tracing :—

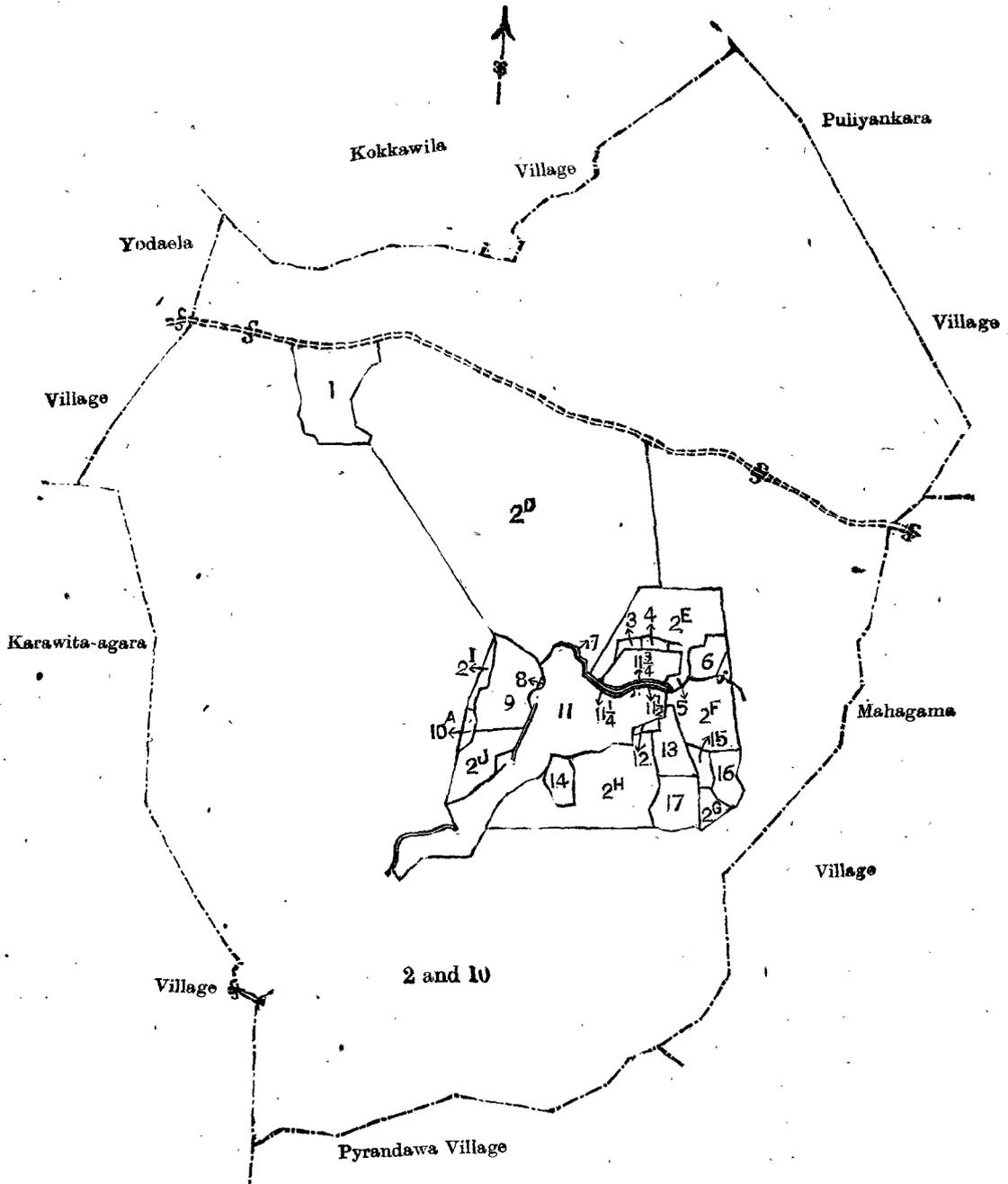
Lot.	Name of Land.	Extent.		
		A.	R.	P.
2	Hiriwalehenyaya, Atuwahanenyaya	408	3	6
10	Kahatagahahena	1	3	5
		410	2	11

and bounded as follows : on the north by the village limit of Kokkawila ; on the east by the village limit of Piliyankara, the village limit of Mahagama ; on the south by the village limit of Pyrandawa ; on the west by the village limit of Karawita-agara, the village limit of Yoda-ela.

NOTE.—The following lots lying within the above boundaries are excluded from this order, and their aggregate acreage of 102 acres 2 roods and 39 perches is not included in the acreage of 410 acres 2 roods and 11 perches given above.

Lot.	Name of Land.	Extent.		
		A.	R.	P.
1	Kahatagahawatta	5	0	17
2d	Hiriwalyaya	50	1	12
2e	Do.	4	2	34
2f	Kongasyaya	3	2	8
2g	Do.	0	2	20
2h	Do.	8	0	39
2i	Hiriwalyaya	0	1	10
2j	Do.	2	1	20
3	Kohombagahawatta	0	1	2
4	Paragahawatta	0	1	7
5	Kajugahawatta	0	1	38
6	Mailagahawatta <i>alias</i> Kongahawatta	1	0	22
7	Galwalakumbura	0	0	9
8	Mailagahakumbura	0	0	4
9	Ambagahawatta	3	2	28
10a	Kahatagahahena	0	1	9
11	Galwalakumbura (P. P. 1,380/P 635), Kumbukgahakumbura (P. P. 1,380/N 635), Mailagahakumbura (P. P. 1,380/N 681), Elapahalawewa (P. P. 1,380/7,250), Kohombagahawatta (P. P. 1,687/Y 707), Kongahawatta (P. P. 1,687/Z 707), Kongahawatta (P. P. 1,687/A 708), Ehalagahawatta (P. P. 1,687/B 708), Beligahawatta (P. P. 1,687/C 708), Siyambalagahawatta (P. P. 1,687/D 708)	14	2	14
11 $\frac{1}{2}$	Ehalagahawatta	0	0	10
11 $\frac{2}{3}$	Siyambalagahawatta	0	0	9
11 $\frac{3}{4}$	Kohombagahawatta	0	0	13
12	Siyambalagahawatta	0	0	29
13	Millagahawatta	1	2	9
14	Talgahawatta	0	3	25
15	Daminegahahena	0	2	8
16	Ketakelagahawatta	1	1	3
17	Kahatagahawatta	2	0	0
		102	2	39

H. O. Fox,
Special Officer.



Scale of 16 Chains to an Inch.

Situation : Elapahala village in Central Pitigal korale of Chilaw District, North-Western Province.

Preliminary plan 75.

Lot.	Name of Land.	Extent.	
		A.	R. P.
2	Hiriwalehenyaya, Atuwanahenyaya	408	3 6
10	Kahatagahahena	1	3 5
		410	2 11

Lots excluded.

Lot.	Name of Land.	Extent.		
		A.	R.	P.
1	Kahatagahawatta	5	0	17
2d	Hiriwalyaya	50	1	12
2e	Do.	4	2	34
2f	Kongasyaya	3	2	8
2g	Do.	0	2	20
2h	Do.	8	0	39
2i	Hiriwalyaya	0	1	10
2j	Do.	2	1	20
3	Kohombagahawatta	0	1	2
4	Paragahawatta	0	1	7
5	Kajugahawatta	0	1	38
6	Mailagahawatta <i>alias</i> Kongahawatta	1	0	22
7	Galwalakumbura	0	0	9
8	Mailagahakumbura	0	0	4
9	Ambagahawatta	3	2	28
10a	Kahatagahahena	0	1	9
11	Galwalakumbura (P. P. 1,380/P 635), Kumbukgahakumbura (P. P. 1,380/N 635), Mailagahakumbura (P. P. 1,380/N 681), Elapahalawewa (P. P. 1,380/7,250), Kohombagahawatta (P. P. 1,687/Y 707), Kongahawatta (P. P. 1,687/Z 707), Kongahawatta (P. P. 1,687/A 708), Ehalagahawatta (P. P. 1,687/B 708), Beligahawatta (P. P. 1,687/C 708), Siyambalagahawatta (P. P. 1,687/D 708)	14	2	14
11½	Ehalagahawatta	0	0	10
11¾	Siyambalagahawatta	0	0	9
11¾	Kohombagahawatta	0	0	13
12	Siyambalagahawatta	0	0	29
13	Millagahawatta	1	2	9
14	Talgahawatta	0	3	25
15	Daminegahahena	0	2	8
16	Ketakelagahawatta	1	1	3
17	Kahatagahawatta	2	0	0
		102	2	39

Field sheet I₆¹¹-14 and I₇¹¹-15

Surveyor-General's Office,
Colombo, February 14, 1908.
Chilaw S. O. 18

J. B. M. RIDOUT,
for Surveyor-General.

Order under Section 4, Sub-section (1), of "The Waste Lands Ordinances of 1897, 1899, 1900, and 1903."

In the matter of the land commonly called or known as Hiriwalyaya, situate in the village of Elapahala, in the Yagam pattu of the Central Pitigal korale of the Chilaw District, in the North-Western Province, and of "The Waste Lands Ordinances of 1897, 1899, 1900, and 1903."

WHEREAS in pursuance of section 1 of the said Ordinances it was duly declared and notified on February 16, 1906, that if no claim to the land commonly called or known as Hiriwalyaya, situate in the village of Elapahala, in the Yagam pattu of the Central Pitigal korale of the Chilaw District, in the North-Western Province, containing in extent 50 acres 1 rood and 12 perches, and shown as lot 2d in preliminary plan No. 75, was made to Howard Orme Fox, Special Officer appointed under section 28 of the said Ordinances, within the period of three months from the date specified in the said notice, such land would be deemed the property of the Crown, and dealt with on account of the Crown (*vide* Notice No. 2,365):

And whereas (1) J. Peter Fernando of Chilaw, (2) Ranarumage Mitiya, (3) Rankiranpediga Wattuwa, (4) Ranarumage Kiriya, (5) Getayadurayalage Petta, and (6) J. P. Silva of Chilaw made claim thereto, and I, Howard Orme Fox, Special Officer appointed under section 28 of the said Ordinances, made due inquiry into such claim; and whereas the said 2nd, 3rd, 4th, and 5th claimants have withdrawn their claims to the said land; and whereas I and the said 1st and 6th claimants, with consent of His Excellency the Governor, came to an agreement in writing concerning the said land, under section 4, sub-section (1), of the said Ordinances:

Whereby it was ordered, in pursuance of the agreement afore-mentioned, that the said 1st claimant J. Peter Fernando, and the 6th claimant J. P. Silva, should pay to the Settlement Officer a sum of One thousand Eight hundred and Fourteen Rupees and Thirty-two Cents (Rs. 1,814.32), as purchase amount for the said land, on or before June 9, 1907, and whereas the said 1st and 6th claimants have paid the said amount agreed upon, the said 1st and 6th claimants are hereby declared to be the purchasers of the said land, as more fully described herein below.

Description of the Land referred to.

The following lot situated in the village of Elapahala, in the Yagam pattu of the Central Pitigal korale of the Chilaw District, in the North-Western Province, as described in the annexed certified tracing :—

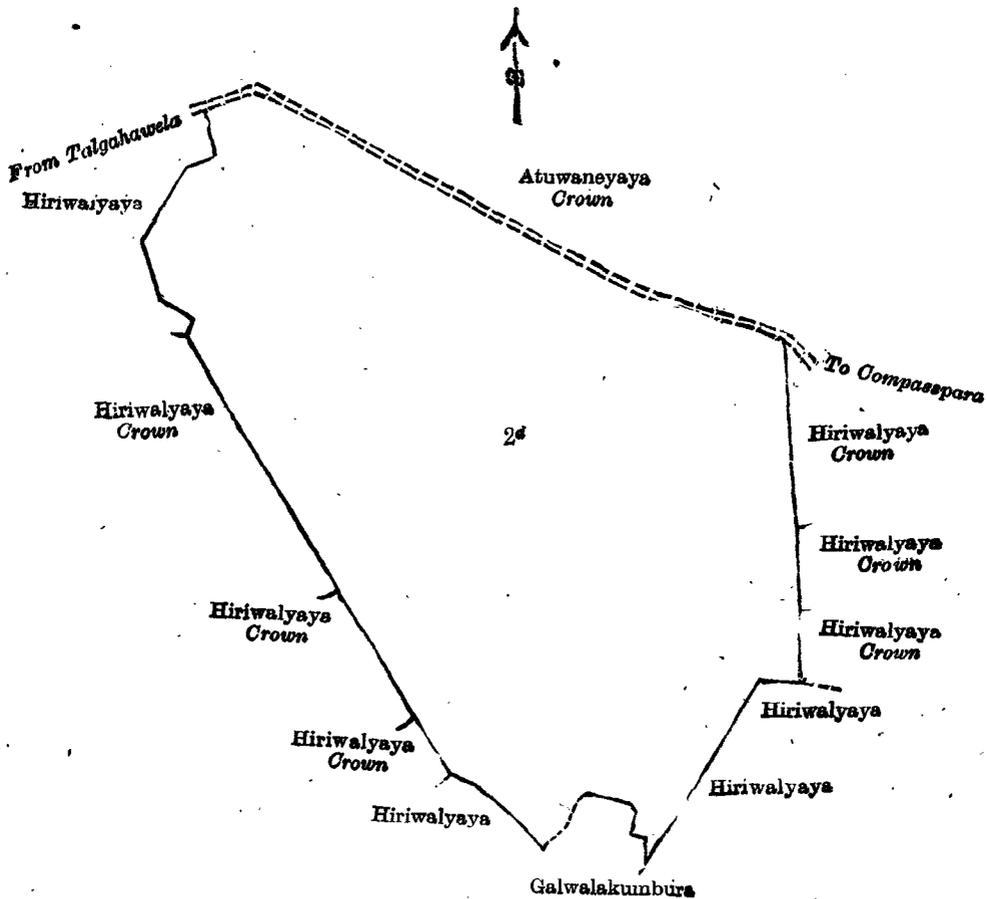
Preliminary plan 75.

Lot.	Name of Land.	Extent.	
		A.	R. P.
2d	Hiriwalyaya	50	1 12

and bounded as follows : on the north by the footpath from Talgahawela to the Compasspara ; on the east by Hiriwalyaya belonging to the Crown, Hiriwalyaya claimed by Sinhalapedige Ranarumage Mitiya and others ; on the south by Galwalakumbura claimed by Sinhalapedige Ranarumage Mitia and others, Hiriwalyaya claimed by ditto ; on the west by Hiriwalyaya belonging to the Crown, Hiriwalyaya sold by the Crown to Mr. J. P. Fernando and another.

H. O. Fox,
Special Officer.

March 20, 1908.



Scale of 8 Chains to an Inch.

Situation : Elapahala village in Central Pitigal korale of Chilaw District.

Preliminary plan 75.

Lot.	Name of Land.	Extent.	
		A.	R. P.
2d	Hiriwalyaya	50	1 12

Field sheet I ¹¹ 7-15

Surveyor-General's Office,
Colombo, February 14, 1908.
Chilaw S. O. 19

J. B. M. RIDOUT,
for Surveyor-General.

**Order under Section 4, Sub-section (1), of "The Waste Lands Ordinances of 1897, 1899, 1900, and 1903,"
declaring Land to be Crown Property.**

In the matter of the land commonly called or known as Pyrandawewewa (P. P. 1,380/7,255), situate in the village of Pyrandawa, in the Yagam pattu of the Central Pitigal korale of the Chilaw District, in the North-Western Province, and of "The Waste Lands Ordinances of 1897, 1899, 1900, and 1903."

WHEREAS in pursuance of section 1 of the said Ordinances it was duly notified on December 6, 1907, that if no claim to the land commonly called or known as Pyrandawewewa (P. P. 1,380/7,255), situate in the village of Pyrandawa, in the Yagam pattu of the Central Pitigal korale of the Chilaw District, in the North-Western Province, containing in extent 4 acres and 8 perches, and shown as lot 2a in preliminary plan No. 76 and in the annexed certified tracing therefrom, was made to John George Fraser, Special Officer appointed under section 28 of the said Ordinances, within the period of three months from the date specified in such notice, such land would be deemed the property of the Crown, and dealt with on account of the Crown (*vide* Notice No. 2,909):

And whereas (1) Nuwarapaksapedige Wattuwa, (2) Nuwarapaksapedige Buriya, (3) Rankiranpedige Hapuwa, (4) Asuramanapedige Buriya, all of Mahagama, made claim thereto; and whereas the said claimants have withdrawn their claims to the said land, I, John George Fraser, Special Officer appointed under section 28 of the said Ordinances, under and by virtue of the powers vested in me in that behalf by section 4 of the said Ordinances, do hereby on April 9, 1908, order and declare under section 4, sub-section (1), of the said Ordinances, that the said land, as more fully described herein below, is the property of the Crown.

Description of the Land referred to.

The following lot situated in the village of Pyrandawa, in the Yagam pattu of the Central Pitigal korale of the Chilaw District, in the North-Western Province, as described in the annexed certified tracing:—

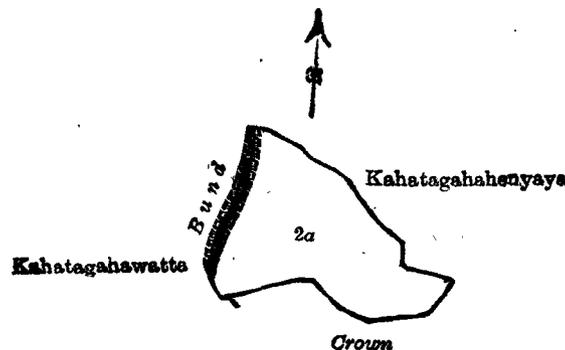
Preliminary plan 76.

Lot.	Name of Land.	Extent.		
		A.	R.	P.
2a	Payrandawewewa (P. P. 1,380/7,255)	4	0	8

and bounded as follows: on the north and east by Kahatagahahenyaya belonging to the Crown; on the south by Kahatagahahenyaya belonging to the Crown, Kahatagahawatta sold by the Crown under the Waste Lands Ordinance to Asaramana Pedige Kotuwa, Welduraya, and others; on the west by a tank bund.

April 9, 1908.

J. G. FRASER,
Special Officer.



Scale of 8 Chains to an Inch.

Situation: Pyrandawa village in Yagam pattu of Pitigal Korale Central, Chilaw District, North-Western Province.

Preliminary plan 76.

Lot.	Name of Land.	Extent.		
		A.	R.	P.
2a	Pyrandawewewa (P. P. 1,380/7,255)	4	0	8

Field sheet I ¹¹
7—15

Surveyor-General's Office,
Colombo, November 7, 1907.
Chilaw S. O. 20

J. B. M. RIDOUT,
for Surveyor-General.

**Order under Section 4, Sub-section (1), of The Waste Lands Ordinances of 1897, 1899, 1900, and 1903,"
declaring Lands to be Crown Property.**

In the matter of the lands commonly called or known as Uhanehena, Bubulegommana, Manhinna-patana, Godawatta, and Kotaheraligahadowa, situate in the village of Wattegedara, in the Passara korale of the Yatikinda division, in the Province of Uva, and of "The Waste Lands Ordinances of 1897, 1899, 1900, and 1903."

WHEREAS in pursuance of section 1 of the said Ordinances it was duly notified on December 7, 1906, that if no claim to the lands commonly called or known as Uhanehena, Bubulegommana, Manhinna-patana, Godawatta, and Kotaheraligahadowa, situate in the village of Wattegedara, in the Passara korale of the Yatikinda division, in the Province of Uva, containing in extent 11 acres and 16 perches, and shown as lots V131, 4,224, 4,223, X131, and Z131 in preliminary plan No. 1,300 and in the annexed certified tracings therefrom, was made to Howard Orme Fox, Special Officer appointed under section 28 of the said Ordinances, within the period of three months from the date specified in such notice, such lands would be deemed the property of the Crown and dealt with on account of the Crown (*vide* Notice No. 2,629):

And whereas (1) S. P. A. Avadai Appan, (2) Mana Suppiah, (3) Udakumbura Appu, (4) Udakumbura Dilisana, (5) Udakumbura Appuhamy, (6) Nekatgedara Ganeti, (7) Nekatgedara Mutu Menika, (8) Nekatgedara Kiriwante, (9) Nekatgedara Appuhamy, (10) Nekatgedara Huduhamy, (11) Nekatgedara Heen Menika, (12) Sollapperumage Pedru Fernando, (13) Sellapperumage James Fernando, (14) Nekatgedara Ahangama, (15) Mahavidanege Bastian Appu, (16) Edward Hyde Hamilton Gordon made claim thereto; and whereas the said claimants have withdrawn their claims to the said lands, I, Howard Orme Fox, Special Officer appointed under section 28 of the said Ordinances, under and by virtue of the powers vested in me in that behalf by section 4 of the said Ordinances, do hereby on March 7, 1908, order and declare under section 4, sub-section (1), of the said Ordinances, that the said lands, as more fully described herein below, are the property of the Crown.

Description of the Lands referred to.

The following lots situated in the village of Wattegedara, in the Passara korale of the Yatikinda division, in the Province of Uva, as described in the annexed certified tracings:—

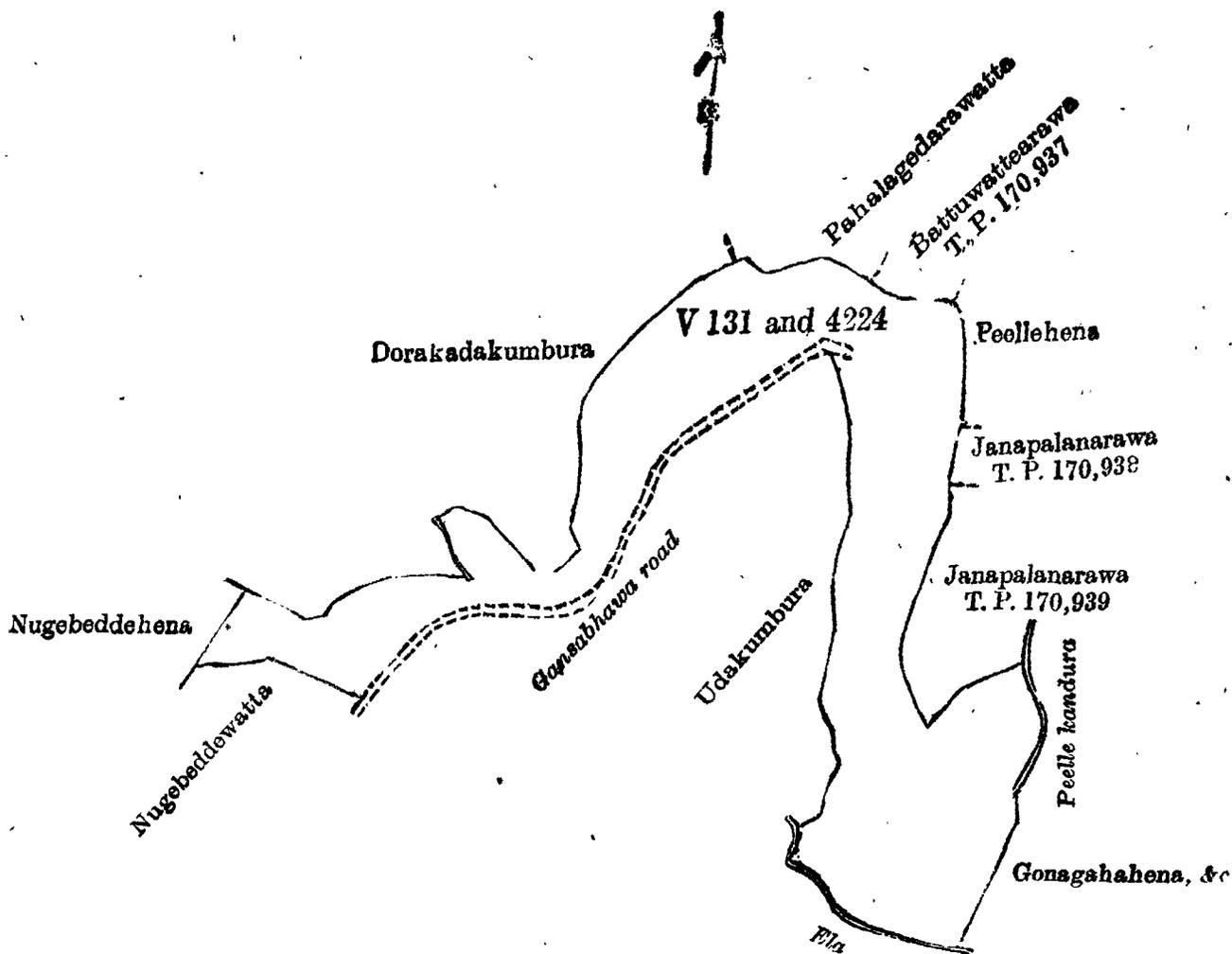
I.

Preliminary plan 1,300.

Lot.	Name of Land.	Extent.		
		A.	R.	P.
V 113	Uhanehena	3	0	7
4,224	Bubulegommana	1	1	8
		<u>4</u>	<u>1</u>	<u>15</u>

and bounded as follows: on the north by Dorakadakumbura claimed by Peduru Fernando and others, Pahalagedarawatta claimed by Pahalagedara Appu and others, Battuwattearawa (T. P. 170,937); on the east by Peellehena sold under the Waste Lands Ordinances to Captain E. H. H. Gordon, Janapalanarawa (T. P. 170,938), Janapalanarawa (T. P. 170,939), the Peellekandura, Gonagahahena, &c., sold by the Crown; on the south by an ela, Udakumbura claimed by Pansalegedara Kiri Banda and others, a Gansabhawa road, Nugebeddewatta claimed by Nekatgedara Kiriwante; and on the west by Nugebeddehena sold under the Waste Lands Ordinances to Mahavidanege Bastian Appu.

[For Tracing see page 647.]



Scale of 4 Chains to an Inch.

Situation : Wattedgedara village.

Preliminary plan 1,300.

Lot.	Name of Land.	Extent.		
		A.	R.	P.
V 113	Uhanehena	3	0	7
4,224	Bubulegommana	1	1	8
		4	1	15

Field sheets M⁸₅₀B and M⁸₅₈B

Surveyor-General's Office,
Colombo, February 11, 1907.

W. C. S. INGLIS,
for Surveyor-General.

II.

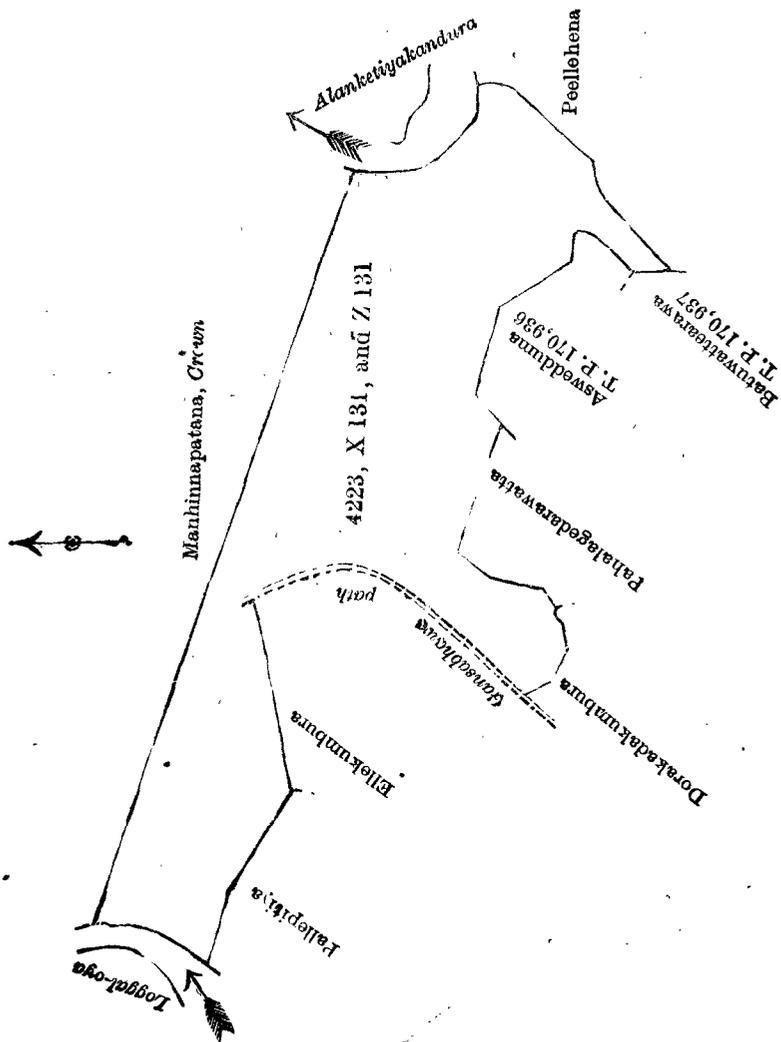
Preliminary plan 1,300.

Lot.	Name of Land.	Extent.		
		A.	R.	P.
4,223	Manhinnapatana	1	3	7
X 131	Godawatta	2	3	38
Z 131	Kotaheraligahadowa	1	3	36
		6	3	1

and bounded as follows : on the north by Manhinnapatana belonging to the Crown ; on the east by the Alan-ketiyakandura, Peellehena sold under the Waste Lands Ordinances to Captain E. H. H. Gordon ; on the south by Batuwattearawa (T. P. 170,937), Aswedduma (T. P. 170,936), Pahalagedarawatta claimed by Pahalagedara Appu and others, Dorakadakumbura claimed by Peduru Fernando and others, a Gansabhawa path, Ellekumbura claimed by Gamagedara Appu and others, Pallepitiya sold under the Waste Lands Ordinances to Nekatgedara Ganeti and others ; and on the west by the Loggal-oya.

March 7, 1908.

H. O. Fox,
Special Officer.



Scale of 4 Chains to an Inch.

Situation : Wattededara village.

Preliminary plan 1,300.

Lot.	Name of Land.			Extent.		
				A.	B.	P.
4,223	Manhinnepatana	1	3	7
X 131	Godawatta	2	3	39
Z 131	Kotaheraligahadowa	1	3	39
				<u>6</u>	<u>3</u>	<u>1</u>

Field Sheet M. 8^B 50

Surveyor-General's Office,
Colombo, February 11, 1907.

Uva, S. O. 1,161

W. C. S. INGLES,
for Surveyor-General.

Order under Section 4, Sub-Section (1), of "The Waste Lands Ordinances, 1897, 1899, 1900, and 1903."

In the matter of the land commonly called or known as Wellorawatta or Welituduwahena, situate in the village of Yatiganhulaha, in the Ambagamuwa korale of the Uda Bulatgama division of the Kandy District, in the Central Province, and of "The Waste Lands Ordinances, 1897, 1899, 1900, and 1903."

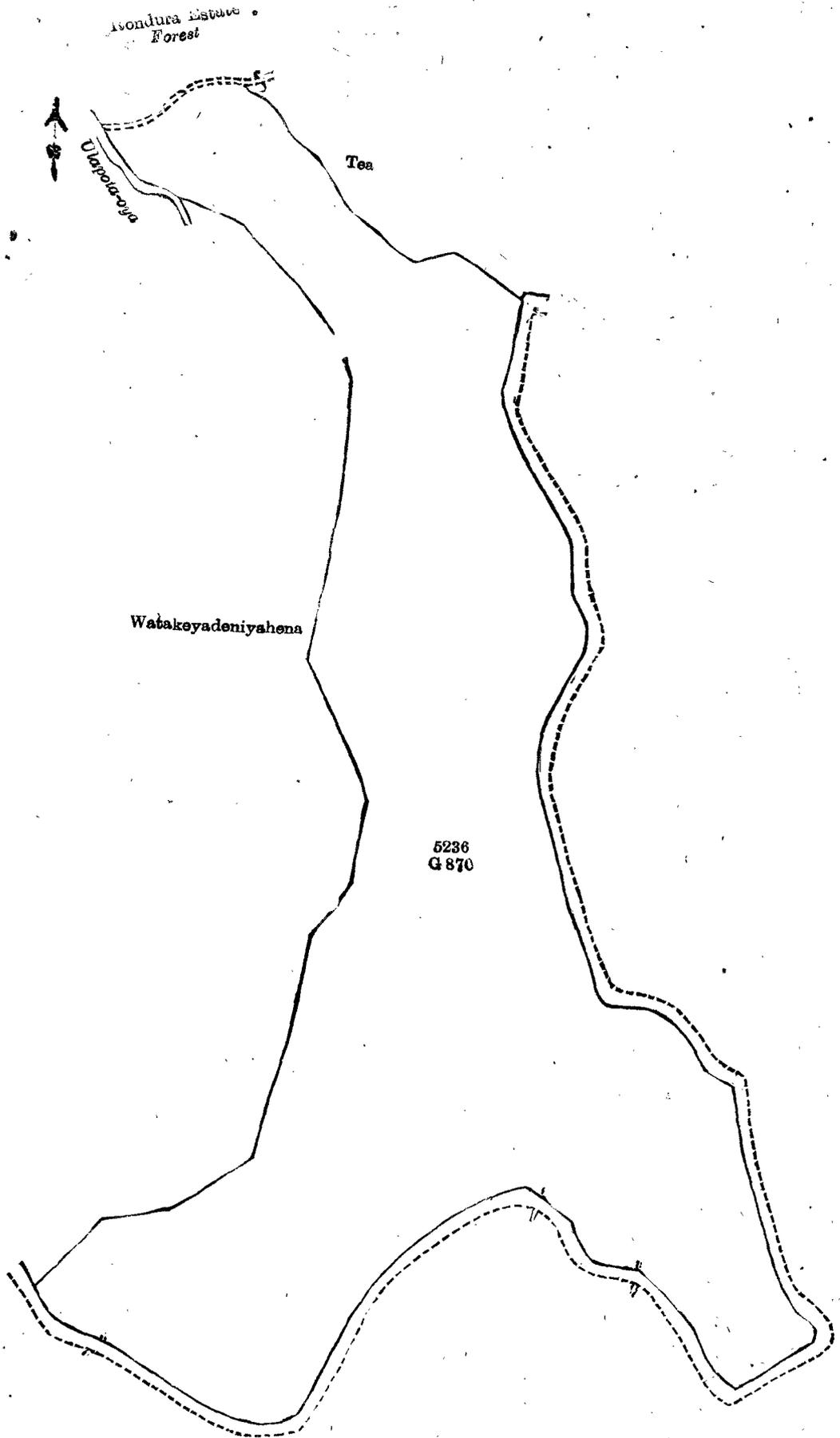
WHEREAS in pursuance of section 1 of the said Ordinances it was duly notified on August 30, 1905, that if no claim to the land commonly called or known as Wellorawatta or Welituduwahena, situate in the village of Yatiganhulaha, in the Ambagamuwa korale of the Uda Bulatgama division in the Kandy District, in the Central Province, containing in extent 24 acres 1 rood and 25 perches, and shown as lot G 870 in preliminary plan No. 5,236 as described in the annexed certified tracing therefrom, was made to the late Mr. Herbert Wace, C.M.G., Government Agent of the Central Province, within the period of three months from the date specified in such notice, such land would be deemed the property of Crown, and dealt with on account of the Crown:

And whereas John Rainier de Jersey Lovell of Weyweltalawa estate, Galboda, made claim thereto, and the late Mr. Herbert Wace, C.M.G., Government Agent of the Central Province, made due inquiry into such claim; and whereas I, John Penry Lewis, Government Agent of the Central Province, and the said claimant have, with the consent of His Excellency the Governor, come to an agreement in writing concerning the said land under section 4, sub-section (1), of the said Ordinances, whereby it was ordered, in pursuance of the agreement above-mentioned, that the said John Rainier de Jersey Lovell of Weyweltalawa estate, Galboda, should pay to the Government Agent at Kandy a sum of Four hundred and Thirty-one Rupees and Sixty Cents (Rs. 431.60) as purchase amount and consolidated fees for the said land: and whereas the said claimant has duly paid the said amount, the said claimant is hereby declared to be the purchaser of the said land commonly called or known as Wellorawatta or Welituduwahena, situate in the village of Yatiganhulaha, in Ambagamuwa korale of the Uda Bulatgama division in the Kandy District, in the Central Province, and containing in extent 24 acres 1 rood and 25 perches, and shown as lot G 870 in preliminary plan 5,236 and in the annexed certified tracing therefrom, and bounded as follows: on the north by Rondura estate forest; on the east and south by Yatiyantota road and Rondura tea estate; on the west by Wetakeiyadeniyahena claimed by Punchi Appu, Podi Sinno, and others, and Ullapota-oya.

Kandy Kachcheri,
March 27, 1908.

J. P. LEWIS,
Government Agent.

[For Tracing see page 650.]




Situation: Yatiganhulaha village in Ambagamuwa korale of Uda Bulatgama division.

Lot.	Name of Land.	Extent. A. R. P.
G 870	Wellorawatta or Welituduwahena	24 1 25

Surveyor-General's Office,
Colombo, June 29, 1905.

R. S. TEMPLETON,
for Surveyor-General.



Ceylon Government Gazette

Published by Authority.

No. 6,244 — FRIDAY, MAY 29, 1908.

PART I.—General: Minutes, Proclamations, Appointments, and General Government Notifications. | PART III.—Provincial Administration.
 PART II.—Legal and Judicial. | PART IV.—Land Settlement.
 PART V.—Mercantile, Marine, Municipal, Local, &c.

Separate paging is given to each Part in order that it may be filed separately.

Part IV.—Land Settlement.

	PAGE		PAGE
Preliminary Notices	651	Final Orders	

PRELIMINARY NOTICES.

Notice under "The Waste Lands Ordinances of 1897, 1899, 1900, and 1903."

TAKE notice that unless within three months from May 29, 1908, the persons, if any, who claim any interest in the lands hereinafter mentioned or in any one or more of such lands make claim in person or in writing to the said lands or any of them or to some interest therein to W. E. Wait, Esq., Special Officer appointed under section 28 of "The Waste Lands Ordinances, 1897, 1899, 1900, and 1903," at his office at Hill House, Mutwal, Colombo:

Such Special Officer, in pursuance of the powers vested in him by the said Ordinances, will declare by writing under his hand that the said lands or such of them, as to which no claim has been made, are the property of the Crown.

W. E. WAIT,
Special Officer.

Description of the Lands referred to.

The following lots situated in the village of Dimbulgoda, in the West Giruwa pattu of the Hambantota District, in the Southern Province, as described in the annexed certified tracings:—

I.

Preliminary plan 350.

Lot.	Name of Land.	Extent.
		A. R. P.
2 ..	Paranawattakoratuwa	1 0 5
3 ..	Korakahawela-addarahena, Korakahawela-addarawatta, Demata-attewelalebima, Halmilla-wela-addarawatta, Gilmebedda, Katuimbulgahahena, Dangahahena, Kahambiliyaya, Galkandeyaya, Digiliyawa-atmaga, Mylayaya	365 3 16
3b ..	Hikgahahena	1 3 30
5 ..	Gilmedeniya	2 1 13
6 ..	P. P. 5,802/14,029 (path reservation)	0 0 5
7 ..	Mailagahawattahena	0 0 11

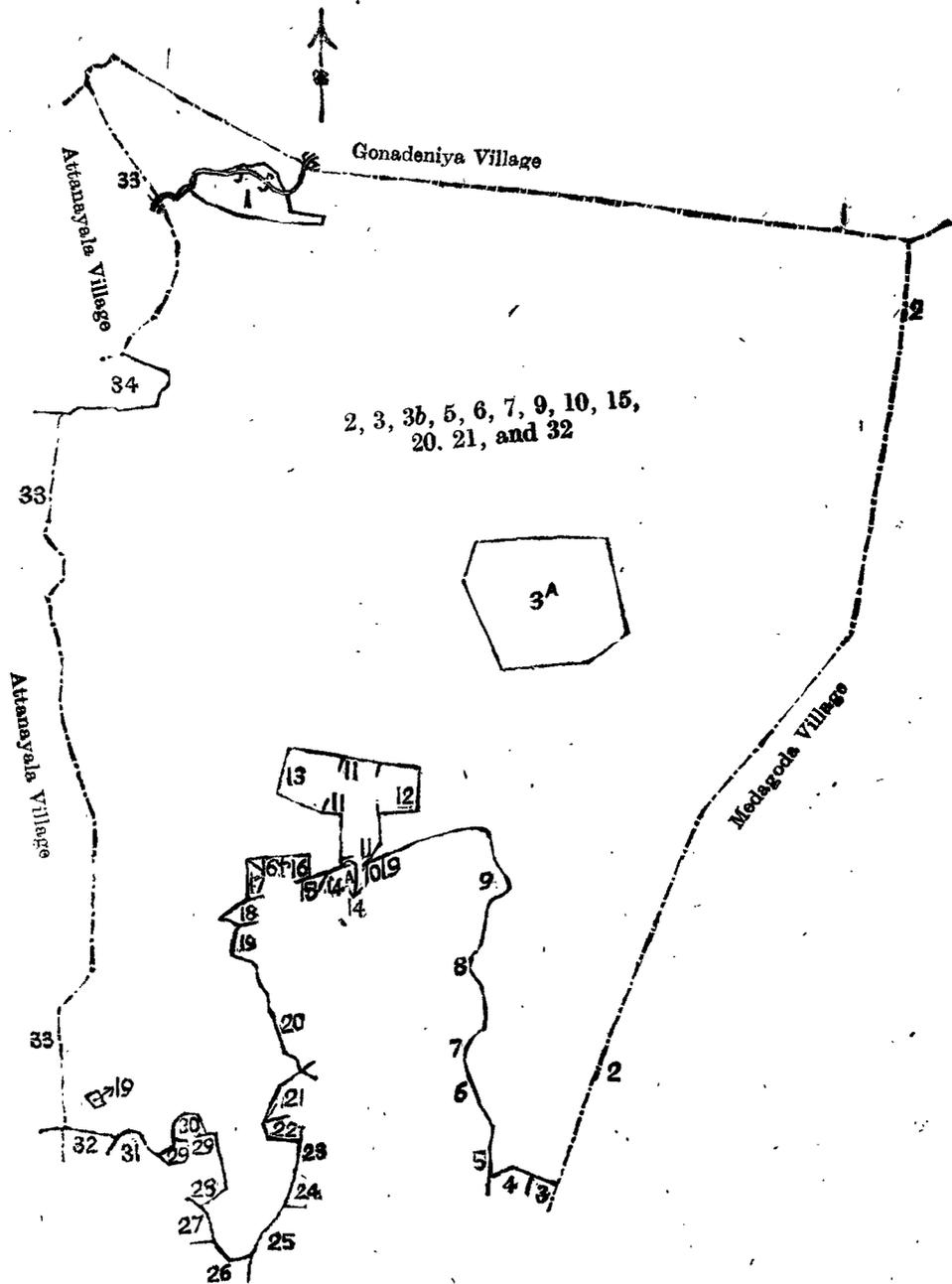
Lot.	Name of Land.	Extent.		
		A.	R.	P.
9	Manamperigewewa, <i>alias</i> Julgahakumburewewa	5	0	24
10	Gilmewewa	0	3	23
15	Medalanda	0	2	14
20	Paranawatta, Uluwattchena, Bogahawatta, Medalanda	33	1	2
21	Ehelakumburedeniya	0	1	29
32	Uluwattchena	0	1	21
		411	3	33

and bounded as follows: on the north by the village limit of Gonadeniya; on the east by the village limit of Medagoda; on the south by Lolugahawatta claimed by Singarakkarage Kaluwa and the Crown, Julgahawatta claimed by Mudaliyar E. Gunaratne and the Crown, Walambe claimed by Don Deonis Ratnatunga, Digiliyaya claimed by Mudaliyar E. Gunaratne, Pallerota claimed by Don Deonis Ratnatunga, Pitaha claimed by ditto, Julgahakumbura claimed by Don Samel Wijesekera Ekanayaka, Kudagodagewattchena claimed by the Crown, T. Ps. 204,640, 217,213 204,640, 218,321, 204,640, Punchiwewagawawatta claimed by the Crown, Kudagodagewattchena claimed by the Crown, Ehelakumbureatmaga claimed by the Crown, Elagawakoratuwa *alias* Katnimbulgahahena claimed by the Crown, T. P. 204,641, Ehelakumbureatmaga claimed by the Crown, Ehelakumbura claimed by Hettiarachchige Dingi Appuhamy, Kongahamulana claimed by Don Deonis Ratnatunga Dissanayaka, Walakadagewatta claimed by Hetige Don Bastian, Walakadagewatta claimed by Don Deonis Ratnatunga, Wilakumbura claimed by Samarawickrama Hettiachchige Don Bastian, Debaragahakumbura claimed by Don Deonis Ratnatunga, part of T. P. 54,453, Galagawawatawana claimed by Don Deonis Ratnatunga, part of T. P. 54,453, Kongahakoratuwa claimed by the Crown and by Abeywickrama Hettige Jayanhamy, Uluwattkella claimed by ditto, Uluwattkebella claimed by ditto, Uluwattkella claimed by ditto, Padapanguwa claimed by S. D. S. Weeraratne, Notary, Nagasingewatta claimed by Gamaetige Wattu Baba; on the west by the village limit of Attanayala, Korakahawala claimed by Ratanapala Terunnanse, the village limit of Attanayala.

NOTE.—The following lots lying within the above boundaries are excluded from this notice, and their aggregate acreage of 14 acres 3 roods and 33 perches is not included in the acreage of 411 acres 3 roods and 33 perches given above:—

Preliminary plan 350.				
Lot.	Name of Land.	Extent.		
		A.	R.	P.
1	Alutgodawatta	2	2	30
3a	Kahambiliyahena (T. P. 225,017)	12	0	26
19	Egodahawatta	0	0	17
		14	3	33

[I or Tracing see page 653.]



- | | | | |
|--------------------------------------|--|-------------------------------------|------------------------|
| 1 Gonadeniya Village | 11 T. P. 204,640 | 17 T. P. 204,641 | 27 T. P. 54,453 (Part) |
| 2 Medagoda Village | 12 T. P. 217,213 | 18 Ehalakumbureatmaga, <i>Crown</i> | 28 Kongahakoratuwa |
| 3 Lolugahawatta | 11 T. P. 204,640 | 19 Ehalakumbura | 29 Uluwattakella |
| 4 Julgahawatta | 13 T. P. 218,321 | 20 Kongahamulana | 30 Uluwattakella |
| 5 Wala-ambe | 11 T. P. 204,640 | 21 Walakadagewatta | 29 Uluwattakella |
| 6 Digiliyaya | 14 Punchiwewagawawatta, <i>Crown</i> | 22 Do. | 31 Padapanguwa |
| 7 Pallerota | 14a Kudagodagewattahena, <i>Crown</i> | 23 Wilakumbura | 32 Nagasingowatta |
| 8 Pitaha | 15 Ehalakumbureatmaga, <i>Crown</i> | 24 Debaragahakumbura | 33 Attanayala Village |
| 9 Julgahakumbura | 16 Elagawakoratuwa <i>alias</i> Katu-
imbulgahahena, <i>Crown</i> | 25 T. P. 54,453 (Part) | 34 Korakahawala |
| 10 Kudagodagewattahena, <i>Crown</i> | | 26 Galagawawatawana | 33 Attanayala Village |

Scale of 16 Chains to an Inch.

Situation: Dimbulgoda village in Giruwa Pattu West of Hambantota District.

Preliminary plan 350.

Lot.	Name of Land.	Extent.		
		A.	R.	P.
2 ..	Paranawattakoratuwa ..	1	0	5
3 ..	Korakahawela-addarahena, Korakahawela-addarawatta, Demata-attewelalebima, Halmillawela-addarawatta, Gilmebedda, Katuimbulgahahena, Dangahahena, Kahambiliyaya, Gal-kandeyaya, Digiliyawa-atmaga, Mylayaya ..	365	3	16
3b ..	Hikgahahena ..	1	3	30
5 ..	Gilmedeniya ..	2	1	13
6 ..	P. P. 5,802/14,029 (path reservation) ..	0	0	5
7 ..	Mailagahawattchena ..	0	0	11
9 ..	Manamperigewewa <i>alias</i> Julgahakumburewewa ..	5	0	24
10 ..	Gilmewewa ..	0	3	23
15 ..	Medalanda ..	0	2	14
20 ..	Paranawatta, Uluwattekena, Bogahawatta, Medalanda ..	33	1	2
21 ..	Ehelakumburedeniya ..	0	1	29
32 ..	Uluwattekena ..	0	1	21
		411	3	33
<i>Lots excluded.</i>				
1 ..	Alutgodawatta ..	2	2	30
3a ..	Kahambiliyahena (T. P. 225,017) ..	12	0	26
19 ..	Egodahawatta ..	0	0	17
		14	3	33

Field Sheets P ¹⁶₃₋₁₁ and P ¹⁶₄₋₁₂

Surveyor-General's Office,
Colombo, April 3, 1908.

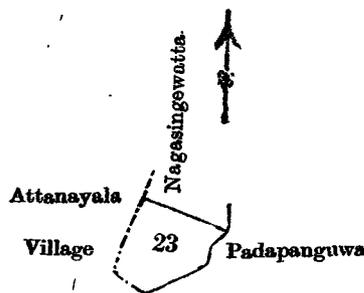
J. B. M. RIDOUT,
for Surveyor-General.

II.

Preliminary plan 350.

Lot.	Name of Land.	Extent.		
		A.	R.	P.
23 ..	Nagasingewattekella ..	1	0	13

and bounded as follows: on the north by Nagasingewatta claimed by Gamaetige Wattu Baba; on the east by Padapanguwa claimed by S. D. S. Wiraratne, Notary; on the south and west by the village limit of Attanayala.



Scale of 8 Chains to an Inch.

Situation: Dimbulgoda village in Giruwa Pattu West of Hambantota District.

Preliminary plan 350.

Lot.	Name of Land.	Extent.		
		A.	R.	P.
23 ..	Nagasingewattekella ..	1	0	13

Field Sheets P ¹⁶₃₋₁₁ & and ¹⁶₄₋₁₂

Surveyor-General's Office,
Colombo, April 3, 1908.

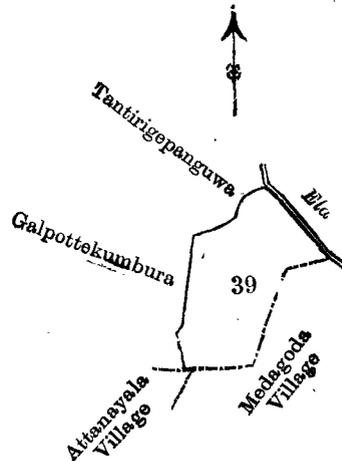
J. B. M. RIDOUT,
for Surveyor-General.

III.

Preliminary plan 350.

Lot.	Name of Land.	Extent.		
		A.	R.	P.
39	Budigewatta	2	3	8

and bounded as follows : on the north by Tantirigepanguwa claimed by Abeywickrama Hettige Jayanhamy, an ela ; on the east by the village limit of Medagoda ; on the south by the village limit of Medagoda, the village limit of Attanayala ; on the west by Galpotttekumbura claimed by Hettiachchige Dingi Appuhamy.



Scale of 8 Chains to an Inch.

Situation : Dimbulgoda village in Giruwa Pattu West of Hambantota District.

Preliminary plan 350.

Lot.	Name of Land.	Extent.		
		A.	R.	P.
39	Budigewatta	2	3	8

Field Sheet P ¹⁶₄₋₁₂

Surveyor-General's Office,
Colombo, April 3, 1908.
3,044

J. B. M. RIDOUT,
for Surveyor-General.
Hambantota S. O. 43—1908

Notice under "The Waste Lands Ordinances of 1897, 1899, 1900, and 1903."

TAKE notice that unless within three months from May 29, 1908, the persons, if any, who claim any interest in the lands hereinafter mentioned or in any one or more of such lands make claim in person or in writing to the said lands or any of them or to some interest therein to J. G. Fraser, Esq., Special Officer appointed under section 28 of "The Waste Lands Ordinances, 1897, 1899, 1900, and 1903," at his office at Hill House, Mutwal, Colombo :

Such Special Officer, in pursuance of the powers vested in him by the said Ordinances, will declare by writing under his hand that the said lands or such of them, as to which no claim has been made, are the property of the Crown.

J. G. FRASER,
Special Officer.

Description of the Lands referred to.

The following lots situated in the village of Galwadiya, in the West Giruwa pattu of the Hambantota District, in the Southern Province, as described in the annexed certified tracing :—

Preliminary plan 385.

Lot.	Name of Land.	Extent.		
		A.	R.	P.
1	Dangahahena, Bibulagawahena, Bogahahena <i>alias</i> Kahatagahawattehena, Bogahahena, Molokgamagodellehena, Ketakelagahahena, Telabbahena, Galkanuwagawahena, Miriswatt- hena, Ehelagahahena	414	1	6
2	Yakinarangoda <i>alias</i> Karuwalagodamukalana	84	0	5
4	Bogahahenekoratuwa	1	3	12
8	Miriswattenekebella	0	2	0
11	Bogahahena	5	1	12
12	Maragahawattehena <i>alias</i> Telebbahena	3	2	21
14	Ambagahahena	37	3	27
15	Ambagahahenekoratuwa	0	1	15
		547	3	18

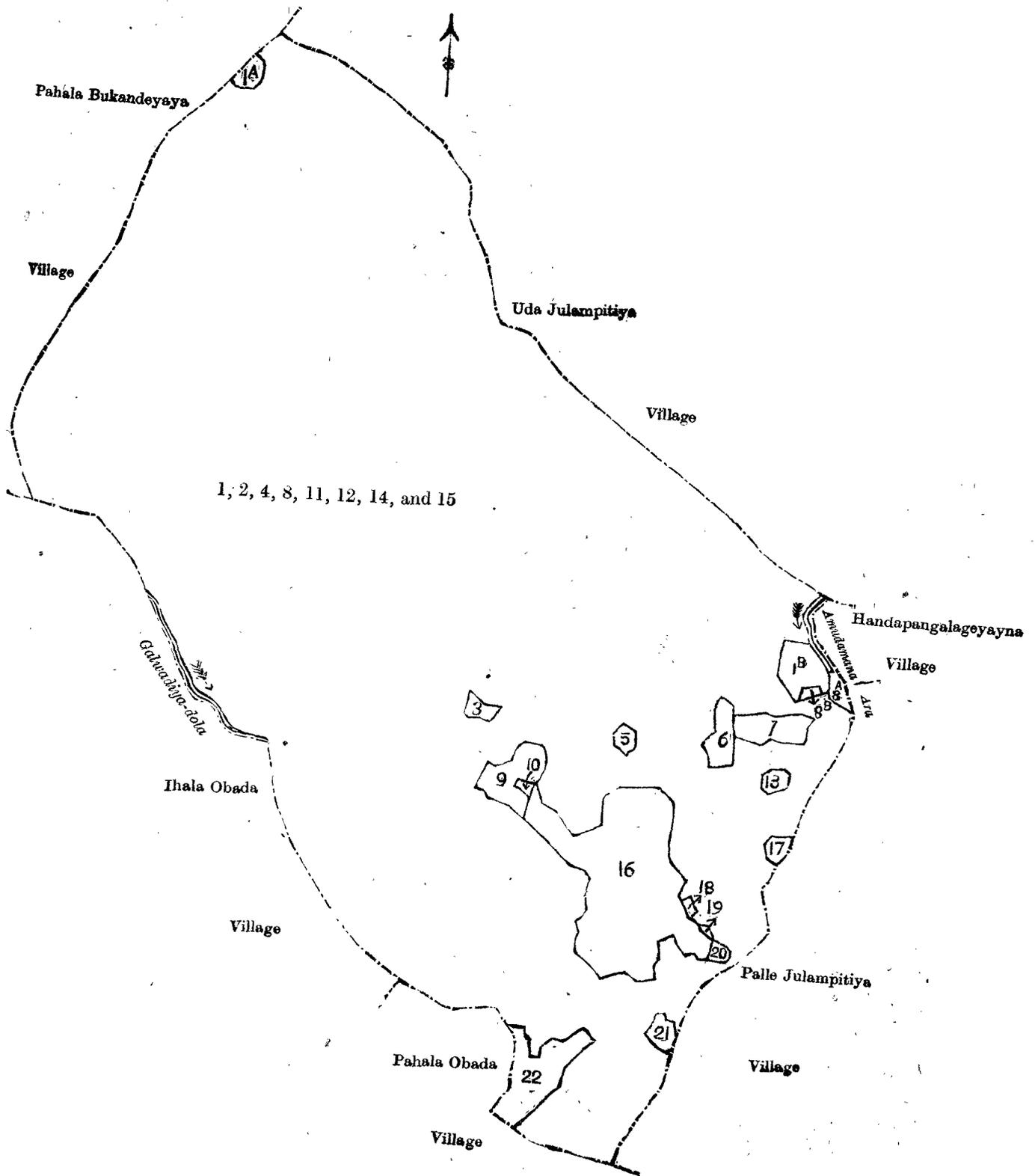
and bounded as follows : on the north by the village limit of Uda Julampitiya ; on the east by the village limit of Handapangalageaina (the Amudamana-aar), the village limit of Palle Julampitiya ; on the south by the village limit of Pahala Obada, the village limit of Ihala Obada ; on the west by the village limit of Pahala Bukandeyaya.

NOTE.—The following lots lying within the above boundaries are excluded from this notice, and their aggregate acreage of 46 acres 3 roods and 11 perches is not included in the acreage of 547 acres 3 roods and 18 perches given above :—

Preliminary plan 385.

Lot.	Name of Land.	Extent.		
		A.	R.	P.
1a	Hakuruhena	0	2	30
1b	Miriswattihena	2	1	32
3	Molokgamagodellawatta	0	2	36
5	Kahatagahawatta	0	2	39
6	Galkanugawahenekella	2	1	6
7	Kongahawatta, Miriswatta	2	2	2
8a	Miriswattedeniya <i>alias</i> Potawa	0	2	11
8b	Miriswattihenekella	0	1	12
9	Kahatagahahenekebella, Kolongehena, Helamba- henekoratuwa	3	1	33
10	Kolongahahena	0	1	3
13	Lolugahawatta <i>alias</i> Miriswattihena	0	2	32
16	Lolugahawatta, Ehelagahawatta, Kahatagaha- watta, Dangahawatta, Maragahawatta, Ambagahawatta, Mahawatta, Udawatta, Murutawelagedarawatta, Bogahawatta, Keta- kelagahawatta, Thelambugahawatta	23	2	12
17	Thelabbahenekella	0	3	20
18	Ehelagahawattehena	0	1	8
19	Lolugahawattehena	0	0	22
20	Lolugahawattkella	0	2	30
21	Bibulagawahenekoratuwa <i>alias</i> Dangahakoratuwa	1	0	21
22	Galagawakumbura, Godellekumbura, Dangaha- kumbura, Bibulagawadeniya, Gamamahage- deniya	5	1	22
		46	3	11

[For Tracing see page 657.]



Situation : Galwadiya village in West Giruwa pattu.

Preliminary plan 385.

Lot.	Name of Land.	Extent.		
		A.	R.	P.
1	Dangahahena, Bibulagawahena, Bogahahena <i>alias</i> Kahatagahawattehena, Bogahahena, Molokgamagodellehena, Ketakelagahahena, Telabbahena, Galkanuwagawahena, Miriswatt- hena, Ehelagahahena	414	1	6
2	Yakinarangoda <i>alias</i> Karuwalagodamukalana	84	0	5
4	Bogahahenekoratuwa	1	3	12
8	Miriswattchenekabella	0	2	0
11	Bogahahena	5	1	12
12	Maragahawattehena <i>alias</i> Telebbahena	3	2	21
14	Ambagahahena	37	3	27
15	Ambagahahenekoratuwa	0	1	15
		547	3	18

Lots excluded.

1a	Hakuruhena	0	2	30
1b	Miriswattchena	2	1	32
3	Molokgamagodellawatta	0	2	36
5	Kahatagahawatta	0	2	39
6	Galkanugawahenekella	2	1	6
7	Kongahawatta, Miriswatta	2	2	2
8a	Miriswattedeniya <i>alias</i> Potawa	0	2	11
8b	Miriswattchekella	0	1	12
9	Kahatagahahenekabella, Kolongehena, Helamba- henekoratuwa	3	1	33
10	Kolongahahena	0	1	3
13	Lolugahawatta <i>alias</i> Miriswattchena	0	2	32
16	Lolugahawatta, Ehelagahawatta, Kahatagaha- watta, Dangahawatta, Maragahawatta, Ambagahawatta, Mahawatta, Udawatta, Murutawelagedarawatta, Bogahawatta, Keta- kelagahawatta, Thelambugahawatta	23	2	12
17*	Thelabbahenekella	0	3	20
18	Ehelagahawattehena	0	1	8
19	Lolugahawattehena	0	0	22
20	Lolugahawatttekella	0	2	30
21	Bibulagawahenekoratuwa <i>alias</i> Dangahakoratuwa	1	0	21
22	Galagawakumbura, Godellekumbura, Dangaha- kumbura, Bibulagawadeniya, Gamamahage- deniya	5	1	22
		46	3	11

Field Sheets O¹⁵₂₄₋₃₂, O¹⁵₄₀₋₄₈, P¹¹₁₇₋₂₅, and P¹¹₃₃₋₄₁Surveyor-General's Office,
Colombo, April 1, 1908.

3,045

J. B. M'RIDOUT,
for Surveyor-General.

Hambantota S. O. 44-1908

Notice under "The Waste Lands Ordinances of 1897, 1899, 1900, and 1903."

TAKE notice that unless within three months from May 29, 1908, the persons, if any, who claim any interest in the land hereinafter mentioned make claim in person or in writing to the said land or to some interest therein to H. C. Toller, Esq., Special Officer appointed under section 28 of "The Waste Lands Ordinances, 1897, 1899, 1900, and 1903," at his office at Hill House, Mutwal, Colombo :

Such Special Officer, in pursuance of the powers vested in him by the said Ordinances, will declare by writing under his hand that the said land, to which no claim has been made, is the property of the Crown.

H. C. TOLLER,
Special Officer.

Description of the Land referred to.

The land commonly called or known as Galamunewewa, situated in the village of Owilana, in the West Giruwa pattu of the Hambantota District, in the Southern Province, containing in extent 2 roods and 10 perches, shown as lot 22 in preliminary plan 307 and in the annexed certified tracing therefrom; and bounded as follows: on the north by Godawanewatta claimed by Don Nicholas Abeysinghe; on the east by Galamunedeniya claimed by Willaddara Hittage Andrishamy; on the south by Wewagawawatta claimed by Willaddara Hittage Heen Appu, &c.; on the west by Ihaladeniya claimed by Jatunge Don Dris Appu.



Scale of 8 Chains to an Inch.

Situation: Owilana village in West Giruwa pattu of Hambantota District

Preliminary plan 307.

Lot.	Name of Land.	Extent.	
		A.	R. P.
22	Galamunewewa	0	2 10

Field Sheet P 21
1-9

Surveyor-General's Office,
Colombo, April 6, 1908.
3,046

J. B. M. RIDOUT,
for Surveyor-General.
Hambantota S. O. 45—1908

Notice under "The Waste Lands Ordinances of 1897, 1899, 1900, and 1903."

TAKE notice that unless within three months from May 29, 1908, the persons, if any, who claim any interest in the lands hereinafter mentioned or in any one or more of such lands make claim in person or in writing to the said lands or any of them or to some interest therein to F. Lewis, Esq., Special Officer appointed under section 28 of "The Waste Lands Ordinances, 1897, 1899, 1900, and 1903," at his office at Hill House, Mutwal, Colombo:

Such Special Officer, in pursuance of the powers vested in him by the said Ordinances, will declare by writing under his hand that the said lands or such of them, as to which no claim has been made, are the property of the Crown.

F. LEWIS,
Special Officer.

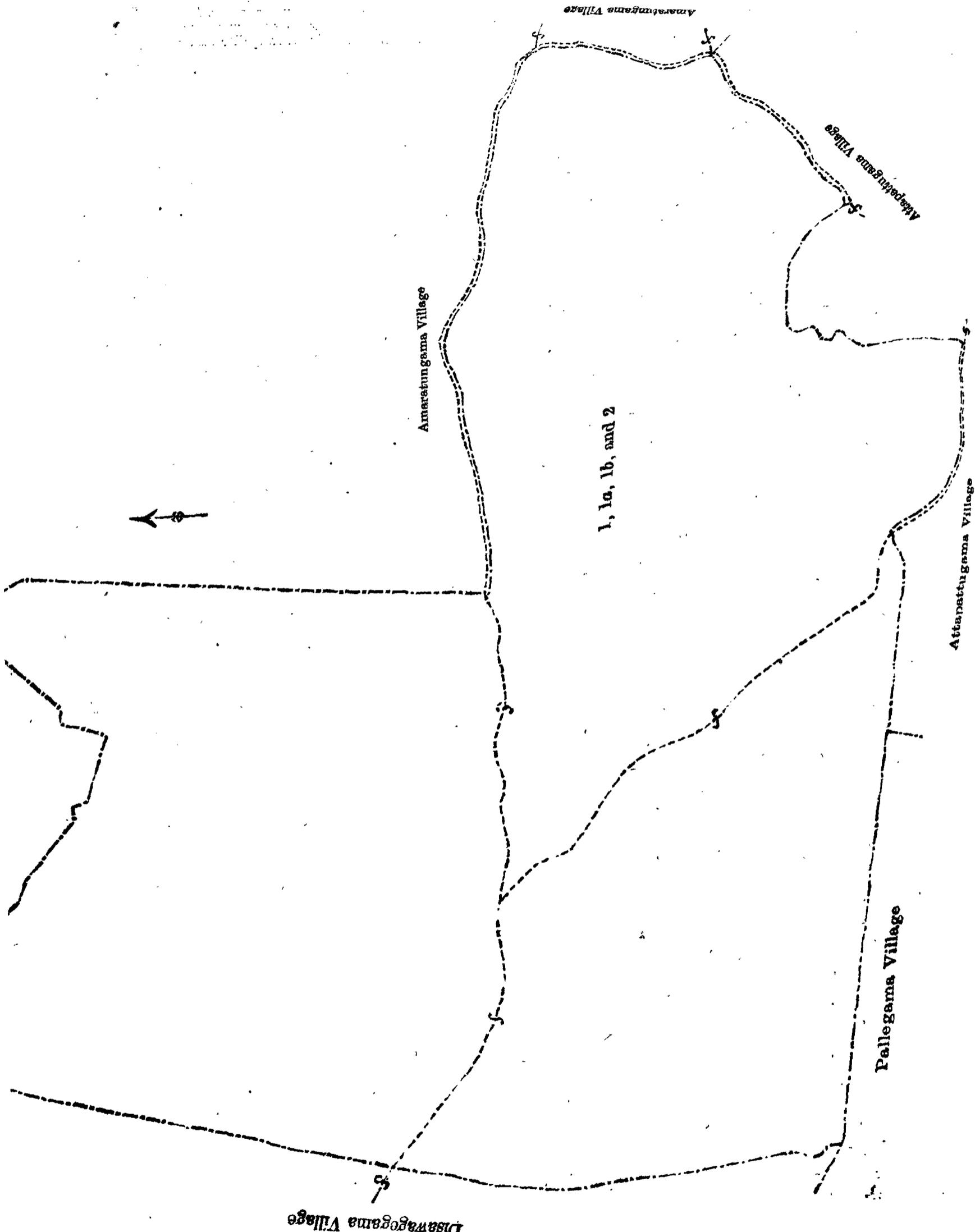
Description of the Lands referred to.

The following lots situated in the village of Wijesingama, in the East Giruwa pattu of the Hambantota District, in the Southern Province, as described in the annexed certified tracing:—

Preliminary plan 419.

Lot.	Name of Land.	Extent.	
		A.	R. P.
1	Yabarapalehenyaya, Siyambalahona, Nugagahahena, Dematagahahena	217	2 23
1a	Dematagahahena alias Helambagahapalukumbura	4	2 22
1b	Dematagahahena alias Palusiyambalahawatta	1	1 11
2	Helambawala	0	0 20
		<u>223</u>	<u>2 36</u>

and bounded as follows : on the north by the village limit of Uswewa, the village limit of Amaratungama ; on the east by the village limit of Amaratungama, the village limit of Atapattugama ; on the south by the village limit of Atapattugama, the village limit of Pallogama ; on the west by the village limit of Disawagagama.



Scale of 8 Chains to an Inch.

Situation: Wijosingama village in Giruwa Pattu East, Hambantota District.

Lot.	Name of Land.	Extent.		
		A.	R.	P.
1 ..	Yatarapalehenyaya, Siyambalahena, Nugagahahena, Dematagahahena ..	217	2	23
1a ..	Dematagahahena <i>alias</i> Holambagahapalukumbura ..	4	2	22
1b ..	Dematagahahena <i>alias</i> Palusiyambalagahawatta ..	1	1	11
2 ..	Helambawala ..	0	0	20
		<u>223</u>	<u>2</u>	<u>36</u>

Surveyor-General's Office,
Colombo, April 15, 1908.
3,047

Field Sheets P 38—46 & P 39—47

for Surveyor-General
Hambantota S. O. 46—1908

Notice under "The Waste Lands Ordinances of 1897, 1899, 1900, and 1903."

TAKE notice that unless within three months from May 29, 1908, the persons, if any, who claim any interest in the lands hereinafter mentioned or in any one or more of such lands make claim in person or in writing to the said lands or any of them or to some interest therein to J. G. Fraser, Esq., Special Officer appointed under section 28 of "The Waste Lands Ordinances, 1897, 1899, 1900, and 1903," at his office at Hill House, Mutwal, Colombo :

Such Special Officer, in pursuance of the powers vested in him by the said Ordinances, will declare by writing under his hand that the said lands or such of them, as to which no claim has been made, are the property of the Crown.

J. G. FRASER,
Special Officer.

Description of the Lands referred to.

The following lots situated in the village of Mallakatigoda, in the East Giruwa pattu of the Hambantota District, in the Southern Province, as described in the annexed certified tracings :

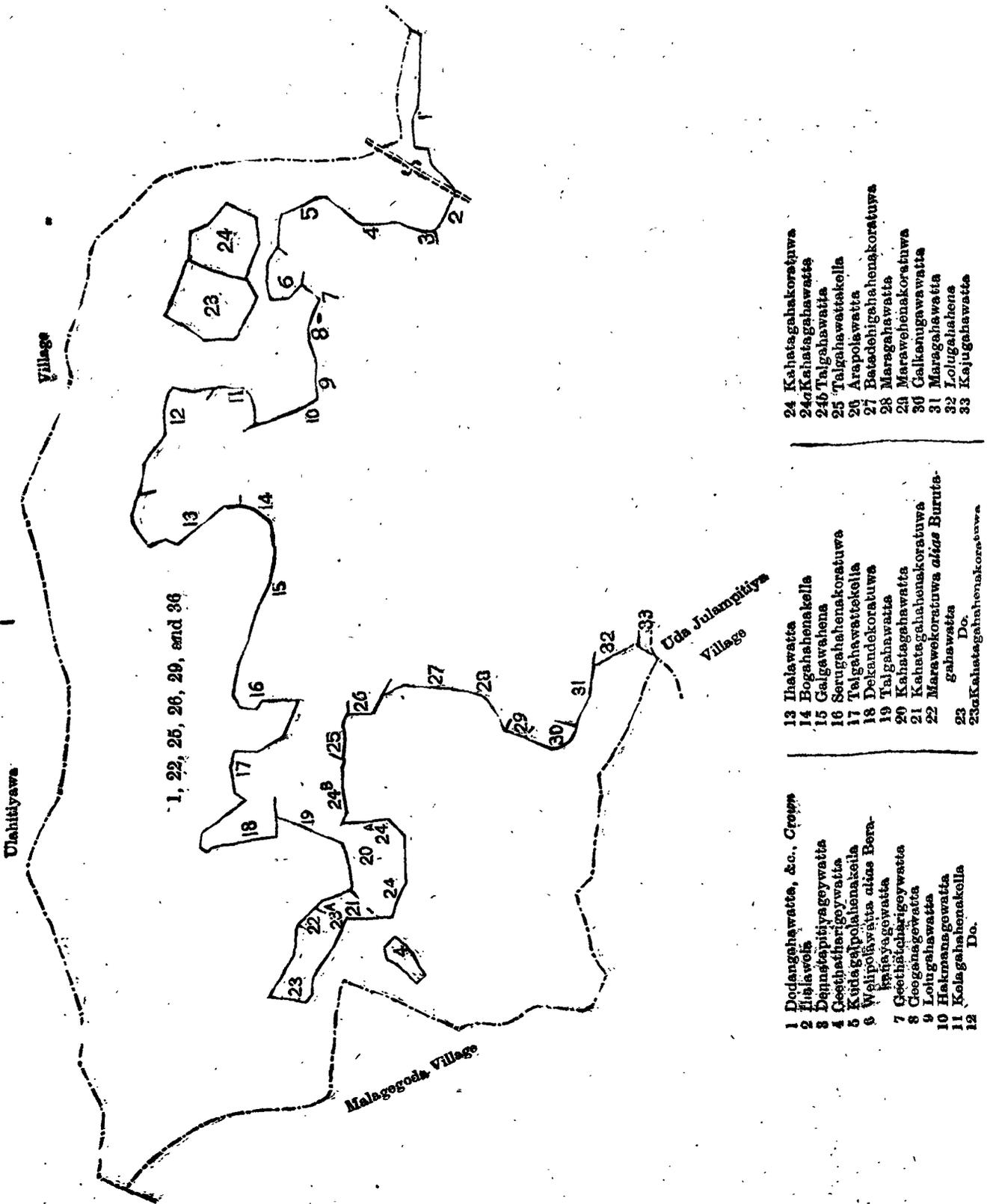
I.

Preliminary plan 389.

Lot.	Name of Land.	Extent.		
		A.	R.	P.
1 ..	Kiriwanaketiyehena, Ratadehigahahena, Maragahahenekella, Galkanuwagawahenekella, Marawahena, Serugahahena, Dekandehena, Kiriudiwelpandarahena, Talgahawatta, Kahatagahakoratuwa, Kahatagahahena, Dekandehenekella, Galagawahena, Tanawaraluwahena, Kalatuwawahena, Kudagalapalahena ..	80	2	11
22 ..	Medawattehena, Hakmanagewattehena ..	2	2	21
25 ..	Kalaotuwawehenekella ..	0	1	25
26 ..	Welipolcwatta] ..	0	3	10
29 ..	Lindagawawewa ..	1	0	32
36 ..	Ihalawewegilma, Mekiliyagahadeniya ..	0	2	38
		<u>86</u>	<u>1</u>	<u>17</u>

and bounded as follows : on the north by the village limit of Ulahitiyawa ; on the east by the village limit of Ulahitiyawa, Dodangahawatta, &c., belonging to Crown ; on the south by Dodangahawatta, &c., belonging to Crown, Ihalawela claimed by Dandeniarchehige Don Davith and others, Dennatapitiyagewatta claimed by Kankanange Baba and others, Geethacharigewatta claimed by Dandeniarchehige Babappu and others, Kudagalpolahenekella belonging to Crown, and claimed by Nipuacharige Balikaraya, Welipolawatta *alias* Berakanayagewatta claimed by Maduracharige Dingi Ani and Crown, Geethacharigewatta claimed by Dandeniarchehige Babappu and others, Geeganagewatta claimed by Manamperige Don Dionis and others, Lolugahawatta claimed by ditto, Hakmanagewatta claimed by Wickramasinarachchige Don Andris, Kelagahahenekella claimed by Wickramage Pedrishamy and Crown, Ihalawatta claimed by Manamperige Jayanhamy and others and Crown, Bogahahenekella claimed by Wickramage Pedrishamy, Galgawahena claimed by Dandeniarchehige Babappu, Serugahahenekoratuwa claimed by Wickramasinarachchige Don Andris, Talgahawattekella claimed by Wijesinarachchige Babunhamy, Dekandekoratuwa claimed by Manamperige Pedrishamy, Talgahawatta claimed by Wijesinarachchige Babunhamy, Kahatagahawatta claimed by Abeysin Don Davith, Police Officer of Malloketigoda, Kahatagahahenekoratuwa claimed by Wijesinarachchige Don Hendrick, Marawekoratuwa *alias* Burutagahawatta claimed by Dandeniarchehige Saranan Appu and others and Crown, Kahatagahahenekoratuwa claimed by Wijesinarachchige Don Hendrick, Kahatagahakoratuwa claimed by Abeysin Don Davith and Crown, Kahatagahawatta claimed by Abeysin Don Davith, Police Officer, Talgahawatta claimed by Wijesinarachchige Babunhamy, Talgahawattekella claimed by ditto, Arapolawatta claimed

Simanhamy, Maragahawatta claimed by Henpitagama Tinohamy and others, Marawehenekoratuwa claimed by Henpitagama Nicholashamy and Crown, Galkanugawatta claimed by Henpitagama Theodoris Appu and Crown, Maragahawatta claimed by Henpitagama Tinohamy and others, Lolugahahena claimed by Dandeniarachchige Don Siman and Crown, Kajugahawatta claimed by Dandeniarachchige Dinnekahamy and others, the village limit of Uda Julampitiya, the village limit of Malagegoda; on the west by the village limit of Malagegoda, the village limit of Ulahitiyawa.



- 24 Kahatagahakoratuwa
- 24a Kahatagahawatta
- 24b Talgahawatta
- 25 Talgahawattakolla
- 26 Arapolaawatta
- 27 Batdehigihahenekoratuwa
- 28 Maragahawatta
- 29 Marawehenakoratuwa
- 30 Galkanugawatta
- 31 Maragahawatta
- 32 Lolugahahena
- 33 Kajugahawatta

- 13 Ihlawatta
- 14 Bogahahenakella
- 15 Galgawahena
- 16 Serugahahenekoratuwa
- 17 Talgahawattakolla
- 18 Dekandekoratuwa
- 19 Talgahawatta
- 20 Kahatagahawatta
- 21 Kahatagahenekoratuwa
- 22 Marawekoratuwa alias Buruta-gahawatta
- 23 Do.
- 23a Kahatagahahenekoratuwa

- 1 Dodangahawatta, &c., Crown
- 2 Ihlawala
- 3 Dandepitiyagewatta
- 4 Geeetharigewatta
- 5 Kula Galpolahenakella
- 6 Welipolaawatta alias Bernanayagewatta
- 7 Geeetharigewatta
- 8 Geegangawatta
- 9 Lolugahawatta
- 10 Hakmanagewatta
- 11 Kula gahahenakella
- 12 Do.

Scale of 8 Chains to an Inch.

Situation : Mallakatigoda village in East Giruwa pattu.

Preliminary plan 389.

Lot.	Name of Land.	Extent.		
		A.	R.	P.
1	Kiriwanaketiyehena, Ratadehigahahena, Maragahahenekella, Galkanuwagawahenekella, Marawahena, Serugahahena, Dekandehena, Kiriudiwelpandarahena, Talgahawatta, Kahatagahakoratuwa, Kahatagahahena, Dekandehenekella, Galagawahena, Tazawaraluwahena, Kalatuwawahena, Kudagalapalahena	80	2	11
22	Medawattehena, Hakmanagewattehena	2	2	21
25	Kalaotuwawehenekella	0	1	25
26	Welipolewatta	0	3	10
29	Lindagawawewa	1	0	32
36	Ihalawewegilma, Mekiliyagahadoniya	0	2	38
		86	1	17
<i>Lots excluded.</i>				
4	Tiruwanakotiyekoratuwa	0	1	1
23	Kalaotuwawehonokelle	1	1	23
24	Kalaotuwawewatta	1	0	19
		2	3	3

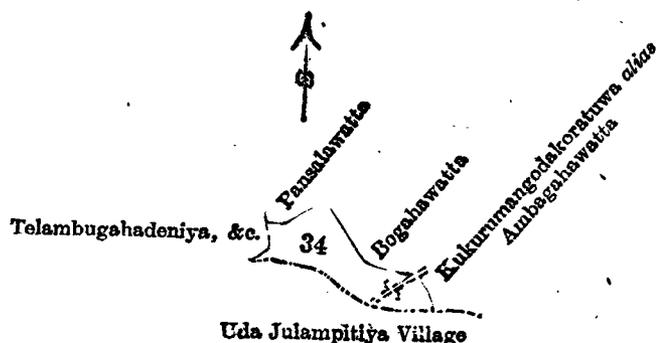
Field Sheet P₁₇₋₂₅¹Surveyor General's Office,
Colombo, April 2, 1908.J. B. M. RIDOUT,
for Surveyor-General.

II.

Preliminary plan 389.

Lot.	Name of Land.	Extent.		
		A.	R.	P.
34	Bogahakoratuwa	1	0	29

and bounded as follows : on the north by Pansalawatta claimed by Sealaratana Unnanse, Bogahawatta claimed by Rajapaksapatiranogo Don Mathes ; on the east by Kukurumangodakoratuwa *alias* Ambagahawatta claimed by Manamperige Peneris and Crown ; on the south by the village limit of Uda Julampitiya ; on the west by Telambugahadeniya, &c., claimed by Dendeniyarachchige Babappu and others.



Scale of 8 Chains to an Inch.

Situation : Mallakatigoda village in East Giruwa pattu.

Preliminary plan 389.

Lot.	Name of Land.	Extent.		
		A.	R.	P.
34	Bogahakoratuwa	1	0	29

Field Sheet P₁₇₋₂₅¹¹Surveyor-General's Office,
Colombo, April 2, 1908.J. B. M. RIDOUT,
for Surveyor-General.

III.

Preliminary plan 389.

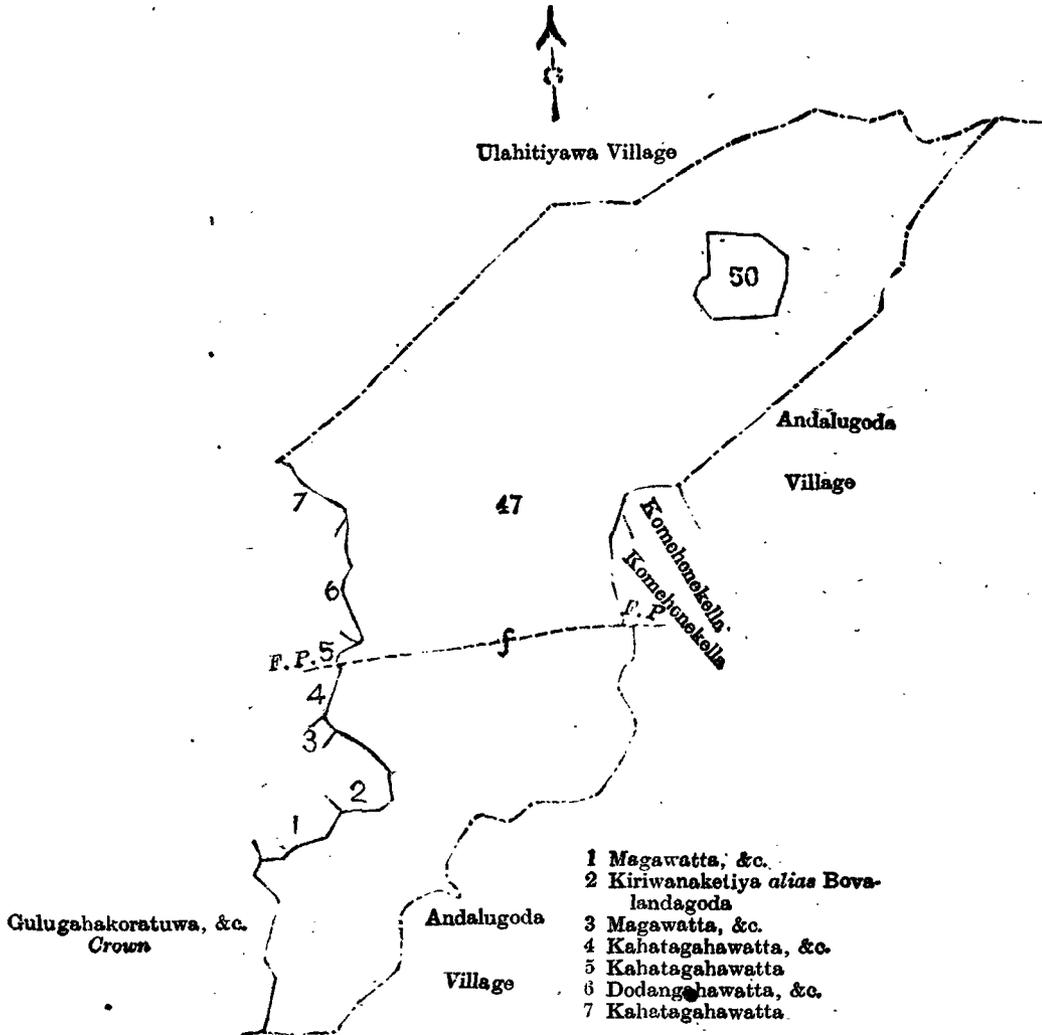
Lot.	Name of Land.	Extent.	
		A.	R. P.
47	Komehena, Ehalaketiyahena, Bowalandagoda-henakella, Bulugahahena	41	0 38

and bounded as follows : on the north by the village limit of Ulahitiyawa ; on the east by the village limit of Andalugoda, Komehenekella claimed by Dandeniarachchige Allis Appu and Crown, the village limit of Andalugoda ; on the south by the village limit of Andalugoda ; on the west by Gulugahakoratuwa, &c., belonging to Crown, Magawatta, &c., belonging to Crown, Kiriwanaketiya *alias* Bowalandagoda claimed by Abeyenayakage Babahamy and Crown, Magawatta, &c., belonging to Crown, Kahatagahawatta, &c., claimed by Abeyenayakage Appu and others, Kahatagahawatta claimed by Abenayakage Appu, Dodangahawatta, &c. belonging to Crown, Kahatagahawatta claimed by Abeyenayakage Appu and Crown.

NOTE.—The following lot lying within the above boundaries is excluded from this notice, and its acreage of 1 acre and 4 perches is not included in the acreage of 41 acres and 38 perches given above :—

Preliminary plan 389.

Lot.	Name of Land.	Extent.	
		A.	R. P.
50	Komehenekella	1	0 4



Scale of 8 Chains to an Inch.

Situation : Mallakatigoda village in East Giruwa pattu.

Preliminary plan 389.

Lot.	Name of Land.	Extent.	
		A.	R. P.
47	Komehena, Ehalaketiyahena, Bowalandagoda-henakella, Bulugahahena	41	0 38

Lot excluded.

Lot.	Name of Land.	Extent. A. R. P.
50	Kemhenckella	1 0 4

Field Sheets P ¹¹ 17-25 & P ¹¹ 18-26

Surveyor-General's Office,
Colombo, April 2, 1908.

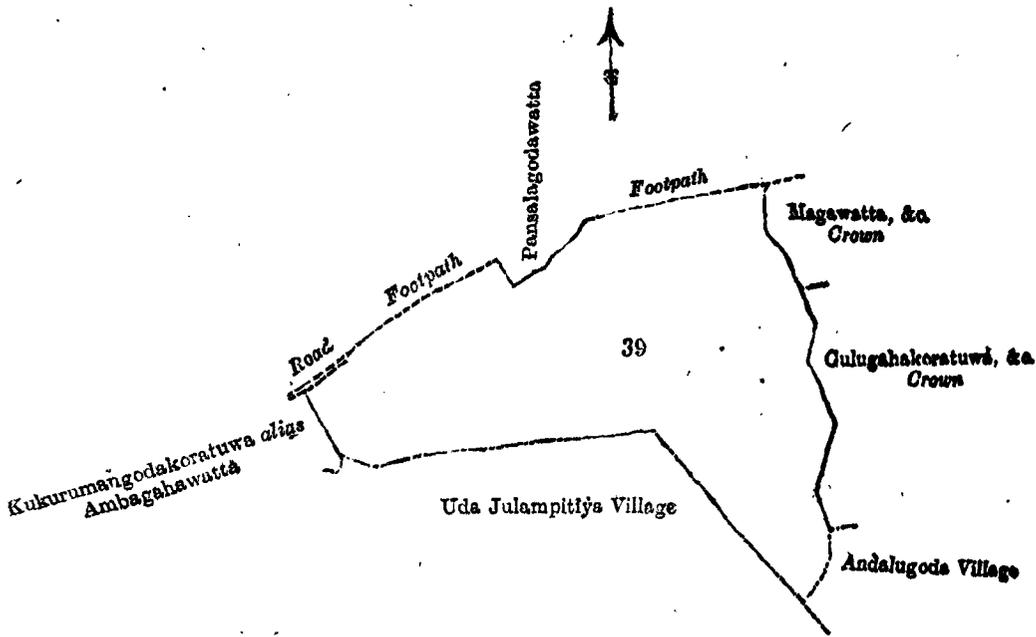
J. B. M. RIDOUT,
for Surveyor-General.

V.

Preliminary plan 389.

Lot.	Name of Land.	Extent. A. R. P.
39	Pansalagodahena, Kiriwanaketiyaehena	20 0 15

and bounded as follows : on the north by a road, a footpath, Pansalagodawatta claimed by Dandanarachchige Allis Appu and the Crown, a footpath ; on the east by Magawatta, &c., belonging to the Crown, Gulugahakoratuwa, &c., belonging to the Crown, the village limit of Andalugoda ; on the south by the village limit of Uda Julampitiya ; on the west by Kukurumangodakoratuwa *alias* Ambagahawatta claimed by Manamperige Peneris and the Crown.



Scale of 8 Chains to an Inch.

Situation : Mallakatigoda village in East Giruwa pattu.

Preliminary plan 389.

Lot.	Name of Land.	Extent. A. R. P.
39	Pansalagodahena, Kiriwanaketiyaehena	20 0 15

Field Sheet P ¹¹ 17-25

Surveyor-General's Office,
Colombo, April 23, 1908.
3,048

J. B. M. RIDOUT,
for Surveyor-General.
Hambantota S. O. 47-1908

Notice under "The Waste Lands Ordinances of 1897, 1899, 1900, and 1903."

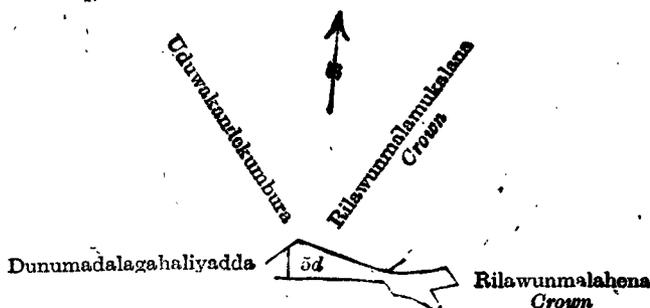
TAKE notice that unless within three months from May 29, 1908, the persons, if any, who claim any interest in the land hereinafter mentioned make claim in person or in writing to the said land or to some interest therein to H. O. Fox, Esq., Special Officer appointed under section 28 of "The Waste Lands Ordinances, 1897, 1899, 1900, and 1903," at his office at Hill House, Mutwal, Colombo :

Such Special Officer, in pursuance of the powers vested in him by the said Ordinances, will declare by writing under his hand that the land, to which no claim has been made, is the property of the Crown.

H. O. Fox,
Special Officer.

Description of the Land referred to.

The land commonly called or known as Kirimetimulla, situated in the village of Ambagahahena, in the West Giruwa pattu of the Hambantota District, in the Southern Province, containing in extent 2 roods and 12 perches, shown as lot 5d in preliminary plan 154 and in the annexed certified tracing therefrom, and bounded as follows : on the north by Rilawunmalamukalana declared to be Crown property under the Waste Lands Ordinances, Rilawunmalahena declared to be Crown property under the Waste Lands Ordinances ; on the east and south by Rilawunmalahena declared to be Crown property under the Waste Lands Ordinances ; on the west by Dunumadalagahaliyadda (private), Uduwakandekumbura (private).



Scale of 8 Chains to an Inch.

Situation : Ambagahahena village in Giruwa Pattu West

Preliminary plan 154.

Lot.	Name of Land.	Field Sheet	Extent.		
			A.	R.	P.
5d	Kirimetimulla	O 22—30	0	2	12

Surveyor-General's Office,
Colombo, April 11, 1908.
3,049

J. B. M. RIDOUT,
for Surveyor-General.
Hambantota S. O. 48—1908

Notice under "The Waste Lands Ordinances of 1897, 1899, 1900, and 1903."

TAKE notice that unless within three months from May 29, 1908, the persons, if any, who claim any interest in the lands hereinafter mentioned or in any one or more of such lands or to some interest therein make claim in person or in writing to the said lands or any of them or to some interest therein to W. E. Wait, Esq., Special Officer appointed under section 28 of "The Waste Lands Ordinances, 1897, 1899, 1900, and 1903," at his office at Hill House, Mutwal, Colombo :

Such Special Officer, in pursuance of the powers vested in him by the said Ordinances, will declare by writing under his hand that the said lands or such of them, as to which no claim has been made, are the property of the Crown.

W. E. WAIT,
Special Officer.

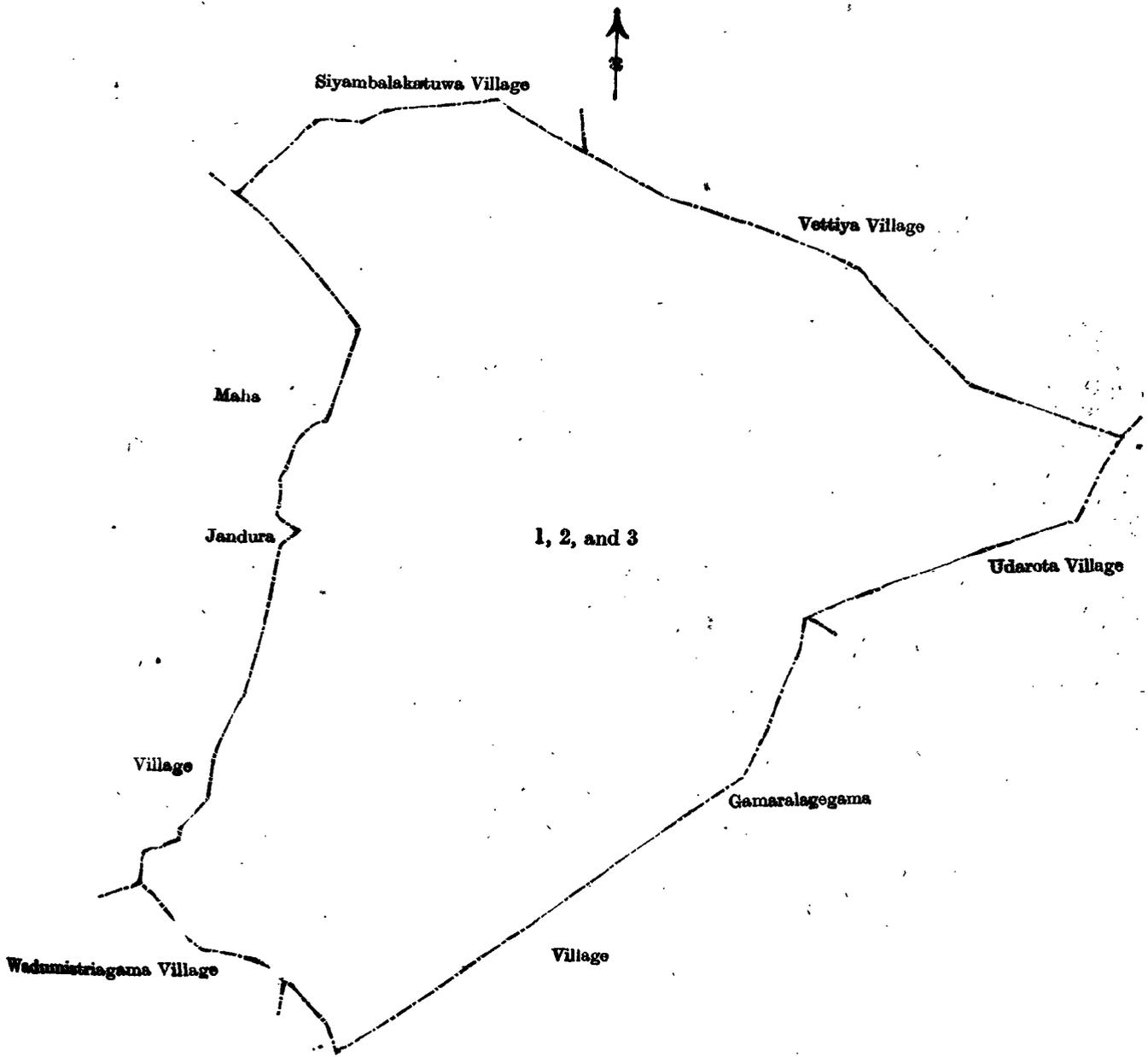
Description of the Lands referred to.

The following lots situated in the village of Muruwasiyema, in the East Giruwa pattu of the Hambantota District, in the Southern Province, as described in the annexed certified tracing :—

Preliminary plan 446.

Lot.	Name of Land.	Extent.		
		A.	R.	P.
1	Muruwasiyemebedda <i>alias</i> Kalawelkuliyyaya, Godelleyaya, Atahenyaya, Metihakkehona, &c.	460	3	30
2	Kenawala	0	0	4
3	Deboratwala	0	0	7
		<u>461</u>	<u>0</u>	<u>1</u>

and bounded as follows : on the north by the village limit of Siyambalakuwa, the village limit of Vettiya ; on the east by the village limit of Udarota, the village limit of Gamaralagegama ; on the south by the village limit of Gamaralagegama, the village limit of Wadumistriagama ; on the west by the village limit of Mahajandura.



Scale of 16 Chains to an Inch.

■ Situation : Muruwasi-kema village in West Giruwa Pattu of Hambantota District.

Preliminary plan 446.

Lot.	Name of Land.	Extent.		
		A.	B.	P.
1	Muruwasikemebedda <i>alias</i> Kalawelkuliyyaya, Godelleyaya, Atahenyaya, Metihakkehena, &c.	460	3	30
2	Keniawala	0	0	4
3	Deboratwala	0	0	7
		<u>461</u>	<u>0</u>	<u>1</u>

Notice under "The Waste Lands Ordinances of 1897, 1899, 1900, and 1903."

TAKE notice that unless within three months from May 29, 1908, the persons, if any, who claim any interest in the lands hereinafter mentioned or in any one or more of such lands or to some interest therein make claim in person or in writing to the said lands or any of them or to some interest therein to W. E. Wait, Esq., Special Officer appointed under section 28 of "The Waste Lands Ordinances, 1897, 1899, 1900, and 1903," at his office at Hill House, Mutwal, Colombo :

Such Special Officer, in pursuance of the powers vested in him by the said Ordinances, will declare by writing under his hand that the said lands or such of them, as to which no claim has been made, are the property of the Crown.

W. E. WAIT,
Special Officer.

Description of the Lands referred to.

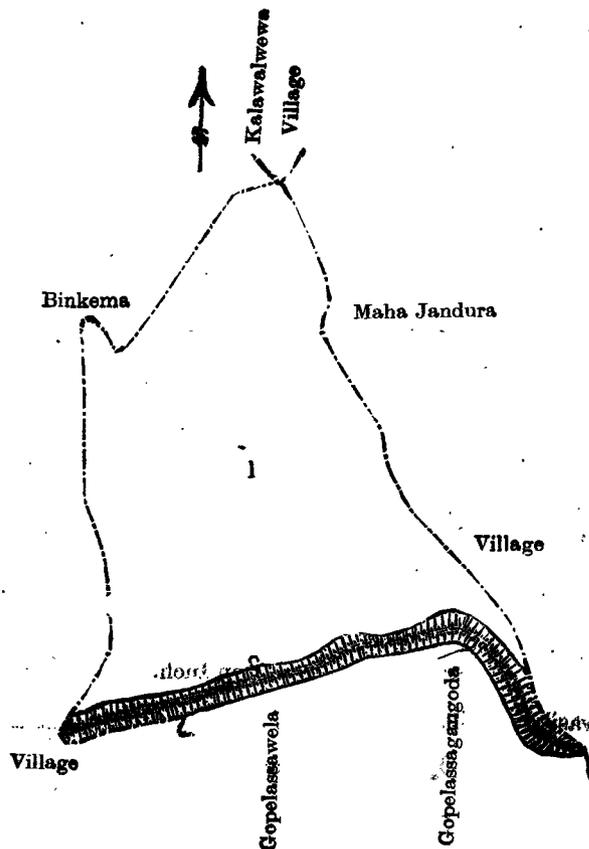
The following lots situated in the village of Gopelassa, in the East Giruwa pattu of the Hambantota District, in the Southern Province, as described in the annexed certified tracings :—

I.

Preliminary plan 434.

Lot.	Name of Land.	Extent.		
		A.	R.	P.
1	Gopelassawewa	24	0	32

and bounded as follows : on the north by the village limit of Binkema, the village limit of Kalawalwewa ; on the east by the village limit of Mahajandura ; on the south by Gopelassagangoda claimed by Vidanepatiranage Don Juanis and others, Gopelassawela claimed by Hakuruwela Pansala and others, the village limit of Binkema ; on the west by the village limit of Binkema.



Scale of 8 Chains to an Inch.

Situation : Gopelassa village in Giruwa Pattu East of Hambantota District.

Preliminary plan 434.

Lot.	Name of Land	Extent.		
		A.	R.	P.
1	Gopelassawewa	24	0	32

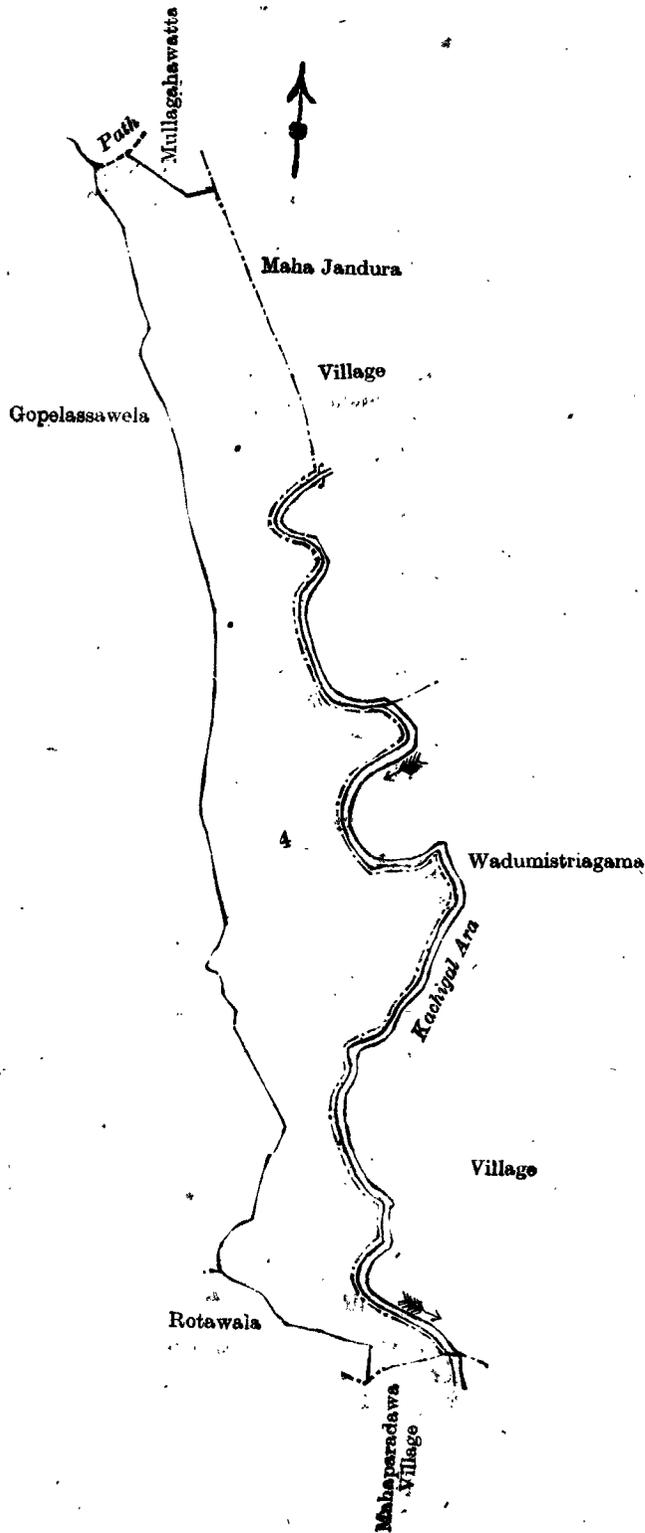
Field Sheet P 11
56—64

II.

Preliminary plan 434

Lot.	Name of Land.	Extent.
		A. R. P.
4	Paradawebedda, Mahajandurebedda	26 3 15

and bounded as follows : on the north by a path, Mallagahawatta claimed by Mr. H. Tilakeratna of Matara ; on the east by the village limit of Mahajandura, the village limit of Wadumistriagama (the Kachigal-ara) ; on the south by the village limit of Mahaparadawa, Rotawala claimed by Don Andreas Senarat Ratnayaka and others ; on the west by Gopelassawela claimed by Hskuruwela Pansala and others.



Scale of 8 Chains to an Inch.

Situation : Gopelassa village in Giruwa Pattu East of Hambantota District.

Preliminary plan 434.

Lot.	Name of Land.	Extent.	
		A.	R. P.
4	Paradawebedda, Mahajandurebedda ..	26	3 15

Field Sheet P. ¹¹
56—64

Surveyor-General's Office,
Colombo, April 28, 1908.

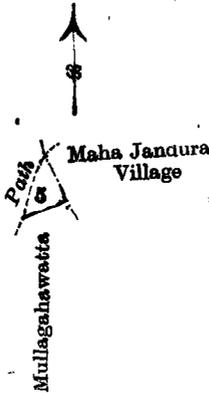
J. B. M. RIDOUT,
for Surveyor-General.

III.

Preliminary plan 434.

Lot.	Name of Land.	Extent.	
		A.	R. P.
5	Mahajandurebedda ..	0	0 32

and bounded as follows : on the north by a path ; on the east by the village limit of Mahajandura ; on the south by Mullagahawatta claimed by Mr. H. Tillakeratna of Matara ; on the west by a path.



Scale of 8 Chains to an Inch.,

Situation : Gopelassa village in Giruwa Pattu East of Hambantota District.

Preliminary plan 434.

Lot.	Name of Land.	Extent.	
		A.	R. P.
5	Mahajandurebedda ..	0	0 32

Field Sheet P. ¹¹
56—64

Surveyor-General's Office,
Colombo, April 28, 1908.

J. B. M. RIDOUT,
for Surveyor-General.
Hambantota S. O. 50—1908

Notice under "The Waste Lands Ordinances of 1897, 1899, 1900, and 1903."

TAKE notice that unless within three months from May 29, 1908, the persons, if any, who claim any interest in the lands hereinafter mentioned or in any one or more of such lands or to some interest therein make claim in person or in writing to the said lands or any of them or to some interest therein to W. E. Wait, Esq., Special Officer appointed under section 28 of "The Waste Lands Ordinances, 1897, 1899, 1900, and 1903," at his office at Hill House, Mutwal, Colombo :

Such Special Officer, in pursuance of the powers vested in him by the said Ordinances, will declare by writing under his hand that the said lands or such of them, as to which no claim has been made, are the property of the Crown.

W. E. WAIT,
Special Officer.

Description of the Lands referred to

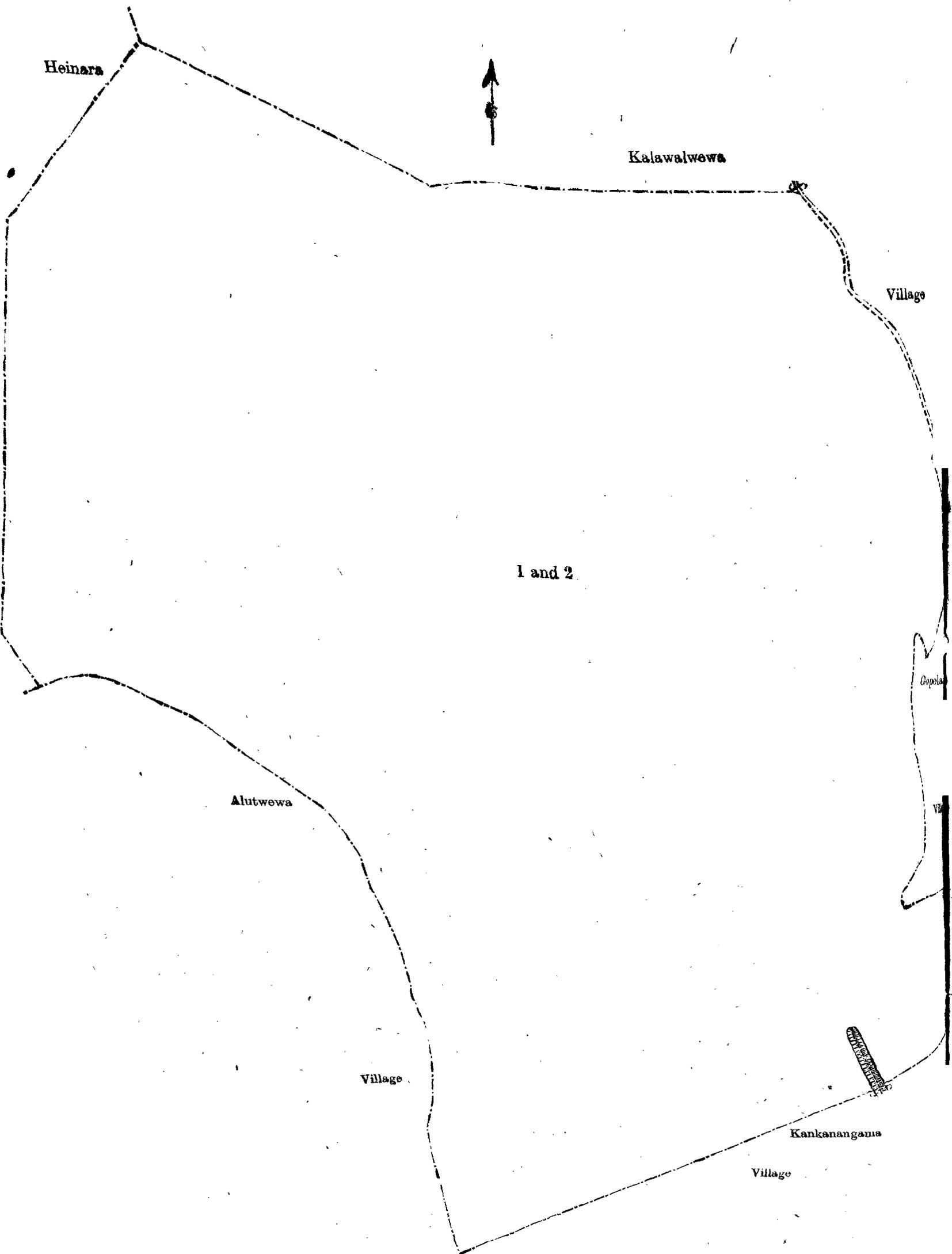
The following lots situated in the village of Binkema, in the East Giruwa pattu of the Hambantota District, in the Southern Province, as described in the annexed certified tracing:—

Preliminary plan 435.

Lot.	Name of Land.	Extent.		
		A.	R.	P.
1	Binkemabedda, Serugahahena, Mylagahahena, Kathadiawewahena, Welagawahena	302	3	16
2	Godaudawala	0	0	3
		<u>302</u>	<u>3</u>	<u>19</u>

and bounded as follows : on the north by the village limit of Kalawalwewa ; on the east by the village limit of Kalawalwewa, the village limit of Gopelassa ; on the south by the village limit of Kankanagama ; on the west by the village limit of Alutwewa, the village limit of Heenara.

[For Tracing see page 672.]



Situation : Binkema village in Giruwa Pattu East of Hambantota District.

Preliminary plan 435.

Lot.	Name of Land.	Extent.		
		A.	R.	P.
1	Binkemabedda, Serugahahena, Mylagahahena, Kathadiawawahena, Welagawahena	302	3	16
2	Godaudawala	0	0	3
		302	3	19

Field Sheet P ¹¹
56—64

Surveyor-General's Office,
Colombo, April 28, 1908.
3,052

J. B. M. RIDOUT,
for Surveyor-General.
Hambantota S. O. 51—1908

Notice under "The Waste Lands Ordinances of 1897, 1899, 1900, and 1903."

TAKE notice that unless within three months from May 29, 1908, the persons, if any, who claim any interest in the land hereinafter mentioned make claim in person or in writing to the said land or to some interest therein to J. G. Fraser, Esq., Special Officer appointed under section 28 of "The Waste Lands Ordinances, 1897, 1899, 1900, and 1903," at his office at Hill House, Mutwal, Colombo :

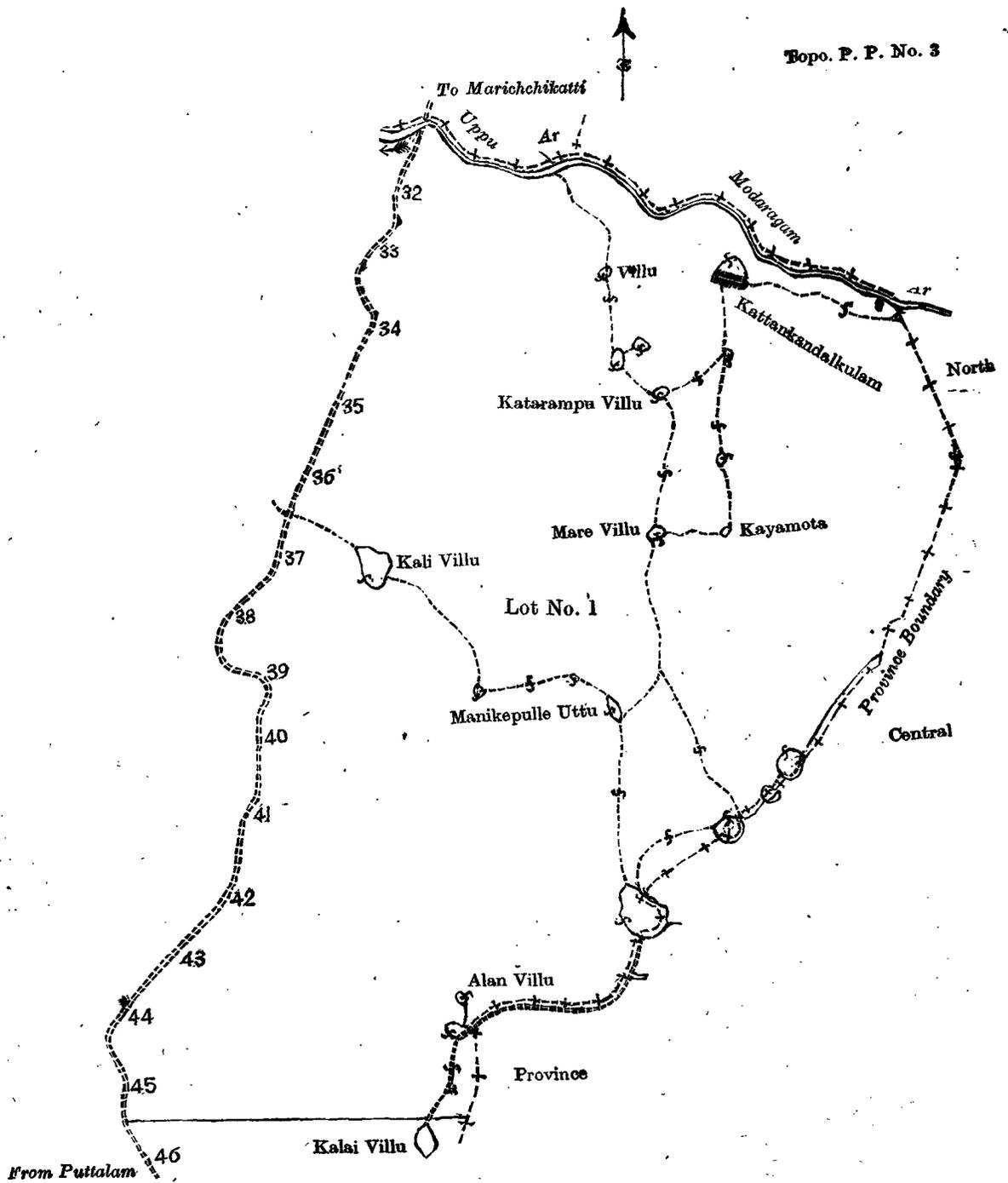
Such Special Officer, in pursuance of the powers vested in him by the said Ordinances, will declare by writing under his hand that the said land, to which no claim has been made, is the property of the Crown.

J. G. FRASER,
Special Officer.

Description of the Land referred to.

The land commonly called or known as Puttalam District Game Sanctuary, situated in the Ponparippu pattuwa of the Demala hatpattu of the Puttalam District, in the North-Western Province, containing in extent 46,912 acres, and shown as lot 1 in topographical preliminary plan No. 3, and in the annexed certified tracing therefrom, and bounded as follows : on the north by the Uppu-aar and the Modaragam-aar ; on the east by the Province boundary between the North-Western and the North-Central Provinces ; on the south by a line drawn due east from the north end of Kalaivillu to the Province boundary and due west to the main road from Puttalam to Marichchikatti ; and on the west by the main road from Puttalam to Marichchikatti.

[For Tracing see page 674.]



Scale of 2 Miles to an Inch.

Puttalam District Game Sanctuary, in Pomparippu pattuwa of the Demala hatpattu of the Puttalam District, North-Western Province, containing in extent 46,912 acres.

One Inch Sheets C 22, F 1, and F 2

Surveyor-General's Office,
Colombo, May 11, 1907.
3,053

J. B. M. RIDOUT,
for Surveyor-General.
Puttalam S. O. 1-1908

Notice under "The Waste Lands Ordinances of 1897, 1899, 1900, and 1903."

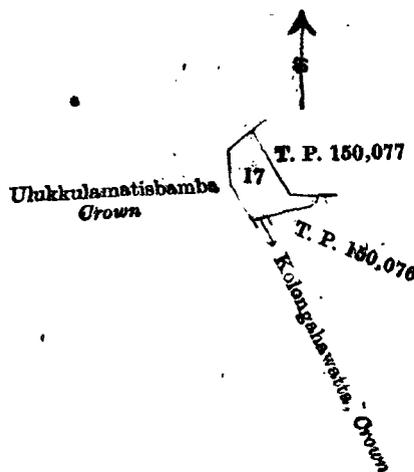
TAKE notice that unless within three months from May 29, 1908, the persons, if any, who claim any interest in the land hereinafter mentioned make claim in person or in writing to the said land or to some interest therein to W. E. Wait, Esq., Special Officer appointed under section 28 of "The Waste Lands Ordinances, 1897, 1899, 1900, and 1903," at his office at Hill House, Mutwal, Colombo :

Such Special Officer, in pursuance of the powers vested in him by the said Ordinances, will declare by writing under his hand that the said land, to which no claim has been made, is the property of the Crown.

W. E. WAIT,
Special Officer.

Description of the Land referred to.

The land commonly called or known as Kolongahawatta, situated in the village of Ulukulama, in the Nuwaragam tulana of the Nuwaragam korale of the Nuwaragam palata, in the North-Central Province, containing in extent 1 rood and 37 perches, shown as lot 17 in preliminary plan No. 280 and in the annexed certified tracing therefrom, and bounded as follows : on the north by Ulukkulamatisbamba declared Crown, T. P. 150,077 ; on the east by T. P. 150,077 ; on the south by T. P. 150,076, Kolongahawatta belonging to the Crown ; on the west by Ulukkulamatisbamba declared Crown.



Scale of 8 Chains to an Inch.

Situation : Ulukulama village in Nuwaragam korale.

Preliminary plan 280.

Lot.	Name of Land.	Extent. A. R. P.
17	Kolongahawatta	0 1 37

Field Sheet F ⁹ 17-25

Surveyor-General's Office,
Colombo, April 4, 1908.
3,054

J. B. M. RIDOUT,
for Surveyor-General.
Anuradhapura S. O. 25—1908

Notice under "the Waste Lands Ordinances of 1897, 1899, 1900, and 1903."

TAKE notice that unless within three months from May 29, 1908, the persons, if any, who claim any interest in the lands hereinafter mentioned or in any one or more of such lands make claim in person or in writing to the said lands or any of them or to some interest therein to W. E. Wait, Esq., Special Officer appointed under section 28 of "The Waste Lands Ordinances, 1897, 1899, 1900, and 1903," at his office at Hill House, Mutwal, Colombo :

Such Special Officer, in pursuance of the powers vested in him by the said Ordinances, will declare by writing under his hand that the said lands or such of them, as to which no claim has been made, are the property of the Crown.

W. E. WAIT,
Special Officer.

Description of the Lands referred to.

The following lots situated in the village of Tirappane, in the Nachcha tulana of the Ulagalla korale of the Hurulu palata, in the North-Central Province, as described in the annexed certified tracings:—

I.

Preliminary plan 241.

Lot.	Name of Land.	Extent.	
		A.	R. P.
1a	Akkarawela	0	0 1

and bounded as follows : on the north and east by T. P. 216,993, on the south and west by the village limit of Andarawewa.



Scale of 8 Chains to an Inch.

Situation : Tirappane village in Ulagalla korale.

Preliminary plan 241.

Lot.	Name of Land.	Extent.	
		A.	R. P.
1a	Akkarawela	0	0 1

Field Sheet F⁹₅₆₋₆₄

Surveyor-General's Office,
Colombo, January 8, 1908.


J. B. M. RIDOUT,
for Surveyor-General.

II.

Preliminary plan 241.

Lot.	Name of Land.	Extent.	
		A.	R. P.
1b	Akkarawela	0	0 22

and bounded as follows : on the north and east by the village limit of Karuwalagaswewa, on the south by T. P. 216,993, on the west by the village limit of Andarawewa.



Scale of 8 Chains to an Inch.

Situation : Tirappane village in Ulagalla korale.

Preliminary plan 241.

Lot.	Name of Land.	Extent.	
		A.	R. P.
1b	Akkarawela	0	0 22

Field Sheet F⁹₅₆₋₆₄

Surveyor-General's Office,
Colombo, January 8, 1908.

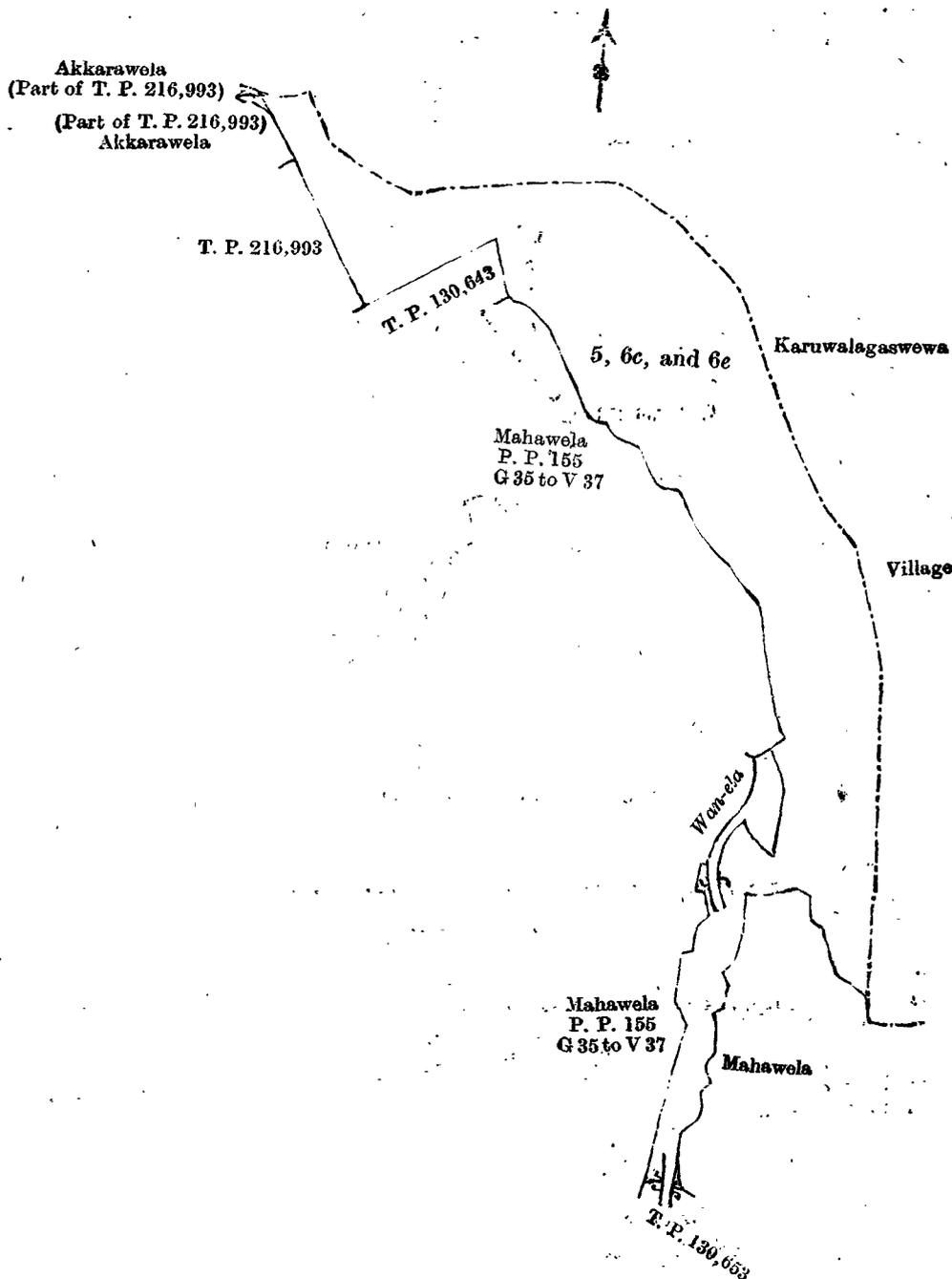
J. B. M. RIDOUT,
Surveyor-General.

III.

Preliminary plan 241.

Lot.	Name of Land.	Extent.		
		A.	R.	P.
5 ..	Dambagahayaya	24	1	37
6c ..	Elagawakele	1	2	0
6e ..	Do.	0	2	0
		<hr/>		
		26	1	37

and bounded as follows : on the north and east by the village limit of Karuwalagaswewa ; on the south by the Mahawela claimed by Naidurala Korala and others, T. P. 130,653; on the west by Mahawela claimed by Naidurala Korala and others (P. P. 155|G 35 to V 37), the Wan-ela, Mahawela claimed by Naidurala Korala and others (P.P. 155|G 35 to V 37); T. P. 130,643, T. P. 216,993, Akkarawela](part of T. P. 216,993).



Scale of 8 Chains to an Inch.

Situation : Tirappane village in Ulagalla korale.

Preliminary plan 241.

Lot.	Name of Land.	Extent.	
		A.	R. P.
5 ..	Dambagahayaya	24	1 37
6c ..	Elagawakele	1	2 0
6e ..	Do.	0	2 0
		<hr/>	<hr/>
		26	1 37

Field Sheet F ⁹ 56-64

Surveyor-General's Office,
Colombo, January 8, 1908.

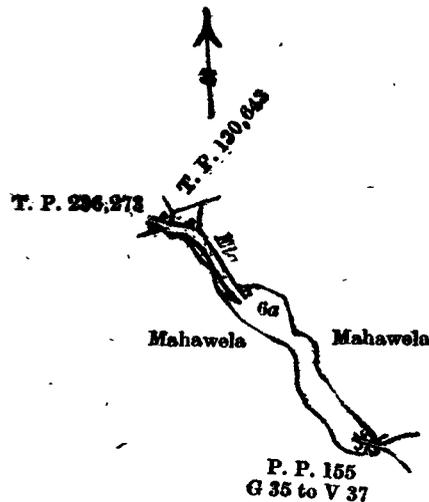
J. B. M. RIDOUT,
for Surveyor-General.

IV.

Preliminary plan 241.

Lot.	Name of Land.	Extent.	
		A.	R. P.
66a ..	Elagawakele (stream reservation) ..	0	3 0

and bounded as follows : on the north by T. P. 236,273, T. P. 130,643, on the east by an ela, Mahawela claimed by Naidurala Korala and others ; on the south and west by Mahawela claimed by Naidurala Korala and others (P. P. 155[G 35 to V 37]).



Scale of 8 Chains to an Inch.

Situation : Tirappane village in Ulagalla korale.

Preliminary plan 241.

Lot.	Name of Land.	Extent.	
		A.	R. P.
6a ..	Elagawakele (stream reservation) ..	0	3 0

Field Sheet F ⁹ 56-64

Surveyor-General's Office,
Colombo, January 8, 1908.

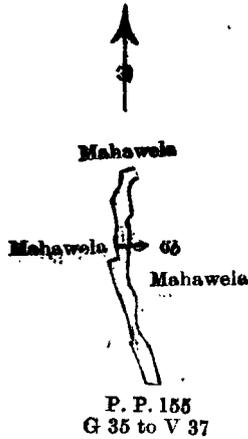
J. B. M. RIDOUT,
for Surveyor-General.

V.

Preliminary plan 241.

Lot.	Name of Land.	Extent.	
		A.	R. P.
6b ..	Elagawakele alias Welweta	0	2 10

and bounded as follows : on the north, east, south, and west by Mahawela claimed by Naidurala Korala and others (P. P. 155[G 35 to V 37]).



Scale of 8 Chains to an Inch.

Situation : Tirappane village in Ulagalla korale.

Preliminary plan 241.

Name of Land.		Extent
		A. R. P.
6b	Elagawakele <i>alias</i> Welweta	0 2 10
Field Sheet F ⁹ 56—64		

Surveyor-General's Office,
Colombo, January 8, 1908.

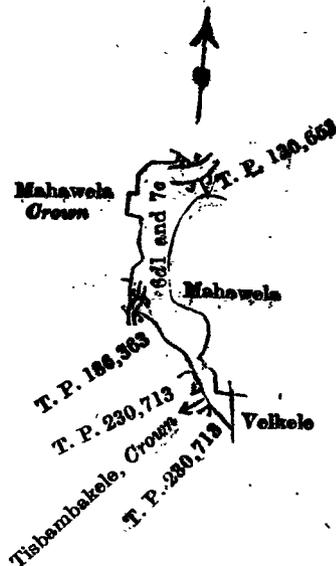
J. B. M. RIMOUT,
for Surveyor-General.

VI.

Preliminary plan 241.

Lot.	Name of Land.	Extent.	
		A.	R. P.
6d1	Mahawela	0	2 12
7c	Welagawamukalana	0	2 26
		<hr/>	<hr/>
		1	0 38

and bounded as follows : on the north by Mahawela belonging to the Crown, T. P. 130,653 ; on the east by Mahawela claimed by Naidurala Korala and others, Velkele claimed by villagers ; on the south by T. P. 230,713, Tisbambakele belonging to the Crown, T. P. 230,713, T. P. 186,363 ; on the west by T. P. 186,363, Mahawela belonging to the Crown.



Scale of 8 Chains to an Inch.

Situation : Tirappane village in Ulagalla korale.

Lot.	Name of Land.	Preliminary plan 241.		
		Extent.		
		A.	R.	P.
6d1 ..	Mahawela ..	0	2	12
7c ..	Welagawamukalana ..	0	2	26
		<hr/>		
		1	0	38

Surveyor-General's Office,
Colombo, January 8, 1908.

Field Sheet F 56-64 9

J. B. M. RIDOUT,
for Surveyor-General.

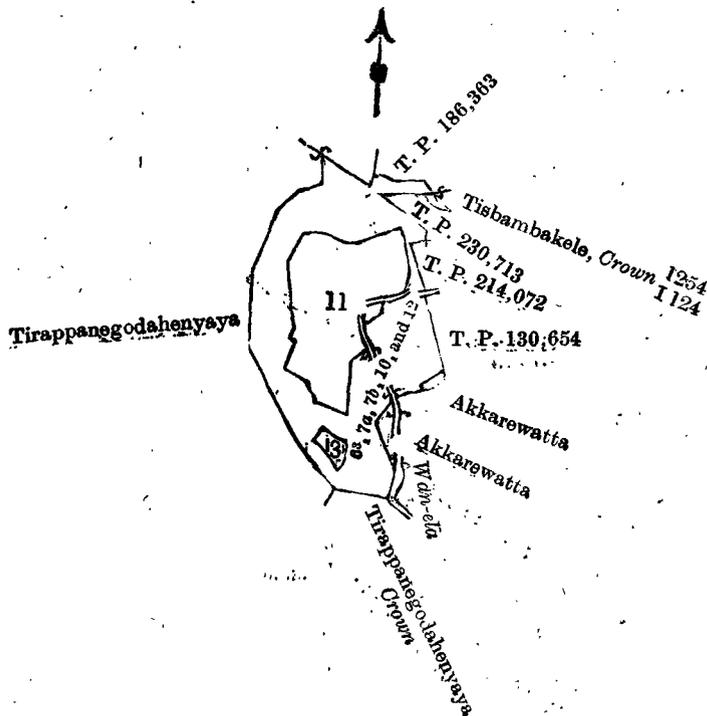
VII.

Lot.	Name of Land.	Preliminary plan 241.		
		Extent.		
		A.	R.	P.
6/3 ..	Mahawela ..	0	0	20
7a ..	Welagawaidama ..	0	1	2
7b ..	Do. ..	0	0	12
10 ..	Tirappanetisbamba ..	0	3	25
12 ..	Do. ..	3	2	14
		<hr/>		
		4	3	33

and bounded as follows : on the north by T. P. 186,363 ; on the east by Tisbambakele belonging to the Crown (P. P. 1,254/I 124), T. P. 230,713, T. P. 214,072, T. P. 130,654, Akkarawatta claimed by Naidurala Korala and others, Akkarawatta claimed by Naidurala ex-Korala, Wan-ela, ; on the south by Tirappanegodahenyaya belonging to the Crown ; on the west by Tirappanegodahenyaya (reserved for communal purposes).

NOTE.—The following lots lying within the above boundaries are excluded from this notice, and their aggregate acreage of 2 acres and 2 roods is not included in the acreage of 4 acres 3 roods and 33 given above:—

Lot.	Name of Land.	Preliminary plan 241.		
		Extent.		
		A.	R.	P.
11 ..	Pahalawatta ..	2	1	20
13 ..	Dewalewatta ..	0	0	20
		<hr/>		
		2	2	0



Scale of 8 Chains to an Inch.

Situation : Tirappane village in Ulagalla korale.

Preliminary plan 241.

Lot.	Name of Land.	Extent.		
		A.	R.	P.
6/3	Mahawela	0	0	20
7a	Welagawaidama	0	1	2
7b	Do.	0	0	12
10	Tirappanetisbamba	0	3	25
12	Do.	3	2	14
		<hr/>		
		4	3	33
<i>Lots excluded.</i>				
11	Pahalawatta	2	1	20
13	Dewalewatta	0	0	20
		<hr/>		
		2	2	0

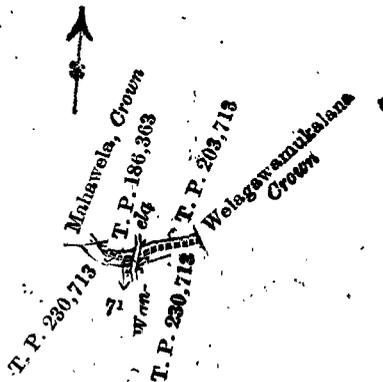
Field Sheets F ⁹ 5-64 & F ¹⁴ 8-16Surveyor-General's Office,
Colombo, January 8, 1908.J. B. M. RIDOUR,
for Surveyor-General.

VIII.

Preliminary plan 241.

Lot.	Name of Land.	Extent.		
		A.	R.	P.
7/1	Tisbambakele (P. P. 1,254/I 124)	0	0	33

and bounded as follows : on the north by Mahawela belonging to the Crown, T. P. 186,363, T. P. 203,713 ;
on the east by Welagawamukalana belonging to the Crown ; on the south and west by T. P. 230,713.



Scale of 8 Chains to an Inch.

Situation : Tirappane village in Ulagalla korale.

Preliminary plan 241.

Lot.	Name of Land.	Extent.		
		A.	R.	P.
7/1	Tisbambakele (P. P. 1,254/I 124)	0	0	33

Field Sheet F ⁹ 56-64

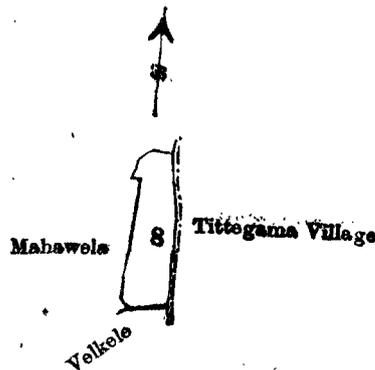
Surveyor-General's Office,
Colombo, January 8, 1908.J. B. M. RIDOUR,
for Surveyor-General.

IX.

Preliminary plan 241.

Lot.	Name of Land.	Extent.		
		A.	R.	P.
8	Tirappanemukalana	1	0	20

and bounded as follows : on the north by Mahawela claimed by Naidurala Korala and others ; on the east by the village limit of Tittegama ; on the south by Velkele claimed by villagers ; on the west by Mahawela claimed by Naidurala Korala and others.



Scale of 8 Chains to an Inch.

Situation : Tirappane village in Ulagalla korale.

Preliminary plan 241.

Lot.	Name of Land.	Extent. A. R. P.
8	Tirappanemakalana ..	1 0 20

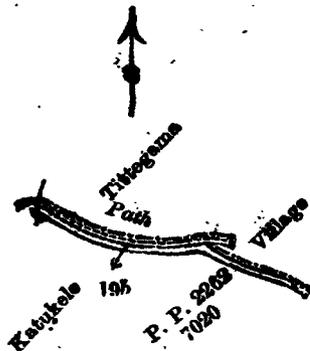
Field Sheet F⁹₅₆₋₆₄Surveyor-General's Office,
Colombo, January 8, 1908.J. B. M. RIDOUR,
for Surveyor-General.

X.

Preliminary plan 241.

Lot.	Name of Land.	Extent. A. R. P.
19b	Katukele (P. P. 2,262/7,019) ..	0 1 8

and bounded as follows : on the north and east by the village limit of Tittigama ; on the south and west by Katukele sold by the Crown (P. P. 2,262/7,020).



Scale of 8 Chains to an Inch.

Situation : Tirappane village in Ulagalla korale.

Preliminary plan 241.

Lot.	Name of Land.	Extent. A. R. P.
19b	Katukele (P. P. 2,262/7,019) ..	0 1 8

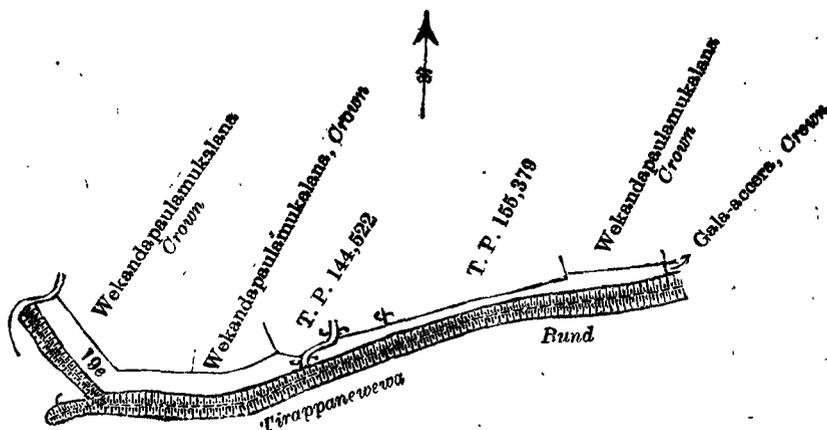
Field Sheet F¹⁴₈₋₁₆Surveyor-General's Office,
Colombo, January 8, 1908.J. B. M. RIDOUR,
for Surveyor-General.

XI.

Preliminary plan 241.

Lot.	Name of Land.	Extent. A. R. P.
19e	Wekandapaulamukalana (bund reservation) ..	2 0 10

and bounded as follows : on the north by Wekandapaulamukalana belonging to the Crown, T. P. 144,522, T. P. 155,379, Wekandapaulamukalana belonging to the Crown ; on the east by Gala-acorra belonging to the Crown ; on the south and west by the bund of Tirappanewewa.



Scale of 8 Chains to an Inch.

Situation : Tirappane village in Ulagalla korale.

Preliminary plan 241.

Lot.	Name of Land.	Extent. A. R. P.
19e	Wekandapaulamukalana (bund reservation)	2 0 10
Field Sheets F 14, F 15 8-16 1-9		

Surveyor-General's Office,
Colombo, January 8, 1908.

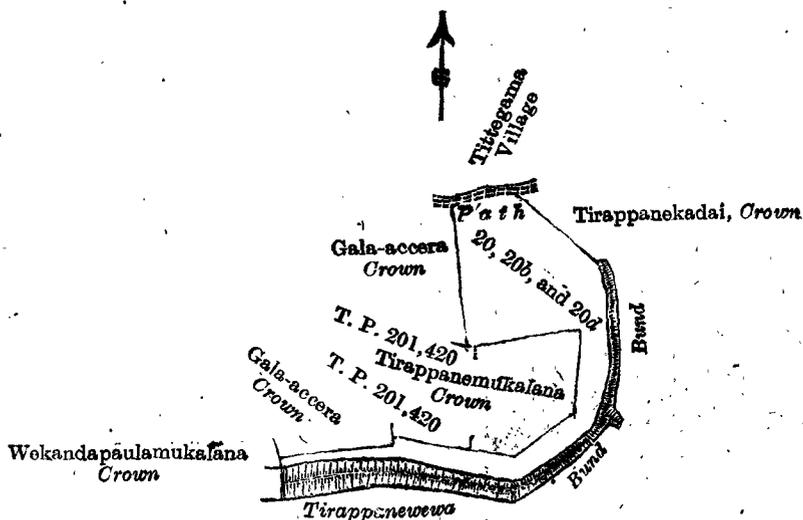
J. B. M. RIDOUT,
for Surveyor-General.

XII.

Preliminary plan 241.

Lot.	Name of Land.	Extent. A. R. P.
20	Tirappanemukalana	2 3 19
20b	Gala-accera	0 0 28
20d	Tirappanemukalana	1 1 10
		4 1 17

and bounded as follows : on the north by the village limit of Tittagama (a path) ; on the east by Tirappanekadai belonging to the Crown, the bund of the Tirappanewewa ; on the south by the bund of the Tirappanewewa ; on the west by Wekandapaulamukalana belonging to the Crown, Gala-accera belonging to the Crown, T. P. 201,420, Tirappanemukalana belonging to the Crown, T. P. 201,420, Gala-accera belonging to the Crown.



Scale of 8 Chains to an Inch.

Situation : Tirappane village in Ulagalla korale.
Preliminary plan 241.

Lot.	Name of Land.	Extent.		
		A.	R.	P.
20 ..	Tirappanemukalana ..	2	3	19
20b ..	Gala-accera ..	0	0	28
20d ..	Tirappanemukalana ..	1	1	10
		<hr/>		
		4	1	17

Field Sheet F₁₋₉¹⁵

Surveyor-General's Office,
Colombo, January 8, 1908.

J. B. M. RIDOUT,
for Surveyor-General.

XIII.

Preliminary plan 241.

Lot.	Name of Land.	Extent.		
		A.	R.	P.
22 ..	Tirappanemukala ^A ..	193	3	3
22d ..	Do. ..	7	2	23
		<hr/>		
		201	1	26

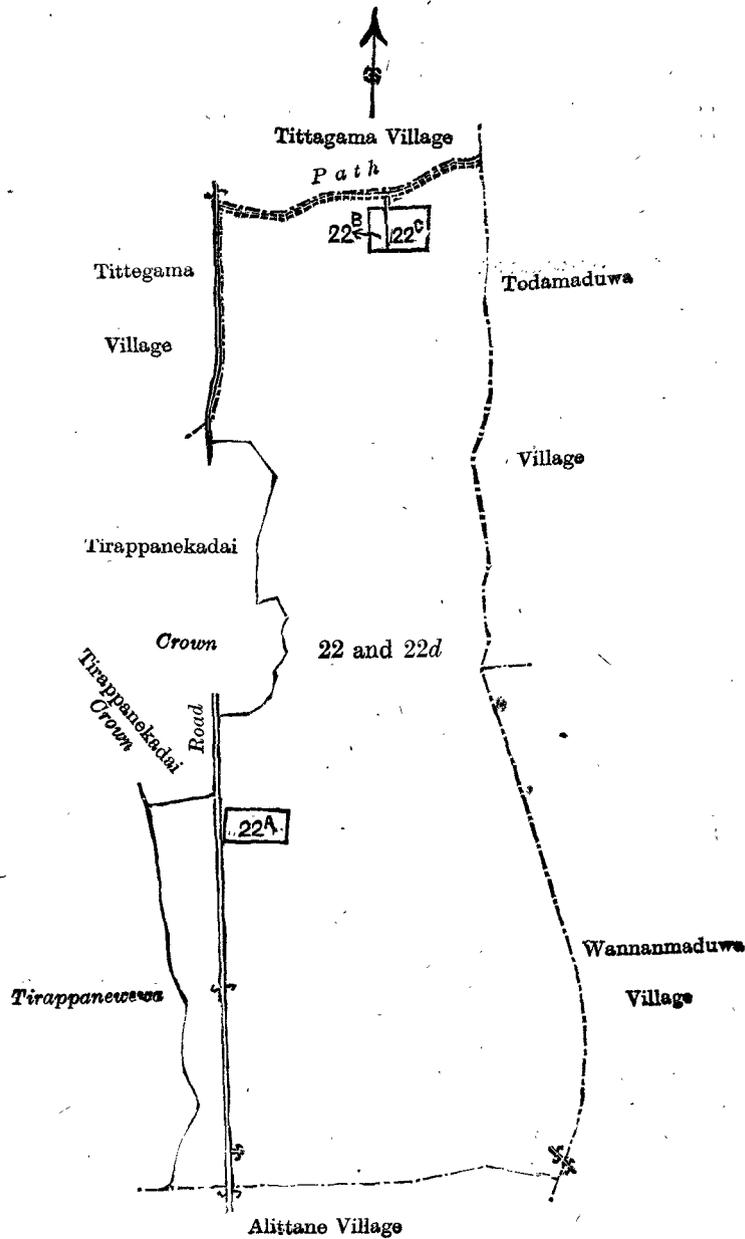
and bounded as follows : on the north by the village limit of Tittagama (a path) ; on the east by the village limit of Todamaduwa, the village limit of Wannanmaduwa ; on the south by the village limit of Alittane ; on the west by the Tirappanewewa, Tirappanekadaï belonging to the Crown, a road, Tirappanekadaï belonging to the Crown, the village limit of Tittagama.

NOTE.—The following lots lying within the above boundaries are excluded from this notice, and their aggregate acreage of 2 acres 3 roods and 19 perches is not included in the acreage of 201 acres 1 rood and 26 perches given above :—

Preliminary plan 241.

Lot.	Name of Land.	Extent.		
		A.	R.	P.
22a ..	Tirappanemukalana (T. P. 209,012) ..	1	0	30
22b ..	Do. ..	0	2	2
22c ..	Do. ..	1	0	27
		<hr/>		
		2	3	19

[For Tracing see page 685.]



Scale of 16 Chains to an Inch.

Situation : Tirappane village in Ulagalla korale.

Preliminary plan 241.

Lot.	Name of Land.	Extent.		
		A.	R.	P.
22	Tirappanemukalana	193	3	3
22d	Do.	7	2	23
		<hr/>		
		201	1	26
		<hr/>		
<i>Lots excluded.</i>				
22a	Tirappanemukalana (T. P. 209,012)	1	0	30
22b	Do.	0	2	2
22c	Do.	1	0	27
		<hr/>		
		2	3	19
		<hr/>		

Field Sheets F 15¹⁻⁹ & F 10⁴⁹⁻⁵⁷

XIV.

Preliminary plan 241.

Lot.	Name of Land.	Extent.		
		A.	R.	P.
23	Koolilaima	0	0	22
24	Tirappanekadai	15	0	14
24a	Kandakuvalava	0	1	22½
24b	Tirappanetisbamba	3	0	34
24i	Kiwattady	0	0	24
24j	Pathiasupathiri	0	0	9
24u	Tirappanegalai	0	0	26
24v	Mulakatanibungalawa	0	0	12½
24w	Tirappaneispittale	0	0	28
25	Resthouse	0	3	7
		20	0	39

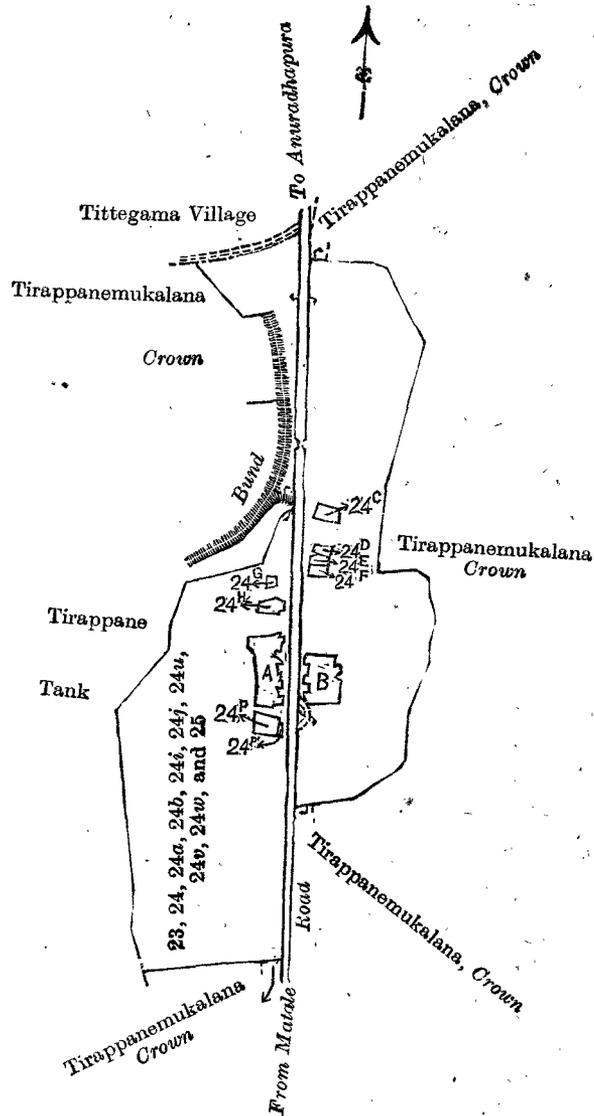
and bounded as follows: on the north by the village limit of Tittagama, the road from Matale to Anuradhapura, Tirappanemukalana belonging to the Crown; on the east by Tirappanemukalana belonging to the Crown; on the south by the Tirappanemukalana belonging to the Crown, the road from Matale to Anuradhapura, Tirappanemukalana belonging to the Crown; on the west by the Tirappane tank, the bund of Tirappane tank, Tirappanemukalana belonging to the Crown.

NOTE.—The following lots lying within the above boundaries are excluded from this notice, and their aggregate acreage of 3 roods and 30 perches is not included in the acreage of 20 acres and 39 perches given above:—

Preliminary plan 241.

Lot.	Name of Land.	Extent.		
		A.	R.	P.
24c	Tirappanekadai	0	0	9
24d	Do.	0	0	5½
24e	Do.	0	0	5
24f	Do.	0	0	5½
24g	Do.	0	0	4½
24h	Do.	0	0	8
24k	Do.	0	0	11
24k1	Do.	0	0	0½
24l	Do.	0	0	14
A 24m	Do.	0	0	10
24n	Do.	0	0	5
24o	Do.	0	0	6
24o1	Do.	0	0	1
24q	Do.	0	0	20
24q1	Do.	0	0	1
24r	Do.	0	0	9
B 24r1	Do.	0	0	1
24s	Do.	0	0	8½
24t	Do.	0	0	10½
24f1	Do.	0	0	1
24p	Do.	0	0	13
24p1	Do.	0	0	1
		0	3	30

[For Tracing see page 687].



Scale of 8 Chains to an Inch.*

Situation : Tirappane village in Ulagalla korale.

Preliminary plan 241.

Lot.	Name of Land.	Extent.		
		A.	R.	P.
23	Koolilaima	0	0	22
24	Tirappanekadai	15	0	14
24	Kandakuvalava	0	1	22½
24b	Tirappanetisbamba	3	0	34
24i	Kiwattady	0	0	24
24j	Pathiasupathiri	0	0	9
24u	Tirappanegalai	0	0	26
24v	Mulakatanibungalawa	0	0	12½
24w	Tirappaneispittale	0	0	28
25	Resthouse	0	3	7
		<hr/>	<hr/>	<hr/>
		20	0	39

Lots excluded.

Lot.	Name of Land.	Extent.		
		A.	R.	P.
24c	Tirappanekadai	0	0	9
24d	Do.	0	0	5½
24e	Do.	0	0	5
24f	Do.	0	0	5½
24g	Do.	0	0	4½
24h	Do.	0	0	8
24k	Do.	0	0	11
24k1	Do.	0	0	0½
24l	Do.	0	0	14
A 24m	Do.	0	0	10
24n	Do.	0	0	5
24o	Do.	0	0	6
24o1	Do.	0	0	1
24q	Do.	0	0	20
24q1	Do.	0	0	1
24r	Do.	0	0	9
B 24r1	Do.	0	0	1½
24s	Do.	0	0	8½
24t	Do.	0	0	10½
24t1	Do.	0	0	1
24p	Do.	0	0	13
24p1	Do.	0	0	1
		0	3	30

Sheet F $\frac{15}{1}$ 5

Surveyor-General's Office,
Colombo, January 8, 1908.

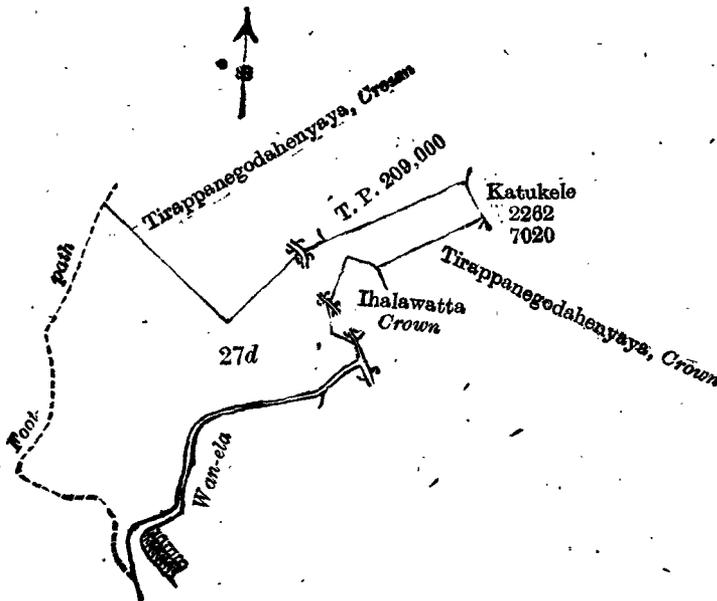
J. B. M. RIDOUT,
for Surveyor-General.

XV.

Preliminary plan 241.

Lot.	Name of Land.	Extent.		
		A.	R.	P.
27d	Tirappanegodahenyaya	10	1	15

and bounded as follows : on the north by Tirappanegodahenyaya belonging to the Crown, T. P. 209,000 ; on the east by Katukele sold by Crown (P. P. 2,262/7,020), Tirappanegodahenyaya belonging to the Crown, Ihalawatta belonging to the Crown, on the south by the Wan-ela, a footpath ; on the west by footpath.



Scale of 8 Chains to an Inch.

Situation : Tirappané village in Ulagalla korale.

Preliminary plan 241.

Lot.	Name of Land.	Extent. A. R. P.
27d	Tirappanegodahenyaya	10 1 15

Field Sheet F ¹⁴
8—16

Surveyor-General's Office,
Colombo, January 8, 1908.

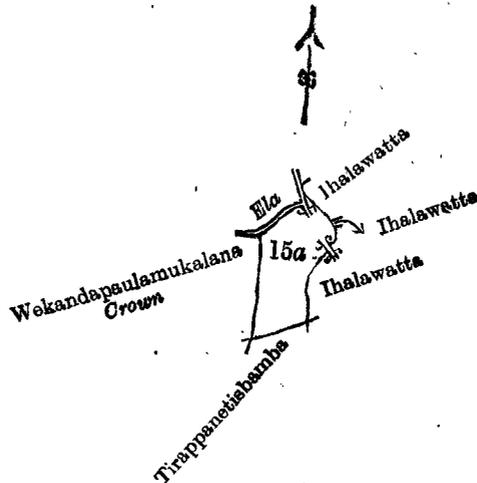
J. B. M. RIDOUT,
for Surveyor-General.

XVI.

Preliminary plan 241.

Lot.	Name of Land.	Extent. A. R. P.
15a	Tirappanetisbamba	1 0 22

and bounded as follows : on the north by an ela, Ihalawatta claimed by Kanattege Kapurala ; on the east Ihalawatta granted at H.I.V. to Andiralage Kadiratte and others ; on the south Tirappanetisbamba sold by Crown to Kapurugamage Appurala, &c.; on the west Wekandapaulamukalana belonging to the Crown.



Scale of 8 Chains to an Inch.

Situation : Tirappané village in Ulagalla korale.

Preliminary plan 241.

Lot.	Name of Land.	Extent. A. R. P.
15a	Tirappanetisbamba	1 0 22

Field Sheet F ¹⁴
8—16

Surveyor-General's Office,
Colombo, February 8, 1908.

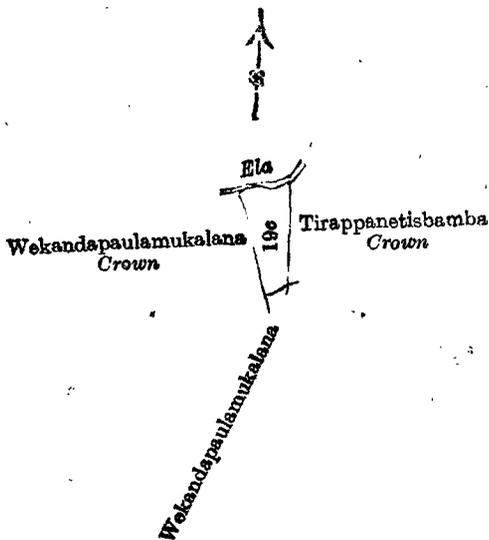
J. B. M. RIDOUT,
for Surveyor-General.

XVII.

Preliminary plan 241.

Lot.	Name of Land.	Extent. A. R. P.
19c	Wekandapaulamukalana	0 2 35

and bounded as follows : on the north by an ela ; on the east by Tirappanetisbamba belonging to the Crown ; on the south by Wekandapaulamukalana sold by the Crown to Kapuruhamige Appurala and others ; on the west by Wekandapaulamukalana belonging to the Crown.



Scale of 8 Chains to an Inch.

Situation : Tirappane village in Ulagalla korale.

Preliminary plan 241.

Lot.	Name of Land.	Extent. A. B. P.
19c	Wekandapaulamukalana	0 2 35

Field Sheet F 14
8-16

Surveyor-General's Office,
Colombo, February 8, 1908.

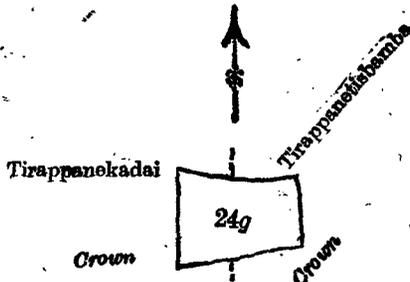
J. B. M. RIDOUT,
for Surveyor-General.

XVIII.

Preliminary plan 241.

Lot.	Name of Land.	Extent. A. B. P.
24g	Tirappanekadai	0 0 4½

and bounded as follows : on the north by Tirappanekadai belonging to the Crown, Tirappanetisbamba belonging to the Crown ; on the east by Tirappanetisbamba belonging to the Crown ; on the south by Tirappanetisbamba belonging to the Crown, Tirappanekadai belonging to the Crown, on the west by Tirappanekadai belonging to the Crown.



Scale of 1 Chain to an Inch.

Situation : Tirappane village in Ulagalla korale.

Preliminary plan 241.

Lot.	Name of Land.	Extent. A. B. P.
24g	Tirappanekadai	0 0 4½

Field Sheet F 15
I 1

Surveyor-General's Office,
Colombo, February 8, 1908.

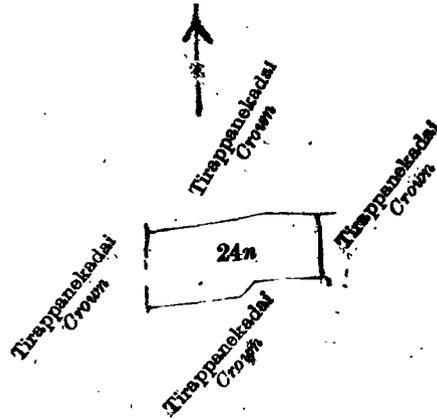
J. B. M. RIDOUT,
for Surveyor-General.

XIX.

Preliminary plan 241.

Lot.	Name of Land.	Extent.	
		A.	R. P.
24n	Tirappanekadai	0	0 5

and bounded as follows: on the north, east, south, and west by Tirappanekadai belonging to the Crown.



Scale of 8 Chains to an Inch.

Situation: Tirappane village in Ulagalla korale.

Preliminary plan 241..

Lot.	Name of Land.	Extent.	
		A.	R. P.
24n	Tirappanekadai	0	0 5
	Field Sheet F	$\frac{15}{1}$	5

Surveyor-General's Office,
Colombo, February 8, 1908.

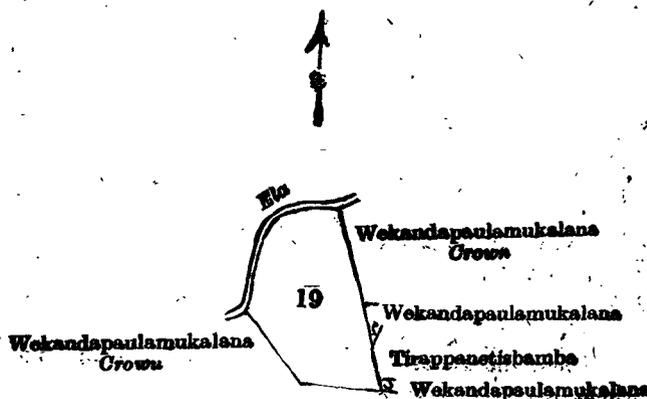
J. B. M. RIDOUT,
for Surveyor-General.

XX.

Preliminary plan 241.

Lot.	Name of Land.	Extent.	
		A.	R. P.
19	Wekandapaulamukalana	2	3 35

and bounded as follows: on the north by an ela; on the east by Wekandapaulamukalana belonging to the Crown, Wekandapaulamukalana sold by Crown to Kapuruhamige Appurala and others, Tirappanetisbamba sold by Crown, Wekandapaulamukalana sold by Crown to Kapuruhamige Appurala and others; on the south by Wekandapaulamukalana belonging to the Crown; on the West by Wekandapaulamukalana belonging to the Crown, an ela.



Scale of 8 Chains to an Inch.

Situation : Tirappane village in Ulagalla korale.

Preliminary plan 241.

Lot.	Name of Land.	Extent. A. B. P.
19	Wekandapaulamukalana	2 2 35

Field Sheet F ¹⁴₈₋₁₆

Surveyor-General's Office,
Colombo, March 24, 1908.

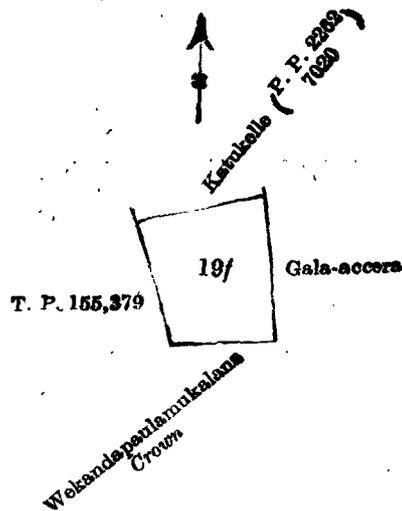
J. B. M. RIDOUT,
for Surveyor-General.

XXI.

Preliminary plan 241.

Lot.	Name of Land.	Extent. A. B. P.
19f	Wekandapaulamukalana	2 2 35

and bounded as follows : on the north by Katukele (P. P. 2,262/7,020) sold by Crown ; on the east by Gala-accera claimed by Crown and P. Gamaralage Velatewewa Lekama and others ; on the south by Wekandapaulamukalana belonging to the Crown ; on the west by T. P. 155,379.



Scale of 8 Chains to an Inch.

Situation : Tirappane village in Ulagalla korale.

Preliminary plan 241.

Lot.	Name of Land.	Extent. A. B. P.
19f	Wekandapaulamukalana	2 2 35

Field Sheets F ¹⁴₈₋₁₆ F ¹⁵₁₋₉

Surveyor-General's Office,
Colombo, March 24, 1908.
3,055

J. B. M. RIDOUT,
for Surveyor-General.
Anuradhapura S. O. 26—1908

Notice under "The Waste Lands Ordinances of 1897, 1899, 1900, and 1903."

TAKE notice that unless within three months from May 29, 1908, the persons, if any, who claim any interest in the lands hereinafter mentioned or in any one or more of such lands make claim in person or in writing to the said lands or any of them or to some interest therein to the Government Agent of the Province of Uva at the Badulla Kachcheri :

Such Government Agent, in pursuance of the powers vested in him by "The Waste Lands Ordinances of 1897, 1899, 1900, and 1903," will declare by writing under his hand that the said lands or such of them, as to which no claim has been made, are the property of the Crown.

H. WHITE,
Government Agent.

Description of the Lands referred to.

The following lots situated in the village of Medagedara, in the Dambawini palata korale of the Udukinda division, in the Province of Uva, as described in the annexed certified tracings:—

I.

Preliminary plan 66.

Lot.	Name of Land.	Extent. A. R. P.
P. P. 3,323/9,297	Agataulpotha	2 0 30

and bounded as follows : on the north by Nayagodellapatana declared to be Crown property, Diurunwela claimed by Diurunpolagedara Mudalihamy and others ; on the east by Agataulpotawatta claimed by Agataulpota Appuhamy and others, Nayagodellepatana declared to be Crown property ; on the south and west by Nayagodellepatana declared to be Crown property.



Scale of 8 Chains to an Inch.

Situation : Medagedara village in Dambawini palata korale of Udukinda division of Badulla District.

Block survey Preliminary plan 66.

Lot.	Name of Land.	Extent. A. R. P.
P.P. 3,323/9;297	Agataulpota	2 0 30

Field Sheet M ¹¹ 24—32

Surveyor-General's Office,
Colombo, February 5, 1908.

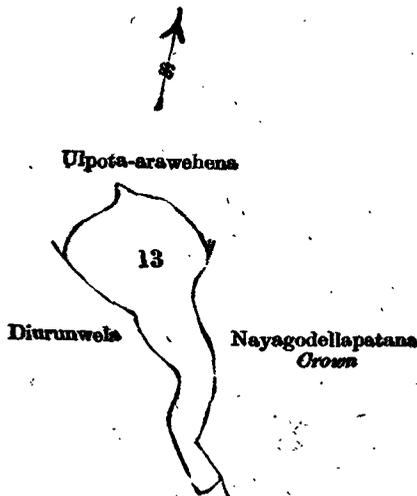
J. B. M. RIMOUR,
for Surveyor-General.

II.

Preliminary plan 66.

Lot.	Name of Land.	Extent. A. R. P.
13	Diurunwelawewa	3 2 2

and bounded as follows : on the north by Ulpota-arawehena belonging to Agataulpota Appuhamy and others ; on the east by Nayagodellepatana declared to be Crown property ; on the south and west by Diurunwela claimed by Diurunpolagedara Mudalihamy and others.



Scale of 8 Chains to an Inch.

Situation: Medagedara village in Dambawini palata korale of Udukinda division of Badulla District.

Block survey preliminary plan 66.

Lot.	Name of Land.	Extent.		
		A.	R.	P.
13	Diuranwelawewa	3	2	2

Field Sheet M ¹²₁₇₋₂₅

Surveyor-General's Office,
Colombo, February 5, 1908.
3,056

J. B. M. RIDOUT,
for Surveyor-General.