

Ceylon Government Gazette

Published by Authority.

No. 6,391 — FRIDAY, JULY 15, 1910.

PART I.—General: Minutes, Proclamations, Appointments, and General Government Notifications.

PART II.—Legal and Judicial.

PART III.—Provincial Administration.

PART IV.—Land Settlement.

PART V.—Mercantile, Marine, Municipal, Local, &c.

Separate paging is given to each Part in order that it may be filed separately.

Part IV.—Land Settlement.

	PAGE		PAGE
Preliminary Notices	809	Final Orders	830

PRELIMINARY NOTICES.

Notice under "The Waste Lands Ordinances of 1897, 1899, 1900, and 1903."

TAKE notice that unless within three months from July 15, 1910, the persons, if any, who claim any interest in the lands hereinafter mentioned or in any one or more of such lands make claim in person or in writing to the said lands or any of them or to some interest therein to M. Stevenson, Esq., Special Officer appointed under section 28 of "The Waste Lands Ordinances of 1897, 1899, 1900, and 1903." at his office at Fort, Colombo :

Such Special Officer, in pursuance of the powers vested in him by the said Ordinances, will declare by writing under his hand that the said lands or such of them, as to which no claim has been made, are the property of the Crown.

M. STEVENSON,
Special Officer.

Description of the Lands referred to.

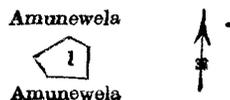
The following lots situated in the village of Hivalgala, in the East Giruwa pattu of the Hambantota District, in the Southern Province, as described in the annexed diagrams :—

I.—Preliminary plan 458. Field sheet : village plan.

Situation : Hivalgala village in East Giruwa pattu of Hambantota District.

Lot.	Name of Land.	Extent, A. R. P.
1 ..	Amunugilma	0 1 9

and bounded as follows : on the north, east, south, and west by Amunewela.



Scale of 8 Chains to an Inch.

Surveyor-General's Office,
Colombo, May 17, 1910.

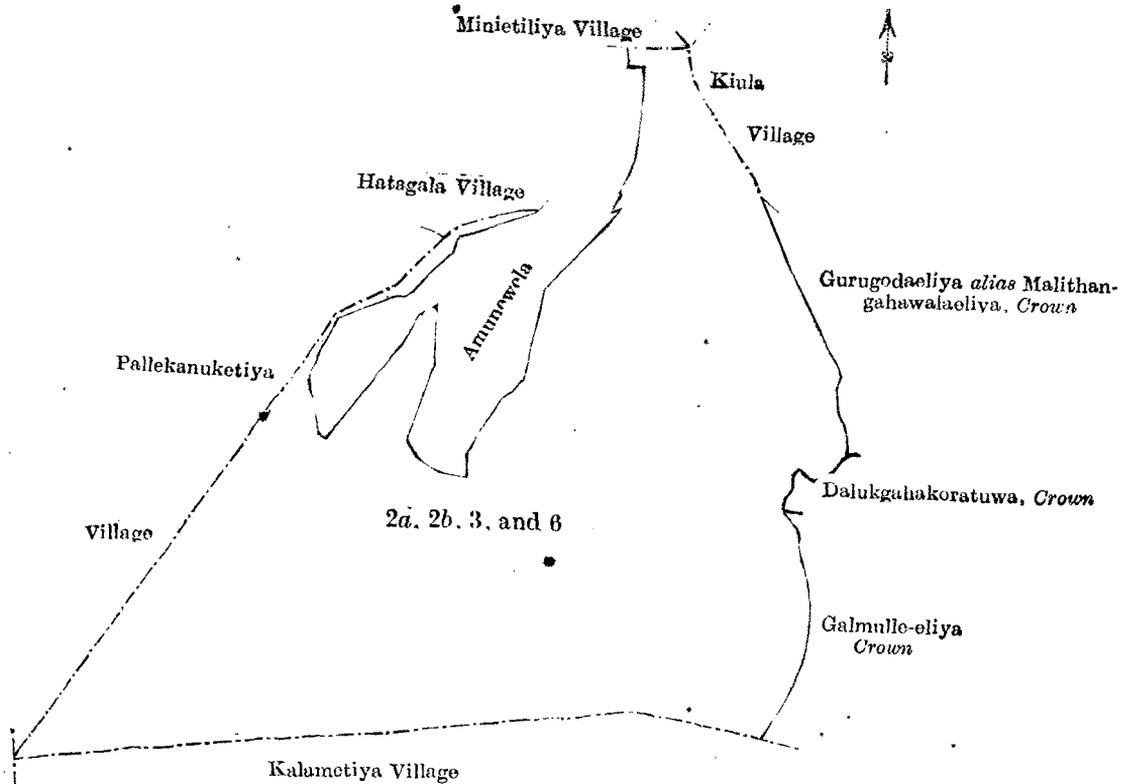
J. B. M. RIDOUT,
for Surveyor-General.

II.—Preliminary plan 458. Field sheet : village plan.

Situation : Hivalgala village in East Giruwa pattu of Hambantota District.

Lot.	Name of Land.	Extent, A. R. P.	Lot.	Name of Land.	Extent, A. R. P.
2a	Amuneweladeniya	11 1 26	6	Kalametiye kalapuwa	771 0 15
2b	Pideniweladeniya	1 0 32			
3	Kalametiye kalapuwa	0 2 32			784 1 25

and bounded as follows : on the north by the village limit of Hatagala, Amunewela, the village limit of Minietiliya ; on the east by the village limit of Kiula, Gurugodaeliya *alias* Malithangahawalaeliya declared to be Crown property under the Waste Lands Ordinances, Dalukgahakoratuwa declared to be Crown property under the Waste Lands Ordinances, Galmulle-eliya declared to be Crown property under the Waste Lands Ordinances ; on the south by the village limit of Kalametiya ; on the west by the village limit of Palle Kanuketiya.



Surveyor-General's Office,
Colombo, May 17, 1910.
3,799

Scale of 32 Chains to an Inch.

J. B. M. RIDOUT,
for Surveyor-General.
Hambantota S. O. 46—1910

Notice under "The Waste Lands Ordinances of 1897, 1899, 1900, and 1903."

TAKE notice that unless within three months from July 15, 1910, the persons, if any, who claim any interest in the land hereinafter mentioned make claim in person or in writing to the said land or to some interest therein to J. M. Davies, Esq., Special Officer appointed under section 28 of "The Waste Lands Ordinances of 1897, 1899, 1900, and 1903," at his office at Fort, Colombo :

Such Special Officer, in pursuance of the powers vested in him by the said Ordinances, will declare by writing under his hand that the land, to which no claim has been made, is the property of the Crown.

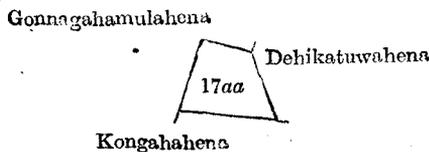
J. M. DAVIES,
Special Officer.

Description of the Land referred to.

The land commonly called or known as Kongahahena (cemetery), situate in the village of Duliyyada, in the Meda Pattu Korale West of the Katugampola hatpattu of the Kurunegala District, in the North-Western Province ; containing in extent 35 perches, shown as lot 17aa in preliminary plan 306, and in the annexed diagram, and bounded as follows : on the north by Gonnagahamulahena claimed by Jayasinhe Patiranalage Velappuhamy and others ; on the east by Dehikatuwehena claimed by Senarat Dissanayake Appuhamilage Elizabeth Perera Hamine ; on the south by Kongahahena claimed by Dehiwattege Demingu Fernando ; on the west by Gonnagahamulahena claimed by Jayasinhe Patiranalage Velappuhamy and others.

Field sheet : village plan I 17/43.

Situation : Duliyyada village in Meda Pattu West Korale of Kurunegala District.



Surveyor-General's Office,
Colombo, February 1, 1910.
3,800

Scale of 4 Chains to an Inch.

H. O. BARNARD,
for Surveyor-General.
Kurunegala S. O. 37—1910

Notice under "The Waste Lands Ordinances of 1897, 1899, 1900, and 1903."

TAKE notice that unless within three months, from July 15, 1910, the persons, if any, who claim any interest in the land hereinafter mentioned make claim in person or in writing to the said land or to some interest therein to J. M. Davies, Esq., Special Officer appointed under section 28 of "The Waste Lands Ordinances of 1897, 1899, 1900, and 1903," at his office at Fort, Colombo :

Such Special Officer, in pursuance of the powers vested in him by the said Ordinances, will declare by writing under his hand that the land, to which no claim has been made, is the property of the Crown.

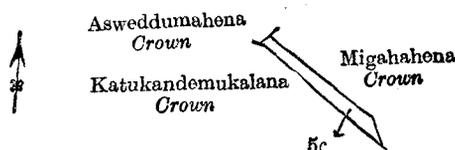
J. M. DAVIES,
Special Officer.

Description of the Land referred to.

The land commonly called or known as Katukandemukalana, situate in the village of Ihalamohottawa, in the Meda Pattu Korale West of the Katugampola hatpattu of the Kurunegala District, in the North-Western Province; containing in extent 1 rood and 6 perches, shown as lot 5c in preliminary plan 342, and in the annexed diagram, and bounded as follows: on the north and east by Migahahena claimed by the Crown; on the south by Katukandemukalana claimed by the Crown; on the west by Asweddumahena claimed by the Crown.

Field sheet: village plan 17/23-24, 31-32.

Situation: Ihalamohottawa village in Meda Pattu West of Kurunegala District.



Scale of 8 Chains to an Inch.

Surveyor-General's Office,
Colombo, April 30, 1910.
3,801

J. B. M. RIDOUT,
for Surveyor-General.
Kurunegala S. O. 38—1910

Notice under "The Waste Lands Ordinances of 1897, 1899, 1900, and 1903."

TAKE notice that unless within three months from July 15, 1910, the persons, if any, who claim any interest in the lands hereinafter mentioned or in any one or more of such lands or to some interest therein make claim in person or in writing to the said lands or any of them or to some interest therein to J. M. Davies, Esq., Special Officer appointed under section 28 of "The Waste Lands Ordinances of 1897, 1899, 1900, and 1903," at his office at Fort, Colombo :

Such Special Officer, in pursuance of the powers vested in him by the said Ordinances, will declare by writing under his hand that the said lands or such of them, as to which no claim has been made, are the property of the Crown.

J. M. DAVIES,
Special Officer.

Description of the Lands referred to.

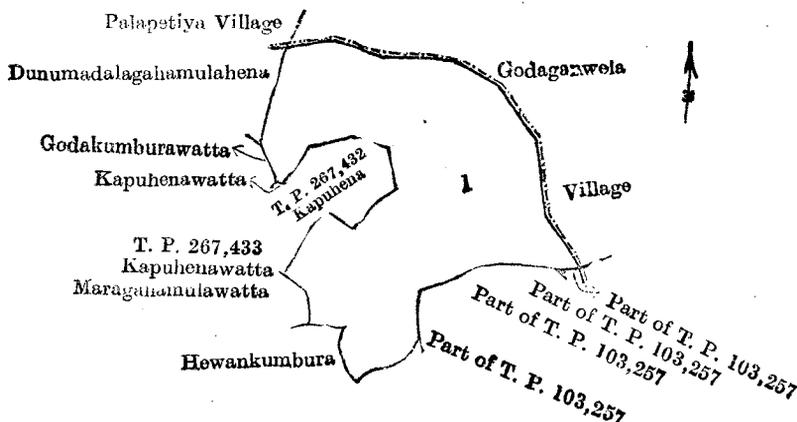
The following lots situated in the village of Bihalpola, in the Yatikaha korale of the Katugampola hatpattu of the Kurunegala District, of the North-Western Province, as described in the annexed diagrams:—

I.—Preliminary plan 203. Field sheet: village plan.

Situation: Bihalpola village in Yatikaha korale of Kurunegala District.

Lot.	Name of Land.	Extent, A. R. P.
1	Dodangahalandehena	10 1 0

and bounded as follows: on the north and east by the village limit of Godaganwela; on the south by part of T. P. 103,257, Hewankumbura claimed by B. M. Bandalubami, Arachehi; on the west by Maragahamulawatta claimed by Ekanayake Mudiyansele Appu Hamy Vidane and others, Kapuhenawatta sold by the Crown (T. P. 267,433), Kapuhena sold by the Crown (T. P. 267,432), Kapuhenawatta sold by the Crown (T. P. 267,433), Godakumburawatta sold by the Crown, Dunumadalagahamulahena sold by the Crown, the village limit of Palapetiya.



Scale of 8 Chains to an Inch.

Surveyor-General's Office,
Colombo, May 10, 1910.

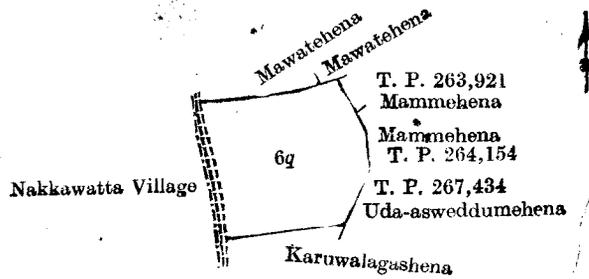
J. B. M. RIDOUT,
for Surveyor-General.

II.—Preliminary plan 203. Field sheet : village plan.

Situation : Bihalpola village in Yatikaha korale of Kurunegala District.

Lot.	Name of Land.	Extent, A. R. P.
6q	Karuwalagashena	3 2 14

and bounded as follows : on the north by Mawatehena sold by the Crown ; on the east by (T. P. 263,921) Mammehena sold by the Crown, Mammehena sold by the Crown (T. P. 264,154), (T. P. 267,434) Uda-asweddumehena sold by the Crown ; on the south by Karuwalagashena sold by the Crown ; on the west by the village limit of Nakkawatta.



Surveyor-General's Office,
Colombo, May 10, 1910.
3,802

Scale of 8 Chains to an Inch.

J. B. M. RIDOUT,
for Surveyor-General.
Kurunegala S. O. 39—1910

Notice under "The Waste Lands Ordinances of 1897, 1899, 1900, and 1903."

TAKE notice that unless within three months from July 15, 1910, the persons, if any, who claim any interest in the lands hereinafter mentioned or in any one or more of such lands make claim in person or in writing to the said lands or any of them or to some interest therein to J. M. Davies, Esq., Special Officer appointed under section 28 of "The Waste Lands Ordinances of 1897, 1899, 1900, and 1903," at his office at Fort, Colombo :

Such Special Officer, in pursuance of the powers vested in him by the said Ordinances, will declare by writing under his hand that the said lands or such of them, as to which no claim has been made, are the property of the Crown.

J. M. DAVIES,
Special Officer.

Description of the Lands referred to.

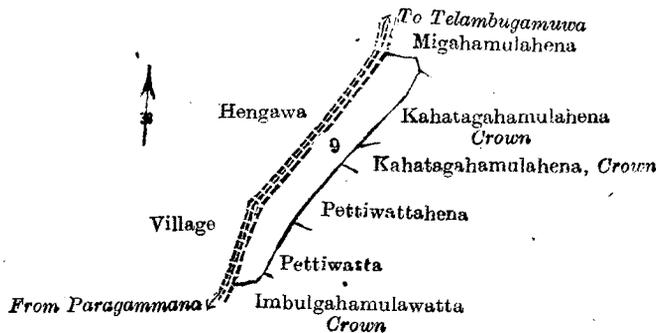
The following lots situated in the village of Dambagahagedera, in the Meda Pattu Korale West of the Katugampola hatpattu of the Kurunegala District, in the North-Western Province, as described in the annexed diagrams :—

I.—Preliminary plan 333. Field sheet : village plan.

Situation : Dambagahagedera village in Meda Pattu West Korale of Kurunegala District.

Lot.	Name of Land.	Extent, A. R. P.
9	Puswelkelemukalana	1 2 16

and bounded as follows : on the north by Migahamulahena sold by the Crown ; on the east by Kahatagahamulahena claimed by the Crown, Pettiwattahena sold by the Crown, Pettiwatta sold by the Crown, Imbulgahamulawatta claimed by the Crown ; on the south by Imbulgahamulawatta claimed by the Crown ; on the west by the road from Paragammana to Telambugamuwa (the village limit of Hengawa).



Surveyor-General's Office,
Colombo, June 13, 1910.

Scale of 8 Chains to an Inch.

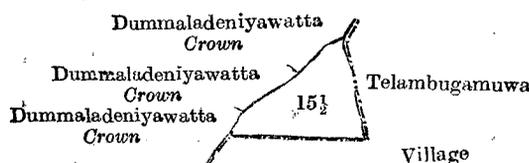
J. B. M. RIDOUT,
for Surveyor-General.

II.—Preliminary plan 333. Field sheet : village plan.

Situation : Dambagahagedera village in Meda Pattu West Korale of Kurunegala District.

Lot.	Name of Land.	Extent, A. R. P.
15½	Dummaladeniyemukalana	1 1 2

and bounded as follows : on the north by Dummaladeniyewatta claimed by the Crown ; on the east and south by the village limit of Telambugamuwa ; on the west by Dummaladeniyewatta claimed by the Crown.



Surveyor-General's Office,
Colombo, June 13, 1910.

Scale of 8 Chains to an Inch.

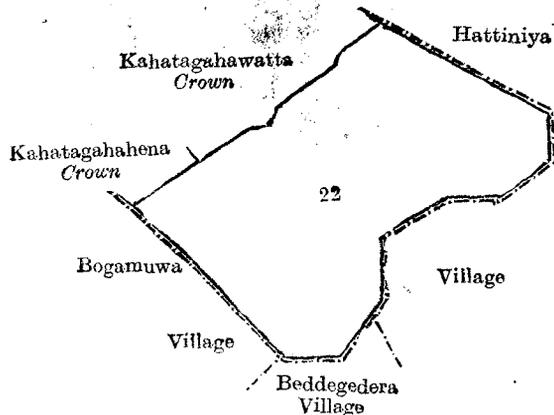
J. B. M. RIDOUT,
for Surveyor-General.

III.—Preliminary plan 333. Field sheet : village plan.

Situation : Dambagahagedera village in Meda Pattu West Korale of Kurunegala District.

Lot.	Name of Land.	Extent, A. R. P.
22	Walawegodamukalana (P. P. 3,314/14,747)	11 3 20

and bounded as follows: on the north by Kahatagahawatta claimed by the Crown, the village limit of Hattiniya; on the east by the village limit of Hattiniya, the village limit of Beddegedara; on the south by the village limit of Beddegedara, the village limit of Bogamuwa; on the west by the village limit of Bogamuwa, Kahatagahahena claimed by the Crown.



Surveyor-General's Office,
Colombo, June 13, 1910.
3,803

Scale of 8 Chains to an Inch.

J. B. M. RIDOUT,
for Surveyor-General.
Kurunegala.S. O. 40—1910

Notice under "The Waste Lands Ordinances of 1897, 1899, 1900, and 1903."

TAKE notice that unless within three months from July 15, 1910, the persons, if any, who claim any interest in the lands hereinafter mentioned or in any one or more of such lands make claim in person or in writing to the said lands or any of them or to some interest therein to J. M. Davies, Esq., Special Officer appointed under section 28 of "The Waste Lands Ordinances of 1897, 1899, 1900, and 1903," at his office at Fort, Colombo :

Such Special Officer, in pursuance of the powers vested in him by the said Ordinances, will declare by writing under his hand that the said lands or such of them, as to which no claim has been made, are the property of the Crown.

Description of the Lands referred to.

J. M. DAVIES,
Special Officer.

The following lots situated in the village of Iriyagolla, in the Meda Pattu West of the Katugampola hatpattu of the Kurunegala District, in the North-Western Province, as described in the annexed diagrams :—

I.—Preliminary plan 300. Field sheet : village plan I/17/5-6, 13-14, I/17/21-22, 29-30, &c.
Situation : Iriyagolla village in Meda Pattu West Korale of Kurunegala District.

Lot.	Name of Land.	Extent, A. R. P.
23e	Path	0 1 10
23j	Road	0 0 2
29j	Talgahamulahena (road)	0 0 11
		0 1 23

and bounded as follows: on the north by Milagahamulawatta claimed by the Crown, Migahamulawatta claimed by Singhappuhamy Arachchi, Migahamulawatta claimed by Imia Mudiyansele Singappu, Migahamulawatta claimed by the Crown, Talgahamulahena claimed by the Crown; on the east by Dambayawatta claimed by the Crown; on the south by Badulagahamulahena claimed by the Crown; on the west by the village limit of Minuwangomuwa.



Surveyor-General's Office,
Colombo, June 7, 1910.

Scale of 8 Chains to an Inch.

J. B. M. RIDOUT,
for Surveyor-General.

II.—Preliminary plan 300. Field sheet : village plan I/17/5-6, 13-14, I, 17/21-22, 29-30, &c.
Situation : Iriyagolla village in Meda Pattu West Korale of Kurunegala District.

Lot.	Name of Land.	Extent, A. R. P.
30b	Road	0 0 14

and bounded as follows: on the north by Delgahamulawatta sold by the Crown, Delgahamulahena sold by the Crown; on the east by Delgahawatta claimed by E. M. Ranhamy and others; on the south by Ambagahamulahena claimed by the Crown, Delgahamulawatta claimed by the Crown, Welipennagahamulawatta claimed by the Crown; on the west by Siyambalagahamulawatta claimed by Manelhamy Vedarala and others.

Description of the Lands referred to.

The following lots situated in the village of Liniyawatta, in the Udukaha Korale West of the Dambadeni hatpattu of the Kurunegala District, in the North-Western Province, as described in the annexed diagrams :—

I.—Preliminary plan 77. Field sheet I/18/4-12.

Situation : Liniyawatta village in Udukaha Korale West of Kurunegala District.

Lot.	Name of Land.	Extent, A. R. P.
8e21	Tawalanpolahena and Tibbotuhena	4 1 20

and bounded as follows : on the north by Galwangiawatta sold by the Crown, Kehelkotukandemukalana declared to be Crown property under the Waste Lands Ordinances ; on the east by Viharekandemukalana declared to be Crown property under the Waste Lands Ordinances, Viharekanda claimed by Liniyawatta Pansala ; on the south by Kandehena claimed by the Crown ; on the west by Tawalanpolawatta sold by the Crown, Tibbotuhewatta sold by the Crown, Galwangiawattehena sold by the Crown.



Surveyor-General's Office,
Colombo, March 18, 1910.

Scale of 8 Chains to an Inch.

J. B. M. RIDOUT,
for Surveyor-General.

II.—Preliminary plan 77. Field sheet I/18/4-12.

Situation : Liniyawatta village in Udukaha Korale West of Kurunegala District.

Lot.	Name of Land.	Extent, A. R. P.
8e5	Dalukgollahena	0 1 6

and bounded as follows : on the north by Dalukgollahena claimed by the Crown ; on the east by Dangolewatta claimed by N. Naidelage Singo Naide and others ; on the south and west by Dalukgollahena claimed by the Crown.



Surveyor-General's Office,
Colombo, March 18, 1910.

Scale of 8 Chains to an Inch.

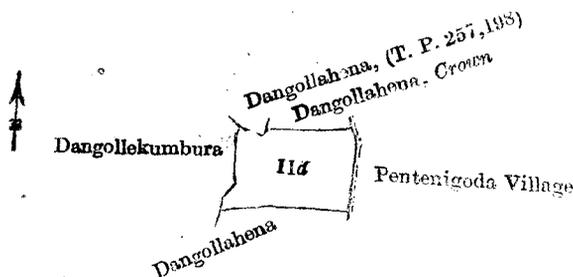
J. B. M. RIDOUT,
for Surveyor-General.

III.—Preliminary plan 77. Field sheet I/18/4-12.

Situation : Liniyawatta village in Udukaha Korale West of Kurunegala District.

Lot.	Name of Land.	Extent, A. R. P.
11d	Dangollahena	1 2 32

and bounded as follows : on the north by Dangollahena sold by the Crown (T. P. 257,198), Dangollahena claimed by the Crown ; on the east by the village limit of Pentenigoda ; on the south by Dangollahena sold by the Crown ; on the west by Dangollekumbura claimed by Kirinda Veda Naidalage Kiri Naide.



Surveyor-General's Office,
Colombo, March 18, 1910.

Scale of 8 Chains to an Inch.

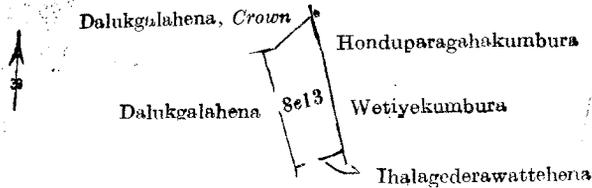
J. B. M. RIDOUT,
for Surveyor-General.

IV.—Preliminary plan 77. Field sheet I/18/4-12.

Situation : Liniyawatta village in Udukaha Korale West of Kurunegala District.

Lot.	Name of Land.	Extent, A. R. P.
Se13	Watiyakumburehena	1 1 1

and bounded as follows : on the north by Dalukgalahena claimed by the Crown ; on the east by Honduparagahakumbura claimed by Ranambara Arachchilage Appu Naide and others, Wetiyeakumbura claimed by Patirada Mudiyansele Mudalihamy ; on the south by Thalagedarawattehena sold by the Crown ; on the west by Dalukgalahena claimed by Dalukganaralalage Dingiri Banda and others.



Surveyor-General's Office,
Colombo, March 18, 1910.
3,805

Scale of 8 Chains to an Inch.

J. B. M. RIDOUT,
for Surveyor-General.
Kurunegala S. O. 42—1910

Notice under "The Waste Lands Ordinances of 1897, 1899, 1900, and 1903."

TAKE notice that unless within three months from July 15, 1910, the persons, if any, who claim any interest in the lands hereinafter mentioned or in any one or more of such lands or to some interest therein make claim in person or in writing to the said lands or any of them or to some interest therein to John Still, Esq., Special Officer appointed under section 28 of "The Waste Lands Ordinances of 1897, 1899, 1900, and 1903," at his office at Fort, Colombo :

Such Special Officer, in pursuance of the powers vested in him by the said Ordinances, will declare by writing under his hand that the said lands or such of them, as to which no claim has been made, are the property of the Crown.

JOHN STILL,
Special Officer.

Description of the Lands referred to.

The following lots situated in the village of Talgehewa, in the Pahala Kende tulana of the Kende korale of the Nuwaragam palata, in the North-Central Province, as described in the annexed diagram :—

Preliminary plan 533. Field sheets C/25/50, C/25/57, C/25/58, C/25/59, F/5/1, F/5/2, and F/5/3.

Situation : Talgehewa village in Kende korale of Nuwarakalawiya District.

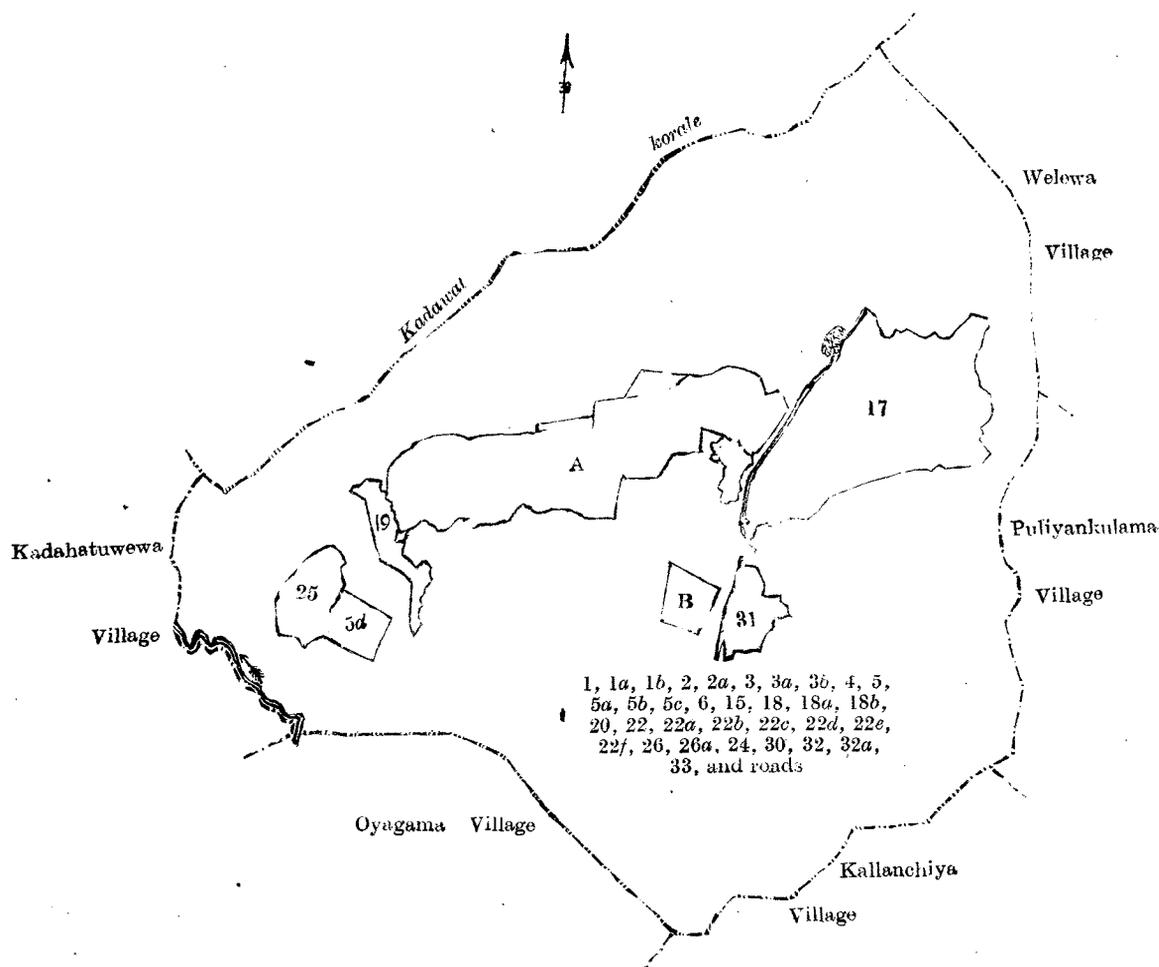
Lot.	Name of Land.	Extent, A. R. P.
1	Weerasolemukalana	125 0 34
1a	Do.	80 3 10
1b	Do. (reservation)	3 0 32
2	Bogahalanda	21 2 36
2a	Do.	58 2 2
3	Ahatugahahena	3 0 17
3a	Do.	57 1 30
3b	Do. (bund reservation)	0 2 9
4	Siyambalagahavihena	3 0 10
5	Palugahamukalana	222 3 15
5a	Do. (bund reservation)	0 2 0
5b	Do. (do.)	0 1 39
5c	Do. (do.)	1 3 30
6	Ichemarachena	16 3 6
15	Kumbukgahamukalana	0 0 19
18	Dambagahahena	287 0 14
18a	Do. (pinpara reservation)	2 3 28
18b	Do. (bund reservation)	0 2 30
20	Talgahawetisbamba	3 1 4
22	Siyambalagahahena	12 0 2
22a	Do. (bund reservation)	0 3 2
22b	Do.	0 2 34
22c	Do. (reservation)	0 1 33
22d	Do. (reservation for ela)	0 1 0
22e	Do. (reservation)	4 1 0
22f	Do. (do.)	0 0 12
24	Talgehewahompola	0 1 5
26	Dambagahahena	3 2 1
26a	Do.	0 0 39
30	Kudawedibima	1 3 3
32	Galgodamukalana	141 0 15
32a	Do. (pinpara reservation)	1 1 32
33	Karuwalagahahena	4 1 29
—	Roads	5 3 37

1,067 2 9

and bounded as follows : on the north by the boundary of the Kadawat korale ; on the east by the village limit of Welewa, the village limit of Puliyankulama ; on the south by the village limit of Kallanchiya, the village limit of Oyagama ; on the west by the village limit of Kadahatuwewa.

NOTE.—The following lots lying within the above boundaries are excluded from this notice, and their aggregate acreage of 227 acres 3 roods and 11 perches is not included in the acreage of 1,067 acres 2 roods and 9 perches given above :—

Lot.	Name of Land.	Extent, A. R. P.
5d	Palugahamukalana	7 0 2
A 7	Pahalawelakumbura	34 0 4
A 8	T. Ps. 171,623, 155,335, &c.	25 2 26
A 8a	Part of T. P. 257,859	0 0 29
A 9	Pahalawelakumbura (part of P. P. 2,477/7,682)	1 0 6
A 10	Bogahalandehena (T. P. 31,150)	1 2 19
A 11	Pahalawelakumbura	0 0 14
A 12	Do.	0 0 39
A 13	Kumbukgahamukalana (T. P. 232,735, &c.)	6 1 23
A 14	Kumbukgahamukalana	0 0 11
A 16	Ihalakotuwayal	19 2 32
A 20a	Talgehewetisbamba	0 0 12
A 21	Siyambalahawatta	3 2 30
A 23	Talgehewepallivasal	0 0 13
A 1c	Weerasolemukalana (part of 257,859)	2 0 30
A 2b	Bogahalanda (part of T. P. 257,859)	1 0 24
17	Talgehewewewa (tank)	87 3 35
19	Walwetiawewa (tank)	8 0 11
25	Kumbukgahawela	11 3 32
B 27	Palugahamukalana (part of T. P. 155,341)	1 2 10
B 28	Kudawela (part of T. P. 155,341)	5 0 17
B 29	Kudawela	0 0 3
31	Kudawewa (tank)	9 3 29
		227 3 11



Scale of 32 Chains to an Inch.

Surveyor-General's Office,
Colombo, June 4, 1910.

3,806

J. B. M. RIDOUT,
for Surveyor-General.
Anuradhapura S. O. 21—1910
D 2

Notice under "The Waste Lands Ordinances of 1897, 1899, 1900, and 1903."

TAKE notice that unless within three months from July 15, 1910, the persons, if any, who claim any interest in the lands hereinafter mentioned or in any one or more of such lands make claim in person or in writing to the said lands or any of them or to some interest therein to John Still, Esq., Special Officer appointed under section 28 of "The Waste Lands Ordinances of 1897, 1899, 1900, and 1903," at his office at Fort, Colombo :

Such Special Officer, in pursuance of the powers vested in him by the said Ordinances, will declare by writing under his hand that the said lands or such of them, as to which no claim has been made, are the property of the Crown.

JOHN STILL,
Special Officer.

Description of the Lands referred to.

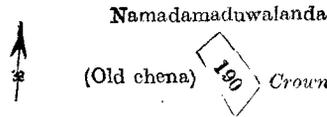
The following lots situated in the village of Namadamaduwa, in the Wilachchiya korale of the Nuwaragam palata, in the North-Central Province, as described in the annexed diagrams :—

I.—Topographical preliminary plan 2.

Situation : Namadamaduwa village in Wilachchiya korale of Nuwaragam palata.

Lot.	Name of Land.	Extent, A. R. P.
190	Namadadamuwepaluwatta	0 1 22

and bounded as follows : on the north, east, south, and west by Namadamaduwalanda declared to be Crown property under the Waste Lands Ordinances.



Surveyor-General's Office,
Colombo, June 13, 1910.

Scale of 8 Chains to an Inch.

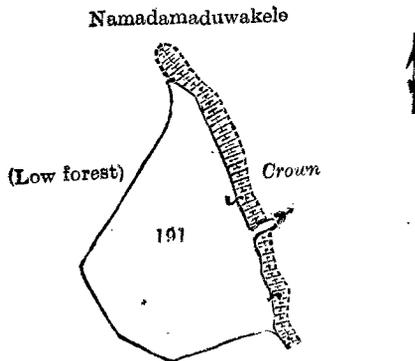
J. B. M. RIDOUT,
for Surveyor-General.

II.—Topographical preliminary plan 2.

Situation : Namadamaduwa village in Wilachchiya korale of Nuwaragam palata.

Lot.	Name of Land.	Extent, A. R. P.
191	Namadadamuwawewa	6 1 5

and bounded as follows : on the north, east, south, and west by Namadamaduwakele declared to be Crown property under the Waste Lands Ordinances.



Surveyor-General's Office,
Colombo, June 13, 1910.
3,807

Scale of 8 Chains to an Inch.

J. B. M. RIDOUT,
for Surveyor-General.
Anuradhapura S. O. 22—1910

Notice under "The Waste Lands Ordinances of 1897, 1899, 1900, and 1903."

TAKE notice that unless within three months from July 15, 1910, the persons, if any, who claim any interest in the lands hereinafter mentioned or in any one or more of such lands or to some interest therein make claim in person or in writing to the said lands or any of them or to some interest therein to John Still, Esq., Special Officer appointed under section 28 of "The Waste Lands Ordinances of 1897, 1899, 1900, and 1903," at his office at Fort, Colombo :

Such Special Officer, in pursuance of the powers vested in him by the said Ordinances, will declare by writing under his hand that the said lands or such of them, as to which no claim has been made, are the property of the Crown.

JOHN STILL,
Special Officer.

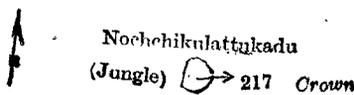
The following lots situated in the village of Nochchikulam, in the Wilachchiya korale of the Nuwaragam palata, in the North-Central Province, as described in the annexed diagrams :—

I.—Topographical preliminary plan 2.

Situation : Nochchikulam village in Wilachchiya korale of Nuwaragam palata.

Lot.	Name of Land.	Extent, A. R. P.
217	Nochchikulattuppalamvalavu	0 0 24

and bounded as follows : on the north, east, south, and west by Nochchikulattukadu (jungle) declared to be Crown property under the Waste Lands Ordinances.



Surveyor-General's Office,
Colombo, June 13, 1910.

Scale of 8 Chains to an Inch.

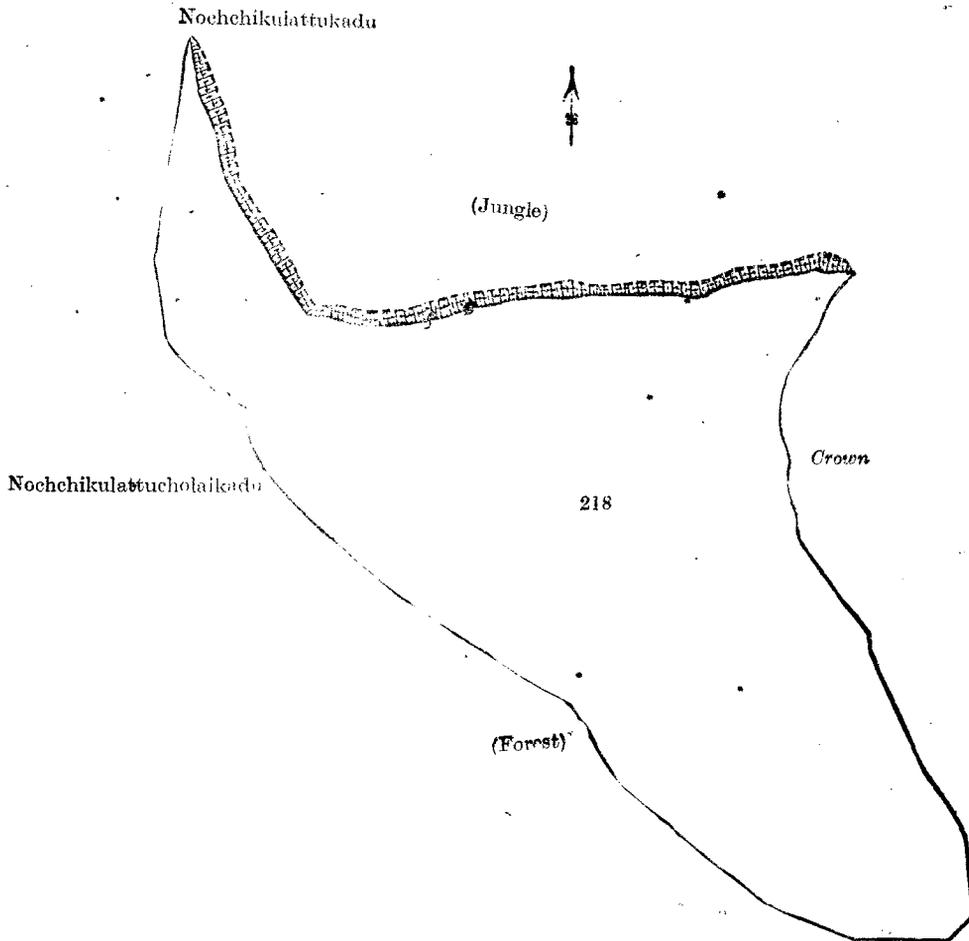
J. B. M. RIDOUT,
for Surveyor-General.

II.—Topographical preliminary plan 2.

Situation : Nochchikulam village in Wilachchiya korale of Nuwaragam palata.

Lot.	Name of Land.	Extent, A. R. P.
218	Nochchikulam (tank)	52 0 26

* and bounded as follows : on the north and east by Nochchikulattukadu (jungle) declared to be Crown property under the Waste Lands Ordinances ; on the south and west by Nochchikulattucholaikadu declared to be Crown property under the Waste Lands Ordinances.



Surveyor-General's Office,
Colombo, June 13, 1910.
3,808

Scale of 8 Chains to an Inch.

J. B. M. RIDOUT,
for Surveyor-General.
Anuradhapura S. O. 23—1910

Notice under "The Waste Lands Ordinances of 1897, 1899, 1900, and 1903."

TAKE notice that unless within three months from July 15, 1910, the persons, if any, who claim any interest in the lands hereinafter mentioned or in any one or more of such lands or to some interest therein make claim in person or in writing to the said lands or any of them or to some interest therein to John Still, Esq., Special Officer appointed under section 28 of "The Waste Lands Ordinances of 1897, 1899, 1900, and 1903," at his office at Fort, Colombo :

Such Special Officer, in pursuance of the powers vested in him by the said Ordinances, will declare by writing under his hand that the said lands or such of them, as to which no claim has been made, are the property of the Crown.

JOHN STILL,
Special Officer.

Description of the Lands referred to.

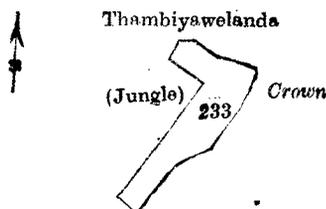
The following lots situated in the village of Thambiyawa, in the Wilachchiya korale of the Nuwaragam palata, in the North-Central Province, as described in the annexed diagrams :—

I.—Topographical preliminary plan-2.

Situation : Thambiyawa village in Wilachchiya korale of Nuwaragam palata.

Lot.	Name of Land.	Extent, A. R. P.
233	Thambiyawewela (abandoned)	1 1 5

and bounded as follows : on the north, east, south, and west by Thambiyawelanda (jungle) declared to be Crown property under the Waste Lands Ordinances.



Surveyor-General's Office,
Colombo, June 13, 1910.

Scale of 8 Chains to an Inch.

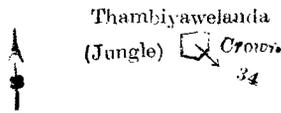
J. B. M. RIDOUT,
for Surveyor-General.

II.—Topographical preliminary plan 2.

Situation : Thambiyawa village in Wilachchiya korale of Nuwaragam palata.

Lot.	Name of Land.	Extent, A. R. P.
234	Thambiyawewatta (abandoned garden)	0 0 18

and bounded as follows : on the north, east, south, and west by Thambiyawelanda (jungle) declared to be Crown property under the Waste Lands Ordinances.



Surveyor-General's Office,
Colombo, June 13, 1910.

Scale of 8 Chains to an Inch.

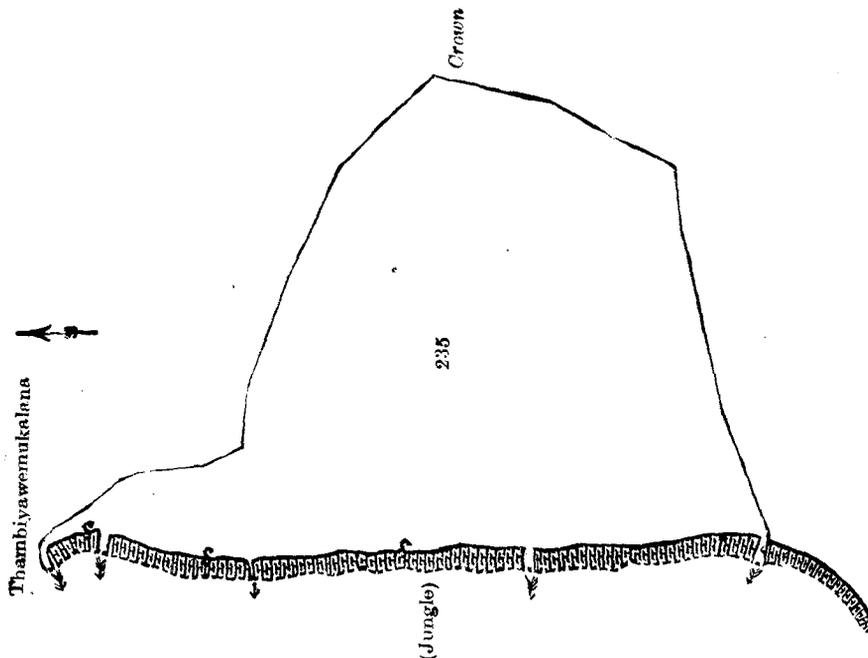
J. B. M. RIDOUT,
for Surveyor-General.

III.—Topographical preliminary plan 2.

Situation : Tambiyawa village in Wilachchiya korale of Nuwaragam palata.

Lot.	Name of Land.	Extent, A. R. P.
235	Tambiyawewewa	38 2 0

and bounded as follows : on the north, east, south, and west by Thambiyawemukulana (jungle) declared to be Crown property under the Waste Lands Ordinances.



Surveyor-General's Office,
Colombo, June 13, 1910.
3,809

Scale of 8 Chains to an Inch.

J. B. M. RIDOUT,
for Surveyor-General.
Anuradhapura S. O. 24—1910

Notice under "The Waste Lands Ordinances of 1897, 1899, 1900, and 1903."

TAKE notice that unless within three months from July 15, 1910, the persons, if any, who claim any interest in the lands hereinafter mentioned or in any one or more of such lands or to some interest therein make claim in person or in writing to the said lands or any of them or to some interest therein to the Government Agent of the Province of Sabaragamuwa at the Ratnapura Kachcheri :

Such Government Agent, in pursuance of the powers vested in him by the said Ordinances, will declare by writing under his hand that the said lands or such of them, as to which no claim has been made, are the property of the Crown.

G. COOKSON,
Government Agent.

Description of the Lands referred to.

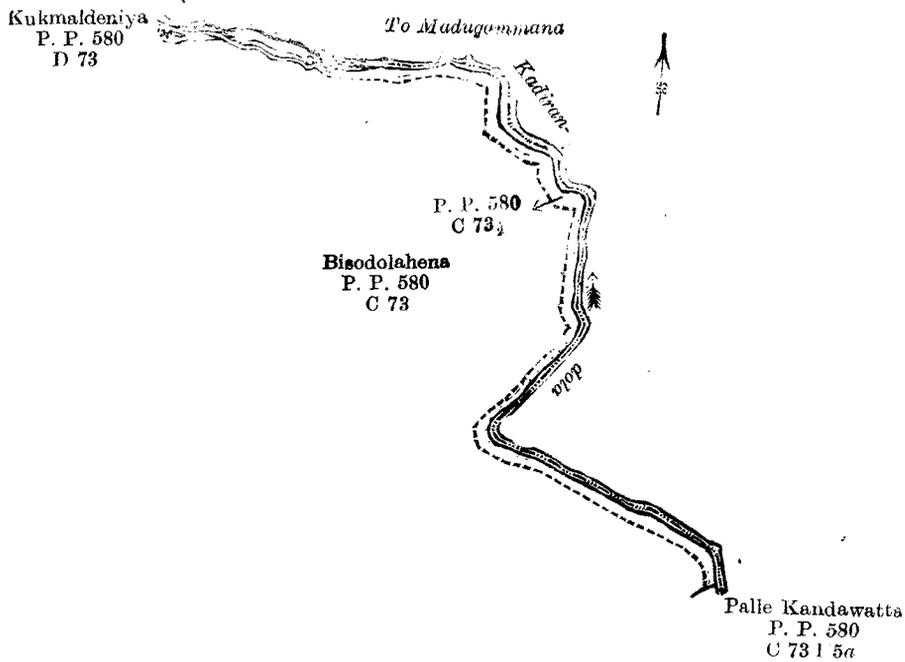
The following lots situated in the village of Kendangamuwa, in the Palle pattuwa of the Kuruwiti korale, in the District of Ratnapura, Province of Sabaragamuwa, as described in the annexed certified tracings :—

I.—Preliminary plan 580.

Situation : Kendangamuwa village in Palle pattu of Kuruwiti korale in Ratnapura District.

Lot.	Name of Land.	Extent, A. R. P.
C 73½	Bisodolahena	9 3 2

and bounded as follows : on the north by the Kadiran-dola ; on the east by the Kadiran-dola ; on the south by Pallekandawatta (lot 580/C 73½a), Bisodolahena (lot 580/C 73) ; and on the west by Bisodolahena (lot 580/C 73), and Kukmal-deniya (lot 580/D 73).



Surveyor-General's Office,
Colombo, April 28, 1910.

Scale of 16 Chains to an Inch.

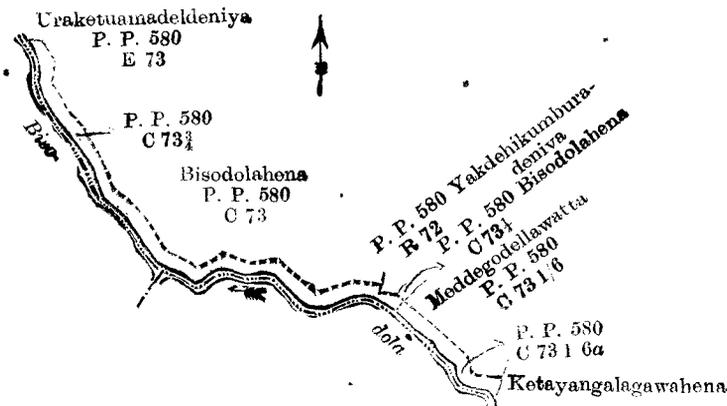
W. C. S. INGLES,
for Surveyor-General.

II.—Preliminary plan 580.

Situation : Kendangamuwa village in Palle pattu of Kuruwiti korale in Ratnapura District.

Lot.	Name of Land.	Extent, A. R. P.
C 73 $\frac{3}{4}$	Bisodolahena	4 2 24
C 73 $\frac{1}{4}$ a	Meddegodellawatta <i>alias</i> Buluwewatta	1 1 4
		5 3 28

and bounded as follows : on the north by Uraketnamadeldeniya (lot 580/E 73), Bisodolahena (lot 580/C 73), Yakdehikumburedeniya (lot 580/R 72), Bisodolahena (lot 580/C 73 $\frac{1}{4}$), Meddegodellawatta (lot 580/C 73 $\frac{3}{4}$) : on the east by Ketayangalagawahena ; and on the south and west by the Bisodola.



Surveyor-General's Office,
Colombo, April 28, 1910.

Scale of 16 Chains to an Inch.

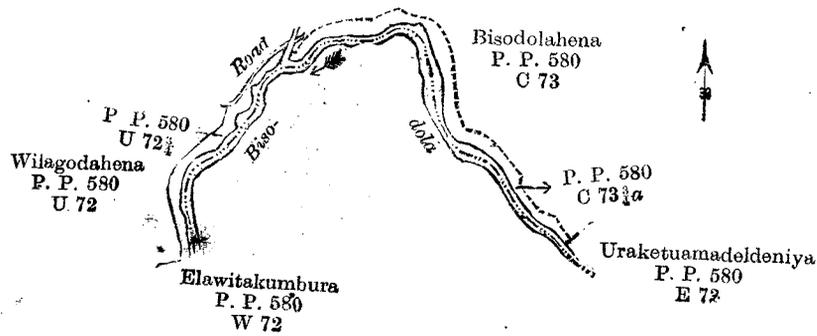
W. C. S. INGLES,
for Surveyor-General.

III.—Preliminary plan 580.

Situation : Kendangamuwa village in Palle pattu of Kuruwiti korale in Ratnapura District.

Lot.	Name of Land.	Extent, A. R. P.
U 72 $\frac{3}{4}$	Wilagodahena	2 0 38
C 73 $\frac{3}{4}$ a	Bisodolahena	3 3 12
		6 0 10

and bounded as follows : on the north by Bisodolahena (lot 580/C 73) ; on the east by Bisodolahena (lot 580/C 73), and Uraketnamadeldeniya (lot 580/E 73) ; on the south by the Bisodola, Elawitakumbura (lot 580/W 72) ; and on the west by Wilagodahena (lot 580/U 72), and a road.



Surveyor-General's Office,
Colombo, April 28, 1910.
3,810

Scale of 16 Chains to an Inch.

W. C. S. INGLES,
for Surveyor-General.

Notice under "The Waste Lands Ordinances of 1897, 1899, 1900, and 1903."

TAKE notice that unless within three months from July 15, 1910, the persons, if any, who claim any interest in the lands hereinafter mentioned or in any one or more of such lands or to some interest therein make claim in person or in writing to the said lands or any of them or to some interest therein to the Assistant Government Agent of the Districts of Puttalam and Chilaw at the Puttalam Kachcheri :

Such Assistant Government Agent, in pursuance of the powers vested in him by "The Waste Lands Ordinances of 1897, 1899, 1900, and 1903," will declare by writing under his hand that the said lands or such of them, as to which no claim has been made, are the property of the Crown.

A. C. ALLNUTT,
Assistant Government Agent.

Description of the Lands referred to.

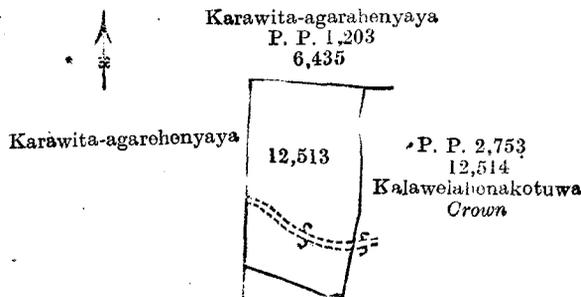
The following lots situated in the village of Karawita-agara, in the Yagam pattu of Pitigal Korale Central in the District of Chilaw, in the North-Western Province, as described in the annexed certified tracings :—

I.—Preliminary plan 2,753.

Situation : Karawita-agara village in Yagam pattu of Pitigal Korale Central.

Lot.	Name of Land.	Extent, A. R. P.
12513	Kalawelohenakotuwa (cemetery)	0 3 29

and bounded as follows : on the north by Karawita-agarahenyaya (P. P. 1,203/6,435) private ; on the east and south by Kalawelohenakotuwa (P. P. 2,753/12,514) claimed by the Crown ; on the west by Karawita-agarahenyaya (P. P. 1,203/6,435) private.



Surveyor-General's Office,
Colombo, April 2, 1909.

Scale of 4 Chains to an Inch.

A. H. G. DAWSON,
for Acting Surveyor-General.

II.—Preliminary plan 2,753.

Situation : Karawita-agara village in Yagam pattu of Pitigal Korale Central.

Lot.	Name of Land.	Extent, A. R. P.
12514	Kalawelohenakotuwa (cemetery)	2 0 20

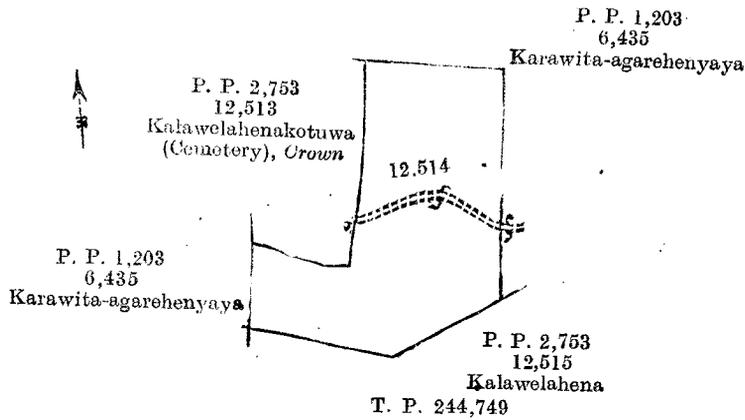
and bounded as follows : on the north by Karawita-agarahenyaya (P. P. 1,203/6,435) private ; on the east by Karawita-agarahenyaya (P. P. 1,203/6,435) private ; on the south by Kalawelohenakotuwa (P. P. 2,753/12,515, T. P. 244,749) ; on the west by Kalawelohenakotuwa (cemetery, P. P. 2,753/12,513) claimed by the Crown, and Karawita-agarahenyaya (P. P. 1,203/6,435) private.

[For Diagram see page 823.]

III.—Preliminary plan 2,753.

Situation : Karawita-agara village in Yagam pattu of Pitigal Korale Central.

Lot.	Name of Land.	Extent, A. R. P.
12533	Pyrandawamukalana (forest reserve)	13 1 30

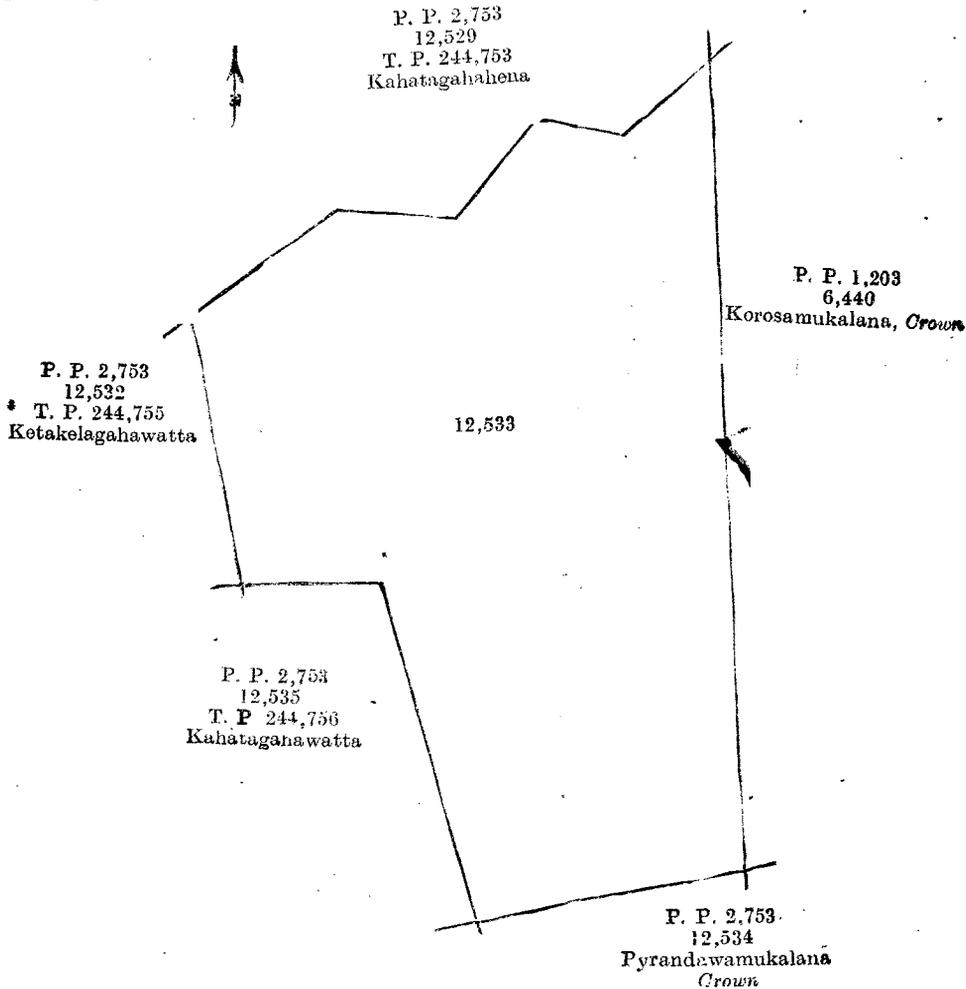


Surveyor-General's Office,
Colombo, April 2, 1909.

Scale of 4 Chains to an Inch.

A. H. G. DAWSON,
for Acting Surveyor-General.

and bounded as follows: on the north by Kahatagahahena (P. P. 2,753/12,529, T. P. 244,753); on the east by Korosamukalana (P. P. 1,203/6,440) declared to be the property of the Crown under the Waste Lands Ordinance; on the south by Pyrandawamukalana (2,753/12,534) declared to be the property of the Crown under the Waste Lands Ordinance; on the west by Kahatagahawatta (P. P. 2,753/12,535, T. P. 244,756), Ketakelagahawatta (2,753/12,532, T. P. 244,755).



Surveyor-General's Office,
Colombo, April 2, 1909.

Scale of 4 Chains to an Inch.

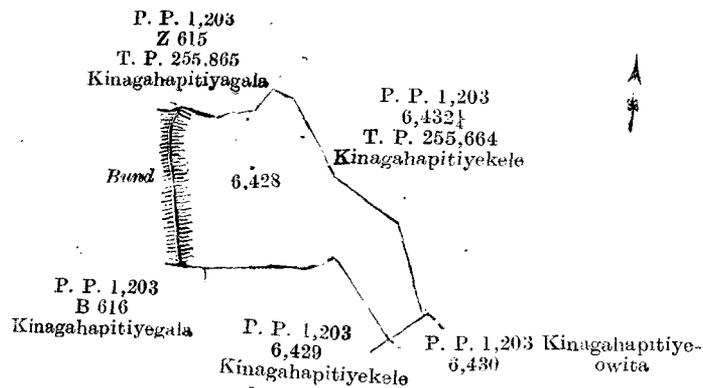
A. H. G. DAWSON,
for Acting Surveyor-General.

IV.—Preliminary plan 1,203.

Situation: Karawita-agara (Pahala) village in Yagam pattu of Pitigal Korale Central.

Lot.	Name of Land.	Extent, A. R. P.
6428	Kinagahapitiyawewa (tank)	1 1 31

and bounded as follows: on the north by Kinagahapitiyagala (P. P. 1,203/Z 615, T. P. 255,865) sold to H. Duraya and Kinagahapitiyakele (P. P. 1,203/6,432, T. P. 255,664); on the east by Kinagahapitiyakele (P. P. 1,203/6,432, T. P. 255,664) Kinagahapitiyaowita (P. P. 1,203/6,430) private; on the south by Kinagahapitiyakele (P. P. 1,203/6,429) private, Kinagahapitiyagala (P. P. 1,203/B 616) claimed by H. Duraya; on the west by a bund.



Surveyor-General's Office,
Colombo, April 2, 1909.

Scale of 4 Chains to an Inch.

A. H. G. DAWSON,
for Acting Surveyor-General.

V.—Preliminary plan 1,203.

Situation : Karawita-agara village in Yagam pattu of Pitigal Korale Central.

Lot.	Name of Land.	Extent, A. R. P.
6443	Kebellawalamukalana	40 1 25

and bounded as follows : on the north by the village limit of Yoda-ela ; on the east by the village limit of Elapahala ; on the south by Ihala Karawita-agarahenyaya (P. P. 1,203/6,441) declared to be the property of the Crown under the Waste Lands Ordinance ; on the west by Ihala Karawita-agarahenyaya (P. P. 1,203/6,441) declared to be the property of the Crown under the Waste Lands Ordinance ; Ihala Karawita-agarawatta (P. P. 3,737/16,318) encroachment by J. J. Fernando, Kebelewalahena (P. P. 2,753/12,503, 12,502, and 12,501) T. Ps. 246,806 and 244,744.

[For Diagram see page 825.]

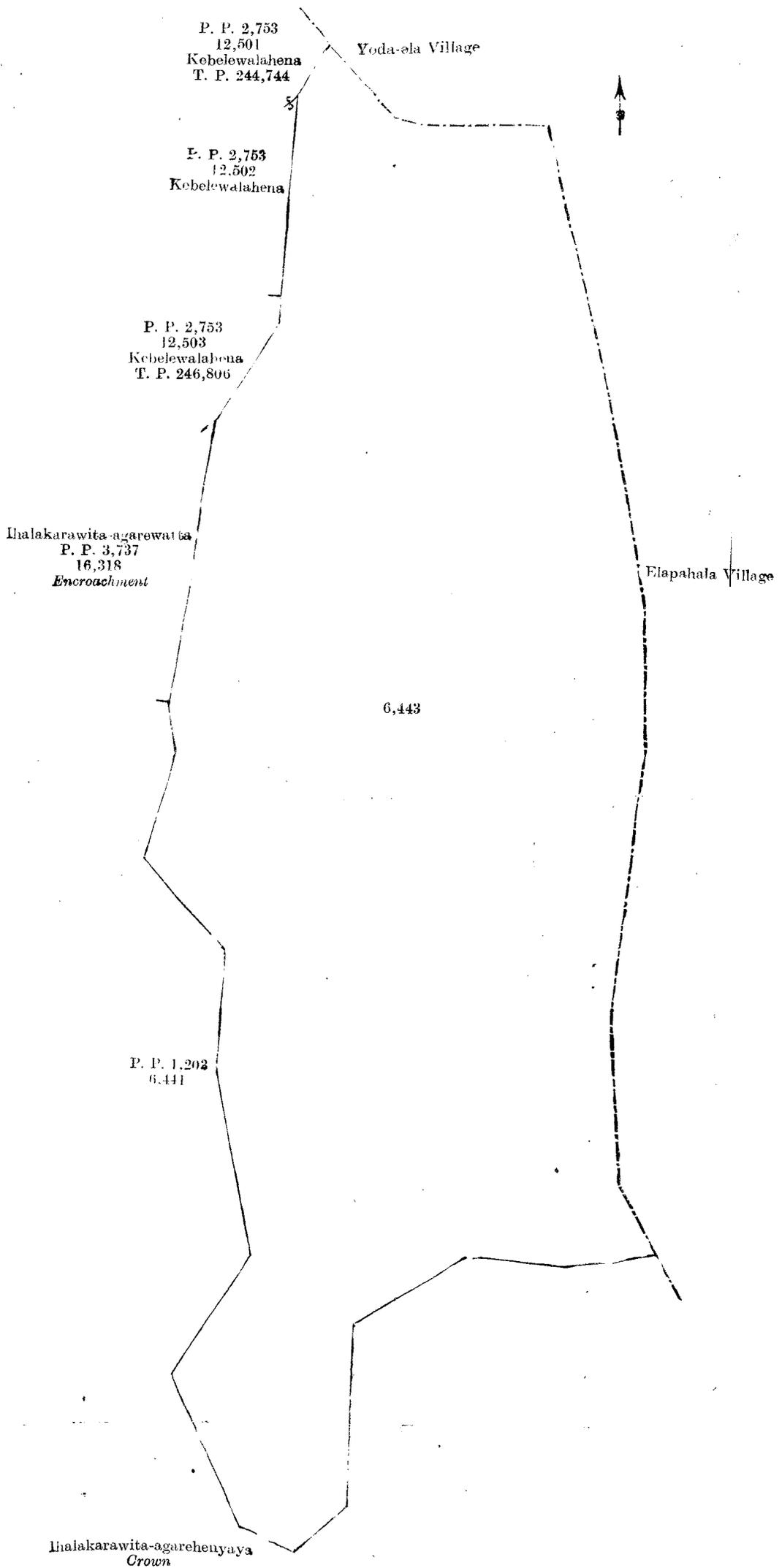
VI.—Preliminary plan 1,203.

Situation : Karawita-agara village in Yagam pattu of Pitigal Korale Central.

Lot.	Name of Land.	Extent, A. R. P.
6435 1/2	Road reservat	10 2 12

and bounded as follows : on the north by the village limit of Kangigkuliya, Kinagahapitiyakumbura (P. P. 1,203/A 616) claimed by H. Duraya and others, Kinagahapitiyagala (P. P. 1,203/B 616) claimed by H. Duraya, Kinagahapitiyawatta (P. P. 1,203/D 616) claimed by Kaluwa, Kinagahapitiyawatta (P. P. 1,203/C 616) claimed by Huratala, Police Duraya, Kinagahapitiyawatta (P. P. 1,203/6,431) private, Kinagahapitiyawatta (P. P. 1,203/E 616) claimed by Huratala, Police Duraya, Kinagahapitiyekela (P. P. 1,203/6,432 1/2) private, Kinagahapitiyawatta (P. P. 1,203/E 616a) claimed by K. Mohideen and Moses, Kinagahapitiya (P. P. 1,203/6,432) private, Thomappuwatta (P. P. 2,753/12,490) sold by the Crown, Pittiyahenakattuwa (P. P. 2,753/12,493) sold by Crown, Ambagahawatta (P. P. 2,753/12,495) sold by the Crown, Ambagahawattahena (P. P. 2,753/12,496) sold by the Crown, Ambagahawattahena (P. P. 2,753/12,497) sold by the Crown, Palugahawatta (P. P. 2,753/12,509) sold by the Crown, Wasahena (P. P. 2,753/12,510) sold by the Crown, Kalawalamukalana (P. P. 2,753/12,511) sold by the Crown, Wasahena (P. P. 2,753/12,510) sold by the Crown, Kebellawalamukalana (P. P. 2,753/12,506) sold by the Crown, Timbirigahawatta (P. P. 2,753/12,500) sold by the Crown, T. P. 196,408, the village limit of Talgahawela ; on the east by the village limit of Yoda-ela, Kebelewalahena (P. P. 2,753/12,501) sold by the Crown, Kebelewalahena (P. P. 2,753/12,502) sold by the Crown, Ihala Karawita-agarahenyaya (P. P. 1,203/6,441) declared to be the property of the Crown under the Waste Lands Ordinances, Kalawalamukalana (P. P. 2,753/12,512) declared to be the property of the Crown under the Waste Lands Ordinances, Ihala Karawita-agarahenyaya (P. P. 1,203/6,441) declared to be the property of the Crown under the Waste Lands Ordinances ; on the south by Kalawalahenyaya (P. P. 2,753/12,517) declared to be the property of the Crown under the Waste Lands Ordinances, Kalawalamukalana (P. P. 1,203/6,442) declared to be the property of the Crown under the Waste Lands Ordinances, Kalawalahenyaya (P. P. 2,753/12,512) declared to be the property of the Crown under the Waste Lands Ordinances, Kalawalahenyaya (P. P. 2,753/12,517) declared to be the property of the Crown under the Waste Lands Ordinances, Kalawalahenyaya and Dewagawahenyaya (P. P. 2,753/12,518) private, Ambagahawatta (P. P. 1,203/V 619) claimed by Menika, Punched, and Kiriya, Hikgahagala (P. P. 1,203/W 619) claimed by Punched ; on the west by Maragahagala (P. P. 1,203/S 616) claimed by Huratala, Karawita-agarahenyaya (P. P. 1,203/6,435 1/2) private, Kalawalahena (P. P. 2,753/12,515) sold by the Crown, Karawita-agarahenyaya (P. P. 1,203/6,435) private, Karawita-agarahenyaya (P. P. 1,203/6,435 1/2) private, Karawita-agarahenyaya (P. P. 1,203/E 616c) claimed by H. Police Duraya, Karawita-agarahenyaya (P. P. 1,203/6,435 1/2) private, and Karawitawewa.

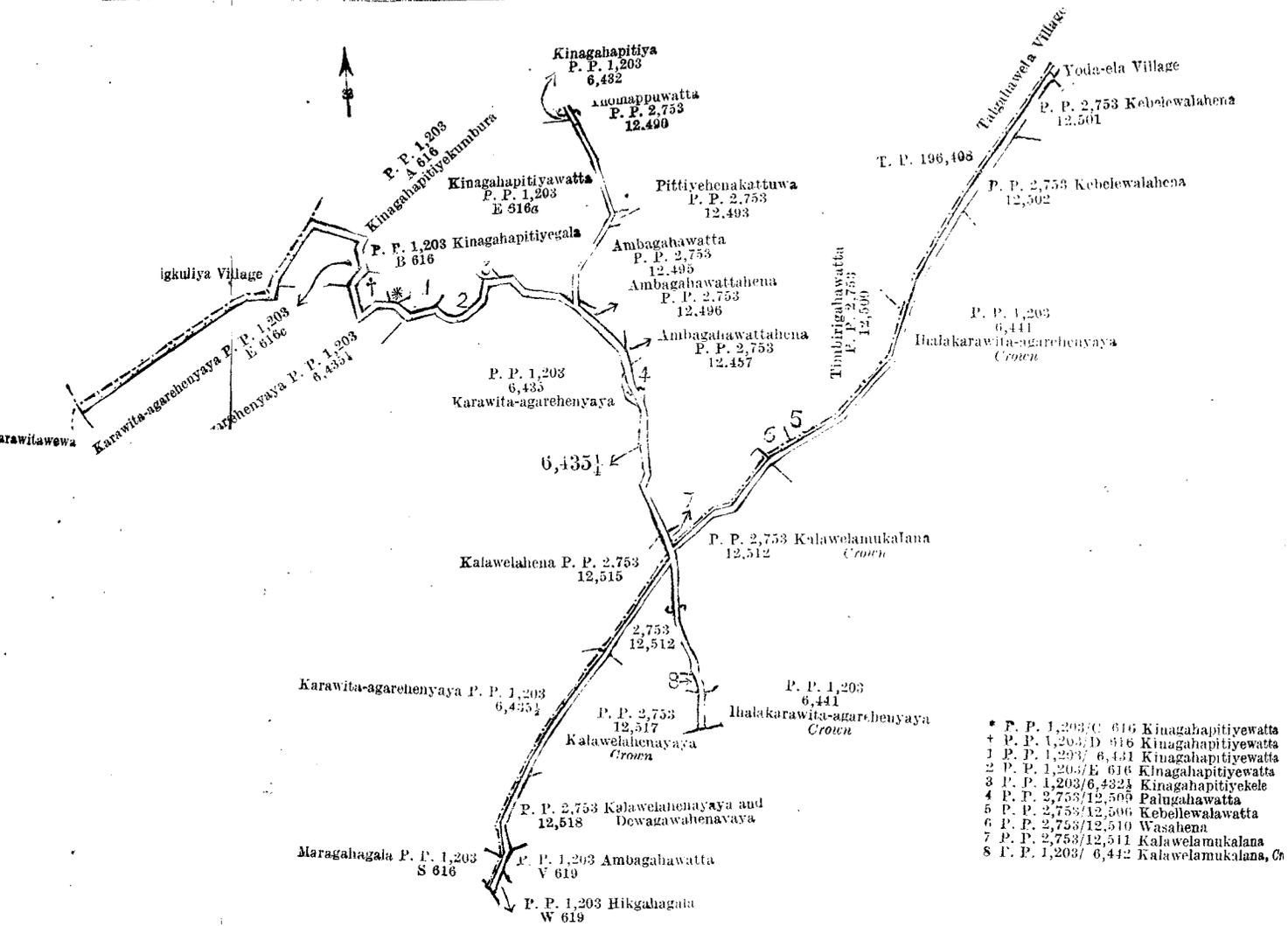
[For Diagram see page 826.]



Surveyor-General's Office,
Colombo, April 2, 1909.

Scale of 4 Chains to an Inch.

A. H. GAWSON.
Surveyor-General.
for Acting Surveyor-General.



Surveyor-General's Office,
Colombo, Ceylon, April 2, 1909.

Scale of 16 Chains to an Inch.

A. H. G. DAWSON,
for Acting Surveyor-General.

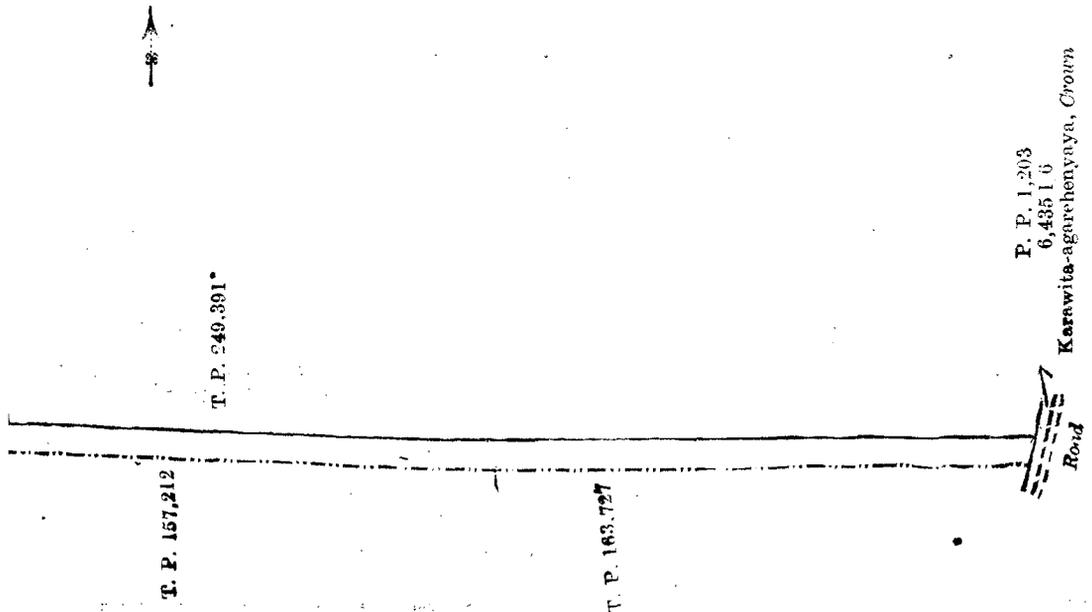
- * P. P. 1,203/C 616 Kinagahapitiyewatta
- + P. P. 1,203/D 616 Kinagahapitiyewatta
- 1 P. P. 1,203/E 616 Kinagahapitiyewatta
- 2 P. P. 1,203/E 616 Kinagahapitiyewatta
- 3 P. P. 1,203/6,432 Kinagahapitiyewatta
- 4 P. P. 2,753/12,509 Palugahawatta
- 5 P. P. 2,753/12,506 Kebelewalawatta
- 6 P. P. 2,753/12,510 Wasahena
- 7 P. P. 2,753/12,511 Kalawalamukalana
- 8 P. P. 1,203/6,442 Kalawalamukalana, Crown

VII.—Preliminary plan 1,203.

Situation: Karawita-agara village in Yagam pattu of Pitigal Korale Central.

Name of Land.	Extent, A. R. P.
Road reservation	1 2 14

follows: on the north by T. P. 249,391; on the east by road reservation (P. P. 1,203/6,435½) claimed by
south by T. Ps. 163,727 and 157,212; on the west by T. P. 185,652.

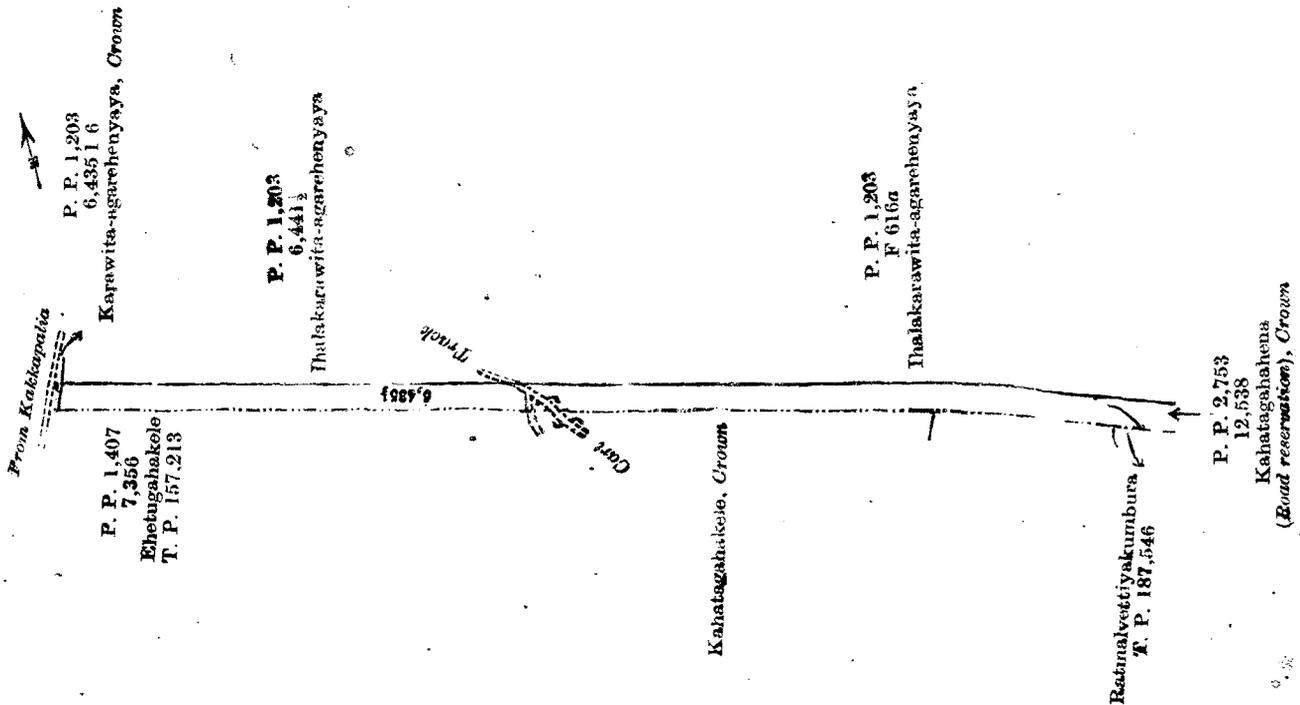


VIII.—Preliminary plan 1,203.

Situation : Karawita-agara village in Yagam patu of Pitigal Korale Central.

Lot.	Name of Land.	Extent, A. R. P.
6435 1/5	Road reservation	1 0 38

and bounded as follows : on the north by Ihala Karawita-agarahenyaya (P. P. 1,203/6,441 $\frac{1}{2}$) private, Ihala Karawita-agarahenyaya (P. P. 1,203/F 616a) claimed by R. P. Tikka Veda ; on the east by Kahatagahahena, road reservation (P. P. 2,753/12,538) declared to be the property of the Crown under the Waste Lands Ordinances ; on the south by Ratmalvettiyakumbura (T. P. 187,546) belonging to K. M. Nilamahy and others, Kahatagahakele claimed by Crown, Ehetugahakele (P. P. 1,407/7,356, T. P. 157,213); on the west by road reservation (P. P. 1,203/6,435 $\frac{1}{2}$) claimed by the



Surveyor-General's Office,
Colombo, April 2, 1909.

Scale of 4 Chains to an Inch.

A. H. G. DAWSON,
for Acting Surveyor-General.

IX.—Preliminary plan 1,203.

Situation : Karawita-agara village in Yagam pattu of Pitigal Korale Central.

Lot.	Name of Land.	Extent, A. R. P.
6435 1/6	Road reservation	1 1 20

and bounded as follows : on the north by Pahala Karawita-agarawelyaya (P. P. 1,203/T 616) private, and Ihala Karawita-agarawatta (P. P. 1,203/G 619) private ; on the east by Kohombagahawatta (P. P. 1,203/Q 618) claimed by Kiriya, Kohombagahawatta (P. P. 1,203/P 618) claimed by Kiriya, Kohombagahawatta (P. P. 1,203/O 618 and N 618) claimed by Kiriya, Ihala Karawita-agarahenyaya (P. P. 1,203/E 616v) claimed by N. Buriya, Ihala Karawita-agarahenyaya (P. P. 1,203/E 616u) claimed by N. E. Sunda, Ihala Karawita-agarahenyaya (P. P. 1,203/6,441 $\frac{1}{2}$) private, road reservation (P. P. 1,203/6,435 1/5) claimed by Crown, Ehetugahakele (P. P. 1,407/7,356), T. P. 157,213; on the south by T. P. 163,727 ; on the west by road reservation (P. P. 1,203/6,435 $\frac{1}{2}$) claimed by Crown, T. P. 249,391, Ehelagahawatta (P. P. 1,203/V 617) claimed by Menika, Ehelagahawatta (P. P. 1,203/U 617) claimed by Menika.

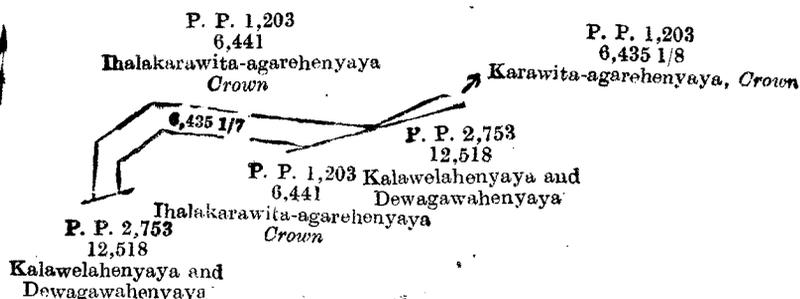
[For Diagram see page 828.]

X.—Preliminary plan 1,203.

Situation : Karawita-agara village in Yagam pattu of Pitigal Korale Central.

Lot.	Name of Land.	Extent, A. R. P.
6435 1/7	Road reservation	0 1 13

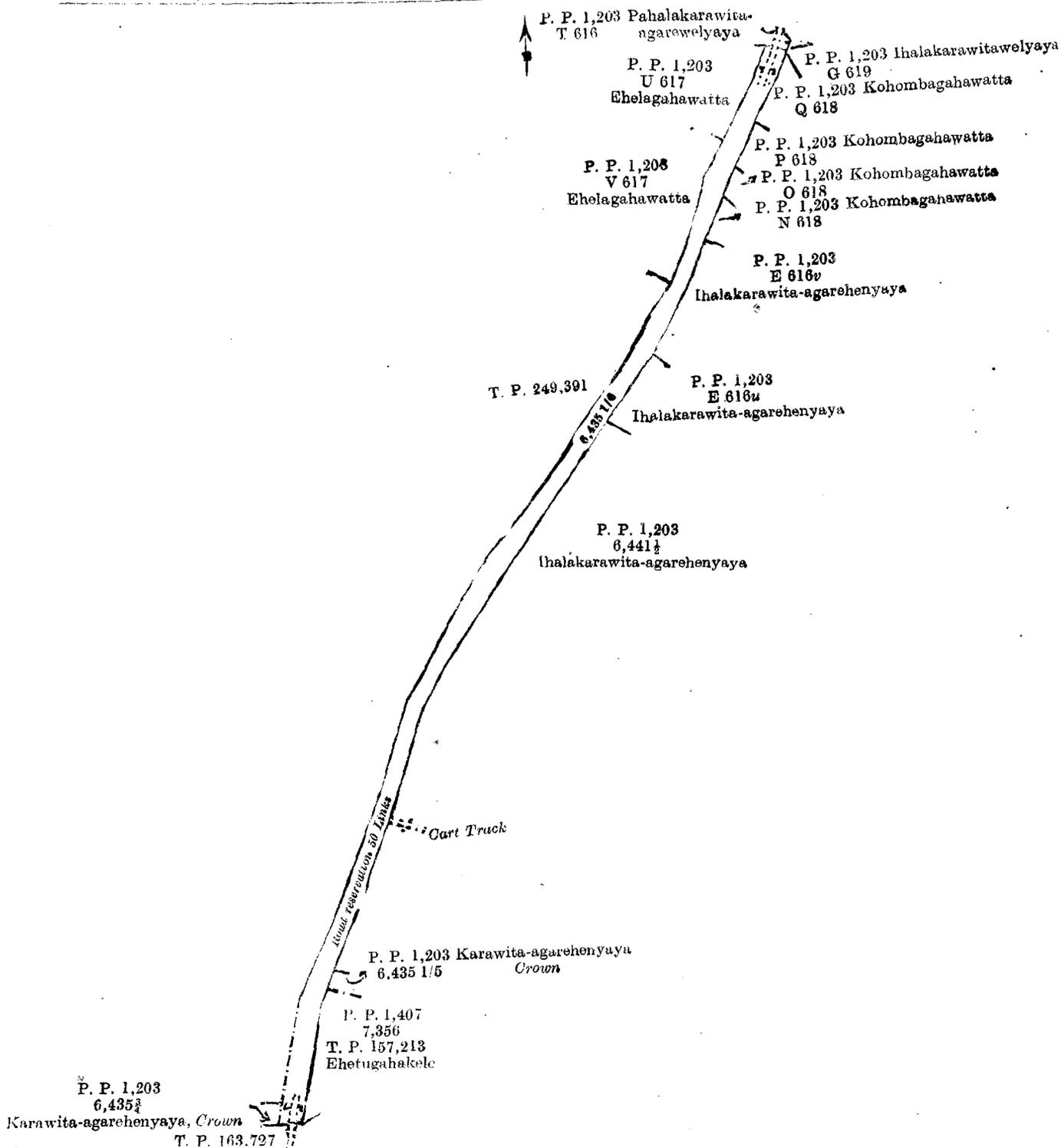
and bounded as follows : on the north by Ihala Karawita-agarahenyaya (P. P. 1,203/6,441) declared to be the property of the Crown under the Waste Lands Ordinances ; on the east by road reservation (P. P. 1,203/6,435 $\frac{1}{2}$) claimed by the Crown, Kalawelahenyaya and Dewagawahenyaya (P. P. 2,753/12,518) private ; on the south by Ihala Karawita-agarahenyaya (P. P. 1,203/6,441) declared to be the property of the Crown under the Waste Lands Ordinances, Kalawelahenyaya and Dewagawahenyaya (P. P. 2,753/12,518) private ; on the west by Ihala Karawita-agarahenyaya (P. P. 1,203/6,441) declared to be the property of the Crown under the Waste Lands Ordinances.



Surveyor-General's Office,
Colombo, April 2, 1909.

Scale of 4 Chains to an Inch.

A. H. G. DAWSON,
for Acting Surveyor-General.



Surveyor-General's Office,
Colombo, April 2, 1909.

Scale of 4 Chains to an Inch.

A. H. G. DAWSON,
for Acting Surveyor-General.

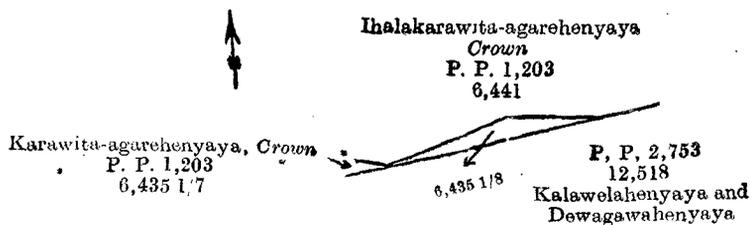
XI.—Preliminary plan 1,203.

Situation: Karawita-agara village in Yagam pattu of Pitigal Korale Central.

Lot. Name of Land.

Extent, A. R. P.
0 0 19

6435 1/8 ... Road reservation
and bounded as follows: on the north by Ihala Karawita-agarahenyaya (P. P. 1,203/6,441) declared to be the property of the Crown under the Waste Lands Ordinances; on the east and south by Kalawelahenyaya and Dewagawahenyaya (P. P. 2,753/12,518) private; on the west by road reservation (P. P. 1,253/6,435 1/7) claimed by Crown.



Surveyor-General's Office,
Colombo, April 2, 1909.

Scale of 4 Chains to an Inch.

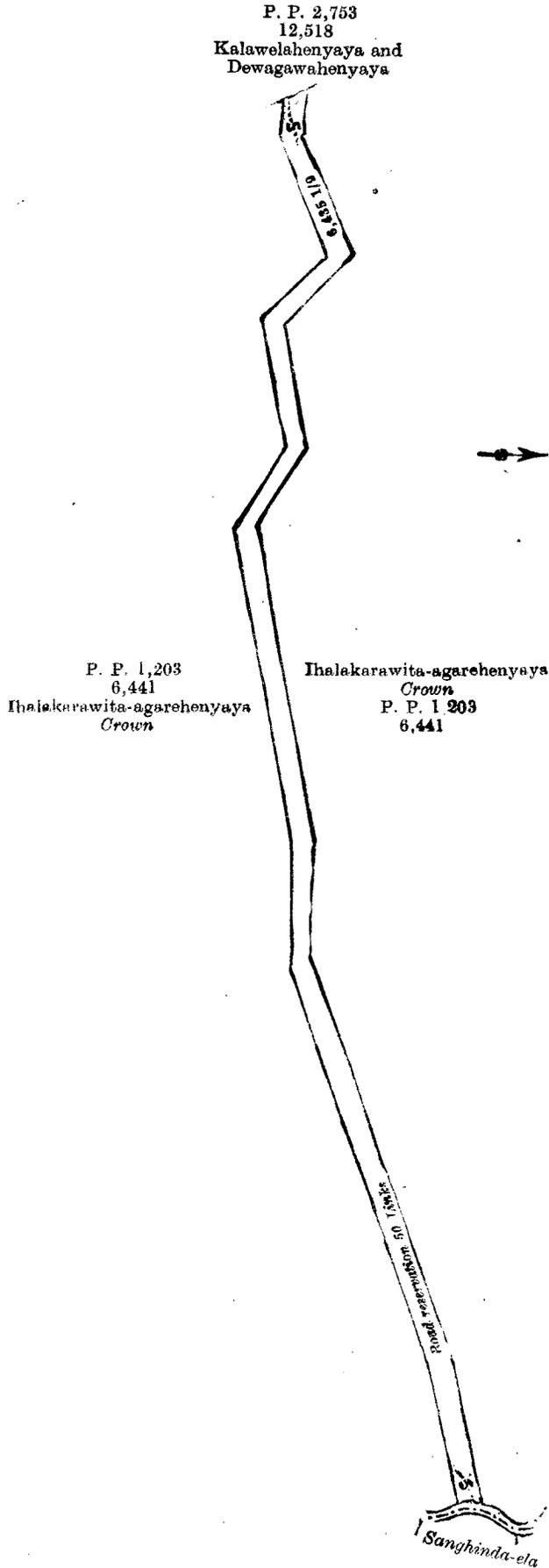
A. H. G. DAWSON,
for Acting Surveyor-General.

XII.—Preliminary plan 1,203.

Situation : Karawita-agara village in Yagam pattu of Pitigal Korale Central.

Lot.	Name of Land.	Extent, A. R. P.
6435 1/9	Road reservation	1 3 14

and bounded as follows : on the north by Ihala Karawita-agarahenyaya (P. P. 1,203; 6,441) declared to be the property of the Crown under the Waste Lands Ordinances ; on the east by Sanghinda-ela ; on the south by Ihala Karawita-agarahenyaya (P. P. 1,203; 6,441) declared to be the property of the Crown under the Waste Lands Ordinances ; on the west by Kalawelahenyaya and Dewagawahenyaya (P. P. 2,753 12.518) private.

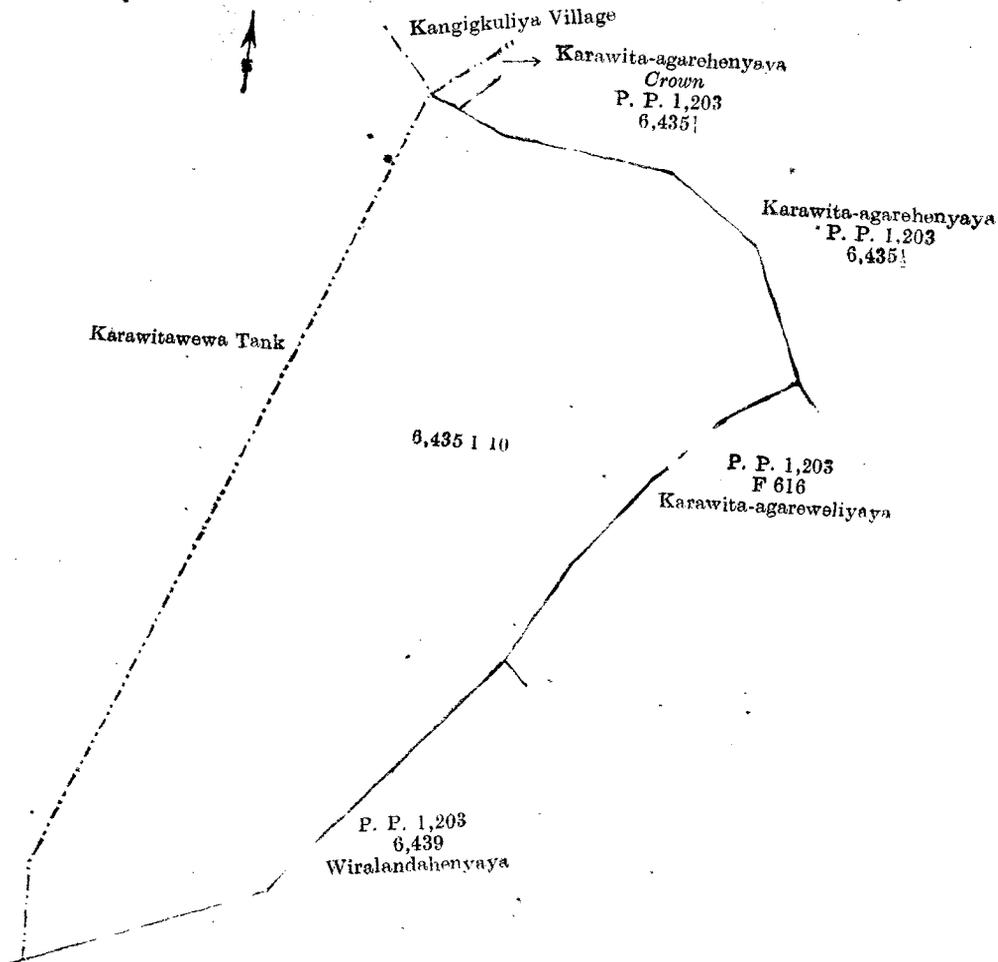


XIII.—Preliminary plan 1,203.

Situation : Karawita-agara village in Yagam pattu of Pitigal Korale Central.

Lot.	Name of Land.	Extent, A. R. P.
6435 1/10.	Karawitawewa (tank)	12 3 20

and bounded as follows : on the north by road reservation (P. P. 1,203/6,435 $\frac{1}{2}$) claimed by Crown, and Karawita-agarahenyaya (P. P. 1,203/6,435 $\frac{1}{2}$) private ; on the east by Karawita-agaraweliyaya (P. P. 1,203/F 616) claimed by the villagers, Wiralandahenyaya (P. P. 1,203/6,439) private ; on the south by Wiralandahenyaya (P. P. 1,203 6,439) private ; on the west by Karawitawewa (tank).



Surveyor-General's Office.
Colombo, April 2, 1909.

Scale of 4 Chains to an Inch.

A. H. G. DAWSON,
for Acting Surveyor-General.

3,811

FINAL ORDERS.

Order under Section 2 of "The Waste Lands Ordinances of 1897, 1899, 1900, and 1903,"
declaring Land to be Crown Property.

In the matter of the land commonly called or known as Warayaya *alias* Ihalawela Alutaswedduma, situate in the village of Dikwewa, in the East Giruwa pattu of the Hambantota District, in the Southern Province, and of "The Waste Lands Ordinances of 1897, 1899, 1900, and 1903."

THE notice required by section 1 of "The Waste Lands Ordinances of 1897, 1899, 1900, and 1903," having been duly published in manner prescribed by that section in respect of the above-named land (*vide* Notice No. 3,708), and no claim having been made to the said land or to any interest therein within the period of three months from the date specified in the said notice, I, Frederick Lewis, Special Officer appointed under section 23 of the said Ordinances, under and by virtue of the powers vested in me in that behalf by section 2 of the said Ordinances, do hereby on June 10, 1910, order and declare that the said land, as more fully described herein below, situate in the village of Dikwewa, in the East Giruwa pattu of the Hambantota District, in the Southern Province, and shown as lot 4 in preliminary plan 426, and in the annexed diagram, and containing in extent 1 acre 1 rood and 26 perches, is the property of the Crown.

Description of the Land referred to.

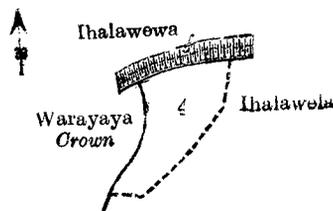
The land commonly called or known as Warayaya *alias* Ihalawela Alutaswedduma, situate in the village of Dikwewa, in the East Giruwa pattu of the Hambantota District, in the Southern Province, containing in extent 1 acre 1 rood and 26 perches, shown as lot 4 in preliminary plan 426 and in the annexed diagram, and bounded as follows : on the north by Ihalawewa ; on the east and south by Ihalawela claimed by Don Davith Ratnayaka and others ; on the west by Warayaya declared to be Crown property under the Waste Lands Ordinances.

June 10, 1910.

FREDERICK LEWIS,
Special Officer.

Field sheet P/11/40-48.

Situation : Dikwewa village in East Giruwa pattu of Hambantota District.



Scale of 8 Chains to an Inch.

Surveyor-General's Office,
Colombo, January 15, 1910.
Hambantota S. O. 407

J. B. M. RIDOUT,
for Surveyor-General.

**Order under Section 2 of "The Waste Lands Ordinances of 1897, 1899, 1900, and 1903,"
declaring Land to be Crown Property.**

In the matter of the land commonly called or known as Welewatta, situate in the village of Miyanakandura, in the Medagam pattu korale of the Wellassa division, in the Province of Uva, and of "The Waste Lands Ordinances of 1897, 1899, 1900, and 1903."

THE notice required by section 1 of "The Waste Lands Ordinances of 1897, 1899, 1900, and 1903," having been duly published in manner prescribed by that section in respect of the above-named land (*vide* Notice No. 3,720), and no claim having been made to the said land or to any interest therein within the period of three months from the date specified in the said notice, I, John Murray Davies, Special Officer appointed under section 28 of the said Ordinances, under and by virtue of the powers vested in me in that behalf by section 2 of the said Ordinances, do hereby on June 11, 1910, order and declare that the said land, as more fully described herein below, situate in the village of Miyanakandura, in the Medagam pattu korale of the Wellassa division, in the Province of Uva, and shown as lot 11 in preliminary plan No. 156 and in the annexed diagram, and containing in extent 1 rood and 31 perches, is the property of the Crown.

Description of the Land referred to.

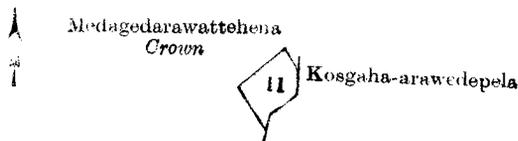
The land commonly called or known as Welewatta, situate in the village of Miyanakandura, in the Medagam pattu korale of the Wellassa division, in the Province of Uva, containing in extent 1 rood and 31 perches, shown as lot 11 in preliminary plan 156 and in the annexed diagram, and bounded as follows: on the north by Medagederawattehena declared to be Crown property under the Waste Lands Ordinances; on the east and south by Kosgaha-arawedepela claimed by Gamagedara Bandara Menika and others; on the west by Medagederawattehena declared to be Crown property under the Waste Lands Ordinances.

June 11, 1910.

J. M. DAVIES,
Special Officer.

Preliminary plan 156. Sheet M/8,7-15.

Situation : Miyanakandura village in Medagam pattu korale of Badulla District.



Scale of 8 Chains to an Inch.

Surveyor-General's Office,
Colombo, February 11, 1910
Uva S. O. 1,367

J. B. M. RIDOUT,
for Surveyor-General.

**Order under Section 2 of "The Waste Lands Ordinances of 1897, 1899, 1900, and 1903,"
declaring Lands to be Crown Property.**

In the matter of the lands commonly called or known as Weliarawehena, Gonkura-arawewattehena (reservation for road), and Ridipanewattehena, situate in the village of Udalaeligama, in the Soranatota korale of the Wiyaluwa division, in the Province of Uva, and of "The Waste Lands Ordinances of 1897, 1899, 1900, and 1903."

THE notice required by section 1 of "The Waste Lands Ordinances of 1897, 1899, 1900, and 1903," having been duly published in manner prescribed by that section in respect of the above-named lands (*vide* Notice No. 3,704), and no claim having been made to the said lands or to any interest therein within the period of three months from the date specified in the said notice, I, Howard Orme Fox, Special Officer appointed under section 28 of the said Ordinances, under and by virtue of the powers vested in me in that behalf by section 2 of the said Ordinances, do hereby on June 13, 1910, order and declare that the said lands, as more fully described herein below, situate in the village of Udalaeligama, in the Soranatota korale of the Wiyaluwa division, in the Province of Uva, and shown as lots 2a, 16, 16a in preliminary plan No. 88 and in the annexed diagrams, and containing in extent 6 acres 2 roods and 11 perches, are the property of the Crown.

Description of the Lands referred to.

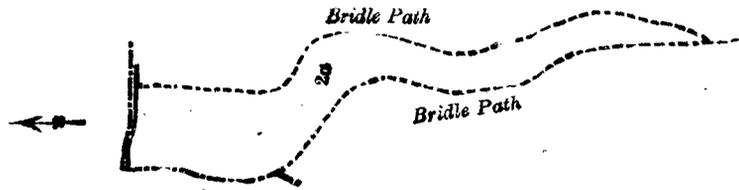
The following lots situated in the village of Udalaeligama, in the Soranatota korale of the Wiyaluwa division, in the Province of Uva, as described in the annexed diagrams:—

I.—Preliminary plan 88. Field sheets M/7/21-22, 29-30 and M/7/37-38, 45-46.

Situation : Udalaeligama village in Soranatota korale of Badulla District.

Lot.	Name of Land.	Extent.	A.	R.	P.
2a	Weliarawehena	5	2	22	

and bounded as follows: on the north by the village limit of Kitulwatta; on the east and south by a bridle path; on the west by a bridle path, the village limit of Kitulwatta.



Kitulwatta Village

Surveyor-General's Office,
Colombo, December 2, 1909.

Scale of 8 Chains to an Inch.

J. B. M. RIDOUT,
for Surveyor-General.

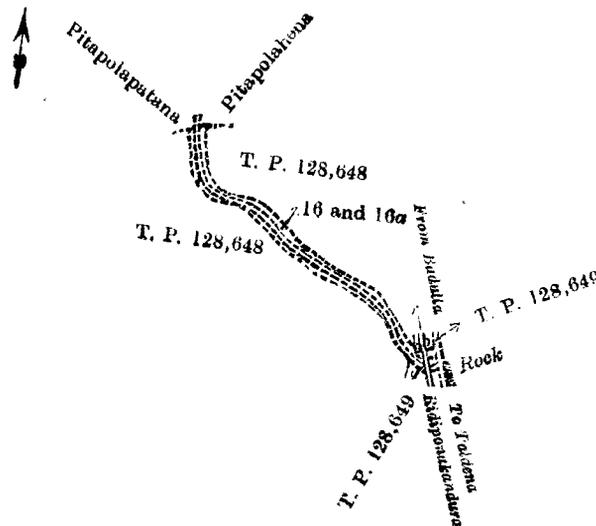
II.—Preliminary plan 88. Field sheets M/7/21-22, 29-30 and M/7/37-38, 45-46.
Situation: Udalaeligama village in Soranatotā korale of Badulla District.

Lot.	Name of Land.	Extent, A. R. P.
16	Gonkura-arawewatthēna (reservation for road)	0 3 14
16a	Ridipanewatthēna	0 0 15
		0 3 29

and bounded as follows: on the north by Pitakolapatana claimed by Mr. Charles Taldena, Pitakolahēna claimed by ditto, T. P. 128,648; on the east T. Ps. 128,648 and 128,649, the road from Badulla to Taldena; on the south by a road, Ps. 128,649 and 128,648; on the west by T. P. 128,648.

June 13, 1910.

H. O. Fox,
Special Officer.



Surveyor General's Office,
Colombo, December 2, 1909.
Uva S. O. 1,368

Scale of 8 Chains to an Inch.

J. B. M. RIDOUT,
for Surveyor-General.

**Order under Section 2 of "The Waste Lands Ordinances of 1897, 1899, 1900, and 1903,"
declaring Lands to be Crown Property.**

In the matter of the lands commonly called or known as Wewadarandagodahēna, Batahenemukalāna (reservation for paddy field and channel), Deiyannekumburegodahēna, &c., situate in the village of Hapurudēniya, in the Meda pattu of the Atakalan korale of the Ratnapura District, in the Province of Sabaragamuwa, and of "The Waste Lands Ordinances of 1897, 1899, 1900, and 1903."

THE notice required by section 1 of "The Waste Lands Ordinances of 1897, 1899, 1900, and 1903," having been duly published in manner prescribed by that section in respect of the above-named lands (*vide* Notice No. 3,706), and no claim having been made to the said lands or to any interest therein within the period of three months from the date specified in the said notice, I, Frederick Lewis, Special Officer appointed under section 28 of the said Ordinances, under and by virtue of the powers vested in me in that behalf by section 2 of the said Ordinances, do hereby on June 10, 1910, order and declare that the said lands, as more fully described herein below, situate in the village of Hapurudēniya, in the Meda pattu of the Atakalan korale of the Ratnapura District, in the Province of Sabaragamuwa, and shown as lots P 202, 4,911, V 202, Y 202, 4,912, 4,913, 4,914, 4,915, Q 202, Z 202, 4,916, 4,917, R 202, T 202, 4,918, 4,919, 4,921, 4,922, and 4,925 in preliminary plan No. 1,824, and in the annexed diagrams, and containing in extent 55 acres 2 roods and 33 perches, are the property of the Crown.

Description of the Lands referred to.

The following lots situated in the village of Hapurudēniya, in the Meda pattu of the Atakalan korale of the Ratnapura District, in the Province of Sabaragamuwa, as described in the annexed diagrams:—

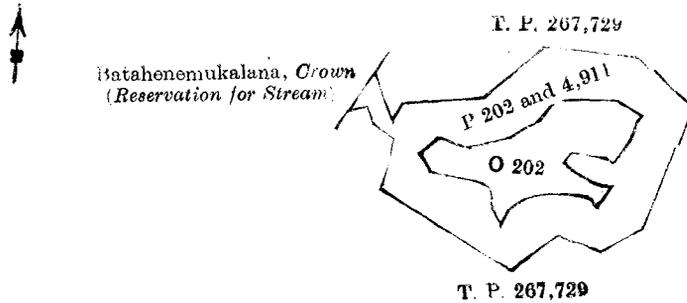
I.—Preliminary plan 1,824. Field sheets L/25/59 B and O/5/3 A.
Situation: Hapurudēniya village in Meda pattu of Atakalan korale of Ratnapura District.

Lot.	Name of Land.	Extent, A. R. P.
P 202	Wewadarandagodahēna	0 0 30
4911	Batahenemukalāna (reservation for paddy field and channel)	5 3 12
		6 0 2

and bounded as follows : on the north, east, and south by T. P. 267,729 ; on the west by T. P. 267,729, Batahenemukalana, reservation for stream claimed by the Crown.

NOTE.—The following lot lying within the above boundaries is excluded from this part of the order, and its area of 2 acres 1 rood and 26 perches is not included in the acreage of 6 acres and 2 perches given above :—

Lot.	Name of Land.	Extent, A. R. P.
O 202	Hindapoldeniya	2 1 26



Surveyor-General's Office,
Colombo, January 5, 1910.

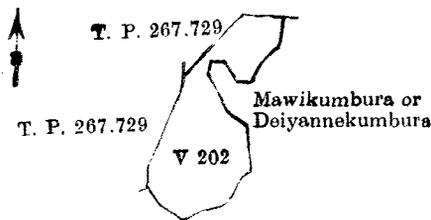
Scale of 8 Chains to an Inch.

W. C. S. INGLES,
for Surveyor-General.

II.—Preliminary plan 1,824. Field sheets L/25/59 B and O/5/3 A.
Situation : Hapurudeniya village in Meda pattu of Atakalan korale of Ratnapura District.

Lot.	Name of Land.	Extent, A. R. P.
V 202	Deiyannekumburegodahena	2 1 14

and bounded as follows : on the north by T. P. 267,729 ; on the east and south by Mawikumbura or Deiyannekumbura claimed by G. Dingirimahatmaya and others ; on the west by T. P. 267,729.



Surveyor-General's Office,
Colombo, January 5, 1910.

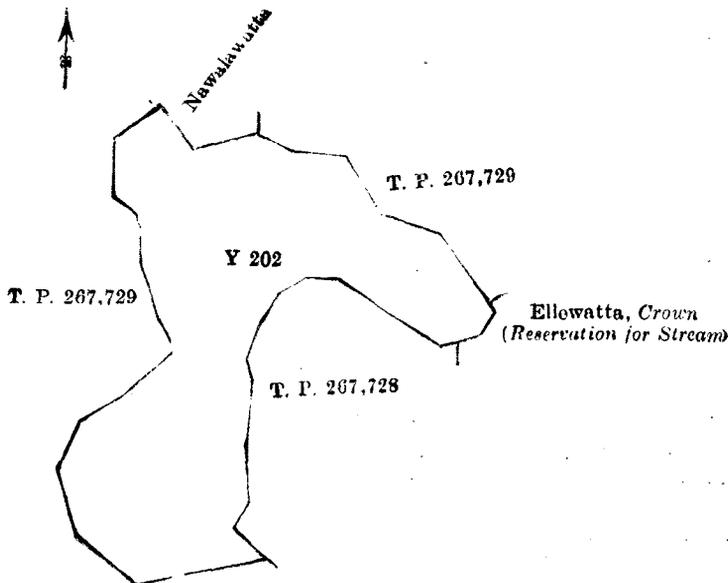
Scale of 8 Chains to an Inch.

W. C. S. INGLES,
for Surveyor-General.

III.—Preliminary plan 1,824. Field sheets L/25/59 B and O/5/3 A.
Situation : Hapurudeniya village in Meda pattu of Atakalan korale of Ratnapura District.

Lot.	Name of Land.	Extent, A. R. P.
Y 202	Nawalawattegodahena, Bandarahena, Meegaswattihena	15 1 18

and bounded as follows : on the north by Nawalawatta claimed by Howpe Mudiyanse Banduluhamy, T. P. 267,729 ; on the east by Ellewatta reservation for stream claimed by the Crown, T. P. 267,728 ; on the south by a land claimed by G. Mudiyanse and others ; on the west by T. P. 267,729.



Surveyor-General's Office,
Colombo, January 5, 1910.

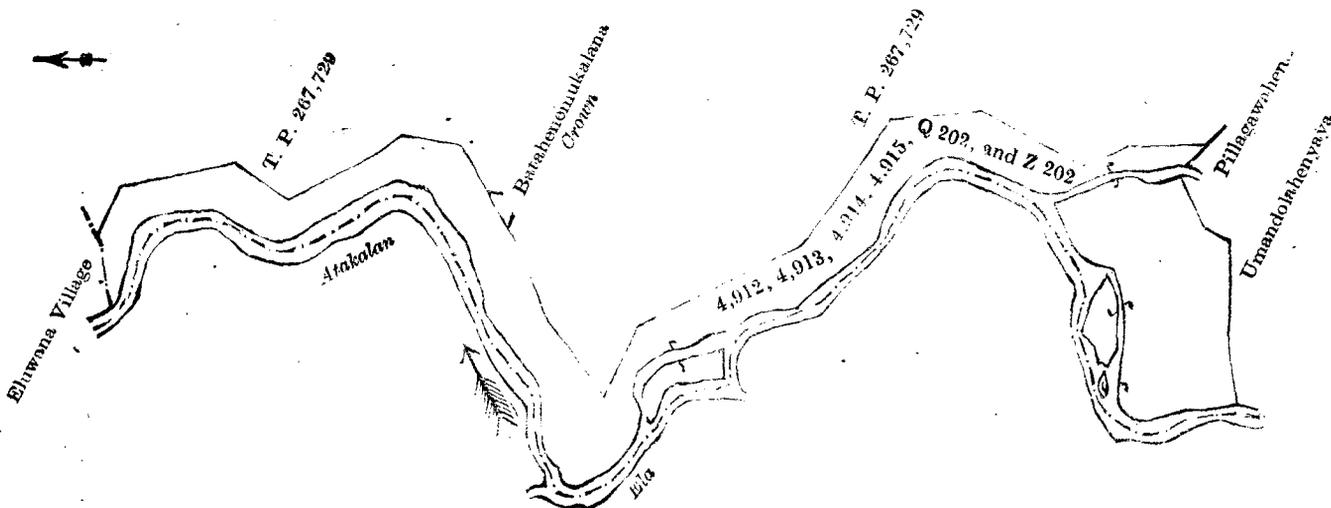
Scale of 8 Chains to an Inch.

W. C. S. INGLES,
for Surveyor-General.

IV.—Preliminary plan 1,824. Field sheets L/25/59 B and O/5/3 A.
 Situation: Hapurudeniya village in Meda pattu of Atakalan korale of Ratnapura District.

Lot.	Name of Land.	Extent, A. R. P.	Lot.	Name of Land.	Extent, A. R. P.
4912	Batahenemukalana (reservation for stream)..	12 0 30	Q 202	Hunukotuwehena	2 0 38
4913	Duwa (island in stream)	0 1 34	Z 202	Hunukotuwehena (reservation for stream)..	2 3 4
4914	Do.	0 1 12			
4915	Do.	0 0 4			18 0 2

and bounded as follows: on the north by T. P. 267,729; on the east by T. P. 267,729, Batahenemukalana claimed by the Crown, T. P. 267,729; on the south by Pillagawahena claimed by Banduluhamy and others, Unandolahenyaya claimed by G. Kirimenika and others; on the west by the Atakalan-ela, the village limit of Eluwana.



Surveyor-General's Office,
 Colombo, January 5, 1910.

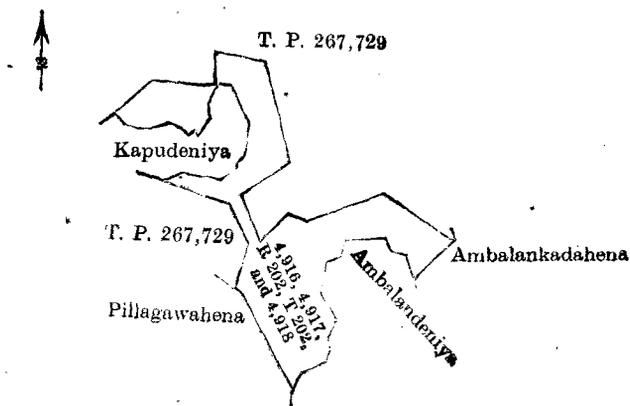
Scale of 8 Chains to an Inch.

W. C. S. INGLES,
 for Surveyor-General.

V.—Preliminary plan 1,824. Field sheets L/25/59 B and O/5/3 A.
 Situation: Hapurudeniya village in Meda pattu of Atakalan korale of Ratnapura District.

Lot.	Name of Land.	Extent, A. R. P.
4916	Batahenemukalana, Ovilana, Kapudenyehenemukalana	1 1 13
4917	Batahenemukalana (reservation for path)	0 0 27
R 202	Kapudenyehena alias Polayalhena	0 2 24
T 202	Ambalardeniyagodahena	1 3 9
4918	Ambalardeniyemandiyehena	0 3 32
		4 3 25

and bounded as follows: on the north by T. P. 267,729; on the east by Ambalankadahena claimed by A. Mudalihamy and others, Ambalardeniya claimed by G. Mudiyanse and others; on the south by Ambalardeniya claimed by G. Mudiyanse and others; on the west by Pillagawahena claimed by Banduluhamy and others, T. P. 267,729, Kapudeniya claimed by Samarasinhe Arachchige Siribohamy and others.



Surveyor-General's Office,
 Colombo, January 5, 1910.

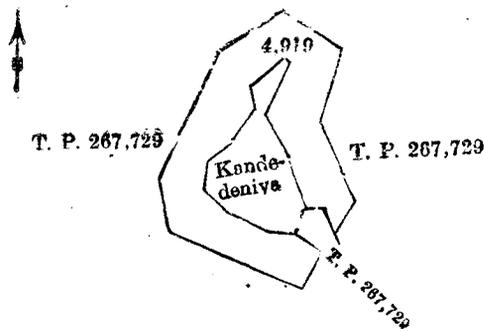
Scale of 8 Chain to an Inch.

W. C. S. INGLES,
 for Surveyor-General.

VI.—Preliminary plan 1,824. Field sheets L/25/59 B and O/5/3 A.
 Situation: Hapurudeniya village in Meda pattu of Atakalan korale of Ratnapura District.

Lot.	Name of Land.	Extent, A. R. P.
4919	Batahenemukalana	4 1 30

and bounded as follows: on the north by T. P. 267,729; on the east by T. P. 267,729, Kandedeniya claimed by Gajanayaka Mudiyanse and Howpe Mudiyanse and Banduluhamy, T. P. 267,729; on the south and west by T. P. 267,729.



Surveyor-General's Office,
Colombo, January 5, 1910.

Scale of 8 Chains to an Inch.

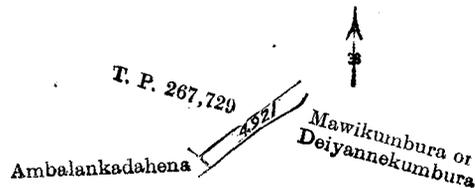
W. C. S. INGLES,
for Surveyor-General.

VII.—Preliminary plan 1,824. Field sheets L/25/59 B and O/5/3 A.

Situation: Hapurudeniya village in Meda pattu of Atakalan korale of Ratnapura District.

Lot.	Name of Land.	Extent, A. R. P.
4921	Batahena (reservation for path and paddy)	0 1 16

and bounded as follows: on the north by T. P. 267,729; on the east by Mawikumbura *alias* Deiyannekumbura claimed by G. Dingirimahatmaya and others; on the south by Ambalankadahena claimed by A. Mudalihamy and others; on the west by T. P. 267,729.



Surveyor-General's Office,
Colombo, January 5, 1910.

Scale of 8 Chains to an Inch.

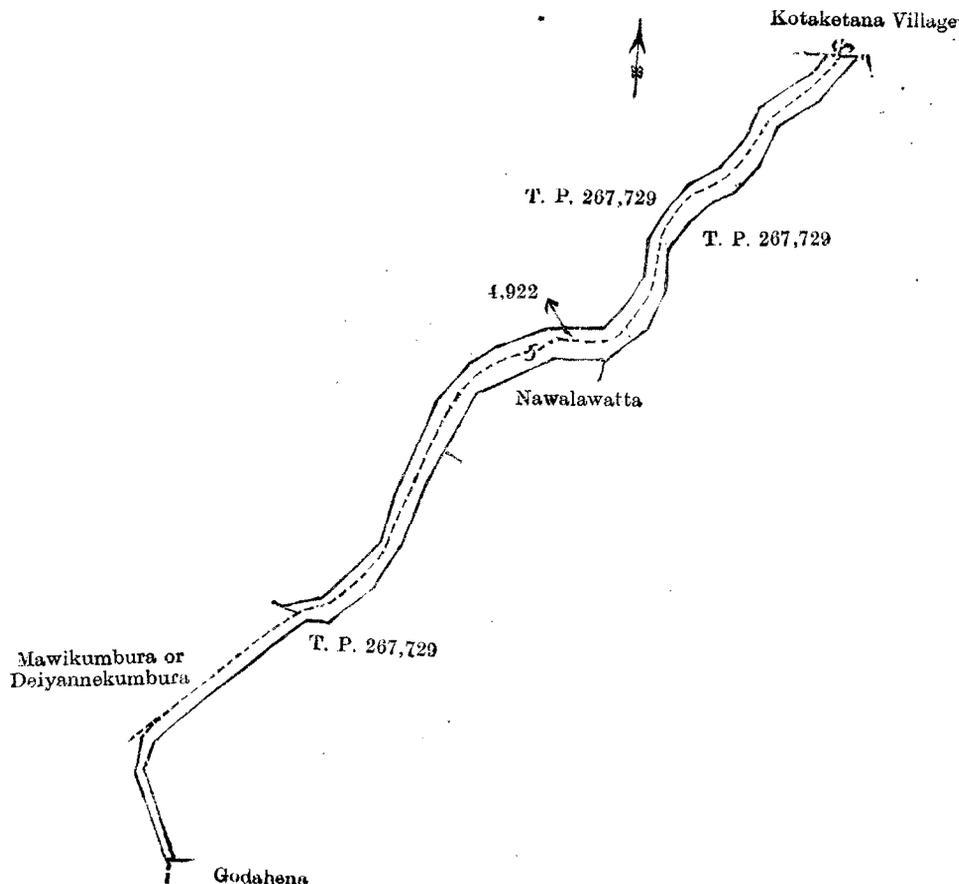
W. C. S. INGLES,
for Surveyor-General.

VIII.—Preliminary plan 1,824. Field sheets L/25/59 and O/5/3 A.

Situation: Hapurudeniya village in Meda pattu of Atakalan korale of Ratnapura District.

Lot.	Name of Land.	Extent, A. R. P.
4922	Batahena (reservation for path and paddy)	4 0 0

and bounded as follows: on the north by the village limit of Kotaketana; on the east by T. P. 267,729, Nawalawatta claimed by Howpe Mudiyanse Bandukhamy and Opata Tea and Rubber Company, T. P. 267,729; on the south by Godahena claimed by A. Mudalihamy and others; on the west by Mawikumbura or Deiyannekumbura claimed by G. Dingirimahatmaya and others, T. P. 267,729.



Surveyor-General's Office,
Colombo, January 5, 1910.

Scale of 8 Chains to an Inch.

W. C. S. INGLES,
for Surveyor-General.

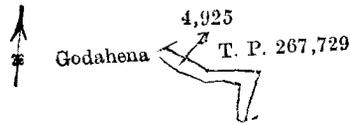
IX.—Preliminary plan 1,824. Field sheets L 25/59 B and O/5/3 A.
 Situation: Hapurudeniya village in Meda pattu of Atakalan korale of Ratnapura District.

Lot.	Name of Land.	Extent, A. R. P.
4925	Handumekumburagodahena	0 1 6

and bounded as follows: on the north and east by T. P. 267,729; on the south and west by Godahena claimed by A. Mudali-hamy and others.

June 10, 1910.

FREDERICK LEWIS,
 Special Officer.



Surveyor-General's Office,
 Colombo, January 5, 1910.
 Ratnapura S. O. 9

Scale of 8 Chains to an Inch.

W. C. S. INGLES,
 for Surveyor-General.

Order under Section 2 of "The Waste Lands Ordinances of 1897, 1899, 1900, and 1903,"
 declaring Land to be Crown Property.

In the matter of the land commonly called or known as Puhukoskabalehena, situate in the village of Karaputugala in the Gangaboda pattu of the Matara District, in the Southern Province, and of "The Waste Lands Ordinances of 1897, 1899, 1900, and 1903."

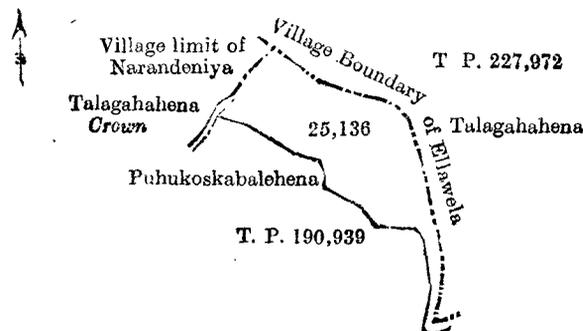
THE notice required by section 1 of "The Waste Lands Ordinances of 1897, 1899, 1900, and 1903," having been duly published in manner prescribed by that section in respect of the above-named land (*vide* Notice No. 3,722), and no claim having been made to the said land or to any interest therein within the period of three months from the date specified in the said notice, I, William Loring Kindersley, Assistant Government Agent of the Matara District, in the Southern Province, under and by virtue of the powers vested in me in that behalf by section 2 of the said Ordinances, do hereby on June 11, 1910, order and declare that the said land, as more fully described herein below, situate in the village of Karaputugala, in the Gangaboda pattu of the Matara District, in the Southern Province, and shown as lot 25,136 in preliminary plan 8,518, and in the annexed diagram, and containing in extent 3 acres 1 rood and 32 perches, is the property of the Crown.

Description of the Land referred to.

The land commonly called or known as Puhukoskabalehena, situated at Karaputugala, in the Gangaboda pattu of the Matara District, Southern Province, containing in extent 3 acres 1 rood and 32 perches, shown as lot 25,136 in preliminary plan 8,518, and in the annexed diagram, and bounded as follows: on the north and east by the village boundary of Ellawela; on the south by Puhukoskabalehena claimed by Hewakankanange Babandirisa (T. P. 190,939); and on the west by the village limit of Narandeniya.

June 11, 1910.

W. L. KINDERSLEY,
 Assistant Government Agent.



Surveyor-General's Office,
 Colombo, July 26, 1909.

Scale of 8 Chains to an Inch.

W. C. S. INGLES,
 for Surveyor-General.

Order under Section 2 of "The Waste Lands Ordinances of 1897, 1899, 1900, and 1903,"
 declaring Lands to be Crown Property.

In the matter of the lands commonly called or known as Batahenegodella *alias* Gederawatta, Naymullehena, Pitadeniyakuttiya, Nayamullehena, and Muttaikandekumbura *alias* Nayamullehena, situate in the village of Morawaka, in the Morawak korale of the Matara District, in the Southern Province, and of "The Waste Lands Ordinances of 1897, 1899, 1900, and 1903."

THE notice required by section 1 of "The Waste Lands Ordinances of 1897, 1899, 1900, and 1903," having been duly published in manner prescribed by that section in respect of the above-named land (*vide* Notice No. 3,696), and no claim having been made to the said land or to any interest therein within the period of three months from the date specified in the said notice, I, William Loring Kindersley, Assistant Government Agent of the Matara District, of the Southern Province, under and by virtue of the powers vested in me in that behalf by section 2 of the said Ordinances, do hereby on May 16, 1910, order and declare that the said lands, as more fully described herein below, situate in the village of Morawaka, in the Morawak korale of the Matara District, in the Southern Province, and shown as lots 60, 114a, 7a1, and 129-130, in block survey preliminary plan 40, and in the annexed diagrams, and containing in extent 3 acres 1 rood and 13 perches, are the property of the Crown.

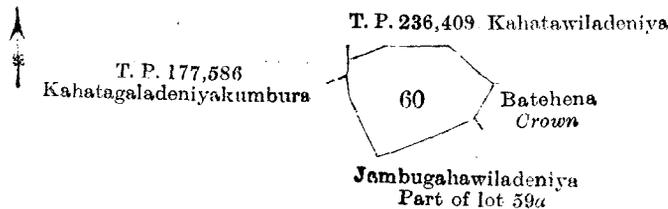
Description of the Lands referred to.

The following lots situated in the village of Morawaka, in Morawak korale of the Matara District, in the Southern Province, as described in the annexed diagrams :—

I.—Preliminary plan 40. Field sheet B. S. O/14/24-32.
 Situation : Morawaka village in Morawak korale of Matara District.

Lot.	Name of Land.	Extent. A. R. P.
60	Batahenegodella <i>alias</i> Gedarawatta	1 3 30

and bounded as follows : on the north by T. P. 236,409, Kahatawiladeniya ; on the east by Batahena, Crown ; on the south by Jambugahawiladeniya, part of lot 59a claimed by T. Abeyawardena and others ; and on the west by T. P. 177,586, Kahatagaladeniyakumbura.



Surveyor-General's Office,
 Colombo, December 15, 1906.

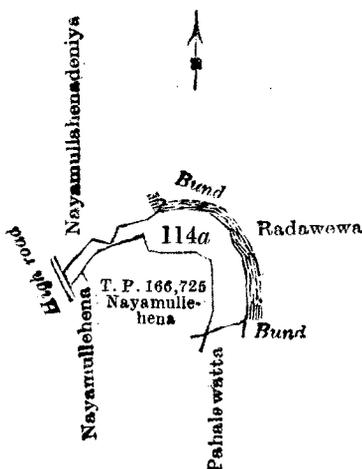
Scale of 8 Chains to an Inch.

C. MEADEN,
 for Surveyor-General.

II.—Preliminary plan 40. Field sheet O/14/24-32.
 Situation : Morawaka village in Morawak korale of Matara District.

Lot.	Name of Land.	Extent. A. R. P.
114a	Naymullehena	1 0 20

and bounded as follows : on the north by Nayamullehenedeniya claimed by Banagala Sumana Unnanse and bund ; on the east by Radawewa, lot 113, claimed by Liyanagama Sinno Appu and others ; on the south by Pahalewatta claimed by Rathege Andris and others ; T. P. 166,725. Nayamulle and Nayamullehena, claimed by Banagala Sumana Unnanse ; and on the west by high road.



Surveyor-General's Office,
 Colombo, December 15, 1906.


Scale of 8 Chains to an Inch.

C. MEADEN,
 for Surveyor-General.

III.—Preliminary plan 40. Field sheet O 14/24-32.
 Situation : Morawaka village in Morawak korale of Matara District.

Lot.	Name of Land.	Extent. A. R. P.
7a1	Pitadeniyakuttiya	0 0 26

and bounded as follows : on the north and east by P. W. D. road from Akuressa to Viharahena ; on the south and west by T. P. 109,798, Pahalamuttettukumbura and Puruduliyaddekumbura claimed by Banagala Sumana Unnanse.



Scale of 8 Chains to an Inch.

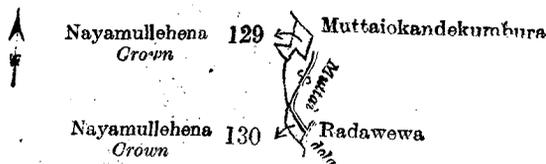
Surveyor-General's Office,
 Colombo, April 16, 1907.

C. MEADEN,
 for Surveyor-General.

IV.—Preliminary plan 40. Field sheet B. S. O/14/24-32.
 Situation : Morawaka village in Morawak korale of Matara District.

Lot.	Name of Land.	Extent. A. R. P.
129	Nayamullehena	0 0 13

and bounded on the north and east by Muttaikandekumbura claimed by Jasin Liyanage Dandiris ; on the south and west by Nayamullehena declared Crown.



Scale of 8 Chains to an Inch.

Surveyor-General's Office,
Colombo, December 15, 1906.

C. MEADEN,
for Surveyor-General.

V.—Preliminary plan 40. Field sheet B. S: O/14/24-32.

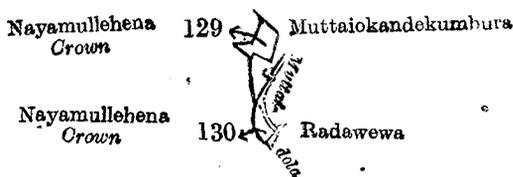
Situation: Morawaka village in Morawak korale of Matara District.

Lot.	Name of Land.	Extent, A. R. P.
130	Muttaiokandekumbura <i>alias</i> Nayamullehena	0 0 4

and bounded on the north and south by Muttaiokande-dola; on the east by Radawewa claimed by Liyanagama Sinno Appu and others; on the west by Nayamullehena declared Crown.

Matara Kachcheri,
May 16, 1910.

W. L. KINDERSLEY,
Assistant Government Agent.



Scale of 8 Chains to an Inch.

Surveyor-General's Office,
Colombo, December 15, 1906.

C. MEADEN,
for Surveyor-General.

Order under Section 2 of "The Waste Lands Ordinances of 1897, 1899, 1900, and 1903,"
declaring Lands to be Crown Property.

In the matter of the lands commonly called or known as Sittara-achcharigekumburadeniya, Parapanullegewattechena, Gurubeulkadahena, Nawalawattechenyaya, Diyawalahena, and Kalingalahena, situate in the village of Siyambalagoda, in the Morawak korale of the Matara District, in the Southern Province, and of "The Waste Lands Ordinances of 1897, 1899, 1900, and 1903."

The notice required by section 1 of "The Waste Lands Ordinances of 1897, 1899, 1900, and 1903," having been duly published in manner prescribed by that section in respect of the above-named land (*vide* Notice No. 3,695), and no claim having been made to the said land or to any interest therein within the period of three months from the date specified in the said notice, I, William Loring Kindersley, Assistant Government Agent of the Matara District, in the Southern Province, under and by virtue of the powers vested in me in that behalf by section 2 of the said Ordinances, do hereby on May 16, 1910, order and declare that the said lands, as more fully described herein below, situate in the village of Siyambalagoda, in the Morawak korale of the Matara District, in the Southern Province, and shown as lots 126d, 138, 162e, 162k, 162l, and 162z, in block survey preliminary plan 12, and in the annexed diagrams, and containing in extent 48 acres 1 rood and 25 perches, are the property of the Crown.

Description of the Lands referred to.

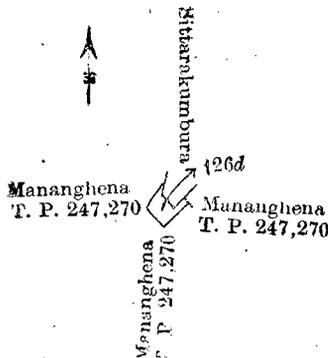
The following lots situated in the village of Siyambalagoda, in Morawak korale of the Matara District, Southern Province, as described in the annexed diagrams:—

I.—Preliminary plan 12. Field sheet O/14/56-64.

Situation: Siyambalagoda village in Morawak korale of Matara District.

Lot.	Name of Land.	Extent, A. R. P.
126d	Sittara-achcharigekumburadeniya	0 0 15

and bounded as follows: on the north by Sittarakumbura claimed by Sittara-achcharige Siman and others; on the east, south, and west by Mananghena shown in T. P. 247,270.



Scale of 8 Chains to an Inch.

Surveyor-General's Office,
Colombo, May 3, 1909.

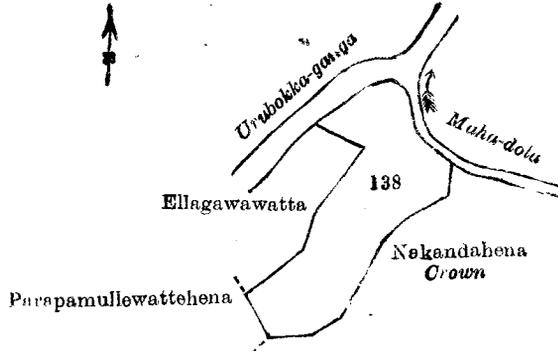
J. B. M. RIDOUT,
for Acting Surveyor-General.

II.—Preliminary plan 12. Field sheet O/15/49-57.

Situation : Siyambalagoda village in Morawak korale of Matara District.

Lot.	Name of Land.	Extent, A. R. P.
138	Parapamullegewaterhena	3 3 9

and bounded as follows : on the north by Urubokka-ganga and Maha-dola ; on the east by Maha-dola and Nakandahena declared Crown ; on the south by Nakandahena declared Crown ; and on the west by Parapamullewatterhena claimed by J. G. Don Salaman and others and Ellagawawatta claimed by J. G. Don Juwanis and others.



Surveyor-General's Office,
Colombo, May 3, 1909.

Scale of 8 Chains to an Inch.

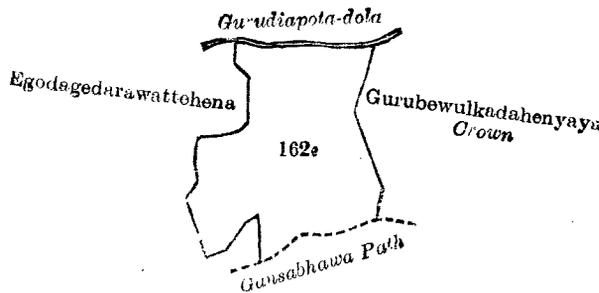
J. B. M. RIDOUT,
for Acting Surveyor-General.

III.—Preliminary plan 12. Field sheet O/14/40-48, O/14/56-64.

Situation : Siyambalagoda village in Morawak korale of Matara District

Lot.	Name of Land.	Extent, A. R. P.
162e	Gurubeulkadahena	5 0 8

and bounded as follows : on the north by Gurudiyapotadola ; on the east by Gurubeulkadahenyaya declared Crown ; on the south by the Gansabhawa path ; and on the west by Egodagedarawattahena claimed by Mahagama Don Salaman and others.



Surveyor-General's Office,
Colombo, May 3, 1909.

Scale of 8 Chains to an Inch.

J. B. M. RIDOUT,
for Acting Surveyor-General.

IV.—Preliminary plan 12. Field sheet O/14/56-64.

Situation : Siyambalagoda village in Morawak korale of Matara District.

Lot.	Name of Land.	Extent, A. R. P.
162k	Nawalawattahenyaya	19 1 5

and bounded as follows : on the north by Tennepitahena claimed by Mahagama Janishamy and others, Koratuwegedehena claimed by Mahagama Abaran and others, and Diyawalahenyaya declared Crown ; on the east by Diyawalahenyaya declared Crown and Nettasinge Pitakoratuwahena shown in T. P. 248,024 ; on the south by Nettasingawatta claimed by Don Jamis de Silva Labala Dahanayaka, Galwala Liyaddagawakoratuwa claimed by Karanachcharige Wattuwana and others, Galwalaliyadda claimed by Karanachcharige Wattuwana and others, Nawalagodawatta claimed by Wellappulige Davith and others, Gonugahawatta claimed by Tukkuwawaduge Elias and others, Etabinagawakoratuwa claimed by Tukkuwawaduge Elias and others, Urubokka-ganga, Kumburagawakoratuwa claimed by Liddiahewa Radage Tochchina, Radaliyadda claimed by Tukkuwawaduge Elias and others, Pahalawatta claimed by Tukkuwawaduge Elias and others, Awariyawatta shown in T. P. 259,901, Awariyawatteliyadda claimed by Don Deonis Abesinhe, and Awariyawatta claimed by Don Andris Abesinge and others ; and on the west by Awariyawatta claimed by Don Deonis Abesinhe and others and Gansabhawa path.

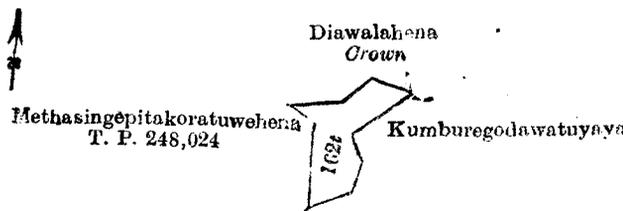
[For Diagram see page 840.]

V.—Preliminary plan 12. Field sheet O/15/49-57.

Situation : Siyambalagoda village in Morawak korale of Matara District.

Lot.	Name of Land.	Extent, A. R. P.
162l	Diyawalahena, &c.	0 3 30

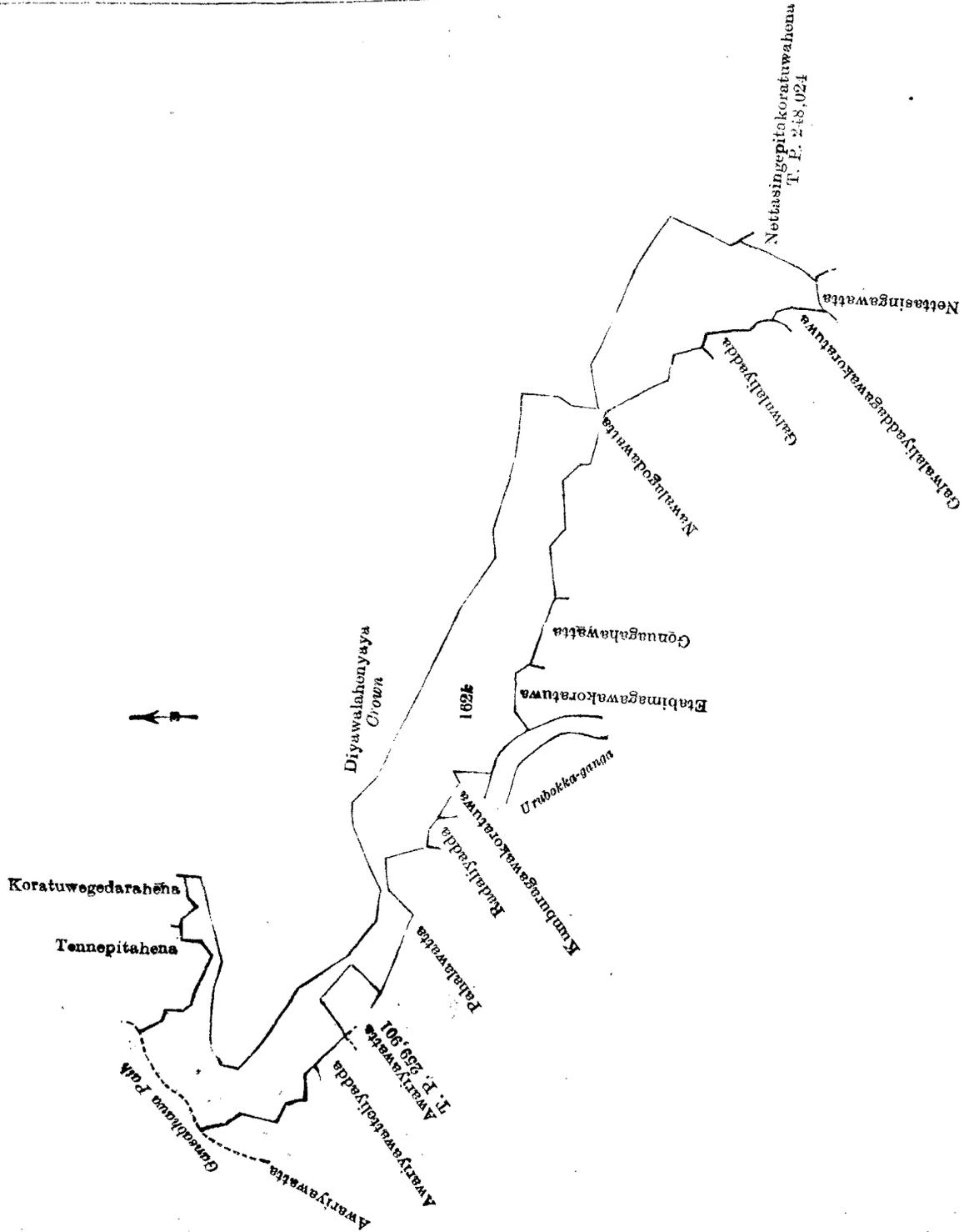
and bounded as follows : on the north by Diyawalahena declared Crown ; on the east and south by Kumburegodawatuyaya claimed by Wellappulige Heenappu and others ; and on the west by Methasingepitakoratuwehena shown in T. P. 248,024.



Surveyor-General's Office,
Colombo, May 3, 1909.

Scale of 8 Chains to an Inch.

J. B. M. RIDOUT,
for Acting Surveyor-General.



Surveyor-General's Office,
Colombo, May 3, 1909.

Scale of 8 Chains to an Inch.

J. B. M. RIDOUT,
for Acting Surveyor-General.

VI.—Preliminary plan 12. Field sheet O/15/49-57.

Situation : Siyambalagoda village in Morawak korale of Matara District.

Lot.	Name of Land.	Extent, A. R. P.
162z	Kalingalahena	19 0 38

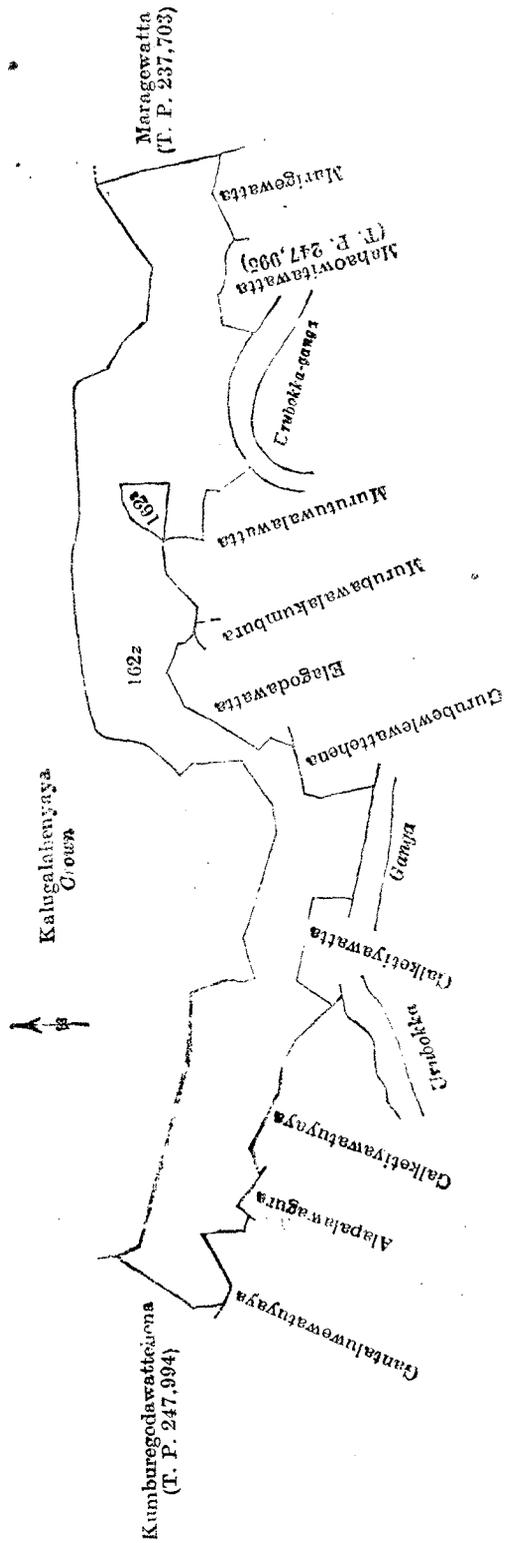
and bounded as follows : on the north by Kalugalahenyaya declared Crown ; on the east by Maragewatta shown in T. P. 237,703 ; on the south by Maragewatta claimed by Jayaweeragamage Don Janoris, Mahaowitawatta shown in T. P. 247,996, Urubokka-ganga, Murutuwawattakumbura claimed by Jayaweeragamage Don Abaran and others, Murubawalakumbura claimed by J. S. Don Abaran and others, Elagodawatta claimed by J. S. Don Abaran and others, Gurubewlewattēhena claimed by J. S. Don Abaran and others, Urubokka-ganga, Galketiyyawatta claimed by Wellappulige Don Salaman and others Galketiyyawattuyaya claimed by Wellappulige Don Salaman and others, Alapalawagura claimed by Wellappulige Heenappu and others, and Gantaluwewattuyaya claimed by Karanachcharige Wattuwana and others ; and on the west by Kumburegodawattēhena shown in T. P. 247,994.

NOTE.—The following lot included in the tracing is excluded from this part of the order, and its acreage of 1 rood and 11 perches is not included in the acreage of 19 acres and 38 perches given above :—

Lot.	Name of Land.	Extent, A. R. P.
162 ^a	Murutawelatennegewatta	0 1 11

Matara Kachcheri,
May 16, 1910.

W. L. KINDERSLEY,
Assistant Government Agent.



Surveyor-General's Office,
Colombo, May 3, 1910.

Scale of 8 Chains to an Inch.

J. B. M. RIDOUT,
for Acting Surveyor-General.