

Ceylon Government Gazette

Published by Authority.

No. 6,410 — FRIDAY, NOVEMBER 11, 1910.

PART I.—General: Minutes, Proclamations, Appointments,
and General Government Notifications.

PART II.—Legal and Judicial.

PART III.—Provincial Administration.

PART IV.—Land Settlement.

PART V.—Mercantile, Marine, Municipal, Local, &c.

Separate paging is given to each Part in order that it may be filed separately.

Part IV.—Land Settlement.

	PAGE		PAGE
Preliminary Notices	1109	Final Orders	1173

PRELIMINARY NOTICES.

Hambantota Notice No. 3,922.

Notice under "The Waste Lands Ordinances of 1897, 1899, 1900, and 1903."

TAKE notice that unless within three months from November 11, 1910, the persons, if any, who claim any interest in the lands hereinafter mentioned or in any one or more of such lands make claim in person or in writing to the said lands or any of them or to some interest therein to C. V. Brayne, Esq., Special Officer appointed under section 28 of "The Waste Lands Ordinances of 1897, 1899, 1900, and 1903," at his office at Fort, Colombo :

Such Special Officer, in pursuance of the powers vested in him by the said Ordinances, will declare by writing under his hand that the said lands or such of them, as to which no claim has been made, are the property of the Crown.

C. V. BRAYNE,
Special Officer.

Description of the Lands referred to.

The following lots situated in the village of Horawinna, in the West Giruwa pattu of the Hambantota District, in the Southern Province, as described in the annexed diagrams :—

I.—Preliminary plan 210. Field sheet O/15/24-32.

Situation: Horawinna village in West Giruwa pattu of Hambantota District.

Lot.	Name of Land.	Extent, A. R. P.
30a ..	Godolpothagewatta ..	0 0 26

and bounded as follows : on the north by Uswattehena claimed by the Crown ; on the east by Kattadigeruppa claimed by the Crown ; on the south by Godolpothagewatta claimed by the Crown and Kodikankanange Don Seadoris ; on the west by Uswattehena claimed by the Crown.



Scale of 8 Chains to an Inch.

Surveyor-General's Office,
Colombo, October 7, 1910.

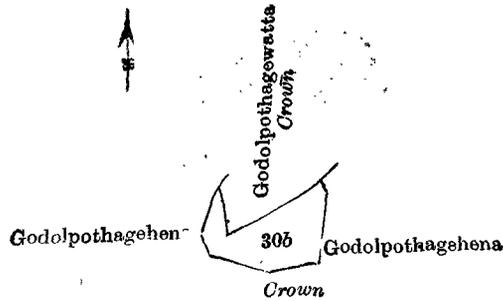
A. H. G. DAWSON,
for Acting Surveyor-General.

II.—Preliminary plan 210. Field sheet O/15/24-32.

Situation : Horawinna village in West Giruwa pattu of Hambantota District.

Lot.	Name of Land.	Extent, A. R. P.
30b	Godolpothagewatta ..	1 0 28

and bounded as follows : on the north by Godolpothagewatta claimed by the Crown and Kodikankanange Don Siyadoris ; on the east, south, and west by Godolpothagehena claimed by the Crown.



Surveyor-General's Office,
Colombo, October 7, 1910.

Scale of 8 Chains to an Inch.

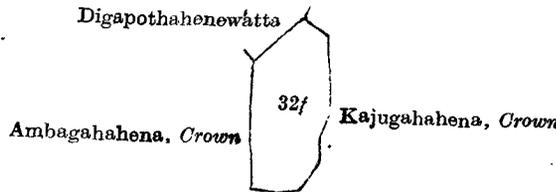
A. H. G. DAWSON,
for Acting Surveyor-General.

III.—Preliminary plan 210. Field sheet O/15/24-32.

Situation : Horawinna village in West Giruwa pattu of Hambantota District.

Lot.	Name of Land.	Extent, A. R. P.
32f	Katukomshenewatta ..	1 3 24

and bounded as follows : on the north by Digapothahenewatta claimed by Vitaranage Downan, Kajugahahena claimed by the Crown ; on the east and south by Kajugahahena claimed by the Crown ; on the west by Ambagahahena claimed by the Crown.



Surveyor-General's Office,
Colombo, October 7, 1910.

Scale of 8 Chains to an Inch.

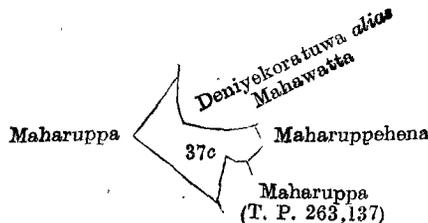
A. H. G. DAWSON,
for Acting Surveyor-General.

IV.—Preliminary plan 210. Field sheet O/15/24-32.

Situation : Horawinna village in West Giruwa pattu of Hambantota District.

Lot.	Name of Land.	Extent, A. R. P.
37c	Deniyakoratuwemahawatta ..	1 0 11

and bounded as follows : on the north by Deniyekoratuwa alias Mahawatta claimed by Amarakon Dissanayakage Adanhamy and others ; on the east by Maharuppehena to be declared to be Crown property under the Waste Lands Ordinances, Maharuppa sold by the Crown (T. P. 263,137) ; on the south and west by Maharuppa claimed by Amarakon Dissanayakage Adanhamy and others.



Surveyor-General's Office,
Colombo, October 7, 1910.

Scale of 8 Chains to an Inch.

A. H. G. DAWSON,
for Acting Surveyor-General.

Hambantota S. O. 66—1910.

Kurunegala Notice No. 3,923.

Notice under "The Waste Lands Ordinances of 1897, 1899, 1900, and 1903."

TAKE notice that unless within three months from November 11, 1910, the persons, if any, who claim any interest in the land hereinafter mentioned make claim in person or in writing to the said land or to some interest therein to J. M. Davies, Esq., Special Officer appointed under section 28 of "The Waste Lands Ordinances of 1897, 1899, 1900, and 1903," at his office at Fort, Colombo :

Such Special Officer, in pursuance of the powers vested in him by the said Ordinances, will declare by writing under his hand that the land, to which no claim has been made, is the property of the Crown.

J. M. DAVIES,
Special Officer.

Description of the Land referred to.

The land commonly called or known as Public Works Department bungalow and garden, situated in the village of Malgamuwa, in the Meda Pattu Korale West of the Katugampola hatpattu of the Kurunegala District, in the North-Western Province, containing in extent 35 perches, shown as lot 11 in preliminary plan 381, and in the annexed diagram, and bounded as follows: on the north, east, and south by part of T. P. 103,302; on the west by the road from Negombo to Kurunegala.



Surveyor-General's Office,
Colombo, October 12, 1910.

Scale of 8 Chains to an Inch.

Kurunegala S. O. 82—1910

A. H. G. DAWSON,
for Acting Surveyor-General.

Uva Notice No. 3,924.**Notice under "The Waste Lands Ordinances of 1897, 1899, 1900, and 1903."**

TAKE notice that unless within three months from November 11, 1910, the persons, if any, who claim any interest in the lands hereinafter mentioned or in any one or more of such lands or to some interest therein make claim in person or in writing to the said lands or any of them or to some interest therein to J. M. Davies, Esq., Special Officer appointed under section 28 of "The Waste Lands Ordinances of 1897, 1899, 1900, and 1903," at his office at Fort, Colombo:

Such Special Officer, in pursuance of the powers vested in him by the said Ordinances, will declare by writing under his hand that the said lands or such of them, as to which no claim has been made, are the property of the Crown.

J. M. DAVIES,
Special Officer.

Description of the Lands referred to.

The following lots situated in the village of Kadurugamuwa, in the Mahapalata korale of the Udukinda division, in the Province of Uva, as described in the annexed diagrams:—

I.—Preliminary plan 114.

Situation: Kadurugamuwa village in Mahapalata korale of Udukinda division in the Province of Uva.

Lot.	Name of Land.	Extent, A. R. P.	Lot.	Name of Land.	Extent, A. R. P.
1 ..	Redikehenepatana (Boer camp)	.. 10 0 14	7 ..	Koholanewewa (Boer camp)	.. 2 0 31
2 ..	Talawawattepatana (do.)	.. 5 1 34	9 ..	Diyatalawepatana (do.)	.. 260 0 0
3 ..	Diyatalawepota (do.)	.. 38 2 17	9a ..	Umankandurepatana (do.)	.. 0 0 33
3½ ..	Do. (do.)	.. 2 3 12	9b ..	Do. (do.)	.. 0 0 21
4 ..	Do. (do.)	.. 2 3 6	9½ ..	Talawawattepatana (do.)	.. 2 0 22
5 ..	Katawalatenneulpota (do.)	.. 3 1 37			
6 ..	Koholanepatana (do.)	.. 5 0 6			332 3 33

and bounded as follows: on the north by the village limit of Ella; on the east by the village limit of Kahagolla; on the south by part of T. P. 161,268, Umankandurapatana claimed by the Crown, Kirimaduwapatana claimed by the Crown; on the west by Kirimaduwapatana claimed by the Crown, the village limit of Alutwela, the Welgollekandura.

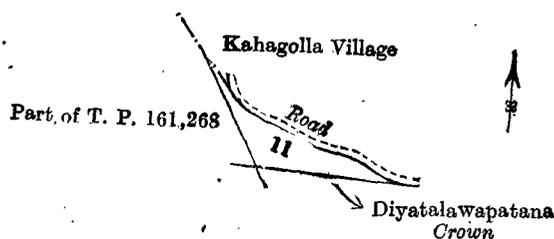
[For Diagram see page 1112].

II.—Preliminary plan 114.

Situation: Kadurugamuwa village in the Mahapalata korale of the Udukinda Division in the Province of Uva.

Lot.	Name of Land.	Extent, A. R. P.
11	Kirimaduwapatana (Boer camp)	.. 0 3 20

and bounded as follows: on the north by the village limit of Kahagolla, a road; on the east by a road; on the south by Diyatalawapatana claimed by the Crown; on the west by part of T. P. 161,268.

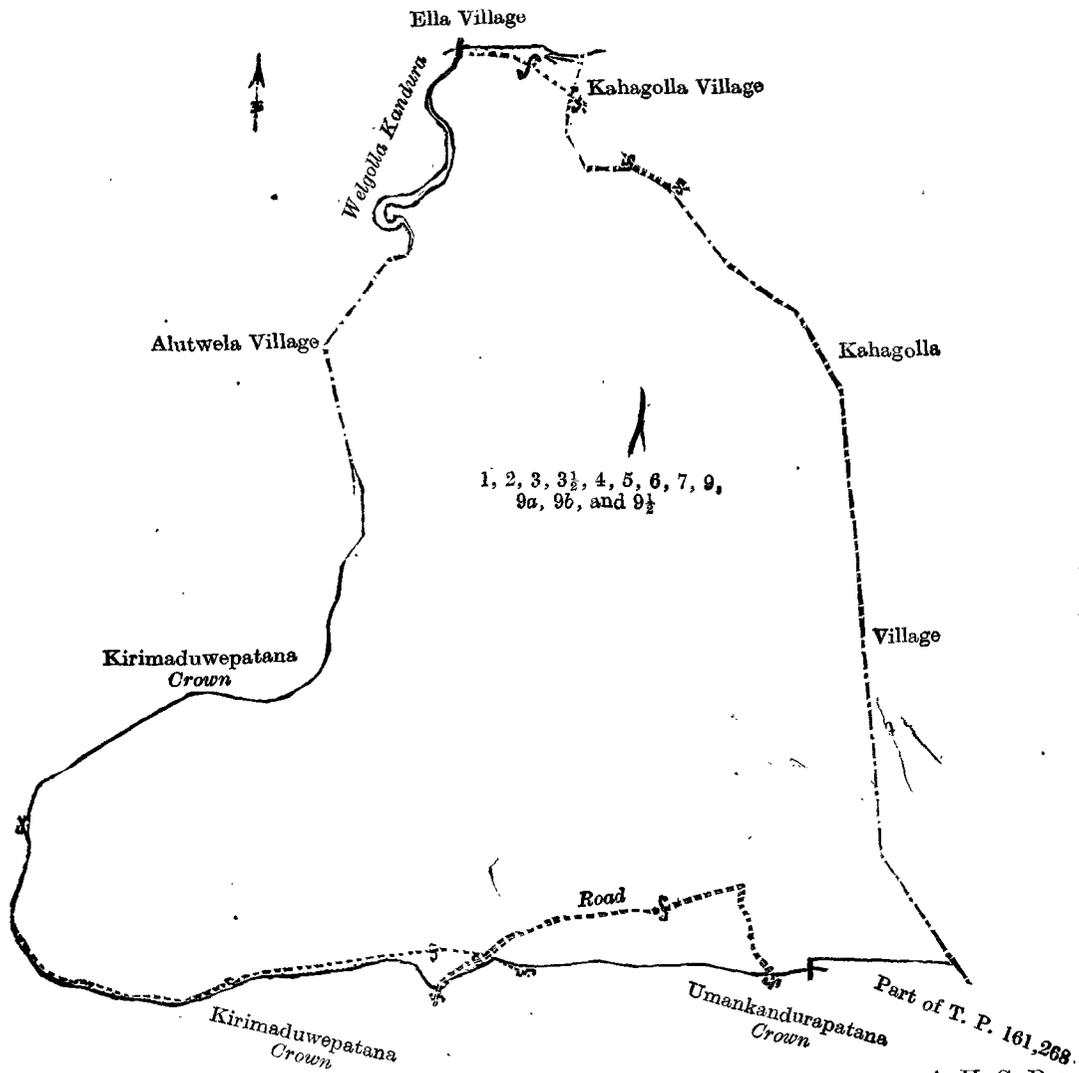


Surveyor-General's Office,
Colombo, October 3, 1910.

Scale of 8 Chains to an Inch.

Uva S. O. 12—1910.

A. H. G. DAWSON,
for Acting Surveyor-General.



Surveyor-General's Office,
Colombo, October 3, 1910.

Scale of 16 Chains to an Inch.

A. H. G. DAWSON,
for Acting Surveyor-General.

Matara Notice No. 3,925.

Notice under "The Waste Lands Ordinances of 1897, 1899, 1900, and 1903."

TAKE notice that unless within three months from November 11, 1910, the persons, if any, who claim any interest in the land hereinafter mentioned appear before the Assistant Government Agent of the Matara District, at the Matara Kachcheri, and make claim to the said land or to some interest therein :

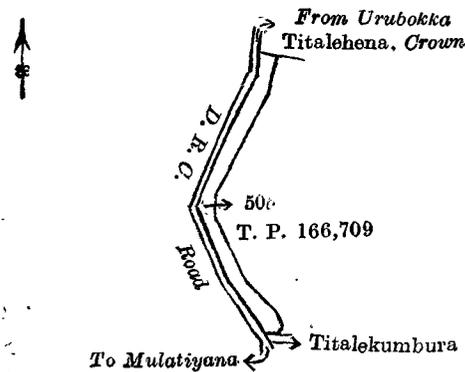
Such Assistant Government Agent, in pursuance of the powers in him vested by "The Waste Lands Ordinances of 1897, 1899, 1900, and 1903," will declare by writing under his hand that the said land, to which no claim has been made, is the property of the Crown.

W. L. KINDERSLEY,
Assistant Government Agent.

Description of the Land referred to.

The land commonly called or known as road reservation, situated in the village of Urubokka, in the Morawak korale of the Matara District, Southern Province, containing in extent 3 roods and 5 perches, shown as lot 50b in block survey preliminary plan 23, and in the annexed certified tracing therefrom, and bounded as follows : on the north by Titalehena declared Crown under the Waste Lands Ordinances ; on the east by the land in T. P. 166,709 ; on the south by Titalekumbura claimed by D. N. Abeywickrema and others ; and on the west by the D. R. C. road from Urubokka to Mulatiyana.

Field sheet O/15/5-13.



Surveyor-General's Office,
Colombo, June 18, 1908.

Scale of 8 Chains to an Inch.

R. S. TEMPLETON,
Acting Surveyor-General.

FINAL ORDERS.

Galle S. O. No. 216.

Order under Section 2 of "The Waste Lands Ordinances of 1897, 1899, 1900, and 1903," declaring Lands to be Crown Property.

In the matter of the lands commonly called or known as Badamekumburepara-addarakella, Kitulegodakota, Potewilagodella, &c., situate in the village of Tawalama, in the Hinidum pattu of the Galle District, in the Southern Province, and of "The Waste Lands Ordinances of 1897, 1899, 1900, and 1903."

THE notice required by section 1 of "The Waste Lands Ordinances of 1897, 1899, 1900, and 1903," having been duly published in manner prescribed by that section in respect of the above-named lands (*vide* Notice No. 3,600), and no claim having been made to the said lands or to any interest therein within the period of three months from the date specified in the said notice, I, John Still, Special Officer appointed under section 28 of the said Ordinances, under and by virtue of the powers vested in me in that behalf by section 2 of the said Ordinances, do hereby on September 24, 1910, order and declare that the said lands, as more fully described herein below, situate in the village of Tawalama, in the Hinidum pattu of the Galle District, in the Southern Province, and shown as lots 29c, 193, 104, 112a, 113a, 157, 175, 205, 181, 192b, in preliminary plan 483 and in the annexed diagrams, and containing in extent 13 acres and 5 perches, are the property of the Crown.

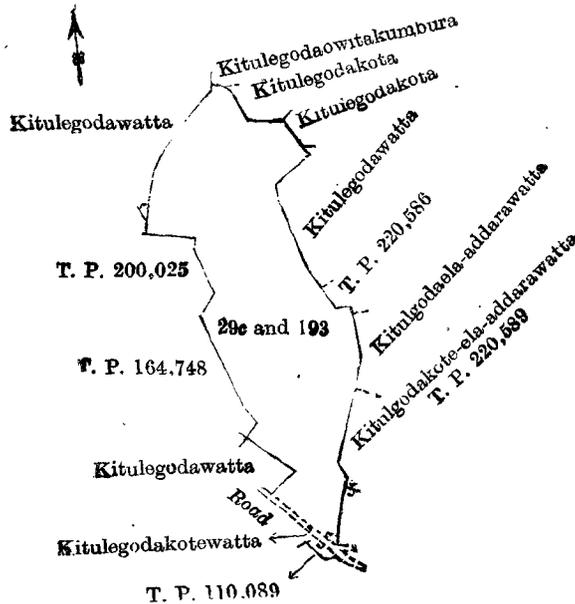
Description of the Lands referred to.

The following lots situated in the village of Tawalama, in the Hinidum pattu of the Galle District, in the Southern Province, as described in the annexed diagrams :—

I.—Preliminary plan 483. Field sheet O/9/33-41.
Situation : Tawalama village in Hinidum pattu of Galle District.

Lot.	Name of Land.	Extent, A. R. P.
29c	Badamekumburapara-addarakella	0 0 10
193	Kitulegodakota	8 0 14
		8 0 24

and bounded as follows : on the north by Kitulegodaowitakumbura claimed by Kirindege Janis and others, Kitulegodakota claimed by Kirindege Hinni Appu and others and now sold by the Crown, Kitulegodakota (private) ; on the east by Kitulegodawatta claimed by Pussewilage Sinno Appu and others, T. P. 220,586, Kitulgodaela-addarawatta claimed by William de S. W. Karunaratna, Kitulgodakote-ela-addarawatta (T. P. 220,589) ; on the south by T. P. 110,089, Kitulegodakotewatta claimed by Pussewilage Janis, a road ; on the west by Kitulegodawatta claimed by Don Cornelis Wijesekera, T. P. 164,748, T. P. 200,025, Kitulegodawatta claimed by K. Baba Appu and others.



Surveyor-General's Office,
Colombo, July 16, 1909.

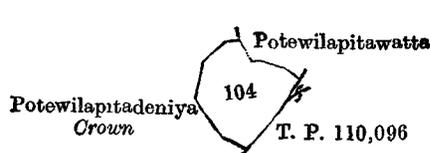
Scale of 8 Chains to an Inch.

J. B. M. RIDOUT,
for Surveyor-General.

II.—Preliminary plan 483. Field sheet O/9/49-57.
Situation : Tawalama village in Hinidum pattu of Galle District.

Lot.	Name of Land.	Extent, A. R. P.
104	Potewilagodella	1 0 24

and bounded as follows : on the north by Potewilapitawatta claimed by Gamage Pedris and now granted at half-improved value ; on the east by T. P. 110,096 ; on the south and west by Pottewilapitadeniya claimed by the Crown.



Surveyor-General's Office,
Colombo, July 16, 1909.

Scale of 8 Chains to an Inch.

J. B. M. RIDOUT,
for Surveyor-General.

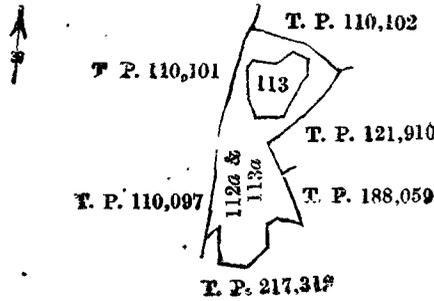
III.—Preliminary plan 483. Field sheet O/9/49-57.
 Situation: Tawalama village in Hinidum pattu of Galle District.

Lot.	Name of Land./	Extent, A. R. P.
112a ..	Diyanangodapolkoratuwalangadeniya	0 2 12
113a ..	Diyanangoda	1 2 34
		2 1 6

and bounded as follows: on the north by T. P. 110,102; on the east by T. Ps. 121,910 and 188,059; on the south by 217,312; on the west by T. Ps. 110,097 and 110,101.

Note.—The following lot lying within the above boundaries is excluded from this part of this order, and its acreage of 2 roods and 2 perches is not included in the acreage of 2 acres 1 rood and 6 perches given above:—

Lot.	Name of Land.	Extent, A. R. P.
113 ..	Diyanangodawatta	0 2 2



Surveyor-General's Office,
 Colombo, July 16, 1909.

Scale of 8 Chains to an Inch.

J. B. M. RIDOUT,
 for Surveyor-General.

IV.—Preliminary plan 483. Field sheet O/9/50-58.
 Situation: Tawalama village in Hinidum pattu of Galle District.

Lot.	Name of Land.	Extent, A. R. P.
157 ..	Moraowita-addaragodella	0 0 14

and bounded as follows: on the north, east, south, and west by the Talangala-ela.



Surveyor-General's Office,
 Colombo, July 16, 1909.

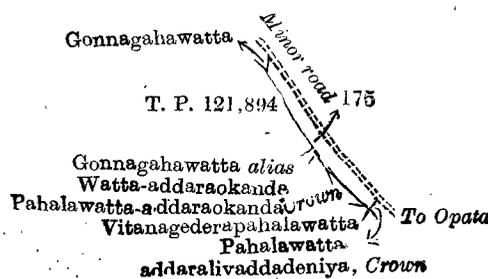
Scale of 8 Chains to an Inch.

J. B. M. RIDOUT,
 for Surveyor-General.

V.—Preliminary plan 483. Field sheet O/9/50-58.
 Situation: Tawalama village in Hinidum pattu of Galle District.

Lot.	Name of Land.	Extent, A. R. P.
175 ..	Pahalawatta-addaraokanda and Gonnagahawattedeniya	0 1 2

and bounded as follows: on the north by the minor road to Oyata; on the east by the minor road to Oyata, Pahalawatta-addaraliyaddedeniya belonging to the Crown; on the south by Vitanagedarapahalawatta claimed by Gamage Adirian, Pahalawatta-addaraokanda claimed by the Crown, Gonnagahawatta alias Watta-addaraokanda claimed by Gamage Deonis and others; on the west by T. P. 121,894, Gonnagahawatta claimed by G. Deonis and others.



Surveyor-General's Office,
 Colombo, July 16, 1909.

Scale of 8 Chains to an Inch.

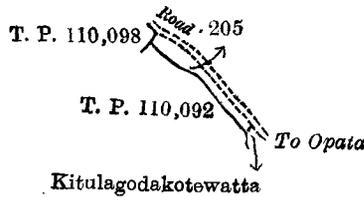
J. B. M. RIDOUT,
 for Surveyor-General.

VI.—Preliminary plan 483. Field sheet O 9 33-41.

Situation: Tawalama village in Hinidum pattu of Galle District.

Lot.	Name of Land.	Extent, A. R. P.
205	Dawatagodellakumbura-addarakoratuwa	0 0 35

and bounded as follows: on the north by the road to Ometa; on the east by Kitulegodakotewatta claimed by Pussewillage Janis; on the south by T. P. 110,092; on the west by T. P. 110,098.



Surveyor-General's Office,
Colombo, July 16, 1909.

Scale of 8 Chains to an Inch.

J. B. M. RIDOUT,
for Surveyor-General.

VII.—Preliminary plan 483. Field sheet O 9 50-58.

Situation: Tawalama village in Hinidum pattu of Galle District.

Lot.	Name of Land.	Extent, A. R. P.
181	Vitanagedarahenedeniya, Watta-addaraliyadda, Pahalawatteaddaraliyaddedeniya	0 3 11

and bounded as follows: on the north by Mahawilaowitawadiyewatta claimed by Gamage Paulu and others, T. P. 110,084; on the east by T. P. 110,081, Watta-addaraokanda claimed by G. Davith and others, Ganimbedola-addarawatta claimed by G. Paul and others; on the south by Heeraludola, Ganimbedola-addarawatta claimed by G. Paul and others; on the west by Vitanagedarahena claimed by the Crown, Vitanagedarahenedeniya, encroachment by L. de Silva and others, Vitanagedarapahalawatta (T. P. 110,141), Vitanagederapahalawatta, &c., claimed by Gamage Adirian and others, Pahalawatta-addaraokanda claimed by the Crown, a road.



Surveyor-General's Office,
Colombo, July 16, 1909.

Scale of 8 Chains to an Inch.

J. B. M. RIDOUT,
for Surveyor-General.

VIII.—Preliminary plan 483. Field sheet O 9 33-41.

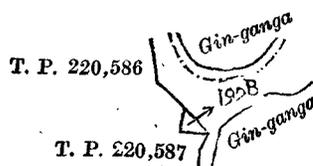
Situation: Tawalama village in Hinidum pattu of Galle District.

Lot.	Name of Land.	Extent, A. R. P.
192b	Modarakella	0 0 9

and bounded as follows: on the north and east by Gin-ganga; on the south by T. P. 220,587; on the west by T. P. 220,586

September 24, 1910.

JOHN STILL,
Special Office



Surveyor-General's Office,
Colombo, July 16, 1909.

Scale of 8 Chains to an Inch.

Hambantota S. O. No. 439.

**Order under Section 2 of "The Waste Lands Ordinances of 1897, 1899, 1900, and 1903,"
declaring Lands to be Crown Property.**

In the matter of the lands commonly called or known as Kongahawewa, Hinguruattearehenkella, Hinguruwelhenyaya-kella, &c., situate in the village of Kumbukmulla, in the West Giruwa pattu of the Hambantota District, in the Southern Province, and of "The Waste Lands Ordinances of 1897, 1899, 1900, and 1903."

THE notice required by section 1 of "The Waste Lands Ordinances of 1897, 1899, 1900, and 1903," having been duly published in manner prescribed by that section in respect of the above-named lands (*vide* Notice No. 2,923), and no claim having been made to the said lands or to any interest therein within the period of three months from the date specified in the said notice, I, John Murray Davies, Special Officer appointed under section 28 of the said Ordinances, under and by virtue of the powers vested in me in that behalf by section 2 of the said Ordinances, do hereby on July 30, 1910, order and declare that the said lands, as more fully described herein below, situate in the village of Kumbukmulla, in the West Giruwa pattu of the Hambantota District, in the Southern Province, and shown as lots 28; 29*d*, 29*e*, 29*b*, 2*a*, 5*c*, 5*d*, 11 in preliminary plan 247 and in the annexed diagrams, and containing in extent 5 acres and 26 perches, are the property of the Crown.

Description of the Lands referred to.

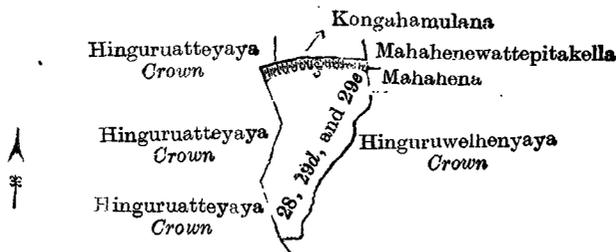
The following lots situated in the village of Kumbukmulla, in the West Giruwa pattu of the Hambantota District, in the Southern Province, as described in the annexed diagrams:—

I.—Preliminary plan 247. Field sheet P/16/4-12.

Situation: Kumbukmulla village in West Giruwa pattu of Hambantota District.

Lot.	Name of Land.	Extent, A. R. P.
28	Kongahawewa	1 3 26
29 <i>d</i>	Hinguruattearehenkella	0 0 16
29 <i>e</i>	Do.	0 0 12
		2 0 14

and bounded as follows: on the north by Hinguruatteyaya claimed by the Crown, Kongahamulana claimed by Palawinnage Jangoris and others; on the east by Mahahenewattepitakella claimed by Buddarakita Terunnanse of Galwewa temple, Mahahena declared the property of Buddarakita Terunnanse of Galwewa temple under the Waste Lands Ordinances, Hinguruwelhenyaya declared Crown under the Waste Lands Ordinances; on the south by Hinguruwelhenyaya declared Crown under the Waste Lands Ordinances; on the west by Hinguruatteyaya claimed by the Crown.



* Surveyor-General's Office,
Colombo, June 28, 1910.

Scale of 8 Chains to an Inch.

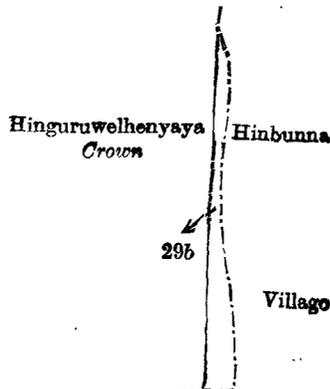
J. B. M. RIDOUT,
for Surveyor-General.

II.—Preliminary plan 247. Field sheet P/16/4-12.

Situation: Kumbukmulla village in West Giruwa pattu of Hambantota District.

Lot.	Name of Land.	Extent, A. R. P.
29 <i>b</i>	Hinguruwelhenyayekella	0 3 10

and bounded as follows: on the north, east, and south by the village limit of Hinbunna; on the west by Hinguruwelhenyaya declared Crown.



Surveyor-General's Office,
Colombo, October 29, 1907.

Scale of 8 Chains to an Inch.


J. B. M. RIDOUT,
for Surveyor-General.

III.—Preliminary plan 247. Field sheet P/16/4-12.

Situation: Kumbukmulla village in West Giruwa pattu of Hambantota District.

Lot.	Name of Land.	Extent, A. R. P.
2 <i>a</i>	Mandaaliyaiturukarapukella (P. P. 4,466/12,043)	0 0 10
5 <i>c</i>	Do.	1 1 39
5 <i>d</i>	Do.	0 0 19
		1 2 28

and bounded as follows : on the north by the Urubokka-oya ; on the east by the Polgahamulana claimed by R. W. Don Bastian, &c. ; on the south by T. P. 171,317 ; on the west by Hapugodagepanguwa claimed by estate of J. de Munasinghe Dissanayake.



Surveyor-General's Office,
Colombo, October 29, 1907.

Scale of 8 Chains to an Inch.

J. B. M. RIDOUT,
for Surveyor-General.


IV.—Preliminary plan 247. Field sheet P/16/4-12.
Situation : Kumbukmulla village in West Giruwa pattu of Hambantota District.

Lot.	Name of Land.	Extent, A. R. P.
11	Baddiweleamunakella	0 2 14

and bounded as follows : on the north by the Baddiweleamunakella belonging to Crown ; on the east, south, and west by the Urubokka-oya.

July 30, 1910.

J. M. DAVIES,
Special Officer.



Surveyor-General's Office,
Colombo, October 29, 1907.

Scale of 8 Chains to an Inch.

J. B. M. RIDOUT,
for Surveyor-General.

Hambantota S. O. No. 440.

Order under Section 2 of "The Waste Lands Ordinances of 1897, 1899, 1900, and 1903,"
declaring Lands to be Crown Property.

In the matter of the lands commonly called or known as Katuimbulgahahena, Gallindagodahena, situate in the village of Namaneliya, in the West Giruwa pattu of the Hambantota District, in the Southern Province, and of "The Waste Lands Ordinances of 1897, 1899, 1900, and 1903."

THE notice required by section 1 of "The Waste Lands Ordinances of 1897, 1899, 1900, and 1903," having been duly published in manner prescribed by that section in respect of the above-named lands (*vide* Notice No. 3,483), and no claim having been made to the said lands or to any interest therein within the period of three months from the date specified in the said notice, I, John Murray Davies, Special Officer appointed under section 28 of the said Ordinances, under and by virtue of the powers vested in me in that behalf by section 2 of the said Ordinances, do hereby on October 17, 1910, order and declare that the said lands, as more fully described herein below, situate in the village of Namaneliya, in the West Giruwa pattu of the Hambantota District, in the Southern Province, and shown as lots 161 and 12 in preliminary plan 214 and in the annexed diagrams, and containing in extent 6 acres 1 rood and 19 perches, are the property of the Crown.

Description of the Lands referred to.


The following lots situated in the village of Namaneliya, in the West Giruwa pattu of the Hambantota District, in the Southern Province, as described in the annexed diagrams :—

I.—Preliminary plan 214. Field sheet O/15/40-48.

Situation : Namaneliya village in Giruwa Pattu West of the Hambantota District.

Lot.	Name of Land.	Extent, A. R. P.
161	Katuimbulgahahena	0 1 32

and bounded as follows ; on the north by Mahakahatagahahena claimed by Sarambage Jayaratne Andirise Duraya and others ; on the east by Katuimbulgahahena claimed by Dewa Bandanage Abare and others ; on the south by Katuimbulgahahenekella claimed by Dewa Bandanage Nonachehi and others ; on the west by Katuimbulgahahena claimed by Dewa Bandanage Abare and others, Katuimbulgahahenewatta claimed by ditto.



Surveyor-General's Office,
Colombo, May 29, 1909.

Scale of 8 Chains to an Inch.

J. B. M. RIDOUT,
for Acting Surveyor-General.

II.—Preliminary plan 214. Field sheet O/15/55-63.

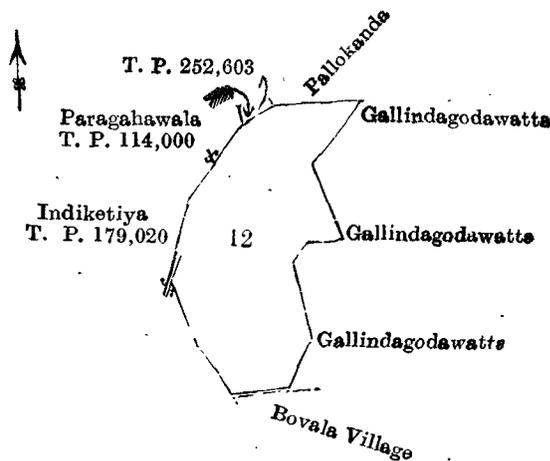
Situation : Namaneliya village in Giruwa Pattu West of the Hambantota District.

Lot.	Name of Land.	Extent, A. R. P.
12	Gallindagodahena	5 3 27

and bounded as follows : on the north by Pallokanda claimed by Kankanidurage Dowa and others ; on the east by Gallindagodawatta claimed by Kankanidurage Disaya and others, Gallindagodawatta claimed by Ediribandanage Batti, Gallindagodawatta claimed by Mahadurage, Kiri Banga ; on the south by the village limit of Bowala ; on the west by Indiketiya (T. P. 179,020), Paragahawala sold by the Crown to Mahamadu Casim Mahamadu Hassam of Dikwella (T. P. 114,000), T. P. 252,603.

October 17, 1910.

J. M. DAVIES,
Special Officer.



Surveyor-General's Office,
Colombo, May 29, 1909.

Scale of 8 Chains to an Inch.

J. B M RIDOUT,
for Acting Surveyor-General.

Hambantota S. O. No. 441.

**Order under Section 2 of "The Waste Lands Ordinances of 1897, 1899, 1900, and 1903,"
declaring Lands to be Crown Property.**

In the matter of the lands commonly called or known as Welikadehena, Indiketiyehehena, Mullenemullewewa (tank), Bogahahena (road reservation), road reservation, Lolugahamandiya, &c., situate in the village of Hatamune, in the West Giruwa pattu of the Hambantota District, in the Southern Province, and of "The Waste Lands Ordinances of 1897, 1899, 1900, and 1903."

THE notice required by section 1 of "The Waste Lands Ordinances of 1897, 1899, 1900, and 1903," having been duly published in manner prescribed by that section in-respect of the above-named lands (*vide* Notice No. 3,748), and no claim having been made to the said lands or to any interest therein within the period of three months from the date specified in the said notice, I, Frederick Lewis, Special Officer appointed under section 28 of the said Ordinances, under and by virtue of the powers vested in me in that behalf by section 2 of the said Ordinances, do hereby on September 28, 1910, order and declare that the said lands, as more fully described herein below, situate in the village of Hatamune, in the West Giruwa pattu of the Hambantota District, in the Southern Province, and shown as lots 1, 4, 6, 14a, 15b, 12, 13, 15, 15e, 15f in preliminary plan 242 and in the annexed diagrams, and containing in extent 244 acres and 10 perches, are the property of the Crown.

Description of the Lands referred to.

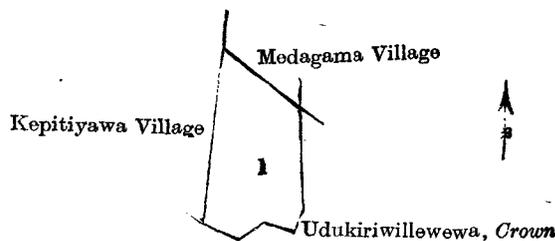
The following lots situated in the village of Hatamune, in the West Giruwa pattu of the Hambantota District, in the Southern Province, as described in the annexed diagrams:—

I.—Preliminary plan 242. Field sheet P/16/2-10.

Situation: Hatamune village in West Giruwa pattu of Hambantota District in the Southern Province.

Lot.	Name of Land.	Extent, A. R. P.
1	Welikadehena	2 1 20

and bounded as follows : on the north by the village limit of Medagama ; on the east and south by Udukiriwillewewa claimed by the Crown ; on the west by the village limit of Kepitiyawa.



Surveyor-General's Office,
Colombo, March 8, 1910.

Scale of 8 Chains to an Inch.

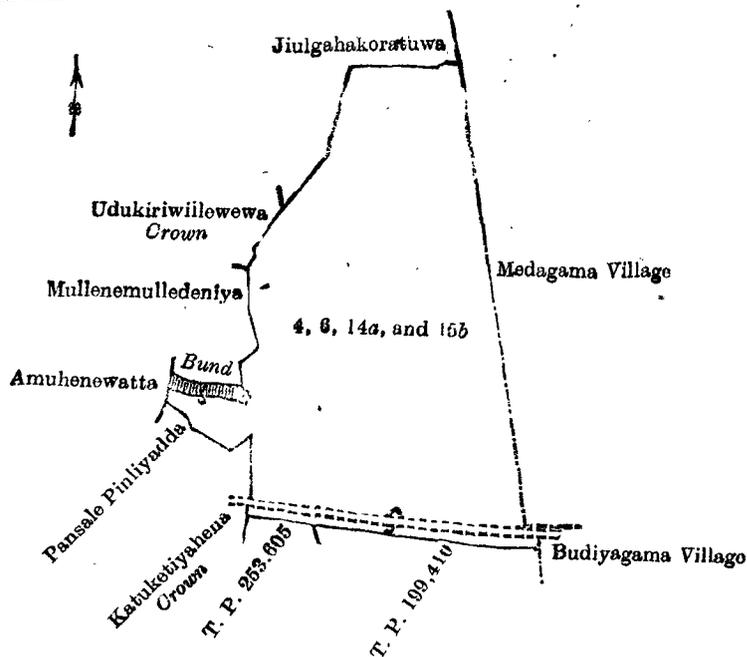
J. B. M. RIDOUT,
for Surveyor-General.

II.—Preliminary plan 242. Field sheet P/16/2-10.

Situation: Hatamune village in West Giruwa pattu of Hambantota District in the Southern Province.

Lot.	Name of Land.	Extent, A. R. P.	Lot.	Name of Land.	Extent, A. R. P.
4	Indiketiyehehena	16 3 27	15b	Road reservation	0 0 20
6	Mullenemullewewa (tank)	0 3 7			
14a	Bogahahena (road reservation)	0 1 36			18 1 10

and bounded as follows : on the north by Jiulgahakoratuwa claimed by G. Jayan and others ; on the east by the village limit of Medagama, the village limit of Budiyyagama ; on the south by T. P. 199,410 and T. P. 253,605 ; on the west by Katuketiyahena, &c., claimed by the Crown, Pansalepinliyadda claimed by Medagama pansala, Amuhenewatta claimed by Kalubadanage Janasa, Mullenemulleheniya claimed by K. Allisse, Udukiriwillewewa claimed by the Crown ; Jiulgahakoratuwa claimed by G. Jayan and others.



Surveyor-General's Office,
Colombo, March 8, 1910.

Scale of 8 Chains to an Inch.

J. B. M. RIDOUT,
for Surveyor-General.

III.—Preliminary plan 242. Field sheet P/16/2-'0, 18-26, and 17-25.

Situation: Hatamune village in West Giruwa pattu of Hambantota District in the Southern Province.

Lot.	Name of Land.	Extent, A. R. P.
12	Lolugahamandiya, Haliahena	11 2 38
13	Katuwahanawala (water-hole)	0 0 6
15	Katuketiyahena, Maraketiyahena, Kosgahahena, Welikadehena, Tanahengodelleyaya	210 2 0
15c	Komehena	0 2 16
		222 3 20

and bounded as follows: on the north by T. P. 259,459, T. P. 262,864, a road, T. P. 253,605; on the east by T. Ps. 199,410, 204,025, 226,294, 226,295, the village limit of Medagama; on the south by the village limit of Mukirigala; on the west by the village limit of Mukirigala, the village limit of Kepitiyawa.

[For Diagram see page 1120.]

IV.—Preliminary plan 242. Field sheet P/16/2-10.1

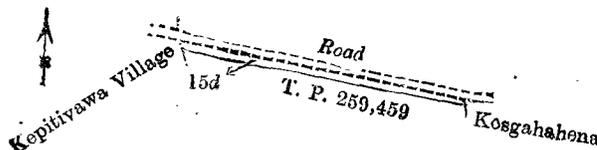
Situation: Hatamune village in West Giruwa pattu of Hambantota District in the Southern Province.

Lot.	Name of Land.	Extent, A. R. P.
15d	Katuketiyehena (reservation for minor road)	0 2 0

and bounded as follows: on the north by a road; on the east by Kosgahahena claimed by Medagama temple; on the south by T. P. 259,459; on the west by the village limit of Kepitiyawa.

September 28, 1910.

FREDERICK LEWIS,
Special Officer.



Surveyor-General's Office,
Colombo, March 8, 1910.

Scale of 8 Chains to an Inch.

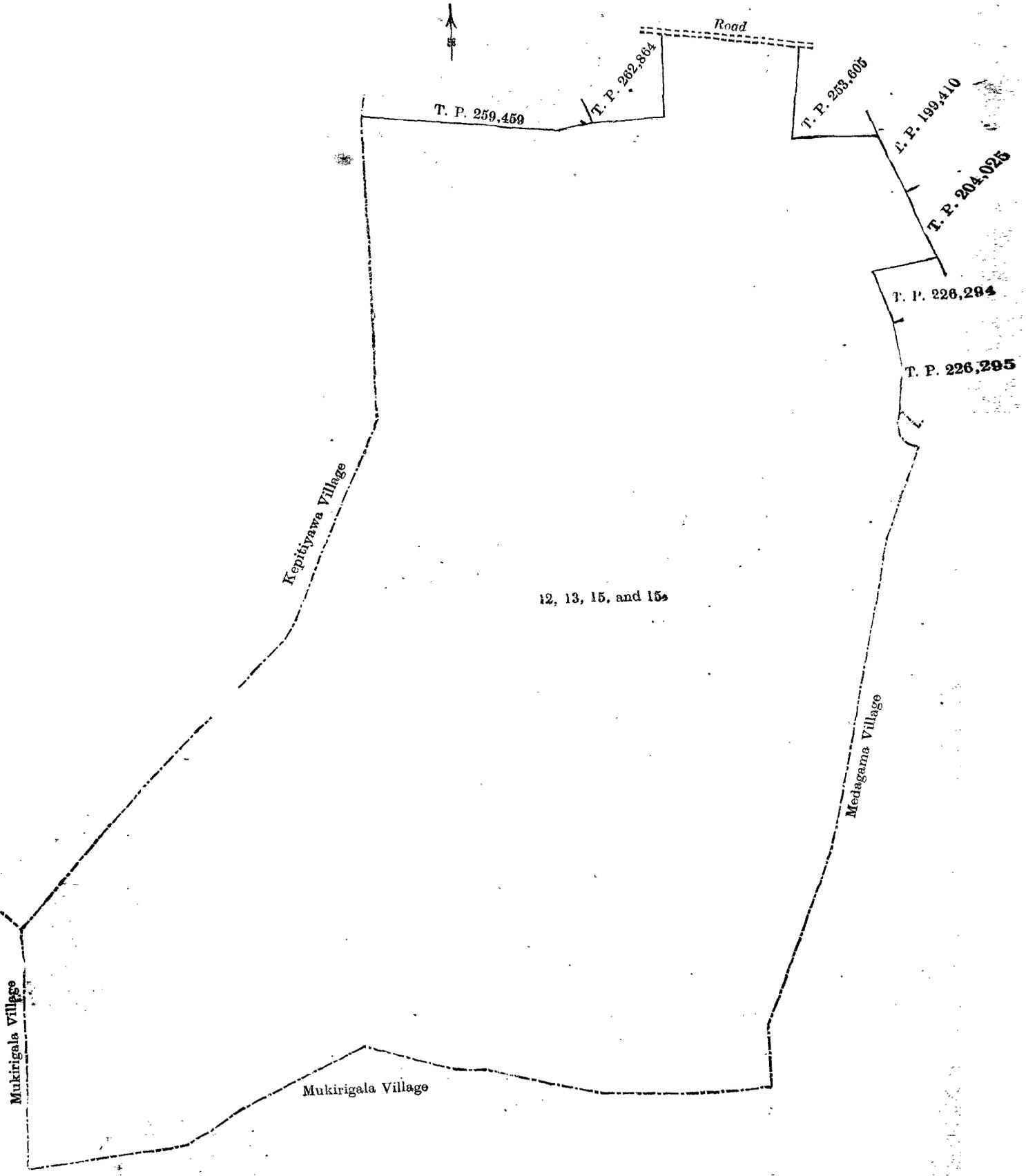
J. B. M. RIDOUT,
for Surveyor-General.

Anuradhapura S. O. No. 622.

Order under Section 2 of "The Waste Lands Ordinances of 1897, 1899, 1900, and 1903,"
declaring Lands to be Crown Property.

In the matter of the lands commonly called or known as Wewihalamukalana, Mediyawawilunkatuwa, &c., Wewapalahenyaya, Wekandapalahahena, bund reservation, Wewapalahadeniya, Mediyawatibamba, &c., Mailahena, &c., situate in the village of Mediyawa, in the Nambade tulana of the Eppawala korale of the Nuwaragampalata, in the North-Central Province, and of "The Waste Lands Ordinances of 1897, 1899, 1900, and 1903."

THE notice required by section 1 of "The Waste Lands Ordinances of 1897, 1899, 1900, and 1903," having been duly published in manner prescribed by that section in respect of the above-named lands (*vide* Notice No. 3,762), and no claim having been made to the said lands or to any interest therein within the period of three months from the date specified in the said notice, I, John Still, Special Officer appointed under section 28 of the said Ordinances, under and by virtue of the powers vested in me in that behalf by section 2 of the said Ordinances, do hereby on October 11, 1910, order and declare that the said lands, as more fully described herein below, situate in the village of Mediyawa, in the Nambade tulana of the



Eppawala korale of the Nuwaragam palata, in the North-Central Province, and shown as lots 1, 1a, 1b, 1c, 1d, 1e, 3, 3b, 4/1, 5/1, 5/2, 6, 6a, 7, 8/1, 8/2, 9, 10, 10a, 18, 18a, 21, 21a, 22, 22b, 22d, 23, 24, 24f, 24g, 24a, 24c, 24d, 24e, 25/3, 25/6, 25/9, 26, 26a, 26b, 27, 31, 32, 33, 34/1, and 35 in preliminary plan 188 and in the annexed diagram, and containing in extent 274 acres 2 roods 2 and perches, are the property of the Crown.

Description of the Lands referred to.

The following lots situated in the village of Mediyawa, in the Nambade tulana of the Eppawala korale of the Nuwaragam palata, in the North-Central Province, as described in the annexed diagram :—

Preliminary plan 188.

Situation : Mediyawa village in the Nambade tulana of the Eppawala korale of the Nuwaragam palata.

Lot.	Name of Land.	Extent, A. R. P.	Lot.	Name of Land.	Extent, A. R. P.
1	Wewihalamukalana	51 2 0	22b	Mailagahahena (path reservation)	0 0 18
1a	Mediyawawilunkatuwa	1 0 8	22d	Mailahena	0 3 20
1b	Do. (ela reservation)	0 1 36	23	Elagawadeniya	0 1 0
1c	Do. (road reservation)	0 1 8	24	Mediyawe-elagawamukalana	1 3 30
1d	Wewihalamukalana (road reservation)	4 0 25	24f	Kumbukgahakella	2 1 8
1e	Do.	22 1 30	24g	Pitawetiyekele	0 1 13
3	Wewapahalalenyaya	11 3 20	24a	Mediyawemukalana	1 2 17
3b	Do.	0 2 12	24c	—	0 2 18
4/1	Wekandapahalalena	0 2 25	24d	—	0 0 20
5/1	Bund reservation	0 0 6	24e	—	0 0 20
5/2	Do.	0 0 12	25/3	—	0 1 0
6	Wewapahalalenyaya	0 0 12	25/6	—	0 1 10
6a	Do.	0 0 10	25/9	—	0 1 0
7	Mediyawetisbamba	0 1 30	26	Mediyawawewaihalamukalana	43 1 13
8/1	Nelambagahawatta	0 0 6	26a	Do.	8 2 25
8/2	—	0 0 10	26b	Do. (bund reservation)	0 2 10
9	Kapurilageidama (tisbamba)	0 0 30	27	Elagawahena	3 0 8
10	Mediyawetisbamba	7 0 28	31	Akkarebimapahalalenyaya	22 3 21
10a	Bund reservation	1 1 5	32	Akkarebima	6 2 30
18	Wewapahalalokuna	1 0 0	33	Akkarebimahelamukalana	2 1 37
18a	Do.	0 3 0	34/1	Mediyaweledibima	0 3 15
21	Wewaihalalenyaya	36 1 20	35	Akkarebimahelalenyaya	18 1 20
21a	Do. (bund reservation)	0 0 16			
22	Tisbambepahala	8 3 20			274 2 2

and bounded as follows : on the north by the road from Tammuttegama to Kekirawa ; on the east by the village limit of Kadigawa, the village limit of Ambagaswewa, the village limit of Kiwulpitiya ; on the south by the village limit of Kattiyawa ; on the west by the village limit of Pahalataranagollewa, the village limit of Ihafataranagollewa, the village limit of Ku rukeppitiyawa, the village limit of Timagama.

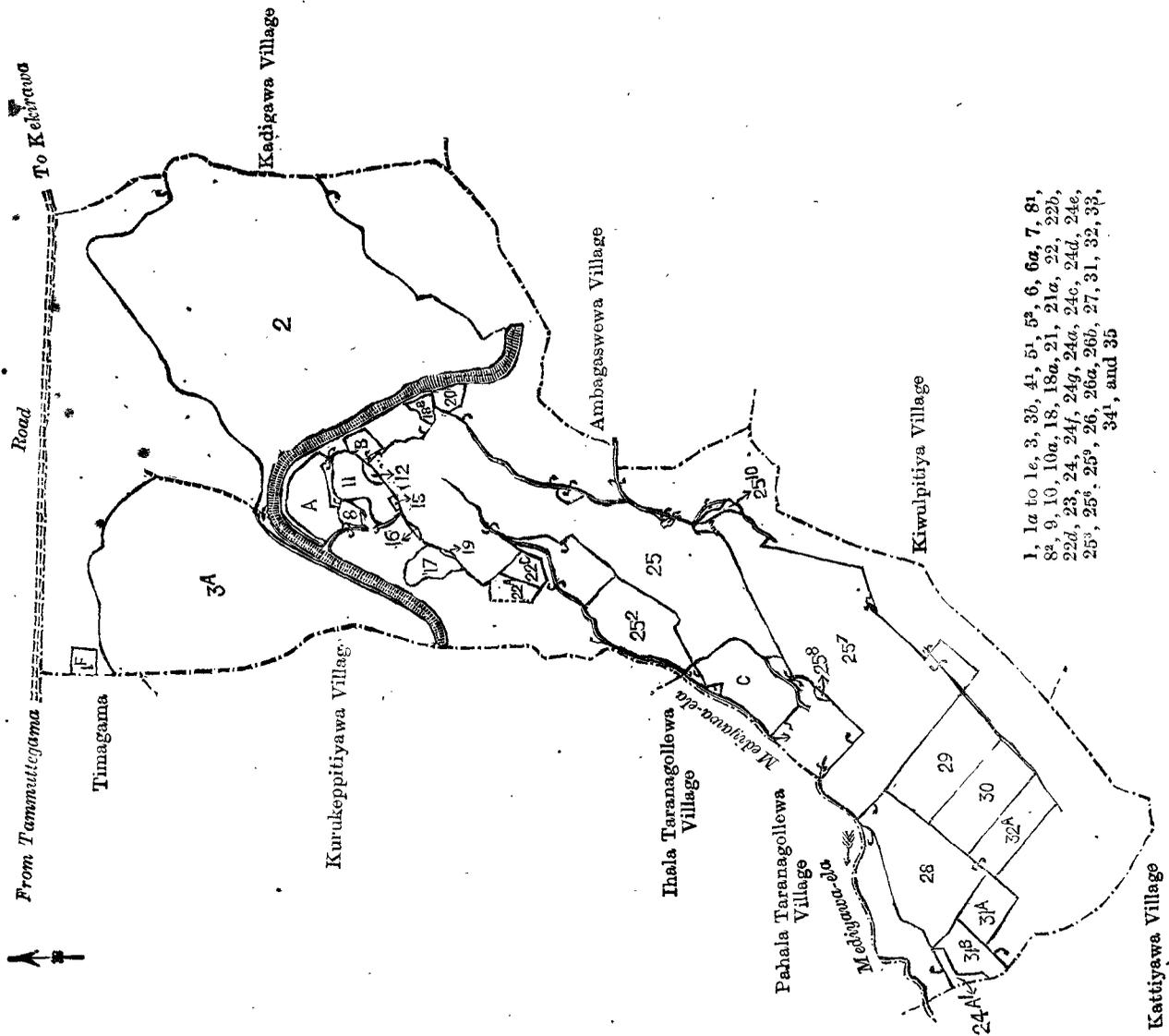
NOTE.—The following lots lying within the above boundaries are excluded from this order, and no part of their aggregate acreage of 419 acres 1 rood and 24 perches is included in the acreage of 274 acres 2 roods and 2 perches given above :—

Lot.	Name of Land.	Extent, A. R. P.	Lot.	Name of Land.	Extent, A. R. P.
1f	Wewaihalamukalana	1 0 0	22a	Mailagahahena	1 3 36
2	Mediyawewewa	132 3 5	22c	Migahahena	2 1 16
3a	Wewapahalalenyaya	70 3 25	25/2	T. Ps. 174,771, 174,772, & 174,773	10 0 12
A 4	Wekandapahalalena (T.P. 206,332)	4 3 3	25/8	—	0 0 6
A 5	Wewapaulawatta (T.P. 151,784)	0 2 1	C 25/4	(P. P. 2,422/7,547)	0 2 3
8	Helambagahawatta (T.P. 151,871)	0 3 14	C 25/5	T. P. 167,969	3 1 4
11	Mediyawehalabage	4 0 30	C 24/b	—	5 1 34
12	Elapotapanguwa	0 1 35	25/7	T. Ps. 141,856, 141,857, 167,966, 167,967, 167,968, 167,965, 184,721, 184,722, 184,723	53 3 22
B 13	Wewapahalawatta	0 0 6	25/10	—	0 1 30
B 13½	T. P. 137,858	1 1 4	29	Akkarebima (P.P. 2,474/7,676)	12 2 0
B 14	Polwattapahalaowita	0 0 6	28	Akkarebimapahalakele	17 1 8
15	Ihalabagegammeddepahalaowita	0 0 10	30	Do. (P.P. 2,474/7,675)	10 2 0
16	Kongahayataowita	0 0 5	31a	Hatahattuidama (T.P. 242,139)	4 0 2
17	Mediyawepahalabagegammedda	2 3 10	31b	Mediyawekele	3 2 24
18b	Wekandepaulakele	2 2 15	32a	Hatahattuidama	7 2 4
19	Pahalabagegammeddepahalaowita	0 0 18			
20	Pansalawatta	1 1 8			
24a1	Mediyawekele	1 0 8			
25	Mediyawewela	61 0 20			419 1 24

October 11, 1910.

JOHN STILL,
Special Officer.

[For Diagram see page 1122.]



1, 1a to 1c, 3, 3b, 4, 5, 5^a, 6, 6a, 7, 8, 8^a, 9, 10, 10a, 18, 18a, 21, 21a, 22, 22b, 22d, 23, 24, 24f, 24g, 24a, 24c, 24d, 24e, 25^a, 25^b, 25^c, 26, 26a, 26b, 27, 31, 32, 33, 34, and 35

Surveyor-General's Office,
Colombo, December 22, 1909.

Scale of 24 Chains to an Inch.

J. B. M. RIDOUT,
for Surveyor-General.

Anuradhapura S. O. No. 623.

Order under Section 2 of "The Waste Lands Ordinances of 1897, 1899, 1900, and 1903,"
declaring Lands to be Crown Property.

In the matter of the lands commonly called or known as Vanniyaholembewatibamba, Vanniyaholembowewewa, situate in the village of Vanniyaholembewa, in the Wilachchiya korale of the Nuwaragam palata, in the North-Central Province, and of "The Waste Lands Ordinances of 1897, 1899, 1900, and 1903."

THE notice required by section 1 of "The Waste Lands Ordinances of 1897, 1899, 1900, and 1903," having been duly published in manner prescribed by that section in respect of the above-named lands (*vide* Notice No. 3,793), and no claim having been made to the said lands or to any interest therein within the period of three months from the date specified in the said notice, I, John Still, Special Officer appointed under section 28 of the said Ordinances, under and by virtue of the powers vested in me in that behalf by section 2 of the said Ordinances, do hereby on October 11, 1910, order and declare that the said lands, as more fully described herein below, situate in the village of Vanniyaholembewa, in the Wilachchiya korale of the Nuwaragam palata, in the North-Central Province, and shown as lots 231 and 232 in topographical plan 2 and in the annexed diagram, and containing in extent 13 acres 1 rood and 12 perches, are the property of the Crown.

Description of the Lands referred to.

The following lots situated in the village of Vanniyaholembewa, in the Wilachchiya korale of the Nuwaragam palata, in the North-Central Province, as described in the annexed diagram:—

Topographical plan 2.		Situation: Vanniyaholembewa village in Wilachchiya korale of Nuwaragam palata.		Extent, A. R. P.		
Lot.	Name of Land.					
231	Vanniyaholembewatibamba	1	2 9
232	Vanniyaholembewewewa	11	3 3
					13	1 12

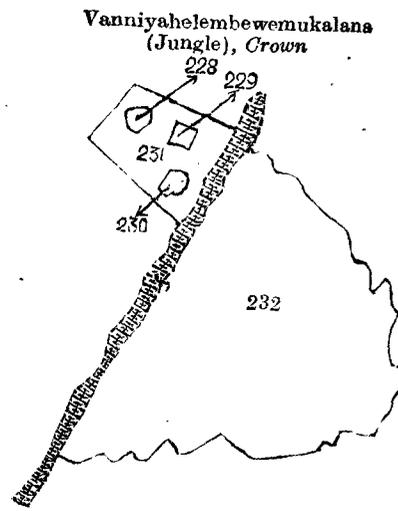
and bounded as follows: on the north, east, south, and west by Vanniyaholembewemukaiana (jungle) declared to be Crown property under the Waste Lands Ordinances.

NOTE.—The following lots lying within the above boundaries are excluded from this order, and their aggregate extent of 1 rood and 6 perches is not included in the acreage of 13 acres 1 rood and 12 perches given above :—

Lot.	Name of Land.	Extent, A. R. P.	Lot.	Name of Land.	Extent, A. R. P.
228	Vanniyahelembewewatta	.. 0 0 13	230	Vanniyahelembewewatta	.. 0 0 17
229	Do.	.. 0 0 16			0 1 6

October 11, 1910.

JOHN STILL,
Special Officer.



Surveyor-General's Office,
Colombo, May 24, 1909.

Scale of 8 Chains to an Inch.

J. B. M. RIDOUT,
for Surveyor-General.

Anuradhapura S. O. No. 624.

Order under Section 2 of "The Waste Lands Ordinances of 1897, 1899, 1900, and 1903," declaring Lands to be Crown Property.

In the matter of the lands commonly called or known as Ukkulankulam tank, Ukkulankulamkadu, Ukkulankalattupalamtoddam, situate in the village of Ukkulankulam, in the Wilachchiya korale of the Nuwaragam palata, in the North-Central Province, and of "The Waste Lands Ordinances of 1897, 1899, 1900, and 1903."

THE notice required by section 1 of "The Waste Lands Ordinances of 1897, 1899, 1900, and 1903," having been duly published in manner prescribed by that section in respect of the above-named lands (*vide* Notice No. 3,794), and no claim having been made to the said lands or to any interest therein within the period of three months from the date specified in the said notice, I, John Still, Special Officer appointed under section 28 of the said Ordinances, under and by virtue of the powers vested in me in that behalf by section 2 of the said Ordinances, do hereby on October 11, 1910, order and declare that the said lands, as more fully described herein below, situate in the village of Ukkulankulam, in the Wilachchiya korale of the Nuwaragam palata, in the North-Central Province, and shown as lots 1½, 2, and 6 in topographical plan 2 and in the annexed diagram, and containing in extent 20 acres 3 roods and 5 perches, are the property of the Crown.

Description of the Lands referred to.

The following lots situated in the village of Ukkulankulam, in the Wilachchiya korale of the Nuwaragam palata, in the North-Central Province, as described in the annexed diagram :—

Topographical plan 2.

Situation : Ukkulankulam village in Wilachchiya korale of Nuwaragam palata.

Lot.	Name of Land.	Extent, A. R. P.
1½	Ukkulankulam tank	.. 19 3 1
2	Ukkulankulamkadu	.. 0 0 5
6	Ukkulankalattupalamtoddam	.. 0 3 39
		20 3 5

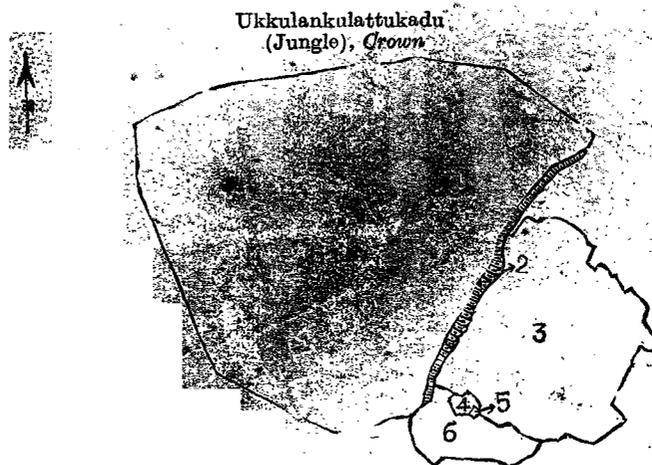
and bounded as follows : on the north, east, south, and west by the Ukkulankulattukadu (jungle) declared to be Crown property under the Waste Lands Ordinances.

NOTE.—The following lots lying within the above boundaries are excluded from this order, and their aggregate acreage of 5 acres 1 rood and 31 perches is not included in the acreage of 20 acres 3 roods and 5 perches given above :—

Lot.	Name of Land.	Extent, A. R. P.
3	Ukkulankalattukamam	.. 5 1 18
4	Ukkulankulattukallam	.. 0 0 12
5	Ukkulankulattuthottam	.. 0 0 1
		5 1 31

October 11, 1910.

JOHN STILL,
Special Officer.



Surveyor-General's Office,
Colombo, May 24, 1910.

Scale of 8 Chains to an Inch.

J. B. M. RIDOUT,
for Surveyor-General.

Anuradhapura S. O. No. 625.

Order under Section 2 of "The Waste Lands Ordinances of 1897, 1899, 1900, and 1903," declaring Lands to be Crown Property.

In the matter of the lands commonly called or known as Vannakulattukamam, Vannakulattukekarithodam, Vannakulattuvayalkadu, Vannakulam (tank), situate in the village of Vannakulam, in the Wilachchiya korale of the Nuwaragam palata, in the North-Central Province, and of "The Waste Lands Ordinances of 1897, 1899, 1900, and 1903."

The notice required by section 1 of "The Waste Lands Ordinances of 1897, 1899, 1900, and 1903," having been duly published in manner prescribed by that section in respect of the above-named lands (*vide* Notice No. 3,795), and no claim having been made to the said lands or to any interest therein within the period of three months from the date specified in the said notice, I, John Still, Special Officer appointed under section 28 of the said Ordinances, under and by virtue of the powers vested in me in that behalf by section 2 of the said Ordinances, do hereby on October 11, 1910, order and declare that the said lands, as more fully described herein below, situate in the village of Vannakulam, in the Wilachchiya korale of the Nuwaragam palata, in the North-Central Province, and shown as lots 201, 207, 208, 209, 210, 211, 212, and 213 in topographical plan 2, and in the annexed diagram, and containing in extent 33 acres and 6 perches, are the property of the Crown.

Description of the Lands referred to.

The following lots situated in the village of Vannakulam, in the Wilachchiya korale of the Nuwaragam palata, in the North-Central Province, as described in the annexed diagram:—

Topographical-plan 2.

Situation: Vannakulam village in Wilachchiya korale of Nuwaragam palata.

Lot.	Name of Land.	Extent, A. R. P.	Lot.	Name of Land.	Extent, A. R. P.
201	Vannakulattukamam	0 0 9	211	Vannakulattukekarithodam	0 0 0
207	Do.	0 0 25	212	Vannakulattuvayalkadu	0 1 0
208	Do.	0 0 4	213	Vannakulam (tank)	32 1 0
209	Do.	0 0 1			
210	Do.	0 0 14			33 0 0

and bounded as follows: on the north, east, south, and west by Vannakulattukadu (jungle) declared to be Crown property under the Waste Lands Ordinances.

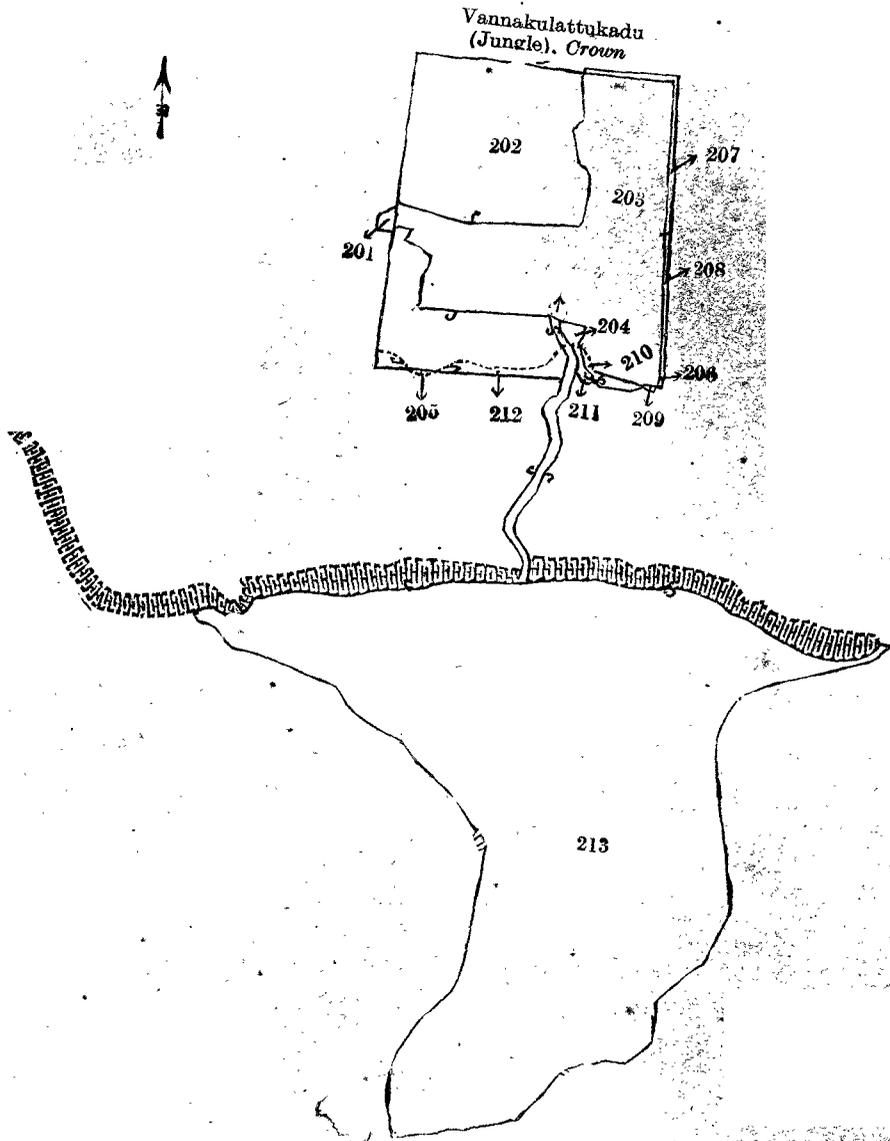
NOTE.—The following lots lying within the above boundaries are excluded from this order, and their aggregate acreage of 14 acres 1 rood and 14 perches is not included in the acreage of 33 acres and 6 perches given above:—

Lot.	Name of Land.	Extent, A. R. P.	Lot.	Name of Land.	Extent, A. R. P.
202	Vannakulattuvayalkadu	6 3 31	206	Vannakulattuvayalkadu	0 0 0
203	Vannakulattukamam	7 1 8			
204	Vannakulattukekarithodam	0 0 13			14 1 1
205	Vannakulattuvayalkadu	0 0 1			

October 11, 1910.

JOHN STILL,
Special Officer.

[For Diagram see page 1125.]



Surveyor-General's Office,
Colombo, May 19, 1910.

J. B. M. RIDOUT,
for Surveyor-General.