

Government Gazette **N**N

by Authority. Published

No. 6,857 --- FRIDAY, MARCH 2, 1917.

General : Minutes, Proclamations, Appointments, and | PART III.-Provincial Administration. General Government Notifications. PART II.-Legal and Judicial.

PART IV .--Land Settlement. PART V.-Mercantile, Marine, Municipal, Local, &c.

Separate paging is given to each Part, in order that it may be filed separately.

Part II.-Legal and Judicial.

,		•		3	PAGE	f				PAGE
Passed Ordinances	••	••	• ••			Notices in Testamentary Actions	• • •	••		158
Draft Ordinances			••	••	155	Notices in Insolvency Cases	••	••	• •	162
Notices from Supreme			••	••	~	Notices of Fiscals' Sales		••	••	164
Notices from Council				••	180	Notices from District and Minor	Courts	••	••	
Notifications of Crimin Lists of Jurors and As		orenti	eme Court	••	170	Lists of Articled Clerks	••	••	••	******
Lists of Jurors and As	3035015	••	••	• •	-)					

DRAFT ORDINANCES.

MINUTE.

The following Draft of a proposed Ordinance is published for general information :---

An Ordinance to declare the Law applicable to the Issue of certain Kandyan Marriages.

HEREAS it is expedient to declare the law applicable to

Preamble.

the issue of marriages between persons subject to the Kandyan law and persons not so subject: Be it therefore declared and enacted by the Governor of Ceylon, by and with the advice and consent of the Legislative Council thereof, as follows :

1 This Ordinance may be cited as "The Kandyan Marriages Ordinance, No. of 1917.'

2 The issue of the following marriages, that is to say :

- (a) A marriage contracted between a man subject to the Kandyan law and a woman not subject to the Kandyan law and domiciled in the Kandyan Provinces;
- (b) A marriage contracted in binna between a woman subject to the Kandyan law and domiciled in the Kandyan Provinces and a man not subject to the Kandyan law-

shall be deemed to be and at all times to have been persons subject to the Kandyan law.

Short title.

Issue of certain marriages declared subject to Kandyan law.

3 (1) Nothing in this Ordinance shall affect—

- (a) The mutual rights of the parties in the case of Mudiyanse v. Appuhamy et al. (D. C. Kegalla, 3,236), as declared by the decision of the Supreme Court in that case, or of persons claiming through the said parties respectively;
- (b) The mutual rights of the parties in any other suit in which the said decision has been followed, or of persons claiming through the said parties respectively;
- (c) Any disposition of property, or any transaction or family arrangement dealing with property which shall have been duly effected according to law between the date of the said decision and the date of the commencement of this Ordinance on the basis of the law as declared by the said decision ;
- (d) Any case in which the major heirs of any person who shall have died between the said dates, with the concurrence of any curator who shall have been appointed in respect of the estate of any minor heir, in the administration or management of the rents, profits, produce, or income derivable from any property of the deceased in respect of which he shall have died intestate, shall have acted upon the law as declared by the said decision. Provided that—
 - (i.) The fact that such property has been so dealt with has been declared by a memorandum in writing duly executed according to law within one year of the date of the commencement of this Ordinance by all the said major heirs (or, if any of the said heirs shall have meanwhile died, by their respective successors in title), and by any such curator who shall have been appointed as aforesaid; or
 - (ii.) It shall have been declared by a competent court in an action instituted within one year of the commencement of this Ordinance that the major heirs of such deceased person and such curator, if any, in the administration or management of the rents, profits, produce, or income derivable from the said property, have in fact acted upon the basis of the law as declared by the said decision.

(2) The title to any property within paragraphs (c) and (d) of the last preceding sub-section shall be governed by the law which would have been applied in accordance with the said decision if this Ordinance had not been passed. Provided, however, that the devolution of the title of any such property by way of inheritance from the persons in whom it is treated as vested under this section shall be governed by the law as declared by this Ordinance.

4 (1) For the purposes of this Ordinance—

- The expression "Kandyan Provinces" means those districts of the Colony which are Kandyan Provinces within the meaning of "The Amended Kandyan Marriage Ordinance, 1870."
- The expression "marriage contracted in *binna*" includes any marriage contracted in such circumstances that if both parties were subject to the Kandyan law such marriage would be a marriage contracted in *binna*. The expression "domiciled" shall be interpreted in the

he expression "domiciled" shall be interpreted in the same manner as it would be interpreted if the Kandyan Provinces constituted a separate country.

(2) For the purpose of "The Amended Kandyan Marriage Ordinance, 1870," and "The Kandyan Marriages (Removal of Doubts) Ordinance, 1909," the parties to the marriages referred to in section 2 of this Ordinance shall be deemed to be and at all times to have been persons lawfully entitled to contract marriages under the said first-mentioned Ordinance.

By His Excellency's command,

Colonial Secretary's Office, Colombo, February 6, 1917. R. E. STUBBS, Colonial Secretary.

Construction.

" Kandyan Provinces."

" Marriage contracted in binna."

" Domiciled."

Saving as to

basis of the decision in Mudiyanse

property dealt with on the

v. Appuhamy (16 N. L. R.

117-120).

Statement of Objects and Reasons.

THE object of this Ordinance is to give effect to the recommendations of the Commission recently appointed on the subject of certain Kandyan marriages.

2. By the Kandyan Convention of 1815 it was declared that the civil rights of all classes of the Kandyan people were preserved to them according to the laws instituted and customs established and in force among them. In accordance with that declaration the Kandyan Sinhalese in matters of marriage and inheritance have been governed by the Kandyan Law instead of the Roman-Dutch Law, which for such purposes is the general law of the Colony.

3. By a decision of the Supreme Court in the year 1913 (Mudiyanse v. Appuhamy, 16 N. L. R. 117) it was, however, in effect declared that no person possessed the personal status of a Kandyan unless he could establish an unbroken Kandyan parentage on both sides up to the date of the cession of the Kandyan Kingdom, and that the estates of all persons who are the offspring of a mixed marriage between a Kandyan Sinhalese and a Low-country Sinhalese, or the descendants of such offspring, must devolve in accordance with the Roman-Dutch Law. It has been generally felt, and has recently been declared by the Report of the Commission referred to, that this pronouncement was not in accordance with Kandyan customary law as understood by the Kandyans themselves. The present Ordinance is, therefore, introduced with a view to declaring that customary law in its generally accepted sense.

The Ordinance is in form declaratory, but, in view of the time which has elapsed since the date of the decision referred to, it has been thought necessary to make provision for interests acquired in the interval (section 3). In practice, though the decision has no doubt been acted upon in many cases, it is believed that in the generality of cases the cus-tomary law has been followed. The saving of existing rights, therefore (in addition to those of the parties to the case and other cases in which it has been followed, and their respective successors in title), is, in the first place, limited to transactions and dispositions of property which have been duly carried out in the manner prescribed by law. The transactions contemplated are sales, exchanges, devises, gifts, and partitions effected on the basis of the decision. It has been felt, however, that there may be cases in which a family may in the administration of the income of the family property have acted upon the decision without a formal deed of partition or other document. In such cases the income may have been divided according to the principles of the Roman-Dutch Law, and marriages may have been contracted on the expectation that these principles will be maintained. It is thought, therefore, that the effect of the Ordinance should not extend to cases of this description, but as it would not be expedient to leave the question open indefinitely whether any particular property had been dealt with on these principles, it is declared that the fact that it has been so dealt with must appear either by a memorandum duly executed by all the parties interested within one year of the commencement of this Ordinance, or by a decree in an action instituted within the same interval. As family arrangements of this description are necessarily made by the members of the family who are of full age on behalf of all concerned, except in cases in which curators are appointed, it is provided that the parties to such memoranda or actions need only be the major heirs and curators (if any) concerned.

5. It will be seen that sub-section (2) of section 3 further provides that the title to any property within the exceptions above explained is to be governed by the law which would have been applied in accordance with the decision if this Ordinance had not been passed, but that, nevertheless, the general status of the persons concerned will be governed by the Kandyan customary law as declared by the Ordinance, and that the devolution of any such property by way of inheritance from the persons in whom it is treated as vested will be in accordance with that law.

In the definition section (section 4) the explanation of 6. the phrase "marriage contracted in binna" is in accordance with the recommendation of the Commission. The explanation of the phrase "domiciled" is necessitated by the decision of the Supreme Court in Williams v. Robertson (S. C. C. Vol. VIII., p. 36), which declared that the law of the Colony did not recognize a special Kandyan domicile.

The provisions of sub-section (2) of section 4 are intended to set at rest any question which may arise as to registration of marriages of the description referred to. Only marriages contracted according to the laws, institutions, and customs in force amongst the Kandyans between residents in the Kandyan Provinces may in any case be contracted and registered under "The Amended Kandyan Marriage Ordinance, 1870." It might be questioned whether marriages of the description with which the Ordinance deals come within this category. In any case it is believed that many such marriages have been registered under "The Amended Kandyan Marriage Ordinance, 1870." It might also be questioned whether "The Kandyan Marriages (Removal of Doubts) Ordinance, 1909," embraces such marriages, inasmuch as it only applies to marriages which may lawfully have been contracted under "The Amended Kandyan Marriage Ordinance, 1870." In these circumstances, it is thought expedient to declare that the parties to the marriages with which the Ordinance is concerned are lawfully entitled, and have at all times been lawfully entitled, to contract marriages under "The Amended Kandyan Marrage Ordinance, 1870.

January 29, 1917.

ANTON BERTRAM, Attorney-General.

NOTICES IN TESTAMENTARY ACTIONS.

the District Court of Colombo.

Order Nisi

Testamentary In the Matter of the Last Will and Testa-Jurisdiction. ment of Charles Lionel Master, a Captain in the Royal Irish Rifles, who was killed No. C 5,858. in action in France.

THIS matter coming on for disposal before Lewis Matthew Maartensz, Esq., Additional District Judge of Colombo, on February 20, 1917, in the presence of Messrs. Julius & Creasy, Proctors, on the part of the petitioner Thomas Lister Villiers of Colombo; and the affidavit of the said petitioner dated February 14, 1917, certified copy of probate of the will of the above-named deceased, power of attorney in favour of the petitioner, and Supreme Court's order dated January 29, 1917, having been read : It is ordered that the will of the said Charles Lionel Master. deceased, dated December 31, 1913, of which a certified copy of probate has been produced and is now deposited in this court, be and the same is hereby declared proved ; and it is further declared that the said petitioner is the attorney of the executors named in the said will, and that he is entitled to have letters of administration, with copy of the said will annexed, issued to him accordingly, unless any person or persons interested shall, on or before March 15, 1917, show sufficient cause to the satisfaction of this court to the contrary.

L. M. MAARTENSZ. February 20, 1917. Additional District Judge. In the District Court of Colombo, Order Nisi. stantentary In the Matter of the Last Will and Testement of Mrs, Elsie Ogston Watson or Jackson of Thorngrove, Mannofield, diction. Jackson of C 5,859. Aberdeen, Scotland, widow, deceased. THIS matter coming on for disposal before Lewis

Matthew Maartensz, Esq., Additional District Judge of Colombo, on February 20, 1917, in the presence of Messrs. Julius & Creasy. Proctors. on the part of the petitioner Edwin James Hayward of Colombo; and the affidavit of the said petitioner dated February 14, 1917, exemplification of probate of the will of the above-named deceased, power of attorney in favour of the petitioner, and Supreme Court's order dated January 29, 1917, having been read: It is ordered that the will of the said Elsie Ogston Watson, deceased, dated March 1, 1916, of which an exemplification of probate has been produced and is now deposited in this court, be and the same is hereby declared proved ; and it is further declared that the said petitioner is the attorney of the executors named in the said will, and that he is entitled to have letters of administration, with copy of the said will annexed, issued to him accordingly, unless any person or persons interested shall, on or before March 15, 1917, show sufficient cause to the satisfaction of this court to the contrary.

In the District Court of Colombo

L. M. MAARTENSZ. Additional District Judge.

Guy

Andt

errace,

Devon,

Testamentary Jurisdiction. No. C 5,860. Dawlish,

February 20, 1917.

Order Nisi. In the Matter of the Last Will and ment of the Rev. Guy Browning, late of 11, Barton the in the County England, deceased.

THIS matter coming on for disposal before Lewis Matthew Maartensz, Esq., Additional District Judge of Colombo, on February 20, 1917, in the presence of Mr. Sydney Julius, Proctor, on the part of the petitioner Harry Creasy of Colombo; and the affidavit of the said petitioner dated February 12, 1917, exemplification of probate of the will of the above-named deceased, power of attorney in favour of the petitioner and Supreme Court's order dated January 29, 1917, having been read : It is ordered that the will of the said Guy Arrott Browning, deceased, dated April 12, 1915, of which an exemplification of probate has been produced and is now deposited in this court be and the same is hereby declared proved; and it is further

declared that the said petitioner is the attorney of one of the executors named in the said will, and that he is entitled to have letters of administration, with copy of the said will annexed, issued to him accordingly, unless any person or persons interested shall, on or before March 15, 1917, show sufficient cause to the satisfaction of this court to the contrary

L. M. MAARTENSZ, Additional District Judge.

Testamental Win Matter of the Last Will and Testa-Jurisdiction. Miss Pauline Trevelyan Macvicar 'No. C 5,861. of 34, Morningside Park, Edinburgh, Scotland, deceased.

THIS matter coming on for disposal before Lewis Matthew Maartensz, Esq., Additional District Judge of Colombo, on February 20, 1917, in the presence of Mr. Sydney Julius, Proctor, on the part of the petitioner Harry Creasy of Colombo; and the affidavit of the said petitioner dated February 12, 1917, certified copy of probate of the will of the above-named deceased, power of attorney in favour of the petitioner and Supreme Court's order dated January 29, 1917, having been read : It is ordered that the will of the said Pauline Trevelyan Macvicar, deceased, dated June 25, 1907, of which a certified copy of probate has been produced and is now deposited in this court, be and the same is hereby declared proved ; and it is further declared that the said petitioner is the attorney of the executrix named in the said will, and that he is entitled to have letters of administration, with copy of the said will annexed, issued to him accordingly, unless any person or persons interested shall, on or before March 15, 1917, show sufficient cause to the satisfaction of this court to the contrary.

L. M. MAARTENSZ, February 127, 197. Additional District Judge. In the District Court of Colombo. Order Nisi. Testamentary In the Matter of the Intestate Estate of Watutantrige Don Andris Alwis of 806, No. C 5,869. Bambalapitiya-Pamankada road, in Colombo, deceased. THIS matter coming on for disposal before Lewi:

THIS matter coming on for disposal before Lewi. Matthew Maartensz, Esq., Additional District Judge of Colombo, on February 20, 1917, in the presence of Messrs. Julius & Creasy, Proctors, on the part of the petitione. Merennege William Perera of Bambalapitiya-Pamankadc road, Colombo; and the affidavit of the said petitione: dated February 14, 1917, and certificate of death of Watutantrige Don Andris Alwis, the above-named deceased, having been read: It is declared that the said petitioner is the next of kin of the said deceased, and that he is entitled to have letters of administration to the estate of the said deceased issued to him accordingly, unless any person or persons interested shall, on or before March 15, 1917, show sufficient cause to the satisfaction of this court to the courtary.

L. M. MAARTENSZ. Additional District Judge. Additional District Judge. Order Nisi. Testan antary Jurisdiction. No C 5,863. Tunnisgalla, Madulkelle, who was killed in action in France.

THIS matter coming on for disposal before Lewis Matthew Maartensz, Esq., Additional District Judge of Colombo, on February 20, 1917, in the presence of Messrs. Julius & Creasy, Proctors, on the part of the petitioner Maurice John Cary of Colombo; and the affidavit of the endevenamed deceased, power of attorney in favour of the petitioner, and Supreme Court's order dated January 19, 1917, having been read: It is ordered that the will of the said John Hall Brown, deceased, dated September 2, 1914, which has been produced and is now deposited in this court, be and the same is hereby declared proved; and it is further declared that the said petitioner is one of the attorneys of one of the executors named in the said will. and that he is entitled to have letters of administration, with copy of the said will annexed, issued to him accordingly, unless any person or persons interested shall, on or before March 15, 1917, show sufficient cause to the satisfaction of this court to the contrary.

T. M. MAAPTENSZ

February 20, 19	917.	Additional District J	
In th	ne District	Court of Colembo.	T2
	Ord	er Nisi.	20
Testamentary In Jurisdiction. No. C 5,864.	ment of F Place, ne	ter of the Last Will and Rose Papillon, late of Wi ar Bexhill in the Coungland, deceased.	hydown
Matthew Maarten Colombo, on Fe Mr. Sydney Juliu	nsz, Esq., bruary 2 s, Proctor	Additional District Ju 0, 1917, in the prese on the part of the pe	udge of ence, of titioner
Harry Ureasy of	combo;	; and the affidavit of t	ne said

Mr. Sydney Julius, Proctor, on the part of the petitioner Harry Creasy of Colombo; and the affidavit of the said petitioner dated February 12, 1917, exemplification of probate of the will of the above-named deceased, power of attorney in favour of the petitioner, and Supreme Court's order dated January 29, 1917, having been read: It is ordered that the will of the said Rose Papillon, deceased, dated November 11, 1915, of which an exemplification of probate has been produced and is now deposited in this court, be and the same is hereby declared proved; and it is further declared that the said petitioner is the attorney of the executors named in the said will, and that he is entitled to have letters of administration, with copies of the said will annexed, issued to him accordingly, unless any person or persons interested shall, on or before March 15, 1917, show sufficient cause to the satisfaction of this court to the contrary.

L. M. MAARTENSZ,February 20, 1917.Additional District Judge.

In the District Court of Negombo., Order Nisi.

Testamentary In the Matter of the Estate of the fate Jurisdiction. Kapurawarige Manuel Fernando, Annavi, No. 1,655. deceased, of Kattuwa.

THIS matter coming on for disposal before M. S. Sresha, Esq., District Judge of Negombo, on February 15, 140, in the presence of Mr. L. C. E. Karunaratne on the part of the petitioner Madurachcharige Juana Fernando of Kattuwa; and the affidavit of the petitioner dated February 15, 1917, having been read:

It is ordered that the petitioner be and she is hereby declared entitled, as the widow of the deceased above named, to have letters of administration to his estate issued to her, unless the respondents—(1) Kapurawarige James Fernando, (2) Kapurawarige Margirida Fernando, (3) Kapurawarige Calara Fernando, all of Kattuwa, minors, by their guardian *ad litem*, (4) Kapurawarige Justina Fernando of Kattuwa-—shall, on or before March 8, 1917, show sufficient cause to the satisfaction of this court to the contrary.

It is further declared that the said Kapurawarige Justina Fernando be appointed guardian *ad litem* over the said minors for the purpose of this action.

M. S. SRESHTA, District Judge February 15, 1917. In the District Court of Negombo. Order Nisi. Testamentary In the Matter of the Estate of the late Kapurawari Jayaweera Aratchige Ba No. 1,656. Fernando of Kattuwa, deceased. 🧹

THIS matter coming on for disposal before M. S. Sreshta, Esq., District Judge of Negombo, on February 15, 1917, in the presence of Mr. L. C. E. Karunaratna on the part of the petitioner Kapurawari Jayaweera Aratchige Philippu Fernando of Kattuwa ; and the affidavit of the petitioner dated February 15, 1917, having been read :

It is ordered that the petitioner be and he is hereby declared entitled, as the father of the deceased above named, to have letters of administration issued to him, unless the respondents-(1) Kapurawari Jayaweera Aratchige Pabilino Fernando of Kattuwa, (2) Kapurawari Jayaweera Aratchige Pemiyano Fernando of No. 74, Cemetery road, Kotahena and minors (3) K. Sarpino Fernando, (4) K. Engaltina Fernando, (5) K. Rosalin Fernando, (6) K. Victoriyano Fernando, -all of Kattuwa, by their guardian ad litem the 1st respondent—shall, on or before March 8, 1917, show sufficient cause to the satisfaction of this court to the contrary.

It is further declared that the said K. Pabilino Fernando be appointed guardian ad litem over the said minors for the purpose of this action.

M. S. SRESHTA, District Judge. February 15, 1917. In the District Court of Kandy. ,a⁽ⁱ⁾ Order Nisi. Textamentary In the Matter of the Estate and Effects of Jurisdiction.

the late James William Patrick Morando, deceased, of Burnside Group, Udispattu, Teldeniya.

THIS matter coming on for disposal before Felix Reginald Dias, Esq., District Judge. Kandy, on December 8, 1916, on the application of Mr. H. Tambirajah, Proctor, on the part of the petitioner Xavier Anthony Crose Morando of Mattakelle estate, Talawakele, dated November 27, 1916, having been read :

It is ordered that the petitioner Xavier Anthony Crose Morando of Mattakelle estate, Talawakele, be and he is hereby declared entitled to letters of administration to the estate of James William Patrick Morando of Burnside Group, Udispattu, as father of the said deceased, unless-(1) Joseph Martin Morando of Mattakelle estate, Talawakele, (2) Oliver Morando of Badulla, (3) Mary Morando, wife of Peter Rodrigo of Kalutara, and (4) Susan Morando, wife of A. Fonseka of Kalutara-shall, on or before January 25, 1917, show sufficient cause to the satisfaction of this court to the contrary.

		Felix R. Dias,
December 8, 1916.	·	District Judge.

The date for showing cause is extended to March 22, 1917.

FELIX R. DIAS, January 25, 1917; District Judge.

In the District Court of Kandy.

Order Nisi.

estamentary In the Matter of the Estate of the late Louisa Matilda Jayawardane, deceased. urisdiction. No. 3,330. of Kandy.

THIS matter coming on for disposal before Felix Reginald Dias, Esq., District Judge, Kandy. on January 29, 1917, in the presence of Messrs. Beven & Beven, Proctors. on the part of the petitioners Adelaide Eugenie Dharmakirti and James Arthur Dharmakirti, both of Lunawa, in Colombo; and the affidavit of Adelaide Eugenie Dharmakirti, the 1st petitioner above named, dated January 21, 1917, having been read :

It is ordered that the petitioners (1) Adelaide Eugenie Dharmakirti and (2) James Arthur Dharmakirti, both of Lunawa, in Colombo, be and they are hereby declared entitled to letters of administration to the estate of Louisa Matilda Jayawardane, late of Kandy, deceased, as daughter and son-in-law of the said deceased, unless (1) Florence Mabel Jayawardane, (2) Henry Paul Karunaratne, (3) Lilian Matilda Jayawardane, and her husband, Dr. S. T. Gunesekera, (5) Henry Richard Pinto Jayawardane, the Ist and 2nd of Orient Mills, Veyangoda, the 3rd and 4th of Nawalapitiya, and the 5th of Spring Cottage, Skinner's road south, Colombo, shall, on or before March 8, 1917, show sufficient cause to the satisfaction of this court to the contrary.

January 29. 1917,

FELIX R. DIAS, District Judge.

In the District Court of Galle. Order Nisi declaring Will proved

Testamentary Jurisdiction. No. 4,714.

-osta-ie Sąha-59 ment of Peter Weeragunaratne bandu, deceased, of Urala.

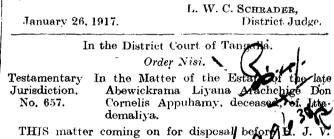
In the Matter of the Last An and

Jonathan Weeragunaratne Sahabandu of Healey, Letitioner.

THIS matter coming on for final disposal before L. W. C. Schrader, Esq., District Judge of Galle, of January 26, 1917, in the presence of Mr. C. H. Wikramanayake, Proctor, on the part of the petitioner Ionathan Weeragunaratne Sahabandu of Urala; and the affidavit of the said performer dated December 30, 1916; and the affidavit of Mr. . H. Wikramanayake, Notary Public, Charles Jayesekara, and Liyanage Siyadoris de Silva, witnesses attesting to the last will and testament, having been read :

It is ordered that the will of the said Peter Weeragunaratne Sahabandu, deceased, dated October 17, 1916, be and the same is hereby proved, unless the respondents—(1)Laura Susana Weeragunaratne Sahabandu, (2) Edwin Weeragunaratne Sahabandu, both of Urala, (3) Karaline Dissanayake, wife of (4) Benjamin Dissanayake, both of Lelwala, (5) Jimmie Weeragunaratne Sahabandu, and (6) Hinidumage Jeeris, both of Urala—shall, on or before March 8, 1917, show sufficient cause to the satisfaction of this court to the contrary.

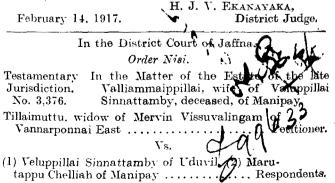
It is further ordered and declared that the said Jonathan Weeragunaratne Sahabandu is the executor named in the said will, and that he is entitled to have probate of the same issued to him accordingly, unless the said respondents shall, on or before March 8, 1917, show sufficient cause to the satisfaction of this court to the contrary.



THIS matter coming on for disposal before H. J. V. Ekanayaka, Esq., District Judge of Tangalli, on February 14, 1917, in the presence of Jatun Araelchige Babunhamy of Ittademaliya, the petitioner; and the affidavit of the said petitioner dated February 8, 1917, having been read:

It is ordered that the letters of administration to the estate of the deceased be granted to the said petitioner, unless the respondents—(1) Abewickrama Liyana Aracbchige Don Juwanis Appuhamy, (2) Abewickrama Liyana Arachchige Don Samel, (3) Abewickrama Liyana Arachchige Heenhamy, all of Ittademaliya—or any person or persons interested shall, on or before March 5, 1917, show sufficient cause to the satisfaction of this court to the contrary.


It is further ordered that Jayawickramakankanange Dingihamine be appointed guardian ad litem over the minors, 1st. 2nd, and 3rd respondents, unless any person or persons interested shall, on or before March 5, 1917, show sufficient cause to the satisfaction of this court to the contrary.



THIS matter of the petition of Tillaimuttu, widow of Mervin Vissuvalingam, praying for letters of administration to the estate of the above named deccased Valliammaippillai. wife of Veluppillai Sinnattamby, coming on for disposal

No. 3,315.

before P. E. Pieris, Esq., District Judge, on February 8, 1917, in the presence of Mr. S. V. Chinniah, Proctor, on the part of the petitioner ; and the affidavit of the said petitioner dated February 7, 1917, having been read : It is ordered that the petitioner be and she is hereby declared entitled, as an heir of the said deceased, to administer the estate of the said deceased, and that letters of administration do issue to her accordingly, unless the respondents above named or any other person shall, on or before March 6, 1917, show sufficient cause to the satisfaction of this court to the contrary.

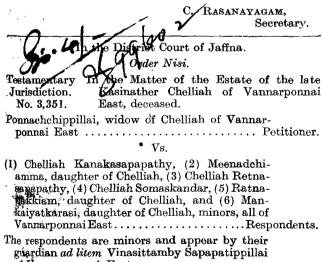


No. 3,310. Suppar Karthikesu of Kondavil Petitioner. Vs.

THIS matter of the petition of Suppar Karthikesu of Kondavil, praying for letters of administation to the estate of the above-named deceased Suppar Kathiresu, coming on for disposal before P. E. Pieris, Esq., District Judge, on December 12, 1916, in the presence of Mr. M. Subramaniam, Proctor, on the part of the petitioner ; and the affidavit of the petitioner dated September 14, 1916, having been read : It is declared that the petitioner is the brother and creditor of the said intestate, and is entitled to have letters of administration to the estate of the said intestate issued to him, upless the respondents or any other person shall, on or before February 6, 1917, show sufficient cause to the satisfaction of this court to the contrary.

P. E. PIERIS,December 15, 1916.District Judge.

Time for showing cause is extended to March 8, 1917.



of Vannarponnai East.

THIS matter of the petition of Ponnachchippillai, widow of Chelliah, praying for letters of administration to the estate of the above-named deceased Kasinather Chelliah, coming on for disposal before P. E. Pieris, Esq., District Judge, on February 5, 1917, in the presence of Messrs. Casippillai & Cathiravelu, Proctors, on the part of the petitioner; and the affidavit of the petitioner dated December 4, 1916, having been read: It is declared that the petitioner is the lawful widow of the said intestate, and is

entitled to have letters of administration to the estate of the said intestate issued to her, unless the respondents or any other person shall, on or before March 15, 1917, show sufficient cause to the satisfaction of this court to the contrary. P E PIERIS February 5, 1917. District Judge In the District Court of Jaffna. Order Nisi. In the Matter of the Estate of the late Testamentary Thayalmuttu, wife of Veluppillai Kathera-Jurisdiction. No. 3,378. velu of Vannarponnai East, deceased. (1) Sinnatamby Sellappa and wife (2) Sinnatankam of Vannarponnai East Petinoners, Vs. Veluppillai Katheravelu of Vannarponnai East., Respondent. THIS matter of the petition of Sinnatamby Sellappa and wife Sinnatankam of Vannarponnai East, praying for letters of administration to the estate of the above-named deceased. Thayalmuttu, wife of Veluppillai Katheravelu of Vannar-ponnai East, coming on for disposal before P. E. Pieris, Esq., District Judge, on February 13, 1917, in the presence of K. Sivaperakasam, Proctor, on the part of the petitioner ; and the affidavit of the petitioner dated February 12, 1917, having been read : It is declared that the petitioner is the husband of the sole heir and the 2nd petitioner is the sole heir of the said intestate, and is entitled to have letters of) administration to the estate of the said intestate issued to them, unless the respondent or any other person shall, on / or before March 8, 1917, show sufficient cause to the satis. faction of this court to the contrary. J. HOMER VANNIASINKAM. February 19, 1917. District Judge In the District Court of Chilaw. In the Matter of the Intestate Estate Testamentarv Jurisdiction. Carolina Hatwais of Adapperagama. No. 1,153. deceased. William Fernando of Wennappuwa......Petitionar THIS matter coming on for disposal before W. Carbery, Esq., District Judge of Chilaw, on Janu 1917, in the presence of Mr. C. V. M. Pandittee Proctor, on the part of the petitioner above named ; and the affidavit of the said petitioner dated December 1916. having been read : It is ordered that the petitioner be and he is hereby declared entitled, as the grandson and the sole heir, to have letters of administration to the estate of the said deceased, issued to him, unless any person or persons interested shall, on or before March 5, 1917, show sufficient cause to the satisfaction of this court to the contrary. W. H. B. CARBERY, January 8, 1917. District Judge In the District Court of Chilaw. In the Matter of the Intestate Estate of Testamentray late Warnekulasuria Anthony Augustin Perera of Chilaw.....Petitioner Jurisdiction. No. 1,155. Vs. (1) Warnakulasuria Manuel Perera, a minor by his guardian ad litem (2) Warnakulasuria Anthony Gabriel Perera, both of Chilaw.. Respond THIS matter coming on for disposal before Nathaniel John Martin, Esq., Acting District Judge of Chilaw, on January 24, 1917, in the presence of Mr. C. V. M. Pandittesekere, Proctor, on the part of the petitioner above named and the affidavit of the said petitioner dated January 24, 1917, having been read : It is ordered that the petitioner be and she is hereby

It is ordered that the petitioner be and she is hereby declared entitled, as widow of the deceased, to have letters of administration to his estate issued to her, unless the respondents above-named or any other person or persons interested shall, on or before March 5, 1917, show sufficien cause to the satisfaction of this court to the contrary.

January 24, 1917.

W. H. B. CARBERY, District Judge.

161

In the District Court of Chilaw. Order Nisi

amentary In the Matter of the Estate of the late unisdiction. Wickrama Arachchige Gabriel Appuhamy, No. 1.156. deceased, of Mahawewa.

THIS matter coming on for disposal before W. H. B. Carbery, Esq., District Judge of Chilaw, on February 5, 1917, in the presence of Mr. Proctor E. Felix W. Jaye-wardene, on the part of the petitioner, and the respondents

being present; and the affidavit of Ratnayaka Mudalige Kaihamy of Mahawewa the petitioner dated January 22, 1917, having been read :

, It is ordered that Ratnayaka Mudalige Kaihamy of Maharewa, the petitioner above named, be and she is hereby declared entitled to administer the estate of the late Wickrama Arachchige Gabriel Appuhamy of Mahawewa, and that letters of administration of the said estate be issued to her accordingly, unless any person or persons shall, on or before March 5, 1917, show sufficient cause to the satisfaction of this court to the contrary.

Feb uary 5, 1917.

. :

No. 2,683.

W. H. B. CARBERY, District Judge.

.... In the District Court of Chilaw.

Testamentary In the Matter of the Estate and Effects of Mana Abdulla, late of Chilaw, deceased. Turisdiction. No. 1,157.

Abdulla Mohammadu Sahid of Anavilundaw . .. Petitioner. Vs.

(1) Hawwa Umma, (2) Ahamadu Umma, (3) Abdul Cader, (4) Mohammadu Rawter, (5) Jeleya Umma, 3rd, 4th, and 5th minors, by their

guardian ad litem (6) Keena Abdul Rahiman, all of Anavilundawa Respondents.

THIS matter coming on for disposal before W. H. B. Oarbery, Esq., District Judge of Chilaw, on February 5, 1917, in the presence of Mr. E. C. S. Storer, Proctor, on the part of the petitioner above named; and the affidavit of the said petitioner dated February 5, 1917, having been read:

It is ordered that the petitioner be and he is hereby declared entitled, as the eldest son of the deceased, to have letters of administration to the estate of the said deceased issued to him; and it is further ordered that the 6th respondent be and he is hereby appointed guardian ad litem of the 3rd, 4th, and 5th minor respondents, unless the respondents above named or any other person or persons interested shall, on or before March 5, 1917, show sufficient cause to the satisfaction of this court to the contrary.

W. H. B. CARBERY, February 5, 1917. District Judge.

In the District Court of Kegalla. Order Visi. Testamentary In the Matter of the Intestate Destate of Jurisdiction. Periya Tamby Diroon Viewbe, late of
No. 530. Kannattetota, deceased Ama Lebbe Miskin Lebbe of Kannattetota: Petitioner.
Ama Leope Miskin Leope of Kannattetota
 Sinna Lebbe Asiyaumma, wife of deceased (2) Idroos Lebbe Silpaumma, (3) Idroos Lebbe Mamma Haniffa, (4) Idroos Lebbe Janetzeen, (5) Idroos Lebbe Umma Rahuma, all of Kan-
nattetota, the 2nd, 3rd, 4th, and 5th being minors
are represented by their guardian ad litem their
uncle, (6) Sinna Lebbe Mohammado Saly of
ditto Respondents
THIS matter coming on for disposal before H. E. Beven,
Esq., District Judge, Kegalla, on February 16, 1917, in
the presence of Mr. Proctor A. F. R. Goonewardene, on the
part of the petitioner; and the affidavit and petition of the petitioner dated February 9 and 10, 1917, having been read: It is ordered and declared that the petitioner, as the
brother-in-law of the deceased, is entitled to letters of ad-
ministration to intestate estate and that such letters will
be issued to him, unless sufficient cause be shown to the
contrary on March 15, 1917, to the satisfaction of this court
by the respondents above named or by any persons interest-
ed therein.

February 16, 1917.

H. E. BEVEN, District Judge.

NOTICES OF **INSOLVENCY.**

In the District Court of Colombo.

No. 2,594. In the matter of the insolvency of Anthony Siluvai de Croos of No. 1, Brassfounder street, Colombo.

NOTICE is hereby given that a meeting of the creditors of the above-named insolvent will take place at the sitting of this court on March 15, 1917, for the declaration of a dividend.

ividend.	ora
By order of court, D. M. JANSZ, Colombo, February 24, 1917. Secretar	
Colombo, February 24, 1917. In the District Court of Colombo. In the matter of the insolvency of Peter Silva Wijeyeratne of "Homeleigh," Ca	r de In the I No. 2,789. In the Alex
street, Colombo. VOTICE is hereby given that a meeting of the credi	NOTICE is hereby

YOTICE is hereby given of the above-named insolvent will take place at the sitting of this court on June 14, 1917, for the grant of a certificate of conformity to the insolvent.

By order of court, D. M. JANSZ,

Colombo, February 24, 1917. Secretary.

In the District Court of Colombo.

No. 2,732. In the matter of the insolvency of Meera Lebbe Marikar Unoos Lebbe of Hulftsdorp, Colombo.

NOTICE is hereby given that a meeting of the creditors of the above-named insolvent will take place at the sitting of this court on March 29, 1917, for the grant of a certificate of conformity to the insolvent.

By order of court,

D. M. JANSZ,

Secretary.

Colombo, February 24, 1917.

. . . .

In the matter of the insolvency of Joseph No. 2,774. Vethecan Sandanam of No. 7, Colpetty lane, Colombo. NOTICE is hereby given that the above-named insolvent has been allowed a certificate as of the third class. By order of court, D. M. Jan Secretary. ry 24, 1917. ×. District Court of Colombo. matter of the insolvency of Rowland xander Bartholomeusz of No. 934, ry street, New Bazaar, Colombo. y given that a meeting of the creditors insolvent will take place at the sitting of this court on April 5, 1917, for the grant of a certificate of conformity to the insolvent. By order of court, D. M. JANSZ. Colombo, February 24, 1917. Secietary. In the District Court of Colombo. In the matter of the insolvency of H. S. No. 2,790. Fernando of Padiliyatuduwa, in the Adikari pattu of Siyane korale. NOTICE is hereby given that a meeting of the creditors of the above-named insolvent will take place at the sitting of this court on April 5, 1917, for the grant of a certificate of conformity to the insolvent. By order of court, D. M. JANSZ, Colombo, February 24, 1917. Secretary.

In the District Court of Colombo.

1			
In th	e District Court of	f Colombo.]
A		nsolvency of Gnavenna era Saibo of No. 46, olombo.	No. 2,812.
of the above-name	ed insolvent will t pril 5, 1917, for tl he insolvent.	meeting of the creditors ake place at the sitting he grant of a certificate y order of court,	WHERE filed a decl sequestratio Hadji Sheik Notice is he
Colombo, Febru	ary 24, 1917.	D. M. JANSZ, Secretary.	said Walter two public and on Apri
a In the	• District Court of	f Colombo.	to surrende
As As		insolvency of Peeanna 79, Old Moor street,	of the said forth in the required to
of the above-name	od insolvent will to pril 5, 1917, for th he insolvent.	neeting of the creditors ake place at the sitting ne grant of a certificate	Colombo,
	Bj	y order of court,	
Colombo, Februa	ary 24, 1917.	D. M. JANSZ, Secretary.	No. 2,813.
• In the	District Court of	Colombo.	
kar		insolvency of Nala- Appuhamy of Panchi-	WHEREA Velauthan F petition for
of the above-name	d insolvent will te rch 29, 1917, for tl	neeting of the creditors ake place at the sitting he grant of a certificate	filed by N. 1853: Notic adjudged the insolvent ac
	Ву	order of court,	court, to wit
Colombo, Februa	ry 17, 1917.	D. M. Jansz, Secretary.	take place fo agreeably to the taking o

In the District Court of Colombo.

No. 2,810. In the matter of the insolvency of E. M. Koelmeyer of Bambalapitiya in Colombo.

WHEREAS the above-named E. M. Koelmeyer has filed a declaration of insolvency, and a petition for the sequestra-tion of his estate has also been filed by J. M. Pereira, under the Ordinance No. 7 of 1853 : Notice is hereby given that the said court has adjudged the said E. M. Koelmeyer inselvent accordingly, and that two public sittings of the court, to wit, on March 22, 1917, and on April 5, 1917, will take place for the said insolvent to surrender and conform to, agreeably to the provisions of the said Ordinance, and for the taking of the other steps set forth in the said Ordinances of which creditors are hereby required to take notice.

By order of court, D. M. JANSZ, Secretary. Colombo, February 24, 1917.

In the District Court of Colombo.

In the matter of the insolvency of Kavanna No. 2,811. Muna Ravanna Rawther Naina of No. 28, 1.7 Old Moor street, Colombo.

WHEREAS the above-named Kavanna Muna Ravanna Rawther Naina has filed a declaration of insolvency, and a petition for the sequestration of his estate has also been filed by M. K. Katchi Mohamed, under the Ordinance No. 7 of 1853: Notice is hereby given that the said court has adjudged the said Kavanna Muna Ravanna Rawther Naina insolvent accordingly, and that two public sittings of the court, to wit, on April 5, 1917, and on April 26, 1917, will take place for the said insolvent to surrender and conform to, agreeably to the provisions of the said Ordinance, and for the taking of the other steps set forth in the said Ordimance, of which creditors are hereby required to take notice.

By order of court,

D. M. JANSZ, Secretary.

Colombo, February 24, 1917.

In the District Court of Colombo.

In the matter of the insolvency of Walter Charles Pate of Union place, Slave Island, Colombo.

AS the above-named Walter Charles Pate has laration of insolvency, and a petition for the on of his estate has also been filed by N. A. S. K Mohamed, under the Ordinance No. 7 of 1853 : ereby given that the said court has adjudged the r Charles Pate insolvent accordingly, and that sittings of the court, to wit, on April 5, 1917, il 26, 1917, will take place for the said insolvent er and conform to, agreeably to the provisions Ordinance, and for the taking of the steps set e said Ordinance, of which creditors are hereby take notice.

	By order of court,
	D. M. JANSZ,
lombo, February 24, 1917.	Secretary.

In the District Court of Colombo.

In the matter of the insolvency of Avenna Muna Vayanna Velauthan Pillai of No. 55, 5th Cross street, Pettah, and No. 148, Nagalagam street.

AS the above-named Avenna Muna Vayanna Pillai has filed a declaration of insolvency, and a the sequestration of his estate has also been K. Alla Pitche, under the Ordinance No. 7 of ce is hereby given that the said court has he said Avenna Muna Vayanna Velauthan Pillai ccordingly, and that two public sittings of the t, on April 5, 1917, and on April 26, 1917, will or the said insolvent to surrender and conform to, o the provisions of the said Ordinance, and for of the other steps set forth in the said Ordinance, of which creditors are hereby required to take notice.

By order of court, D. M. JANSZ. Colombo, February 24, 1917. Secretary.

In the District Court of Negombo.

In the matter of the insolvency of M. D. C. S. No. 124. Goonesekara of Negombo.

WHEREAS M. D. C. S. Goonesekara of Negombo has filed a declaration of insolvency, and a petition for the sequestration of the estate of M. D. C. S. Goonesekara, under the Ordinance No. 7 of 1853 : Notice is hereby given that the said court has adjudged the said M. D. C. S. Goonesekara insolvent accordingly, and that two public sittings of the court, to wit, on March 22, 1917, and on April 23, 1917, will take place for the said insolvent to surrender and conform to, agreeably to the provisions of the said Ordinance, and for the taking of the other steps set forth in the said Ordinance, of which creditors are hereby required to take notice.

By order of court, T. B. CLAASZ. Secretary.

In the District Court of Kalutara.

February 24, 1917.

No. 155. In the matter of the insolvency of Usubu Lebbe Marikar Ismail Lebbe Marikar of Alutgama in Kalutara.

NOTICE is hereby given that the sitting of this court in the above matter is adjourned to March 30, 1917, for the allowance of a certificate of conformity.

	By order of court,
Kalutara, February 20, 1917.	R. MALALGODA, Secretary.
Maiutara, Polituary 20, 2000	B 2

In the District Court of Kalutara. In the District Court of Galle. No. 429. In the matter of the insolvency of Edinadura No. 156. In the matter of the insolvency of Vidanelage Podisingho de Silva of Dadalla. Peter de Mel of Gorakana. NOTICF is hereby given tha a meeting of the creditors NOTICE is hereby given that the sitting of this court in of the above-named insolvent will take place at the sitting the above matter is adjourned to March 2, 1917, for of this court on March 19, 1917, for the grant of a certificate assignee's report. of conformity to the insolvent. By order of court, By order of court, R: MALALGODA, V. R. MOLDRICH, Kalutara, February 23, 1917. Secretary. February 27, 1917. Secretary. In the District Court of Badulla. In the District Court of Kalutara. Insolvency In the matter of the insolvency of Dominguwawaduge John de Silva of Bandarawela. In the matter of the insolvency of Herbert No. 158. No. 104. Lloyd Von Hagt of Kalutara. NOTICE is hereby given that the second sitting of this court in the above matter is adjourned to March 21, 1917, NOTICE is hereby given that the sitting of this court for the examination of the insolvent. in the above matter is adjourned to March 12, 1917, for assignee's report. By order of court, By order of court, H. C. WIJESINHA. R. MALALGODA. Badulla, February 23, 1917. Acting Secretary. Kalutara, February 26, 1917. Secretary. In the District Court of Kegalla. Insolvency In the matter of the insolvency of Widiya-In the District Court of Galle. ratna Heratmudiyanselage Mudiyanse of No. 43. Kegalla. In the matter of the insolvency of Nanayakkara No. 413. Andige Marthenis Fernando of Kumbalwella. NOTICE is hereby given that a meeting of creditors of the above-named insolvent will take place at the sitting NOTICE is hereby given that the above-named insolvent of this court on March 22, 1917, to consider the grant of a has been allowed a certificate of conformity as of the second certificate of conformity to the insolvent. class. By order of court, By order of court, V. R. MOLDRICH, RICHARD L. PEREBA, February 27, 1917. Secretary. Secretary. February 22, 1917.

OF NOTICES FISCALS' SALES.

Western Province.

In the District Court of Negombo.

Seena Nana Seena Sinniah Chetty of Negombo. . Plaintiff. No. 8.807. Vs.

(1) Jayamanna Mohottige Don Rokus Appuhamy,

(2) ditto Don Ugus Appuhamy, both of Pamunu-

gama, (3) Hettiarschchige Don' William Appu-hamy of Maha Hunupitiya......Defendants.

NOTICE is hereby given that on Wednesday, March 28, 1917, at 3 o'clock in the afternoor, will be sold by public auction at the premises the right, title, and interest of the said 2nd defendant in the following property for the recovery of the sum of Rs. 1,014 50, with interest thereon at the rate of 9 per cent. per annum from July 2, 1913, till payment, less a sum of Rs. 400 paid by the defendant to plaintiff, viz. :--

The residing land of the 1st and 2nd defendants and the buildings standing thereon, situated at Pamunugama, in the Ragam pattu of Alutkuru korale; and bounded on the north by the field belonging to G. E. Perera, east by the land belonging to G. Juan Perera, south by the land belonging to G. Jusey Perera Appuhamy, and on the west by the land belonging to Mathes Appoo; containing in extent about 1 acre.

Fiscal's Office,	•	W. DE LIVERA,
Colombo, February 27,	1917.	Deputy Fiscal.
		- +

In the District Court of Kandy.

The Hon. the Attorney-General for the Island of CeylonPlaintiff. Vs. No. 24,875.

Jacob Francis Silva of MoratuwaDefendant. NOTICE is hereby given that on Saturday, March 24, 1917, will be sold by public auction at the respective premises in the following property mortgaged with the plaintiff by bond marked B, dated February 27, 1915, and decreed to be sold by the decree entered in the above action for the recovery of the sum of Rs. 419,007.55, with further interest on Rs. 418,130.82 at 9 per cent. per annum from August 22, 1916, till payment in full and poundage, viz :-

Commencing at 2 P.M.

1. All that allotment of land marked No. 2 in plan No. 294, dated March 19, 1911, and made by A. R. Saundra-nayagum, Licensed Surveyor, being a divided portion of the allotment of land known as "Bank House," bearing assessment No. 244, situated at Colpetty, within the Municipality of Colombo, in the District of Colombo, Western Province; which said allotment of land marked lot marked No. 1 in the said plan, on the south by road reservation 14 feet wide, and on the west by lot marked No. 3 in the said plan; containing in extent 36 32/100 perches, and more fully described in title deed No. 3,987. dated May 19, 1913, attested by G. A. F. Seneviratna of Colombo, Notary Public, and registered in A 110/235 at the Colombo Land Registry Office on June 18, 1913.

2. All that allotment of land marked lot No. 1, being a subdivided portion of the aforesaid premises or block of land known as the "Bank House," bearing Municipal assessment No. 244, situated at Steuart place in Colpetty Ward within the Municipality of Colombo, in the District of Colombo, Western Province; which said allotment of land marked lot No. 1 is bounded on the north by premises bearing assessment No. 245, known as "Sefton," belonging to His Lordship Dr. Copleston, the Anglican Bishop of Colombo, and his successors in office. on the east by the

Collectly road, on the south by a road reservation 14 feet wide leading from the high road to the sea, and on the west by lot No. 2 (being a subdivided portion of the same block of land); and contains in extent 35 30/100 perches according to the figure of survey thereof bearing No. 293, dated March 19, 1911, and September 30, 1912, and made by the said A. R. Saundranayagum, Special Licensed Surveyor and Leveller, and more fully described in title deed No. 3,887, dated January 14, 1913, and attested by G. A. F. Seneviratna of Colombo, Notary Public, and registered in A 110/268 at the Colombo Land Registry Office on January 25, 1913. 3. All that said allotment of land marked lot No. 3 in 3. All that said allotment of land marked lot No. 3 in the plan thereof (being a divided portion of the said pre-mises index and known as "Bank House," bearing assessment of the said lot No. 3 is bounded on the north by the premises bearing assessment No. 245, known as "Sefton," belonging to His Lordship Dr. Copleston, the Angleon Bishop of Colombo, and his successors in office, on the east by lot marked No. 2 in the plan (also being a divided portion of the same premises called "Bank House"), on the south by road reservation 14 feet wide leading from on the south by road reservation 14 feet wide leading from the high road to the sea, and on the west by land belonging to the Ceylon Government Railway and Railway lines and the sea; and containing in extent 31 58/100 perch s according to the survey and description or plan thereof No. 295, dated September 30, 1912, made by A. R. Saundranayagum, Special Licensed Surveyor and Leveller, and more fully described in title deed No. 176, dated April 24, 1913, attested by F. J. de Saram of Colombo, Notary Public, and registered in A 110/239 at the Colombo Land Registry Office on April 25, 1913.

On Monday, March 26, 1917, at 3.30 P.M.

4. All that and those the estate, plantations, and premises called and known as Medahena (formerly called Nalle) and an allotment of land called Nedungalla, situated in the villages Kittalawalana, Nalla, Madugahawatta, and Delwalla and Nalla, in the Udugaha pattu of Hapitigam korale, and in the village Paragoda, in the Yatigaha pattu of Hapitigam korale, in the District of Negombo, Western Province, comprising the following allotments of land which adjoin each other and now forming one property, to wit :--

(1) All those two allotments of land called Siyambalagahahera and Pattangahahena, situated in the village Paragoda, in Yatigaha pattu of the Hapitigam korale, in the District of Negombo, Western Province; bounded on the north by the Kuda-oya, on the north-east by the reservation for a path, on the east by land said to belong to the Crown, on the south by a footpath and land said to belong to the Crown, and on the west by land described in plan No. 78,212; containing in extent exclusive of the stream passing through the land 43 acres 3 roods and 38 perches according to the survey and description thereof No. 78,198, dated June 25, 1870, and authenticated by J. G. Jervois, R.E., Acting Surveyor-General.

(2) All that allotment of land called Ambagahawatta, situated in the village Nalla, in the Udugaha pattu of the Hapitigam korale aforesaid; bounded on the north by land described in plan No. 59,964, on the east by land described in plan No. 59,964 and by land claimed by C. Punchi Naide, on the south by land claimed by Peter H. Appuhamy and Rataaika Appuhamillage Louis Appuhamy, and on the west by land claimed by Peter H. Appuhamy is containing in extent 10 acres and 31 perches according to the survey and description thereof No. 79,755, dated December 17, 1870, authenticated by the said J. G. Jervois, Acting Surveyor-General.

(3) All that garden called Ketakelagahawatta *alias* Halpanwalawatta, situate and lying at the village Nalla aforesaid; bounded on the north by the garden Ambagahawatta purchased from Government by Mr. De Zilva, on the east by paddy field called Gangodakumbura belonging to Peter Harmanis Appuhamy, on the south by Kuda-oya, and on the west by the paddy field called Dunkanuwa-Kimbura; containing in extent 5 acres more or less, which said premises are now described as follows :--All that allotment of land called Ketakelagahawatta *alias* Halpanwalawatta, situated in the village Nalla, in the Udugaha pattu of Hapitigam korale. Negombo District, Western Province; bounded on the north by Ambagahawatta purchased from Government by De Silva, on the east by Gangodakumbure of Peter Harmanis Appuhamy, on the south by Kuda oya and on the west by Dankanukumbura; containing in extent 4 acres 3 roods and 24 perches according to the survey and description thereof No. 631, dated November 16, 1906, and made by F. Hardy Harris, Fiscal's Licensed Surveyor. (4) All that land called Nallawatta *alias* Meegahahena,

(4) All that land called Nallawatta alias Meegahahena, situate in the village Nalla aforesaid; bounded on the north by the land called Nedungodellamukalana, on the east by the ditch called Bulatkada-agala, on the south by the Kuda-oya, and on the west by the paddy field called Gangodakumbura; containing in extent 20 acres more or less included in the lot described in No. 8.

(5) All that portion of land called Medahena, situated in the village Nalla aforesaid; bounded on the north by the high road leading to Girioola, on the east and south by Gorekagaha-ela, on the west by the road leading to the land of John Ludowyke de Silva; containing in extent 1 acre more or less, and which said premises are now described as follows:—All that allotment of land called Medahena, situated in the village Nalla aforesaid; and bounded on the north-east by land belonging to Gabriel Silva, on the south-east by land belonging to T. Sammugen and Gorakagaha-ella, on the south-west by land belonging to T. Sam mugen and road to estate bungalow, and on the north-west by the high road leading to Girioolla; containing in extent l acre and 17 perches according to the survey and description thereof No. 632, dated November 16, 1906, and made by the said F. Hardy Harris, Fiscal's Licensed Surveyor.

(6) All that allotment of land called Medahena, situated in the village Nalla aforesaid; bounded on the north by the property of A. Appoorala and by land said to belong to the Crown, on the north-east by land described in plan No. 55,980, by land claimed by Alamage Appurala, by the property of A. Appurala, and by land said to belong to the Crown, on the east by land claimed by Allawalage Appoorala and the property of A. Appurala, on the south-east by lands claimed by Allmage Appoorala, C. Tamby Naide, and C. Punchirala, on the south by land claimed by C. Punchirala, Balasoorige Wickramasingha, Peter Harmanis Appuhamy, and Johanis Appuhamy, on the south-west by lands claimed by Balasoorige Wickramasinghe, Peter Harmanis Appuhamy, on the west by lands claimed by Balasoorige Wickramasingha, Peter Harmanis Appuhamy, and by a path, and on the north-west by a path, a road, and by the property of A. Appurala; containing in extent exclusive of the Gorakagaha-ella passing through the land 31 acres and 2 roods according to the survey and description thereof No. 59,964, dated September 19, 1863, authenticated by Major Charle Sim, Surveyor-General.

(7) An allotment of land called Katumekelewatta, situated in the villages Nalla and Madugahawatta, in the Udugaha pattu of Hapitigam korale aforesaid; bounded on the north by land said to belong to the Crown, on the east by land described in plan No. 67,301, on the south and west by land described in plan No. 96,697; containing in extent 2 roods and 6 perches according to the survey and description thereof No. 97,505, dated November 28, 1874, authenticated by the said J. G. Jervois, Acting Surveyor-Gener 1.

(8) All those two allotments of land called Nallewatta and Talgahalanda, situated in the villages Kittalawalana, Nalla, Madugahawatta, and Delwalla in Udugaha pattu of Hapitigam korale aforesaid; and bounded on the north by land said to belong to the Crown, by land claimed by Gabri I Appoo, by land described in plan No. 67,301, and by land purchased by Peter Harmanis Appuhamy, on the east by land described in plan Nos. 67,302 and 96,573, on the south by land described in plan Nos. 67,302 and 96,573, on the south by land described in plan Nos. 96,839, on the south-west by land claimed by J. W. de Silva, on the west by Kuda-oya, on the north-west by land claimed by Peter Harmanis Appuhamy; containing in extent exclusive of the Kuda-oya 71 acres 1 rood and 30 perches according to the survey and description thereof No. 96,697, dated September 26, 1874. authenticated by the said J. G. Jervois, Acting Surveyor-General.

(9) All that allotment of land called Medahena or Wellabodawatta, situated in the village Nalla aforesaid, bounded on the north-east by land claimed by R. Louis Appuhamy, on the south-east by land claimed by Peter Harmanis Appuhamy, on the south-west by land described in plan No. 116,515, and on the west by land described in plan No. 116,515 and land claimed by Peter Harmanis Appuhamy; containing in extent 4 acres and 34 perches according to the survey and description thereof No. 116,512, dated June 21, 1880, authenticated by Colonel A. B. Fyers, R.E., Surveyor-General.

(10) All that allotment of land called Seyambugollehena or Ketakelagahawatta, situated in the village Nalla aforesaid; bounded on the west and north by land claimed by Peter Harmanis Appuhamy, on the east by the property of Charles de Zilva, Esq., and by Kuda-oya, and on the south by Kuda-oya; containing in extent 2 acres 2 roods and 24 perches according to the survey and description thereof No. 116,513, dated June 19, 1880, authenticated by the said A. B. Fyers, R.E., Surveyor-General.

(11) All that allotment of land called Meddehena or Wellabodawatta, situated in the village Nalla aforesaid ; bounded on the north by land claimed by Peter Harmanis Appuhamy, on the north-east and east by land described Appunancy, on the north-east and east by land described in plan No. 116,512, on the south-east by land claimed by Peter Harmanis Appuhamy, on the south by Kuda-oya, on the west by the property of Charles de Zilva, Esq., and land claimed by Peter Harmanis Appuhamy; containing in extent 3 acres. 2 roods and 30 perches according to the survey and description thereof No. 116,515, dated June 19, 1980 extended to the Survey and Surve 1880, authenticated by A. B. Fyers, R.E., Surveyor-General. -(12) All that field called Gangodakumbura, situated in Nalla aforesaid ; bounded on the east by the high land of T. Sammugen, on the south by Kuda-oya, on the west by high land of T. Sammugen, and on the north by the field of T. Sammugen ; containing in extent about 5 acres more or less, and which said premises are now described as follows : All that allotment of land Gangodakumbura, situated in the village Nalla aforesaid ; and bounded on the north-east by by the field of T. Sammugen, on the east by the high land of T. Sammugen, on the south by Kuda-oya, on the northwest, north, and west by high land of T. Sammugen; containing in extent 2 acres 1 rood and 29 perches according to the survey and description thereof No. 633, dated November 16, 1906, and made by the said F. Hardy Harris, Fiscal's Licensed Surveyor.

(13) An allotment of land called Wewepahalakumbura, situated in the village Nalla aforesaid; bounded on the north by land described in plan No. 79,755, on the northeast by land claimed by Peter Harmanis Appuhamy, on the east by Crown land and land claimed by Peter Harmanis Appuhamy, on the south-east and south by lands described in plans Nos. 96,697and 116,512, on the south-west by land claimed by Peter H. Appuhamy, and on the west by land described in plan No. 116,512 and land claimed by Peter H. Appuhamy; and containing in extent 5 acres 1 rood and 21 perches according to the survey and description thereof No. 136,429, dated September 25, 1885, authenticated by Lieutenant-Colonel F. C. H. Clarke, R.A., Surveyor-General, and more fully described in title deed No. 1,945 of September 14, 1907, attested by G. A. F. Seneviratna of Colombo, Notary Public, and registered in F. 25/353 at the Negombo Land Registry Office on September 17, 1907.

Fiscal's Office, W. DE LIVERA, Colombo, February 27, 1917. Deputy Fiscal.

NOTICE is hereby given that on Saturday, March 24, 1917, at 1 o'clock in the afternoon, will be sold by public auction at the premises in the following property, declared bound and executable under the decree entered in the above action and ordered to be sold by the order of court dated February 1, 1917, for the recovery of the sum of Rs. 822, with interest thereon at the rate of 9 per cent. per annum from October 20, 1914, till payment in full and costs of suit, taxed at Rs. 253.37, viz.

All that lot marked I, with the buildings, plantations, and trees thereon being a part of the southern half part of the garden called De Brandery bearing assessment No. 231, situated at Kollupitiya; bounded on the north by reservation for a passage, 6 feet wide (3 feet from each half part), east by the lot marked H belonging to Halpewattege Engaltina Silva, south by the Kollupitiya Police Station premises, and west by lot J also belonging to Halpewattege Engaltina Silva; containing in extent 15 perches and 5/100 of a perch.

Fiscal's Office, - Colombo, February 27, 1917.	W. DE LIVERA, Doputy Fiscal,
In the District Court	of Colombol 2
 In the District Court P. B. Gomes of Yakbedda, Welika	ada, Colomore. Plaintiff

Vitanage Cornelis Perera of Hokandara. Substituted plaintiff. No. 41.550. Vs.

 M. G. Fernando, (2) M. Solomon Fernando, both of Angulana, in the Palle pattu of Salpiti korale
 NOTICE is hereby given that on Friday, March 30, 1917, will be sold by public auction at the respective premises

the right, title, and interest of the said defendants in the following property, for the recovery of the sum of Rs.3,923'92, with legal interest thereon from April 16, 1915, till payment in full, and costs of suit Rs. 363'60, and less Rs. 1,000, viz.--

At 2 P.M.

1. An undivided **‡** part of the soil and trees and of the buildings standing thereon of the land called Madangahawatta *alias* Etambagahawatta, situated at Kaldemulla in Moratuwa, in the Palle pattu of Salpiti korale; and bounded on the north by the land of Juanis de Mel, on the east by the cinnamon garden, on the south by the land of Juanis de Mel and others, and on the west by a cart road; containing in extent about 1¹/₂ acres.

At 2.30 P.M.

2. An undivided 4 of the soil and trees and of everything standing thereon of a portion of the garden called Gorakagahawatta, situated at Kaldemulla, Moratuwa, in the Palle pattu of Salpiti korale; and bounded on the north by the land of Merennege Abraham Fernando, Vedarala, on the east by the land of Ungamandadige Harmanis Fernando, on the south by the land of Hennedige Hendrick Fernando, and on the west by Luna-ela; containing in extent about \$ of an acre.

At 3 p.m.

3. An undivided $\frac{1}{2}$ of the soil and trees and of everything standing thereon of a portion of the garden called Elabodawatta, situate at Kaldemulla aforesaid; and bounded on the north by the land of Sellapperumage Davith Fernando, on the east by Kurunduwatta, on the south by the land of Abraham Fernando, Vedarala, and on the west by the land of Mututantribastiange Carolis Fernando and others; containing in extent about $\frac{1}{2}$ an acre.

At 3.30 P.M.

4. An undivided if of the soil and trees and of everything standing thereon of a portion of the garden called Pedurugewatta, situated at Kaldemulla aforesaid; and bounded on the north by the land of Sardial Fernando, on the east by the land of Merennege Janis Fernando, on the south by the land of Merennege Janis Fernando, on the south by the land of Merennege Janis Fernando's children, and on the west by Luna-ela; containing in extent about 1 rood.

At 4.30 P.M.

5. An undivided § of the soil and trees and of everything standing thereon of a portion of the garden called Madangahawatta, situated at Angulana in Moratuwa; and bounded on the north by the land of Goneyamalemage Salma Appu, on the east by Luna-ela, on the south by the land of Merennege George Agostinu Fernando, and on the west by the land of Mututantribastiange Nicholas Fernando; containing in extent about 1 rood.

Fiscal's Office.	W. DE LIVERA,
Colombo, February 27, 1917.	Deputy Fiscal.

÷4.

In the District Court of Colombo,

121.0

No. 43,688. Vs.

Charles Grebe, presently of Union place, Slave Island, carrying on business, under the name, firm, and style of Grebe & Co., Colombo......Defendant.

NOTICE is hereby given that on Friday, March 23, 1917. at 3 c'clock in the afternoon, will be sold by public auction at No. 26, Glennie street, Slave Island, Colombo, the following movable property of the defendant, for the recovery the sum of Rs. 516, with legal interest thereon from December 3, 1915, till payment in full and costs Rs. 144 25, viz. :--

1 piano, 1 piano chair, 5 tea poys, 8 rattan chairs, 1 hanging lamp, 1 almirah with mirror, 4 easy chairs, 4 arm chairs, 8 flower pots with stands, 1 bench with high back, 2 hat stands, 1 music box, 1 bentwood settee, 2 ebony brackets, 1 lamp with stand, 1 almirah with mirror, 2 almirahs, 4 rattan mattings, 2 brass betel trays, 1 toilet table, 1 table, 1 dining table, 3 whatnots, 1 meatsafe, 4 chairs, 1 table lamp, 20 pictures, 1 corner whatnot, 20 flower pots.

Fiscal's Office,	W. DE LIVERA,
Fiscal's Office , Colombo, February 27, 1917.	Deputy Fiscal.

Awahna Mana Saminathem Chetty of Sea street, Colombo

alias ditto Thomas Perera of Madurupitiya, in

the District of ColomboDefendant.

NOTICE is hereby given that on Tuesday, March 27, 1917, commencing at 12 noon, will be sold by public auction at the respective premises the following mortgaged property, declared bound and executable under the decree entered in the above action and ordered to be sold by the order of court dated February 1, 1917, for the recovery of the sum of Rs. 2,095, with interest on Rs. 1,500 at the rate of 21 per cent. per annum from July 22, 1916, to October 13, 1916, and thereafter further interest on the aggregate amount at the rate of 9 per cent. per annum till payment in full and costs of suit, viz. :--

An undivided $\frac{1}{2}$ part or share in and out of an undivided $\frac{1}{2}$ share of the land called Delapitiyawa, situated at Madurupitiya, in the Udugaha pattu of Hapitigam korale in the District of Negombo, Western Province; bounded on the north by the garden of Lapahamy and others, on the east by wella, on the south by the limitary dam of the field of Carolis Peace Officer and others, and on the west by the limitary dam of the field of Punchappu and others; containing about 4 bushels of paddy sowing extent.

taining about 4 bushels of paddy sowing extent. (2) An undivided 1 in and out of an undivided 2 share of Gangodayawatta alias Kahatagahawatta, situated at Madurupitiya aforesaid; bounded on the east by the land of S. Wellun Appuhamy and others and on all other sides by Crown land; containing in extent 2 acres 2 roods and 10 perches.

(3) An undivided $\frac{1}{2}$ in and out of an undivided $\frac{3}{4}$ share of Kahatagahakumbura, situated at Madurupitiya aforesaid; bounded on the north by the field of Punchappuhamy, on the east also by the field of Punchappuhamy, on the south by the high land of Wellun Appuhamy, and on the west by the land belonging to the estate of Proctor Obeysekara; containing about 4 bushels of paddy sowing extent.

(4) An undivided $\frac{1}{2}$ in and out of an undivided $\frac{1}{2}$ share of Ketakelagahawatta, situated at Madurupitiya aforesaid; bounded on the north by the live fence of the land belonging to M. Welun Appuhamy and others, on the east by the live fence of the garden of Punchappuhamy and others, on the south also by the live fence of the land of Punchappuhamy, and on the west by the live fence of the land belonging to the defendant and others; containing in extent 3 acres 3 roods and 3 perches. (5) An undivided $\frac{1}{2}$ in the land called Kurunduwatta, situated at Madurupitiya aforesaid; bounded on the north by the Government cemetery, on the east by the field, on the south and west by Araliyakele belonging to the Crown; containing in extent $\frac{3}{2}$ acres more or less.

containing in extent $3\frac{1}{2}$ acres more or less. (6) All that land called Ambagahawatta, with the appurtenances, situated at Madurupitiya aforesaid; bounded on the west, north-west, and north by Amba-gahawatta of Hendrick Appu and others, on the north-east by the land appearing in the plan No. 145,904, and on the south-east by the land appearing in plan No. 145,906; containing in extent 2 roods and 33 perches.

Fiscal's Office, Colombo, February 27, 1917.			1917.	W. DE LIVERA, Deputy Fiscal.			
	In the	• Distri	ct Court of	Negomb	0.	\overline{O}	
		Muna	Muttaiya	Chetty	of		
Negomb	0					. Plaint	

No. 10,761. Vs.

Kachchakaduge Charles Fernando of Raddolua...Defendant.

NOTICE is hereby given that on March 24, 1917, commencing at 10 o'clock in the forenoon, will be sold by public auction at the premises the right, title, and interest of the said defendant in the following property, viz. :--

(1) The land called Gorakagahawatta, situate at Raddolua, in Ragam pattu of Alutkuru korale, and bounded on the north by land of Isaac Fernando and others, east and south by land of Francisco Fernando and others, and west by land of Kachchakaduge Peduru Fernando and others; containing in extent about 2 acres, with the buildings standing thereon.

(2) An undivided $\frac{1}{5}$ share of Delgahawatta alias Kahatagahawatta, situate at Wettewa, in Ragam pattu aforesaid; and bounded on the north by land of K. Aponsu Fernando and others, east by the ditch separating the land of K. Istenu de Silva, south by the land of K. Agonis Fernando and others, and west by Dandugam-oya; containing in extent about 8 acres, with the buildings standing thereon. (3) An undivided $\frac{1}{5}$ share of Delgahawatta and Kahata-

(3) An undivided $\frac{1}{4}$ share of Delgahawatta and Kahatagahawatta, situate at ditto; and bounded on the north by land of K. Bastian Fernando and others, east by Dalupotha, south by land of K. Augustino Fernando and others, and west by Dandugam-oya; containing in extent about 4 acres.

(4) An undivided 1/10 share of Nugagahawatta, situate at ditto; and bounded on the north by the ditch of the land of Istenu Silva, east by Kuswalagalla, south by land of Mr. Rajapaksa, and west by the ditch; containing in extent about 4 acres.

(5) An undivided 2/5 share from Nugagahalanda, situate at Kussala in Ragam pattu aforesaid; and bounded on the north by land of Kovilage Istenu Silva, east by land of Warlianu Perera, south by the ditch, and west by land of K. Manuel Fernando; containing in extent about 5 acres, with the buildings standing thereon.

(6) An undivided 1/10 share of the land called Ambrellagahawatta, situate at Kussala aforesaid; and bounded on the north by ditch, east by land of K. Charles Fernando, south by land of Mr. Rajapaksa, and west by high road; containing in extent about 14 acres.

(7) An undivided 1/16 share of the field called Bakming gahakumbura, situate at Mutuwadiya, in Ragam pattu aforesaid; and bounded on the north by Dandugam-oya, east, south, and west by field of Pansirinel Vedarala; containing in extent about 8 parrabs of paddy sowing soil

containing in extent about 8 parrahs of paddy sowing soil. Amount to be levied, Rs. 1,173 35, with interest on Rs. 983 at 9 per cent. per annum from January 24, 1916.

Deputy Fiscal's Office Negombo, February 20, 1		FRED. G. HEPPONSTALL, Deputy Fiscal.			
In the Distric		0	X		
Manuel Pascal Fernando o	f Kochchik	ade Pla	intiff.		
No. 11,746.	Vs.				

Nicholas Joseph Waas of Kochchikade, presently at BambukkuliaDefendant. NOTICE is hereby given that on March 22, 1917, commencing at 10 o'clock in the forencion, will be sold by public auction at the premises the right, title, and interest of the said defendant in the following property, viz. :--

(1) All that lot B of the land called Kajugahawatta and the buildings standing thereon, situate at Kochchikade in Dunagaha pattu of Alutkuru korale, the said lot B being bounded on the north-east by the remaining portion of the land marked letter A belonging to Nicholas Theresia Waas, east by land belonging to the heirs of the late Panambarage Juse Fernando and now of Visidagamage Costantino Silva, south by land of Anthoni Paldano Pinna and now of Visidagamage Costantino Silva, and on the west by high road leading to Chilaw; containing in extent about 20 perches, excluding therefrom the building and the ground on which it stands (subject to the mortgage bond No. 916 dated May 28, 1914).

(2) The portion of land called Kajugahawatta and the buildings standing thereon, situate at ditto; and bounded of the north by land of Theresia Waas, east by the first-mentioned land, south by the first-mentioned land, and on the west by high road leading to Chilaw; containing in extent about 2½ perches.

Amount to be levied Rs. 1,769 18, with interest on Rs. 1,658 31 at 9 per cent. per annum from December 21, 1916, till payment.

Deputy Fiscal's Office, FRED. G. HEPPONSTALL, Negombo, February 20, 1917. Deputy Fiscal.

In the Court of Requests of Negombo. Balasuria Mudiyanselage Scioman Singho of Wadurawa Plaintiff. No. 23,612. Vs.

Nanayakkara Jayasuria Tennekon Abeyachandra Gunasekara Helenis, Vel-Vidane of NalapahaDefendant,

NOTICE is hereby given that on March 26, 1917, commencing at 10 o'clock in the forenoon, will be sold by public auction at the premises the following property ordered to be sold by the decree entered in the above case, viz. :--

The land called Nugagahawatta, situate at Nalapaha, in Dasiya pattu of Alutkuru korale; and bounded on the north by land described in plan No. 83,577, east by pillewa of the field of N. J. A. Samaneris Appu and the field Mahakumbura belonging to N. Julis Appu and another and N. A. A. Samaneris Appu, south by the land described in plan No. 83,575 and the land reserved for a road, and on the west by the land reserved for a road and the land described in plan No. 83,577; containing in extent about 3 acres 3 roods and 16 perches, and the buildings standing thereon, with all the appurtenances belonging thereto.

Amount to be levied Rs. 267, with interest on Rs. 150 at 18 per cent. per annum from February 28, 1916, to March 31, 1916, and thereafter at 9 per cent. per annum on the aggregate amount till payment, less Rs. 235.

Deputy Fiscal's Office, FRED. G. HEFFONSTALL, Negombo, February 20, 1917. Deputy Fiscal.

In the Court of Requests of Negombo.

Sembukutti Arachchige Carolis Silva of Katana...Plaintiff. No. 24,552. Vs.

Kirihetti Liyanage Don Joseph Zakaries Johanes

Appuhami of Kandawala Defendant NOTICE is hereby given that on March 20, 1917, commencing at 10 o'clock in the forenoon, will be sold by public auction at the premises the right, title, and interest i the said defendant in the following property, viz. :--

(1) An undivided $\frac{1}{2}$ share of the land of five contiguous ots, *i.e.*, Kongahawatta, another Kongahawatta, $\frac{1}{4}$ share of Delgahalanda on the eastern side, Kongahawatta, and another allotment of land, situate at Kelepitimulla, in Dunagaha pattu of Alutkuru korale; and bounded on the north by land called Kongahawatta, east by land called Kongahawatta and the land purchased by K. Appu Naide, south by old road, and on the west by the remaining $\frac{3}{4}$ share of the said Delgahalanda and the lands of Kanel Fernando and Jacob Fernando; containing in extent about 9 action and 31 perches, and the buildings standing thereon, subject to bond No. 7,959 dated October 15, 1912, in favour of S. Carolis Silva Appuhami.

(2) An undivided $\frac{1}{2}$ share of the undivided 2/7 share of the field called Thunhiriyawelakumbura, situate at ditto; and bounded on the north by the old road, east by the land which belonged to Don Baronchi Gunawardane, south by the canal, ela, and on the west by land of Siman Fernando; containing in extent about 1 bushel and 2 pecks of paddy sowing ground, subject to said bond No. 7,959. (3) An undivided $\frac{1}{2}$ share of the undivided 2/7 shares of

(3) An undivided ½ share of the undivided 2/7 shares of the field called Donakandakumbura, situate at ditto; bounded on the north by old road, east by the limitary dam separating the field of Siman Fernando, south by the limitary dam separating the filed of Baba Naide, and on the west by land of Don Baronchi Gunawardane and Don Gregory Gunawardane; containing in extent about I bushel of paddy sowing ground, subject to the said bond No. 7,959.

Amount to be levied Rs. $239 \cdot 62\frac{1}{2}$, with interest on Rs. $209 \cdot 37\frac{1}{2}$ at 25 per cent. per annum from October 30, 1916, to November 17, 1916, and thereafter at 9 per cent. Der annum till payment.

Deputy Fiscal's Office, FRED. G. HEPPONSTALL, Negombo, February 20, 1917. Deputy Fiscal.

 Tamby Kandu Sellamma Natchia of Kendangomuwa Ihalagama and (2) M. A. L. Abdul Ra iman of Alutgama Defendants.

NOTICE is hereby given that on Monday, March 26, 1917, at 11 o'clock in the forenoon, will be sold by public auction at the premises the right, title, and interest of the said defendants in the following property, for the recovery of Rs. 273.50, viz. :—

The lots Nos. 1 and 2 forming a divided half share of Gangabodawatta *alias* Kasaummawatta, situate at Alutgama in Kalutara totamune, in the District of Kalutara; and bounded on the north by Nayampullepadiya, east by lots 3 and 4 forming the other half share of the same land, south by river, and on the west by the residing garden of Sekka Marikkar Ibrahim Lebbe; containing in extent 4 acre, together with the plantation and tiled house in which the second defendant is residing.

Deputy Fiscal's Office, H. SAMERESINGHE, Kalutara, February 20, 1917. Deputy Fiscal.

In the	District Court of K	alutara.
F. I. Fernando of B	eruwala	
No. 5,286.	Vs.	

Thanapathi Liyanarallage John de Silva of Paiya-

NOTICE is hereby given that on Saturday, March 24, 1917, at 11 o'clock in the forenoon, will be sold by public auction at the premises the right, title, and interest of the said defendant in the following property, for the recovery of the balance Rs. 165.80, viz. :---

gala Defendant.

Undivided $\frac{1}{4} + 1/27$ share of the soil and of the remaining produce (excluding planter's $\frac{1}{2}$ share of the 2nd plantation) standing thereon of the land called Maduruduwewatta, situate at Maduruduwa, in Paiyagalbadda; and bounded on the north and east by Danwele-oya, and on the south and west by Crown field; and containing in extent about 10 acres 3 roods and 14 perches.

Deputy Fiscal's Office, H. SAMERESINGHE, Kalutara, February 20, 1917, Deputy Fiscal. No. 40,846.

(1) E. M. Dharmaratne and his wife (2) E. Dharma-

Vs.

ratne, and (3) D. A. Sirimanna, all of Kalutara. Defendants. NOTICE is hereby given that on Tuesday, March 27, 1917, commencing at 11 o'clock in the forenoon, will be sold by public auction at the residence of the 1st and 2nd defendants the following movable property, for the recovery of Rs. 635 50, with legal interest on Rs. 501 25 from December 16, 1911, till April 30, 1915, and thereafter on the siggregate amount till payment in full, less Rs. 350, viz. :---Two nadunwood loungers, 4 rocking chairs, 2 jakwood teapoys, 1 teakwood teapoy, 1 pair ebony couches, 1 piano, 1 ebony round table, 2 ebony ladies' chairs, 1 teakwood almirah, 1 gramophone.

Deputy Fiscal's Office, Kalutara, February 27, 1917. Deputy Fiscal.

Central Province.

In the Additional Court of Requests of Kandy. Paideen Bai of No. 35, King street, Kandy....... Plaintiff.

Vs.

No. 8,479.

\$6.27

6.812

Dedunupitiya, in the Pallepalata of Tum-

On Thursday, April 19, 1917, at 11 A.M.

1. Morakaduwehena, 2 paddy pelas in extent, situate at Dedunupitiya, in the Palle palata korale of Tumpane; bounded on the east by Palagala, south by Lekam's chena, west by Galbemma, and north by Narangahamulahena.

On Thursday, April 19, 1917, at 12 NOON.

2. Morakaduwepolkotuwehena, 1 paddy pela in extent, situate at Dedunupitiya aforesaid; and bounded on the east by Palagala, south by Lekama's chena, west by Galbemma, and north by Deniyekanate Punchirala's chena.

On Thursday, April 19, 1917, at 1 P.M.

3. Kudugalewatte, 4 paddy lahas in extent, situate at Dedunupitiya aforesaid; and bounded on the east by Tennakon's garden and Godakumbura, south and west by stone fence, and on the north by the stone fence separating this from Crown land.

On Thursday, April 19, 1917, at 2 P.M.

4. Pillagawahena, 8 paddy lahas in extent, situate at Dedunupitiya aforesaid; and bounded on the east by Tennakon's chena, south by ella of the field, west by Palepitiyahena, north by Palagala of Kadigamugehena.

On Thursday, April 19, 1917, at 3 P.M.

5. Bogahamulatennewatta, 12 paddy lahas in extent, situate at Dedunupitiya aforesaid; and bounded on the east by Deniyekanatehena, south by high road, west by garden of Dedunupitiya Lekam, and north by stone fence.

On Thursday, April 19, 1917, at 4 P.M.

6. The eastern half part, 4 paddy lahas in extent of Bogahamulatennekumbura of 8 paddy lahas in the whole, situate at Dedunupitiya aforesaid; the said eastern half part being bounded on the east by endaru fence of Kudugalewatta, south by Polbemma, west by remaining portion belonging to Senewiratne Banda, and north by high road.

On Thursday, April 19, 1917, at 5 P.M.

7. Narangahamulahena, 3 paddy pelas in extent, situate at Dedunupitiya aforesaid; and bounded on the east by Hittigemudiyanselagehena, south by Polkotuwegehena, west and north by Lekam's chena.

On Friday, April 20, 1917, at 12 NOON.

8. Hiritalehena, 2 paddy pelas in extent, situate at Dedunupitiya aforesaid; and bounded on the east by stone fence of Dingiri Banda's chena and Mala-ela, south by ella of Galahitiyawekumbura belonging to Ukku Banda, west by land belonging to Aiyappa and Ukku, north by Morakaduwemahagala, kon tree, damunu tree, stone fence at foot of tamarind tree, and stone fence of Mudiyanse's chena.

On Friday, April 20, 1917, at I P.M.

9. Wara-amunemorakaduwehena, 6 paddy kurunies in extent, situate at Dedunupitiya aforesaid; and bounded on the east by Wara-amunemorakaduwehena, south by Tennakongewatta, west by stream, and north by high road.

On Friday, April 20, 1917, at 2 P.M.

10. Wara-amunemorakaduwehena, 6 paddy kurunies in extent, situate at Dedunupitiya aforesaid; and bounded on the east by high road, south by stone fence of Abdu's garden, west by stone fence of field, and north by stone.

On Friday, April 20, 1917, at 3 P.M.

11. Mahenepolkotuwehena, 1 paddy pela in extent, situate at Dedunupitiya aforesaid; and bounded on the east by Palagala, south by ditch of Kadigamugehena, west by Galbemma, and north by Mudiyanse's chena:

On Friday, April 20, 1917, at 4 P.M.

12. The eastern three-fourth parts, about 12 paddy lahas in extent, of Dawakehena of 15 lahas in the whole, situate at Dedunupitiya aforesaid; the said eastern threefourth parts being bounded on the east by Kadigamugehena, south by Ketakelewatta and field, west by remaining portion belonging to Ukku Amma, north by stone fence of Polkotuwa.

On Friday, April 20, 1917, at 5 P.M.

13. Morakaduwehena, 12 paddy lahas in extent, situate at Dedunupitiya aforesaid; and bounded on the east by Simon Appu Renter's chena, south by stone fence, west by Pallegederahena and north by Palagala.

On Saturday, April 21, 1917, at 12 NOON.

14. Panwattehena, 1 paddy pela in extent, situate at Dedunupitiya aforesaid; and bounded on the east by Udagamagewatta, south by Walpalawa, west by stone fence of Kirihonda's garden, and north by Udagamadeniya.

On Saturday, April 21, 1917, at 'I P.M.

15. Deniyehena, 4 paddy lahas in extent, situate at Dedunpitiya aforesaid; and bounded on the east by Dahanekgewatta or aramba, south by Gansabhawa road, west and north by Deniyehena.

On Saturday, April 21, 1917, at 2 P.M.

16. Wadekumbura, 5 paddy lahas in extent, situate at Dedunupitiya aforesaid; and bounded on the east by the imaniyara of Bakmeeyekumbura, south by ela, west by imaniyara of Wadekumbura, and north by imaniyara of Bakmeeyekumbura.

On Saturday, April 21, 1917, at 3 P.M.

17. Muruddeniyehena, 1 paddy pela in extent, situate at Dedunupitiya aforesaid; and bounded on the east by Arachchi's chena, south by the fence on summit, west by Lekam's chena, and north by ela.

On Saturday, April 21, 1917, at 4 P.M.

18. Bomaluwehena, 4 paddy lahas in extent, situate at Dedunupitiya aforesaid; and bounded on the east by Meddegamagehena, south by high road, west and north by Pansalehena.

On Saturday, April 21, 1917, at 5 P.M.

19. The eastern three-fourth parts, 15 paddy lahas in extent of Pallepitiyewatta of 2 paddy pelas in the whole, situate at Dedunupitiya aforesaid ; the said eastern threefourth parts being bounded on the east by fence of Hitigemudiyanselagewatta, south by Herathgewatta, west by remaining portion belonging to Ukku Amma, and north by ela.

On Monday April 23, 1917, at 12 NOON.

20. Wandurukotuwehena, 2 paddy pelas in extent, situate at Dedunupitiya aforesaid; bounded on the east by Kirihonda's garden, south by Nugagahamula-aramba, west by Kiri Banda's chena, and north by Palagala.

On Monday, April 23, 1917, at 1 P.M.

The middle one-third about 7 paddy lahas in extent, 21. The infutie one-initia about 1 paddy ranas in extent, of Udagederaparanawatta of 2 paddy pelas in the whole, situate at Dedunupitiya aforesaid; the said one-third portion being bounded on the east by portion belonging to Deniyekanate Punchirala, south by Pansalewatta, west by portion belonging to Heratmudiyanselage Punchi Appuhamy, north by Hitigemudiyanselagederawatta.

On Monday, April 23, 1917, at 2 P.M.

22. Hiritalewatta of 5 paddy lahas in extent, situate at Dedunupitiya aforesaid; and bounded on the east by Galbemma, south by stone fence, west by Tennakongewatta, and north by Galbemma.

On Monday, April 23, 1917, at 3 P.M.

23. Pihillagawahena, 1 paddy pela in extent, situate at Dedunupitiya aforesaid; and bounded on the east by Palagala, south by ela of Pihillagawahena, west by a road, and north by fence of Tennakongehena.

On Monday, April 23, 1917, at 4 P.M.

24. Kandehena, 2 paddy pelas in extent, situate at Dedunupitiya aforesaid; and bounded on the east by Kirihonda's garden, south by Nugagahamula-aramba, west by Kiri Banda's chena, and north by Palagala.

On Monday, April 23, 1917, at 5 P.M.

25. Muttettuwekumbura, 16 paddy lahas in extent, situate at Dedunupitiya aforesaid; and bounded on the east by limitary dam of Hitigemudiyanselagekumbura, south by ela, west by limitary dam of Deniyekanate Punchirala's field, and north by limitary dam of Pansalekumbura.

The sale of the above-mentioned property is subject to mortgage bond No. 924, dated October 14, 1916.

Fiscal's Office, A. V. WOUTERSZ, Kandy, February 27, 1917. Deputy Fiscal.

In the District Court of Kandy.

awana Mana Theyna Karuppen Chetty of Trincomalee street, in Kandy Plaintiff.

No. 23,694. Vs.

(1) P. B. Brampy Appuhamy of Teldeniya, (2) James Burke of Bombura Estate, Urugala. . Defendants.

NOTICE is hereby given that on Saturday, March 31, 1917, at 12 noon will be sold by public auction at the premises the right, title, and interest of the said defendants in the following property, for the recovery of the balance sum of Rs. 1,014, with interest thereon at 9 per cent. per annum from April 30, 1915, till payment in full, viz. :---

An undivided 1/7th part or share of and ir all that land called Hapugahadowewatta of 72 acres in extent, situate at Metideniya in Uda Dumbara ; and bounded on the east by Kaudgala and Crown land, south by the limit of Arahankaduwewatta, on the west by kandura, the limit of Wanisekaragedera Kudarala's Akkara-ata, and on the north by the Crowr land.

Fiscal's Office, Kandy, February 27, 1917. A. V. WOUTERSZ, Deputy Fiscal. In the District Court of Kandy,

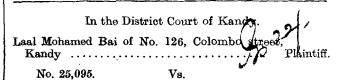
Vana Pana Lana Vana Palaniappa Cher Gampola Plaintiff. No. 24,004. Vs.

(1) C. S. Comaran Cangany, (2) Vona Vollasamy Cangany, (3) Ana Meeyan Cangany, (4) Alagan Cangany, (5) Mutu Caruppen, (6) Weeran Cangany, (7) Elizabeth *alias* Alagama, all of Top division, Meddekumbura estate in Watagoda Defendants.

NOTICE is hereby given that on Monday, March 26, 1917, at 12 noon will be sold by public auction at the premises the right, title, and interest of the said first and seventh defendants in the following property, for the recovery of the sum of Rs. 1,739 15, with interest thereon at 9 per cent. per annum from July 28, 1915, till payment in full, viz. :-

All that land called Ambagahawatta, situate at Kala-pitiya in Udapone korale in Kotmale; bounded on the east by land belonging to Government and Gansabhawa road, on the south by Mudalihamy's garden, on the west by land belonging to Government and drain, and on the north by land belonging to Government, Uduma Lebbe's garden, and land belonging to Ratemahatmaya; containing in extent about 8 acres.

Fiscal's Office, Kandy, February 27, 1917. A. V. WOUTERSZ, Deputy Fiscal.



Pallepitiye Mudiyanselagedera alias Wijekoon Mudiyanselage Dingiri Banda of Dedunupitiya, in the Palle palata of Tumpane Defendant.

NOTICE is hereby given that on Thursday, Friday. Saturday, and Monday, April 19, 20, 21, and 23, 1917, respectively, will be sold by public auction at the respective premises the right, title, and interest of the said defendant in the following property, for the recovery of the sum of Rs. 520 75, with legal interest on Rs. 450 from November 27, 1916, till payment in full and poundage, viz. :-

On Thursday, April 19, 1917, at 11 A.M.

1. Morakaduwehena, 2 paddy pelas in extent, situate at Dedunupitiya, in the Pallepalata korale of Tumpane; bounded on the east by Palagala, south by Lekam's chena, west by galbemma, and north by Narangahamulahena.

On Thursday, April 19, 1917, at 12 NOON.

2. Morakaduwepolkotuwehena, 1 paddy pela in extent, situate at Dedunupitiya aforesaid; and bounded on the east by Palagala, south by Lekam's chena, west by Gal-bemma, and north by Deniyakanate Punchirala's chena.

On Thursday, April 19, 1917, at 1 P.M.

3. Kudugalewatta, 4 paddy lahas in extent, situate at Dedunupitiya aforesaid; and bounded on the east by Tennakon's garden and Godakumbura, south and west by stone fence, and on the north by the stone fence separating this from Crown land.

On Thursday, April 19, 1917, at 2 P.M.

4. Pillagawahena, 8 paddy lahas in extent, situate at Dedunupitiya aforesaid; and bounded on the east by Tennakon's chena, south by ella of the field, west by Pallepitiyehena, north by Palagala of Kadigamugehena.

On Thursday, April 19, 1917, at 3 P.M.

5. Bogahamulatennewatta, 12 paddy lahas in extent, situate at Dedunupitiya aforesaid; and bounded on the east by Deniyekanatehena, south by high road, west by garden of Dedunupitiye Lekam, and north by stone fence.

Оn Thursday, April 19, 1917, at 4 р.м.

The eastern $\frac{1}{2}$ part, 4 paddy lahas in extent of Bogahamulatennekumbura of 8 paddy lahas in the whole, tuate at Dedunupitiya aforesaid ; the said eastern 1 part being bounded on the east by endaru fence of Kudugalewatta, south by Polbemma, west by remaining portion belonging to Senewiratne Banda, and north by high road.

On Thursday, April 19, 1917, at 5 P.M.

7. Narangahamulahena, 3 paddy pelas in extent, atuate at Dedunupitiya aforesaid; and bounded on the east by Hittigemudiyanselagehena, south by Polkotuwegehena, west and north by Lekam's chena.

On Friday, April 20, 1917, at 12 NOON.

* A. . .

de:

30.17

8. Hiritalehena, 2 paddy pelas in extent, situate at Bedunupitiya aforesaid; and bounded on the east by stone the of Dingiri Banda's chena and Mala-ela, south by ella of Galahitiyawekumbura belonging to Ukku Banda, west by land belonging to Aiyappa and Ukku, north by Mora-hiduwemahagala, kon tree, damunu tree, stone fence at foot of tamarind tree and stone fence of Mudiyanse's chena.

On Friday, April 20, 1917, at 1 P.M.

Wara-amunemorakaduwehena, 6 paddy kurunies mextent, situate at Dedunupitiya aforesaid ; and bounded on the east by Wara-amunemorakaduwehena, south by Tennakongewatta, west by stream, and north by high road.

On Friday, April 20, 1917, at 2 P.M.

10. Wara-amunemorakaduwehena, 6 paddy kurunies in extent, situate at Dedunupitiya aforesaid ; and bounded on the east by high road, south by stone fence of Abdu's garden, west by stone fence of field, and north by stone.

On Friday, April 20, 1917, at 3 P.M.

11. Mahenepolkotuwehena, 1 paddy pela in extent situate at Dedunupitiya aforesaid; and bounded on the est by Palagala, south by ditch of Kadigamugehena, west by galbemma, and north by Mudiyanse's chena.

On Friday, April 20, 1917, at 4 P.M.

12. The eastern $\frac{3}{4}$ parts, about 12 paddy lahas in extent of Dawakehena of 15 lahas in the whole, situate at Dedunupitiya aforesaid; the said eastern 3 parts being bounded on the east by Kadigamugehena, south by Ketakelewatta and field, west by remaining portion belonging to Ukku Amma, north by stone fence of Polkotuwa.

On Friday, April 20, 1917, at 5 P.M.

13. Morakaduwehena, 12 paddy lahas in extent, situate Medunupitiya aforesaid; and bounded on the east by Simon Appu renter's chena, south by stone fence, west by Fallegederahena, and north by Palagala.

On Saturday, April 21, 1917, at 12 NOON.

14. Panwattehena, I paddy pela in extent, situate at Dedminipitiya aforesaid; and bounded on the east by Udagamagewatta, south by Walpalawa, west by stone fence of Kirihonda's garden, and north by Udagamadeniya.

On Saturday, April 21, 1917, at 1 P.M.

15. Deniyehena, 4 paddy lahas in extent, situate at Dedunupitiya aforesaid; and bounded on the east by Dahanekgewatta or aramba, south by Gansabhawa road, west and north by Deniyehena.

On Saturday, April 21, 1917, at 2 P.M.

16. Wadekumbura, 5 paddy lahas in extent, situate at Dedunupitiya aforesaid; and bounded on the east by the imaniyara of Bakmeeyekumbura, south by ela, west by imaniyara of Wadekumbura, and north by imaniyara of Bakmeeyekumbura.

On Saturday, April 21, 1917, at 3 P.M.

17. Muruddeniyehena, 1 paddy pela in extent, situate at Dedunupitiya aforesaid; and bounded on the east by Arachchi's chena, south by the fence on summit, west by Lekam's chena, and north by ela.

On Saturday, April 21, 1917, at 4 P.M.

18. Bomaluwehena, 4 paddy lahas in extent, situate at Dedunupitiya aforesaid; and bounded on the east by Meddegamagehena, south by high road, west and north by Pansalehena.

On Saturday, April 21, 1917, at 5 P.M.

The eastern ³/₄ parts, 15 paddy lahas in extent of 19. Pallepitiyewatta of 2 paddy pelas in the whole, situate at Dedunupitiya aforesaid; the said eastern $\frac{3}{4}$ parts being bounded on the east by fence of Hitigemudiyanselagewatta, south by Herathgewatta, west by remaining portion belonging to Ukku Amma, and north by ela.

On Monday, April 23, 1917, at 12 NOON.

20. Wandurukotuwehena, 2 paddy pelas in extent, situate at Dedunupitiya aforesaid; bounded on the east by Kirihonda's garden, south by Nugagahamula-aramba, west by Kiri Banda's chena, and north by Palagala.

On Monday, April 23, 1917, at 1 P.M.

21. Middle 1, about 7 paddy lahas in extent of Uda-gederaparanawatta of 2 paddy pelas in the whole, situate at Dedunupitiya aforesaid; the said 1 portion being bounded on the east by portion belonging to Deniyekanate Punchi-rala, south by Pansalewatta, west by portion belonging to Heratmudiyanselage Punchi Appuhamy, north by Hitigemudiyanselagederawatta.

On Monday, April 23, 1917, at 2 P.M.

22. Hiritalewatta of 5 paddy lahas in extent, situate at Dedunupitiya aforesaid; and bounded on the east by galbemma, south by stone fence, west by Tennakongewatta, and north by galbemma.

On Monday, April 23, 1917, at 3 P.M.

23. Pihillagawahena, 1 paddy pela in extent, situate at Dedunupitiya aforesaid; and bounded on the east by Palagala, south by ela of Pihillagawahena, west by a road and north by fence of Tennakongehena.

On Monday, April 23, 1917, at 4 P.M.

24. Kandehena, 2 paddy pelas in extent, situate at Dedunupitiya aforesaid; and bounded on the east by Kirihonda's garden, south by Nugagahamula-aramba, west by Kiri Banda's chena, and north by Palagala.

On Monday, April 23, 1917, at 5 P.M.

Muttettuwekumbura, 16 paddy lahas in extent, 25. situate at Dedunupitiya aforesaid; and bounded on the east by limitary dam of Hitigemudiyanselagekumbura. south by ela, west by limitary dam of Deniyekanate Punchirala's field, and north by limitary dam of Pansalekumbura.

The sale of the above-mentioned property is subject to mortgage bond No. 924 dated October 14, 1916.

Fiscal's Office,	A. V. WOUTERSZ,
Kandy, February 27, 1917.	Deputy Fiscal.

In the District Court of Kandy.

Sapson Bai of No. 126, Colombo street, Kandy.... Plaintin. No. 25.128. Vs.

Palapitiyegedera alias Pallepitiye Mudiyanselage Dingiri Banda of Dedunupitiya, in the Palle-

palata of TumpaneDefendant. NOTICE is hereby given that on Thursday, Friday, Saturday, and Monday, April 19, 20, 21, and 23, 1917, respectively, will be sold by public auction at the respective premises the right, title, and interest of the said defendant in the following provide the measure of the same of in the following property, for the recovery of the sum of Rs. 755, with legal interest on Rs. 670 from December 7, 1916, till payment in full and poundage, viz. :--

On Thursday, April 19, 1917, at 11 A.M.

1. Morakaduwehena, 2 paddy pelas in extent, situate at Dedunupitiya in the Pallepalata korale of Tumpane; bounded on the east by Palagala, south by Lekam's chena, west by galbemma, and north by Narangahamulahena.

B3

On Thursday, April 19, 1917, at 12 NOON.

2. Morakaduwepolkotuwehena, 1 paddy pela in extent, situate at Dedunupitiya aforesaid; and bounded on the east by Palagala, south by Lekam's chena, west by galbemma, and north by Deniyekanate Punchirala's chena.

On Thursday, April 19, 1917, at 1 P.M.

3. Kudugalewatta, 4 paddy lahas in extent, situate at Dedunupitiya aforesaid; and bounded on the east by Tennakon's garden and Godakumbura, south and west by stone fence, and on the north by the stone fence separating this from Crown lane.

On Thursday, April 19, 1917, at 2 P.M.

4. Pillagawahena, 8 paddy lahas in extent, situate at Dedunupitiya foresaid; and bounded on the east by Tennakon's chena, south by ella of the field. west by Pallepitiyahena, north by Palagala of Kadiganugehena.

On Thursday, April 19, 1917, at 3 P.M.

5. Bogahamulytennewatta, 12 paddy lahas in extent, situate at Dedunupitiya aforesaid; and bounded on the east by Deniyekan itehene, south by high road, west by garden of Dedunupitiye Lekam, and north by stone fence.

On Thursday, April 19, 1917, at 4 P.M.

6. The eastern half part, 4 paddy lahas in extent, of Bogahamuletenneki mbura of 8 paddy lahas in the whole, situate at Dedunupitiya aforesaid; the said eastern half part being bounded on the east by endaru fence of Kudugalewatta, south by Polbemma, west by remaining portion belonging to Senewiratne Banda, and north by high road.

On Thursday, April 19, 1917, at 5 P.M.

7. Narangahamulahena, 3 paddy lahas in extent. situate at Dedunupitiya aforesaid; and bounded on the east by Hittigemudiyanselagehena, south by Polkotuwegehena, west and north by Lekam's chena.

On Friday, April 20, 1917, at 12 NOON.

8. Hiritalehena, 2 paddy pelas in extent, situate at Dedunupitiya aforesaid; and bounded on the east by stone fence of Dingiri Banda's chena and Mala-ela, south by ella of Galahitiyawekumbura belonging to Ukku Banda, west by land belonging to Aiyappa and Ukku, north by Morakaduwemahagala, kon tree, damunu tree, stone fence at foot of tamarind tree, and stone fence of Mudiyanse's chena.

On Friday, April 20, 1917. at 1 P.M.

9. Wara-amunemorakaduwehena, 6 paddy kurunies in extent, situate at Dedunupitiya aforesaid; and bounded on the east by Wara-amunemorakaduwehena, south by Tennakongewatta, wes by stream, and north by high road.

On Friday, April 20, 1917, at 2 P.M.

10. Wara-amunemorakaduwehena, 6 paddy kurunies in extent, situate at Dedunupitiya aforesaid; and bounded on the east by high road, south by stone fence of Abdu's garden, west by stone fence of field, and north by stone.

On Friday, April 20, 1917, at 3 P.M.

11. Mahenepolkotuwehena, 1 paddy pela in extent, situate at Dedunupitiya aforesaid ; and bounded on the east by Palagala, south by ditch of Kadigamugehena, west by galbemma, and north by Mudiyanse's chena.

On Friday, April 20, 1917, at 4 P.M.

12. The eastern three-fourth parts, about 12 paddy lahas in extent, of Dawakehena of 15 lahas in the whole, situate at Dedunupitiya aforesaid; the said eastern threefourth parts being bounded on the east by Kadigamugehena, south by Ketakelewatta and field, west by remaining portion belonging to Ukku Amma, north by stone fence of Polkotuwa.

On Friday, April 20, 1917, at 5 P.M.

13. Morakaduwehena, 12 paddy lahas in extent, situate at Dedunupitiya afore aid; and bounded on the east by Simon Appu's (renter) chena, outh by stone fence, west by Pallegederahena, and north by Palagala.

On Saturday, April 21, 1917, at 12 NOON.

14. Panwattehena, 1 paddy pela in exten⁺, situate at Dedunupitiya aforesaid; and bounded on the east by Udagamagewatta, south by Walpalawa, west by stone fence of Kirihonda's garden, and north by Udagamadeniya.

On Saturday, April 21, 1917, at 1 P.M.

1⁵. Deniyehena, 4 paddy lahas in extent. situate at Dedunupitiya aforesaid; and bounded on the east by Dahanekgewatta or aramba, south by Gansabhawa road, west and north by Deniyehena.

On Saturday, April 21, 1917, at 2 P.M.

16. Wadekumbura, 5 paddy lahas in extent, situate at Dedunupitiya aforesaid; and bounded on the east by the imaniyara of Bakmeeyekumbura, south by ela, west by imaniyara of Wadekumbura, and north by imaniyara of Bakmeeyekumbura.

On Saturday, April 21, 1917, at 3 P.M.

17. Muruddeniyehena, 1 paddy pela in extent, situate at Dedunupitiya aforesaid; and bounded on the east by Arachchi's chena, south by the fence on summit, west by Lekam's chena, and north by cla.

On Saturday, April 21, 1917, at 4 P.M.

18. Bomaluwehena, 4 paddy lahas in extent, situate at Dedunupitiya aforesaid; and bounded on the east by Meddegamagehena, south by high road, west and north by Pansalehena.

On Saturday, April 21, 1917, at 5 P.M.

19. The eastern $\frac{3}{4}$ parts, 15 paddy lahas in extent, of Pallepitiyewatta of 2 paddy pelas in the whole, situate at Dedunupitiya aforesaid; the said eastern $\frac{3}{4}$ parts being bounded on the east by fence of Hitigemudiyanselagewatta, south by Herathgewatta, west by remaining portion belonging to Ukku Amma, and north by ela.

On Monday, April 23, 1917, at 12 NOON.

20. Wandurukotuwehena, 2 paddy pelas in extent, situate at Dedunupitiya aforesaid; bounded on the east by Kirihonda's garden, south by Nugagahamula-aramba, west by Kiri Banda's chena, and north by Palagala.

On Monday, April 23, 1917, at 1 P.M.

21. Middle $\frac{1}{3}$, about 7 paddy lahas in extent, of Udagederaparanawatta of 2 paddy pelas in the whole, situate at Dedunupitiya aforesaid; the said $\frac{1}{3}$ portion being bounded on the east by portion belonging to Deniyekanate Punchirala, south by Pansalewatta, west by portion belonging to Herat Mudiyanselago Punchi Appuhamy, north by Hitigemudiyanselagederawatta.

On Monday, April 23, 1917, at 2 P.M.

22. Hiritalewatta of 5 paddy lahas in extent, situate at Dedunupitiya aforesaid; and bounded on the east by galbemma, south by stone fence, west by Tennakonge-watta, and north by galbemma.

On Monday, April 23, 1917, at 3 P.M.

23. Pihillagawahena, I paddy pela in extent, situate at Dedunupitiya aforesaid; and bounded on the east by Palagala, south by ela of Pihillagawahena, west by a road, and north by fence of Tennakongehena.

On Monday, April 23, 1917, at 4 P.M.

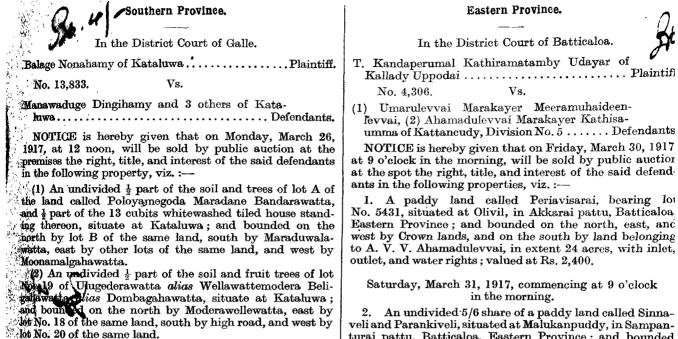
24. Kandehena, 2 paddy pelas in extent, situate at Dedunupitiya aforesaid; and bounded on the east by Kirihonda's garden, south by Nugagahamula-aramba, west by Kiri Banda's chena, and north by Palagala.

On Monday, April 23, 1917, at 5 P.M.

25. Muttettuwekumbura, 16 paddy lahas in extent, situate at Dedunupitiya aforesaid : and bounded on the east by limitary dam of Hitigemudiyanselagekumbura, south by ela, west by limitary dam of Deniyekanate Punchirala's field, and north by limitary dam of Pansalekumbura.

The sale of the above-mentioned property is subject to mortgage bond No. 924 dated October 14, 1916.

Fiscal's Office,	A. V. WOUTERSZ,
Kandy, February 27, 1917.	Deputy Fiscal.
	, 1



Amount of writ Rs. 340.59 and poundage (excluding appeal costs).

Fiscal's Office, J. A. LOURENSZ, Galle, February 22, 1917. Deputy Fiscal. 345 (**b**). the District Court of Matara. Henry Carver Gooneratne, President, Matara Plaintiff. No. 7,176. Vs.

Karolis Peter Kodippily of Pamburana Defendant.

NOTICE is hereby given that on Saturday, March 17, 1917, at 4 o'clock in the afternoon, will be sold by public auction at the premises the right, title, and interest of the said defendant in the following mortgaged property for the recovery of Rs. 461 73, with legal interest on the aggregate amount Rs. 1,926 . 73 from June 30, 1916, till payment, and Fiscal's charges, viz. :-

All the fruit trees and soil of the land called Mukadangewettekebella, in extent about 1 rood, the tiled house of 13 cubits and the kitchen standing thereon, at Pamburana, in the Matara District; and bounded on the north by high road, east by Wijenaike Arachchipatabendigewatta, south and west by portion of this Mukadangewatta; valued at Rs. 2,500.

Deputy Fiscal's Office, C. W. K. JAYEWARDANA, Marara, February 20, 1917. Deputy Fiscal. A Se District Court of Galle.

K. S. P. S. Kadireson Chetty Plaintiff

No. 13,747.

Vs.

NOTICE is hereby given that on Friday, March 23, 1917, \$\$ 2 o'clock in the afternoon, will be sold by public auction at the premises the right, title, and interest of the said defendant in the following property for the recovery of Rs. 395 81, viz. :---

At Tangalla.

The house and garden in which Mr. T. Y. Doole is residing, and bounded on the north by Moor lane, on the east by house in which Mohammadu resides, on the south by Dawugeweta alias siyambala tree, on the west by house in which Pooma resides.

J. E. SENANAYAKA, Deputy Fiscal's Office, Tangalla, February 22, 1917. Deputy Fiscal. . Plaintif

NOTICE is hereby given that on Friday, March 30, 1917 at 9 o'clock in the morning, will be sold by public auction at the spot the right, title, and interest of the said defend

No. 5431, situated at Olivil, in Akkarai pattu, Batticaloa Eastern Province; and bounded on the north, east, and west by Crown lands, and on the south by land belonging to A. V. V. Ahamadulevvai, in extent 24 acres, with inlet,

veli and Parankiveli, situated at Malukanpuddy, in Sampanturai pattu, Batticaloa, Eastern Province; and bounded on the east and north-east by land bearing lot No. 51858, south-east by water-course belonging to Ottayamadu, south-west by water-course belonging to Ottayamadu and land bearing lot No. 56,720, and north-west by land bearing lot No. 56721, in extent about 13 acres 2 roods. with all its rights, valued at Rs. 1,650.

3. An undivided 5/12 shares of a paddy land called Palaththadiveli, situated at Thorganvaddaicandam, in Sampanturai pattu; and bounded on the north-east by road, south-east by Pattamputty-aru, south-west by lot bearing No. 56717; and on all other sides by Crown chena land!; in extent about 44 acres, with all its rights, valued at Rs. 850.

4. An undivided 5/12 shares of a paddy land called Palaththadipoomi, situated at Periavelikandam, in Sampanturaipattu; and bounded on the north by Kurunatehanji-aru, south and east by Pattamputty-aru, and on the west by road; in extent 12 acres 2 roods and 36 perches, with all its rights, valued at Rs. 250.

5. An undivided $\frac{1}{4}$ share of a paddy land called Pallathu-5. An undivided f share of a patty land called ranatinu-vayal, now called Vannanvayal, included in Puthuveli, situated at Malukanpuddy, in Sampanturai pattu; and bounded on the north by Vedducadu, south by Salampai Munmaryvarampu, east by forest, and on the west by Kurukkuvayalvarampu; in extent 5 acres and 34 perches, with all its rights, valued at Rs. 150.

6. An undivided $\frac{1}{2}$ share of a paddy land called Avakkanveli, forming as one block comprising lots 487, 488, 489, 490, 494, 495, 496, and 497, situated at Malukanpuddykandam, in Sampanturai pattu; and bounded on the north kandam, in Sampantural pattu; and bounded on the north by land presently belonging to the 1st defendant and others, south by land belonging to Umarulevvaipody Udayar, east by Puthuveli belonging to A. M. Sinnalevvai Mara-kayer, and on the west by Pallaveli; in extent 38 acres, with all its rights, valued at Rs. 1,850.

7. An undivided ½ share of a paddy land called Olli-ilavisam, situated at Malucanpuddy, in Sampanturai pattu; and bounded on the north by Ollimaduveli belonging to Hachumuhamadu Alim and others, south by Ottaya-madu-aru, east by Kudappalliveli, and on the west by land belonging to Samy; in extent 4 acres, with all its rights, valued at Rs. 200.

Wednesday, April 4, 1917, commencing at 9 o'clock in the morning.

An undivided ²/₃ share of the northern portion of a 8 coconut estate forming the Periathennamtotam, situated at Thalancuda, in Manmunai pattu, Batticaloa, Eastern Province; and bounded on the north by land called Sinnathennamtotam belonging to E. M. Fakeer Mohaideenlebbe and garden belonging to S. M. Ahamadu Muhaideen, south by the middle share of land said to have belonged to E. M. Ahamadulevvai Marakayer, east by road, and on the west by Kampilian pond; in extent from north to south on the

eastern side 87 fathoms, in the middle 66 fathoms, on the western side 22 fathoms, east to west on the northern side 216 fathoms, and on the southern side 237 fathoms, with all coconut plantations, produce, and all other rights, valued at Rs. 7,000.

9. An undivided $\frac{2}{3}$ shares of a garden called Periakanthaddivalavu, consisting of Sinnapalliadivalavu, its piece Veemappillaivalavu and Thulukkanthiddivalavu and forming one land, situated at Division No. 5 in Kattancudyiruppu, in Manmunai pattu; and bounded on the north by the garden of Sinnalevvai Marakayer and others, south by the garden of Muhaideenvavapody and others, east by the garden of Avakkerlevvai and others, and on the west by the lakeshore; in extent from north to south on the eastern side $27\frac{1}{2}$ fathoms, and on the western side $26\frac{1}{2}$ fathoms, on the southern side 34 fathoms, with all its produce and other rights, valued at Rs. 1,500.

10. An undivided $\frac{2}{3}$ shares of a garden called Puthukiddankyvalavu, comprising two pieces and forming as one, situated at division No. 5 of Kattaneudyiruppu; and bounded on the north by Cross road, east by lane, south by the garden of K. S. Ahamadulevvai and others, and on the west by road; in extent from north to south 8 fathonss and from east to west 16 fathoms, with all produce and its rights of the godown within, and other rights, valued at Rs. 1,500.

11. An undivided 5/6 shares of a land called Sinnathoddam or Pokkantivu, consisting of two lots Nos. 9845 and 9846 and forming as one, situated at Ollikulam, in Manmunai pattu; and bounded on the north and east by the coconut estate belonging to A. Pakeertamby and others, south by the coconut estate of M. Umarulevvai and others, and on the west by Chembavannycholaitotam belonging to S. M. Ahamadu Muhaideen and garden of others, in extent about 10 acres, with coconut plantations, bungalow, well, produce, and all other rights, valued at Rs. 1,500.

Judgment Rs. 12,679.80, with interest on Rs. 12,200 at 9 per cent. per annum from July 4, 1916, till payment.

Fiscal's Office, S. O. CANAGABATNAM, Batticaloa, February 20, 1917. Deputy Fiscal.

North-Western Province.

In the District Court of Kurunegala. (1) Jayamaha Patirennehelage Ran Menika, (2) ditto Ukku Banda, both of Viharegama, in Dambadeni Udukaha korale Plaintiffs.

No. 4,076.

Herat Samarakoon Mudianselage Mudianse, Coroner of Kalalpitiya, in Dambadeni Udukaha korale east Defendant.

Vя.

NOTICE is hereby given that on Saturday, March 24, 1917, commencing at 1 o'clock in the afternoon, will be sold by public auction at the premises the right, title, and interest of the said defendant in the following property, viz. :--

1. An undivided $\frac{1}{4}$ share of Hitinawatta *aliae* Siyambalagahamulawatta and its adjoining land purchased by defendant from Unga, in extent 5 lahas kurakkan; bounded on the east by field of Unga, west by field, south also by field, and on the north by Radagewatta.

2. Andiyahitiyawatta and its adjoining Gamaralagewatta, in extent 2 seers kurakkan; and bounded on the east by lands belonging to Mudalihamy and others, south by land belonging to Dingiri Appu, west by Koswetiya, and on the north by Radagewatta.

3. An undivided ½ share of Galagawakumbura, in extent 2 pelas of paddy; and bounded east by Wewliyadda, west by Kumbukkumbura and Bada Kawralage field, south by land belonging to Christian Appu, north by Siyambalagahamulawatta.

4. Beliakulekumbura, in extent 1 pela paddy; bounded on the west, north, and south by Welikumbura, and on the east by Millagahapela. 5. Thalgahagodella *alias* Elhenkanatta, in extent 3 lahas kurakkan sowing; and bounded on the east by Mala-ela, south by Millagahamulahena and Halgahamulahena, north by Kajugahamulahena, and on the west by ela.

6. An undivided $\frac{1}{2}$ share of Deliyaddakumbura, in extent 16 lahas; bounded on the east by Pahaladeliyadda, west by Udahadeliyadda, south by ela, and north by pillewa; all situate at Kalalpitiya.

7. Kongahamula *alias* Gallendawatta, in extent 15 lahas; bounded on the east by Mahamillagaha and wire fence, south by land belonging to Dingiri Banda, Arachehi, and others, west by Batalawattamukalama belonging to Mr. Goonetileke, and north by wire fence and lands belonging to Wahumpuraya; situate at Nugawela.

Amount to be levied Rs. 848.17, with further interest on the aggregate amount at 9 per cent. per annum from December 26, 1916, till payment in full.

Fiscal's Office, Kurunegala, February 27, 1911	
	· ···
In the District Court of Kuna Mana Peyna Reena Muttu H	of Kurunegata
Kuna Mana Peyna Roena Muttu H his attorney Moona Ramen Ch gala	amen Chothenye acty of Kurno - Plaintiff.

No. 5,544.

(1) R. H. Canagasaby, (2) Hugh Jayawiekrama, both of Kurunegala Defendants.

Vs.

NOTICE is hereby given that on Wednesday, March 28, 1917, at 1 o'clock in the afternoon, will be sold by public auction at the premises the right, title, and interest of the said defendants in the following property, y_{12} , \rightarrow

Kolongasyayewatta, containing in extent 40 acres including the field of about 5 peles of paddy sowing extent; and bounded on the east by Galwal-kumbura and Gurunnehelayewela, Tikiri Banda's garden. Kiri Banda Vidane's field, and Ranmenika's field, on the south by the limit of the field of Kiri Banda, by the fence of Diggalawatta belonging to the surveyor, and the mange tree which stands on Marakkayagewatta, on the west by the limit of the chena of Ukku Banda, Indidalupotekumbura, by the limit of the chena of Ukku Banda, Indidalupotekumbura, by the limit of the garden of Punchirala, and north by Weehenekumbura and Dalupotekumbura, and the garden belonging to the same boundary; with all the plantations and the buildings standing thereon, situate at Atalle, in Ihala Wisideke korale.

Amount to be recovered Rs. $1,289 \cdot 77$, with interest on Rs. 1,000, at 6¹/₂ per cent. per annum from March 22, 1915, till April 20, 1915, and thereafter on the aggregate amount at 9 per cent. per annum till payment in full.

Fiscal's Office, S. D. SAMARASINHA, Kurunegala, February 23, 1917. Deputy Fiscal.

1	
	In the District Court of Kurunegala.
l	In the District Court of Kuruneg da. Bandarapolagedera Ahamadu Lebbelage Habiy
1	Lebbe of Mayiwela Plaintiff.

No. 5,976.

 Omaru Kandulage Aisamma, (2) Adampillage Hamidu, (3) Rahamathumma, (4) ditto Hadjiumma, (5) ditto Isubu, (6) ditto Sainuth Umma, all by their guardian ad litem the 1st defendant, of Mayiwela, in Ihala Otota korale Defendants.

Vs.

NOTICE is hereby given that on Monday, April 16, 1917, at 1 o'clock in the afternoon, will be sold by public auction at the premises the right, title, and interest of the said defendants in the following property mortgaged by bond No. 26,367, dated November 27, 1908, No. 27,751, dated September 29, 1909, and No. 10,421, dated November 14, 1909, and attested by A. M. Abeyesekere, Notary Public.

1. An undivided half share Gongawalagedarawatta alias Hitinagedarawatta of 1 laha kurakkan sowing extent, situate at Mayiwela; and bounded on the east by the fence of the garden of Nayinda Udayare, on the south by the fence

174

of Kongahamulawatta, on the west by the fence of the garden of Casim Arachchi, and on the north by the fence of the garden of Udachi Pulle.

2. Ambagahamulawatta of l laha kurakkan sowing extent, situate at Mayiwela; and bounded on the east by the ditch of Talangomuwewatta, on the south by the fence of the garden of Uduman, on the west by the fence of the garden of Casi Lebbe, and on the north by the fence of the garden of Wapu Lebbe.

3. Durayinnewatta of 3 kurunies kurakkan sowing extent, situate at Mayiwela; and bounded on the east by Velroda, on the south by karanda tree on the pillewa of Hewenewela, on the west by the ditch, and on the north by the ditch of the garden of Palliyadde Vidane.

Amount to be levied Rs. 991.35, with interest on Rs. 788.60 at 9 per cent. per annum from March 29, 1916, till payment in full.

Fiscal's Office, S. D. SAMARASINHA, Kurunegala, February 27, 1917. Deputy Fiscal.

The District Court of Colombo.

V. R. M. Ramasami Chetty of Sea street, Colombo. Plaintiff. No. 38,657. Vs.

Peena Muna Sinna Tamby of No. 3, Bankshall

street, Colombo Defendant.

NOTICE is hereby given that on Saturday, March 31, 1917, commencing at 10 o'clock in the morning, will be sold by public auction at the premises the right, title, and interest of the said defendant in the following property, viz :--

(1) All that allotment of land called and known as Dummaldeniyawatta, situate at Dambagahagedera, in Katugampola Medapattu korale west, in Katugampola hatpattu; and bounded on the north by lot 12 ir P. P. 333, lot 19Y in P. P. 331, and T. Ps. 274,134 and 184,791, on the east by T. P. 184,791 and lot $15\frac{1}{2}$ in P. P. 333, on the south by T. P. 184,791 and lot $15\frac{1}{2}$ in P. P. 333, and on the west by lot 4 in P. P. 333, 29 acres 3 roods and 24 perches.

(2) Six acres towards the north of that undivided half shares of all that allotment of land called and known as Wekumburehenyaya, situated at Dambagahagedera aforesaid; and bounded on the north by Sinnatamby Mudalali's land, on the east by menunpara, on the south by cart road and by the garden of Punchappuhamy, and on the west by Wekumbura.

(3) An undivided one-fourth share of all that allotment of land called and known as Wekumburehenyaya, situated at Dambagahagedera aforesaid; and bounded on the north by the lands of Sinnatamby, Punchappuhamy, and Punchirala Arachchi, on the east by menunpara, on the south by a former cart road and by Punchappuhamy's garden, and on the west by the village limit of the village Hungawa; and containing in extent 8 lahas kurakkan sowing.

(4) All that allotment of land called and known as Migahamulawatta, situated at Elabodagama, in Medapattu korale west aforesaid; and bounded on the north by a road and lot 44 in P. P. 311, on the east by T.Ps. 264,958 and 147,309, on the south by lots 27A and 23D in P. P. 311, and on the west by lot 23D in P. P. 311; and containing in extent 1 acre.

(5) All that allotment of land called and known as Polgahamulahena, situated at Elabodagama aforesaid; and bounded on the north by Yakdessapitiya, Agarahenyaya, and Nugagahawellakanatta of Kaluhami and Dangahakumbura of Kaurala and Bandappu, on the east by land described in plan No. 147,296, and on the west by reservation for a road, south by menunpara; and containing in extent 1 acre 3 roods and 33 perches.

(6) All that allotments of land called and known as Yakdessapitiyalandehenyaya, situated at Elabodagama aforesaid; and bounded on the north by the land described in plan No. 147,309 and Dangahakumbura claimed by Kaurala and Pandappu, on the east by Weralukumbura claimed by Pitche Tamby and Habbekumbura claimed by M. Assen Lebbe, on the south by Higgahamulawatta and Yakdessapitiyelandahenyaya claimed by Ibura Lebbe, and on the west by lands described in plans Nos. 147,296 and 147,309.

(7) All that allotment of land called and known as Kongoda estate, situate at Kongoda, in Katugampola Medapattu korale aforesaid; and bounded on the east by the land of Menikrala, on the west by the line fence and ditch of the land of Punchirala Lekama and others, on the north by the live fence and ditch of the lands of Pelis Appu, Davith Appu, Rankiraheneya, and others, and on the south by Horakotuwewatta of Thana Chena Nayana Mellay, by Pansalewatta, and by fields of the said obligors; and containing in extent 35 acres more or less.

(8) All that allotment of land called and known as Gonnegahamullewatta and Milagahamulawatta, situated at Elabodagama aforesaid; and bounded on the north by lots 62G and 61Y in P. P. 311, on the east by lots 62Z, 62A, 46, 62AD, and 62AC in P. P. 311, on the south by lot 46 in P. P. 311, and on the west by lots 46E, 62O, 62M, and 62G in P. P. 311; and containing in extent 3 acres 3 roods and 9 perches.

(9) The old plantations standing on the aforesaid land, called Gonnegahamulawatta and Milagahamulawatta, situated at Elabodagama aforesaid, of about 80 bearing coconut trees about 40 years old, and the buildings (boutiques) standing thereon, which said portion has been freed from any taxation by the Crown; and which is bounded on the east by high road, on the south by live fence of the lands of Menik Ettena Thennuwara and others, on the west by the live fence of the lands of Appusingho, Ukku Banda, and others, and on the north by the live fence of the lands of Babbi Natchire, Dingi Nachchire, and others; and containing in extent about 21 acres.

(10) All that allotment of land called and known as Udukayamullahena *alias* Udukayamullawatta, situated at Elabodagama aforesaid; and bounded on the north by T. Ps. 274,395, 273,673, and 274,855, and lot 33A in P.P. 321, on the east by T. P. 270,851, on the south by lots 50F, 54, and 55G in P. P. 311, and T.P. 270,269, and on the west by lot 60 in P. P. 311, and lots 33C and 33D in P.P. 321; and containing in extent 9 acres 3 roods and 23 perches.

(11) An allotment of land called Siyambalagaha, Kenulawa, Siyambalagahakumburawatta, &c., in Werahera village in Medapattu korale west of Katugampola hatpattu, Kurunegala District aforesaid; bounded as follows:—North by lot 3A in P. P. 310, east by lots 3C, 1A, and 1C in P. P. 310, south by lots 14D in P. P. 311, and west by lots 14 and 3A in P. P. 310; containing in extent 5 acres 3 roods and 27 $\frac{1}{2}$ perches.

(12) Undivided one-fourth part or share, together with the buildings, plantations, and trees thereupon and out of the land called Goda-amunehenyaya, situated in the village Werehera aforesaid; and bounded on the north by Dambulla. and by the land of Wadabolle Unanse, on the east by Yakdessapitiyagala, south by the limit of Werehera village, and west by the oya called Puswekurunda; containing about 5 beras of kurakkan sowing extent (exclusive of the undivided half share towards the west of the extent of 1 laha of kurakkan sowing).

(13) Undivided one-half part or share of and in all that allotment of land marked letter B, with the buildings, plantations, and trees thereon, Goda-amunehenyaya, situated at Werehera aforesaid; and bounded on the north by the land of Adikarimudianselage Hithamy, east by the allotment of land marked C allotted to me, the said Davit Fernando, and allotted, on the south by the land of Ena Peena Sinna Tamby, and the land Yakdessapitiya belonging to the Crown, and west by another portion of an allotment of land marked A, of the same land allotted to Hetuhamy; containing in extent 6 acres and 32 perches.

Amount to be levied, Rs. 2,250, with interest on Rs. 2,000 at 9 per cent.⁴ per annum from June 8, 1914, till payment in full and costs. The above lands are under seizure, under D. C., Colombo, writs Nos. 38,656, 41,866, and D. C., Kurunegala writ No. 5,970.

Fiscal's Office.			S.	\mathbf{D}_{ϵ}	SAMARASINHA,
Kurunegala, February 2	7,	1917.			Deputy Fiscal.
U	-				B A

В4

Province of Sabaragamuwa.

In the District Court of Ratnapura. Wakkumburage Ratranhamy of Amuwala Plaintiff. No. 1,863. Vs. Ismail Lebbe Marikar of Kalutara, now of Ratnapura, administrator of the estate of the deceased, Siddi Lebbe Marikar Mohammadu Lebbe

Sada Lebbe Marikar Mohammadu Lebbe Marikar Defendant. And

Mamale Marikar Junaidu Marikar, (2) Mammale Marikar Rahian Umma, both are minors, by their guardian ad litem Pathumma Umma of Dinagoda in BeruwalaSubstituted defendants. NOTICE is hereby given that on March 28, 1917, at 11 c'clock in the forenoon, will be sold by public auction

at the premises the following property, specially mortgaged and decreed to be sold by the decree entered in the above case for the recovery of the sum of $Rs. 997 \cdot 18$, with interest on Rs. $831 \cdot 93$ at 9 per cent. per annum from January 31, 1912, till payment in full and poundage :---

I. A portion of Kapugeirawalla; bounded on the north by high road, east by a portion of this land sold to Rasa Marikar, south by the road leading to Warakapola, west by a portion of this land sold to Ukwattehunuge Johanis Fernando and others; containing within the boundaries about 40 yards in length, which lies in the centre of two high roads, $16\frac{1}{2}$ yards in length to the eastern side from the wall of the house belonging to Awanna Sinnatamby Mudalali, and 27 yards in breadth from northern to the southern boundary of it, situate at Ratnapura.

Fiscal's Office, R. E. D. ABEYARATNA, Ratnapura, February 26, 1917. Deputy Fiscal.

BY virtue of a Mandate to me directed by the Hon. the Supreme Court of the Island of Ceylon, I do hereby proclaim that a Criminal Session of the said Court for the District of Ratnapura will be holden at the Court-house at Colombo, on Tuesday, March 20, 1917, at 11 o'clock of the morning of the said day.

And I do hereby require and inform all persons concerned therein to attend at the time and place above mentioned, and not to depart without leave asked and granted.

Fiscal's Office, Ratnapura, February 23, 1917. B. CONSTANTINE, Fiscal.

H. M. BICHARDS, ACTING GOVERNMENT PBINTEB, COLOMBO, CEYLON.