



Published by Authority.

6,957 -- FRIDAY, 1918. JULY 19, No.

II.—Legal. Part

Separate paging is given to each Part in order that it may be filed separately.

	PAGE		PAGE		PAGE
Draft Ordinances	421	Notices from District and Courts Notices in Insolvency Cases Notices of Fiscals' Sales	Minor 423 424	Notices in Testamentary Actions Lists of Jurors and Assessors Supreme Court Registry Notices Council of Legal Education Notices	436

RI

DRAFT ORDINANCES.

MINUTE.

The following Draft of a proposed Ordinance is published for general information :--

> An Ordinance to amend "The Petroleum Ordinances, 1887 and 1893."

Preamble.

Short title and commencement.

Addition of new section to section 19 of the principal Ordinances.

HEREAS it is necessary to amend "The Petroleum Ordinances, 1887 and 1893" (hereinafter referred to as the "principal Ordinances"): Be it therefore enacted by the Governor of Ceylon, by and with the advice and consent of the Legislative Council thereof, as follows :

1 This Ordinance may be cited as "The Petroleum (Amendment) Ordinance, No. of 1918," and shall come into operation on such date as the Governor shall, by Proclamation in the "Government Gazette," appoint.

2 The following section shall be added immediately after section 19 of the principal Ordinances, and shall be numbered 19 (1) :

(1) The Governor in Executive Council may from 19. time to time make rules regarding the licensing of carts for the conveyance of petroleum. Such rules may provide for the following, among other matters :

(a) The fee to be charged for the license;

(b) The maximum quantity of petroleum which may be carried in a licensed cart ;

(c) The conditions which may be inserted in the license;

(d) The time during which the license is to continue in force; and

(e) The renewal of the license.

Section to validate previous acts under the principal Ordinances. 8 Upon the coming into operation of this Ordinance, it shall be deemed to have come into operation as on the date of the principal Ordinances to the intent that any rules heretofore made or purported to have been made under the provisions of the principal Ordinances shall be valid and operative, as if they had been made under the provisions of the principal Ordinances as amended by this Ordinance.

By His Excellency's command,

Colonial Secretary's Office, A. S. PAGDEN, Colombo, July 5, 1918. Acting Colonial Secretary.

Statement of Objects and Reasons.

SECTION 19 of the principal Ordinances authorizes any person who is licensed to keep petroleum to hawk such petroleum, provided that the quantity conveyed at one time in any one carriage does not exceed twenty-four gallons, except when conveyed in a cart specially constructed for that purpose, which has been licensed by the local authority for the conveyance of petroleum. It is desirable that the Governor in Executive Council should have power to regulate these licenses. Section 2 of this Ordinance is intended to accomplish this.

2. Section 3 is intended to validate the charge of a fee of Rs. 25 which has been hitherto levied for the licensing of such carts, and also to validate a rule made in 1900 dealing with such licenses.

Attorney-General's Chambers, Colombo, June 21, 1918. G. S. SCHNEIDER, Acting Attorney-General.

MINUTE.

The following Draft of a proposed Ordinance is published for general information :---

An Ordinance to amend "The Appeals (Privy Council) Ordinance, 1909."

Preamble.

Short title and commencement.

Addition of sub-section to section 8 of the principal Ordinance. WHEREAS it is expedient to amend "The Appeals (Privy Council) Ordinance, 1909 "(hereinafter referred to as the "principal Ordinance"): Be it therefore enacted by the Governor of Ceylon, by and with the advice and consent of the Legislative Council thereof, as follows:

1 This Ordinance may be cited as "The Appeals (Privy Council) (Amendment) Ordinance, No. of 1918," and shall come into operation on such date as the Governor shall, by Proclamation in the "Government Gazette," appoint.

2 The following sub-section shall be added to section 8 of the principal Ordinance, the first part thereof being numbered accordingly:

(2) The provisions of rules 21 and 25, as amended by the Order of His Majesty the King in Council dated at the Court at Buckingham Palace, the 22nd day of March, 1918, shall apply retrospectively to all appellants who have given notice of their intention to apply for conditional leave to appeal up to the date on which the Order aforesaid shall take effect in the Colony.

By His Excellency's command,

Colonial Secretary's Office, Colombo, July 8, 1918. Acting Colonial Secretary.

Statement of Objects and Reasons.

By Order of His Majesty in Council dated March 22, 1918, which was published in the *Government Gazette* No. 6,950 of June 21, 1918, Rules 21 and 25, *inter alia*, of the Rules in Schedule I. of the principal Ordinance were amended with the view of expediting the disposal of appeals to the Privy Council. The object of this amendment, which is brought forward at the suggestion of the Chief Justice, is to give retrospective effect to the provisions in Rules 21 and 25 with a view to preventing delay regarding any pending appeals.

Attorney-General's Chambers, Colombo, June 26, 1918. G. S. SCHNEIDER, Acting Attorney-General.

NOTICES OF INSOLVENCY.

the District Court of Colombo.

in the matter of the insolvency of Wahalatantrigey Don Henry of Grandpass.

NOTICE is hereby given that shadebing of the creditors of the above-named insolver will take place at the sitting of this court on July 30, 1918, for proof of the claim of M. Piyadasa.

By order of court, E. W. DE FALDANO, Colombo, July 10, 1918. for Secretary.

In the District Court of Colombo.

No. 2,837. In the matter of the insolvency of Veena Ramiah Nadan of Dematagoda, Colombo.

NOTICE is hereby given that a meeting of the creditors of the above-named insolvent will take place at the sitting of this court on August 21, 1918, for the grant of a certificate of conformity to the insolvent.

By order of court, V. R. MOLDRICH, Colombo, June 29, 1918. Secretary.

In the District Court of Colombo.

No. 2,887. In the matter of the insolvency of Evelyn-Valentine Goonetilleke of Mahawatta road, Grandpass, Colombo.

NOTICE is hereby given that a meeting of the creditors of the above-named insolvent will take place at the sitting of this court, on August 20, 1918, for the grant of a certifieate of conformity to the insolvent.

By order of court, V. R. MoldRich, Colombo, July 9, 1918. Secretary.

In the District Court of Colombo.

No. 2,899. In the matter of the insolvency of Bellana Mestrige Paulus.

NOTICE is hereby given that a meeting of the creditors of the above-named insolvent will take place at the sitting of this court on July 30, 1918, for the grant of a certificate of conformity to the insolvent.

By order of court, V. R. MOLDRICH, Colombo, July 2, 1918. Secretary.

In the District Court of Colombo.

No. 2,907. In the matter of the insolvency of Appavoo Palani Pillai of Dematagoda in Colombo.

NOTICE is hereby given that a meeting of the creditors of the above-named insolvent will take place at the sitting of this court on July 30, 1918, for the grant of a certificate of conformity to the insolvent.

By order of court, V. R. MOLDRICH, Colombo, July 9, 1918. Secretary.

In the District Court of Colombo.

No. 2,913. In the matter of the insolvency of Peena Pana Pitchandia Pillai and Peena Pana Palaníappa Pillai, carrying on business at No. 80, St. John's road, Colombo.

WHEREAS the above-named Peena Pana Pitchandia Pillai and Peena Pana Palaniappa Pillai have filed a declaration of insolvency, and a petition for the sequestration of their estate has also been filed by S. M. P. L. Somasundram Chetty under the Ordinance No. 7 of 1853: Notice is hereby given that the said court has adjudged the said Peena Pana Pitchandia Pillai and Peena Pana Palaniappa Pillai insolvents accordingly, and that two public sittings of the court, to wit, on August 13, 1918, and on August 27, 1918, will take place for the said insolvents to surrender and conform to, agreeably to the provisions of the said Ordinance, and for the taking of the other steps set forth in the said Ordinance, of which creditors are hereby required to take notice.

By order of court, V. R. MOLDRICH, Colombo, June 29, 1918. Secretary.

In the District Court of Colombo.

No. 2,914. In the matter of the insolvency of John Katheyzer of No. 4, Main street.

WHEREAS John Katheyzer of Barber street, in Colombo, has filed a declaration of insolvency, and a petition for the sequestration of his estate has also been filed by Simon Anthony Fernando under the Ordinance No. 7 of 1853: Notice is hereby given that the said court has adjudged the said John Katheyzer of Barber street, in Colombo, insolvent accordingly, and that two public sittings of the court, to wit, on August 13, 1918, and on August 27, 1918, will take place for the said insolvent to surrender and conform to, agreeably to the provisions of the said Ordinance, and for the taking of the other steps set forth in the said Ordinance, of which creditors are hereby required to take notice.

By order of court, V. R. MOLDRICH, Colombo, July 10, 1918. Secretary.

In the District Court of Colombo.

No. 2,915. In the matter of the insolvency of Gangoda Appuhamillage Don Granville Seneviratna of Dematagoda in Colombo.

WHEREAS Gangoda Appuhamillage Don Granville Seneviratne has filed a declaration of insolvency, and a petition for the sequestration of his estate has also been filed by Neelakanda Albert Joseph of Maradana under the Ordinance No. 7 of 1853: Notice is hereby given that the said court has adjudged the said Gangoda Appuhamillage Don Granville Seneviratne insolvent accordingly, and that two public sittings of the court, to wit, on August 20, 1918, and on September 3, 1918, will take place for the said insolvent to surrender and conform to, agreeably to the provisions of the said Ordinance, and for the taking of the other steps set forth in the said Ordinance, of which creditors are hereby required to take notice.

By order of court, V. R. MOLDEICH, Colombo, July 10, 1918. Secretary.

in the District Court of Galle.

No. 435.

In the matter of the insolvency of Tihanduwege Sediris of Gahalakoladeniya in Baddegama.

NOTICE is hereby given that a meeting of the creditors of the above-named insolvent will take place at the sitting of this court on July 31, 1998, for the grant of a certificate of conformity to the insolvent.

By order of court, RICHARD L. PEBERA, Galle, July 10, 1918.

NOTICES OF FISCALS' SALES.

Western Province.

In the District Court of Colombo.

K. Y. M. Sellappa Chetty of Sea street, Colombo. Plaintiff.
 No. 47,301.
 Vs.

D. F. Jayawardene of Wattala Defendant.

NOTICE is hereby given that on Friday, August 30, 1918, will be sold by public auction at the respective premises the right, title, and interest of the said defendant in the following property for the recovery of the sum of Rs. 569•40, with interest thereon at 9 per cent. per annum from March 14, 1917, till payment in full, and costs, viz, :--

At 2 P.M.

(1) All that land called Millagahawatta, situated at Wattala, in the Ragam pattu of Alutkuru korale; and bounded on the north by the land belonging to the children of the late Nicholas Jayasundara, on the east by the high road leading to Negombo, on the south by the field belonging to Marukku Fernando, and on the west also by the field belonging to Marukku Fernando; containing in extent $1\frac{1}{4}$ acres, together with the buildings and plantations thereon.

At 2.30 P.M.

(2) An undivided 1/9 part or share from and out of all that land called Alubogahawatta (the land on which the defendant resides), situated at. Wattala aforesaid; and bounded on the north by the land belonging to the children of Don Jornis Jayasundara, on the east by the high road leading to Negombo, on the south by the land belonging to the children of Don Nicholas Jayasundara, and on the west by the land belonging to D. F. Jayawardene and others; containing in extent about $1\frac{1}{2}$ acres more or less, together with all the buildings and plantations standing thereon.

Fiscal's Office,	W. DE LIVERA,
Colombo. July 16, 1918.	Deputy Fiscal.
In the District Co	urt of Colombo.

Robin Blair Taylor of Orwell estate Plaintiff. No. 48,229. Vs.

(1) Emily Wirasekara, wife of (2) David Thomas Wirasekara, both of Pretoria Villa, De Saram place, Colombo Defendants.

NOTICE is hereby given that on Wednesday, August 28, 118, will be sold by public auction at the respective premises the following property declared bound and executable under the decree entered in the above action for the recovery of the sum of Rs. $62,293 \cdot 15$, with interest on Rs. 60,000 at the rate of 9 per cent. per annum from July 20, 1917, to August 9, 1917, and thereafter further interest on the aggregate amount at the rate of 9 per cent. per annum till payment in full, and costs Rs. $462 \cdot 58$, viz. :---

At 2.30 P.M.

(1) All that allotment of land called Goyiwelkella, presently bearing assessment No. 6, situated at Havelock park road, Havelock town, Bambalapitiya, within the Municipality and District of Colombo, Western Province (at one time described as situated in Bambalapitiya, in Palle pattu of Salpiti korale, and comprising the lot marked No. 9008 in the title plan hereinafter referred to); bounded on the west and north by reservation along the road (now called Havelock park road), on the east by land described in plan No. 158,886, and on the south by lands described in plans Nos. 100,872 and 100,871 and reservation along the canal; containing in extent 4 acress and 31 perches according to the title plan thereof No. 158,885 dated September 15, 1892, authenticated by F. C. H. Clarke, Surveyor-General.

At 3.30.P.M.

(2) All those several premises presently bearing Ward No. 631 and street No. 4, Greenland road, situated and lying at Timbirigasyaya in Bambalapitiya, and at Narahenpita, within the Municipality and District of Colombo, Western Province, comprising the following flor levits of land, to wit :--

(1) All that allotment of land marked letter than the plan thereof, being $\frac{1}{2}$ part of the cinnamon of the or plantation described in the Government title planto. 49,066, situated at Bambalapitiya, in the Palle pattu of Salpiti korale, now within the Municipality and District of Colombo, Western Province; which said allotment marked H is bounded on the north by a reservation for a road 30 feet wide, on the east by a road 20 feet wide leading to Kiralapone, on the south by the paddy field and by a line parallel to the new drain 10 feet from its centre, and on the west by the property of Mr. Charles de Abrew, marked G in the plan; containing in extent 4 acres 1 rood and $\frac{9}{2}$ perches according to the survey plan thereof dated December 28, 1868, made by W. F. S. Wijesekera, Surveyor, registered in Colombo under title M51/88.

(2) All that defined portion of land marked No. 3 in the plan thereof, called Beliatwatta, situated at Timbirigasyaya, in the Palle pattu of the Salpiti korale, now within the Munipality and District of Colombo, Western Province; which said portion marked No. 3 is bounded on the north by lots marked Nos. 1 and 2 in the plan allotted respectively to Nancy de Abrew, wife of B. de Livera, and to Peter and Richard de Abrew, on the east by the land claimed by Agris (Andris) Mendis, on the south-west by land said to belong to the Crown, and on the west by land said to belong to the Crown, and on the west by land said de June 11, 1895, made by A. E. van Rooyan, Licensed Surveyor, registered in Colombo under title M101/105.

(3) All that allotment of land called Panlandamulla, situated at Narahenpita, in the Palle pattu of the Salpiti korale, now within the said Municipality of Colombo; bounded on the north-east by land described in plan No. 49,066 and Panlandamullaowitte claimed by Don Samuel and others, on the south-east by Panlandumullaowitte claimed by Don Samuel and others, and on the south and south-west by Crown land; containing in extent I rood and 24 perches according to the title plan thereof No.142,721, dated July 12, 1887, authenticated by F. C. H. Clarke, Surveyor-General, registered in Colombo under title M52/190.

(4) All that divided half of the land called Paluwaudumulleowitte, situated at Kirillapone or Narahenpita, in Palle pattu of Salpiti korale, now within the said Municipality; the said half part is bounded on the north by the ditch of the cinnamon garden, east by the ditch of Jeerisgeowitte, south by Diyaporagahaowitte, and on the west by the other divided half part of the same land; containing in extent ground sufficient to sow about 1 pela and 5 kurunies of paddy, registered in Colombo under title M51/37.

(5) All that divided half part of the land called Paluwaudumulleowitte, situated at Kirillapone or Narahenpita. in Palle pattu of the Salpiti korale, now within the said Municipality; the said half part is bounded on the north and west by the ditches of the cinnamon garden, east by the other divided half part of the same land, and on the south by the Merinnegaowitte now of Sembuge Don William Fonseka; containing in extent ground sufficient to sow about 1 pela and 5 kurunies of paddy, registered in Colombo under title M46/80.

(6) All that allotment of land called Geerisgeowitte, situated at Narahenpita aforesaid; bounded on the north by the ditch of the cinnamon garden, on the east by the owitte ground belonging to Merinnege people, on the south by Elanemmeowitte and Muhanderemageowitte, on the west by Muhanderemageowitte; containing about 3 bushels and 3 pecks of paddy sowing extent; and now bounded on the north by the owitte of Adris Mendis and dewata, on the east by a dewata, on the south by the owitte of Merinnege Elias de Costa, and on the west by the owitte of Adris Mendis; containing in extent 1 acre and 3 roods according to the survey plan thereof dated February 25, 1892, made by T. H. Krikenbeck, Licensed Surveyor, registered in Colombo under title M107/147. (7) All that allotment of land called Paragahaowitte, situated at Narahenpita aforesaid; bounded on the north by the land belonging to Adris Mendis, on the east by a portion of the same land belonging to Welatantrige Fredrick Botaju, Peace Officer, and others, on the south by a reservation and the Kirillapone canal, and on the west by the land belonging to Adris Mendis; containing in extent 1 rood and 24 perches according to the figure of survey or plan hereof dated July 1, 1893, made by Fredrick Bartholomeusz, Surveyor, registered in Colombo under title M64/311. (8) All those three contiguous allotments of land called

Samadaragahakumbura, Samadaragahakumbura, and Marandagahaewitte, now forming one property, situate in the village of Narahenpita aforesaid; bounded on the north-east by land described in title plan No. 186,242, belonging to Adris Mendis Wickremasinghe Senanayake, Muhandiram, on the south-east by Kirillapone canal, on the south by the property of Elias de Costa and others, on the west by dewata road and Geerisgeowitte, now the property of the said Adris Mendis Wickremasinghe Senanayake, Muhandiram, and on the north-west by the properties of G. S. Andris and Kahawe Vidanelage Johanis Appuhamy ; containing in extent 3 acres 2 roods 35 perches and 61/100 of a perch according to the figure of survey thereof No. 373, dated November 15, 1903, made by W. Z. G. Rajapakse, Licensed Surveyor, registered in Colombo under title M112/76.

(8b) All that allotment of land called Arumanadaowitte, situated at Kirillapone alias Timbirigasyaya, Narahenpita village, in Palle pattu of Salpiti korale, now within the said Municipality; bounded on the north by the ditch separating this land from the Crown cinnamon garden, on the east by Colombageowitte now said to belong to Dona Bastiana Weerasinghe Abeyaratne Lamaetana, on the south by the Kirillapone canal, and on the west by Madapathageowitte formerly belonging to Madapathage Gabriel Perera now of the said Adris Mendis Wickremasinghe; containing 2 pelas of paddy sowing extent, but according to a recent admeasurement of survey plan thereof No. 319, dated January 13, 1902, made by the said W. Z. G. Rajapakse, containing in extent 1 acre and 9/15 perches, registered in Colombo under title M112/77.

(Sc) All that allotment of land called Diyarawalaowitte alias Deburewellaowitte, situated at Narahenpita aforesaid; bounded on the north by cinnamon land, on the east by Welatant, white, on the south by the canal, and on the west by the owitte belonging to Don Bartholomeusz Weerasinghe, Muhandiram, containing about 2 pelas and 5 lahas of paddy sowing extent; which said land is according to the title plan thereof No. 186,244, dated May 7, 1900, authenticated by F. H. Grinlinton, Surveyor-General, described as being bounded on the north by a reservation for a road, on the east by lot K330 in T. P. 3,348, on the south by a canal, and on the west by a land described in title plan No. 186,243; containing in extent 1 acre 1 rood and 16 perches, registered in Colombo under title M112/78.

(9a) All that allotment of land called Kottangeowitte, situated at Narahenpita aforesaid; bounded on the north by a reservation for a road, on the east by land described in title plan No. 186,244, on the south by a canal, and on the west by lot H330 in P. P. 3,348; containing in extent 1 acre and 26 perches according to the title plan thereof No. 186,243, dated May 7, 1900, authenticated by the said F. H. Grinlinton, Surveyor-General, registered in Colombo under title M93/31.

(9b) All that allotment of land called Kurundugahaowitte, situated at Narahenpita aforesaid; bounded on the north by land described in title plan No. 53,938 and Crown land, east by he E 330 in P. P. 3,348, on the south by a canal, and on the west by lots B 330 and C 330 in P. P. 3,348; containing in extent 2 roods and 28 perches according to the title plan thereof No. 186,242, dated May 7, 1900, authenticated by the said F. H. Grinlinton, registered in Colombo under title M93/32. (10) All that field called Kurundugahaowitte alias

(10) All that field called Kurundugahaowitte alias Kajugahakumbura, situate at Narahenpita aforesaid; bounded on the north by the ditch of the Government cinnamon garden, on the east by the other portion of the field of Madapathage Gabriel Perera now of A. M. Wickramasinghe Appuhamy, on the south by the ele-(Kirillapone canal), and on the west by the field of Abeyaratna Muhandiram; containing about 6 bushels of paddy sowing or 2 acres and 6 perches according to the plan thereof No. 317, dated January 13, 1902, made by the said W. Z. G. Rajapakse, registered in Colombo under title M69/203.

(11) All that field called Kurundugahaowitte alias Kajugahakumbura, situated at Narahenpita, aforesaid; bounded on the north by the ditch of the Government cinnamon garden, on the east by the field of the late B. D. William, Notary, on the south by the Kirillapone canal, and on the west by the field of Merinnege Elias de Costa; containing in extent about 2 bushels of paddy sowing or 3 roods according to the plan thereof No. 318, dated January 13, 1902, made by the said W. Z. G. Rajapakse, registered in Colombo under title M69/204.

(12a) 7 undivided eight parts or shares of and in all that allotment of land called Dairamulleowitte alias Kebellagahaowitte, situated at Narahenpita aforesaid; bounded on the north by Government cinnamon garden, on the east by Delkada owitte alias Depumeowitte, on the south by Kirillapona canal, and on the west by the property of Bindurugamage Don William, Notary, deceased; centaining in extent 3 roods, registered in Colombo under title No. 101/257, which said shares are now a divided portion and is according to the survey plan thereof No. 320, dated January 13, 1902, made by the said W. Z. G. Rajapakse; bounded on the north by the Government cinnamon gardens, east by the Delkadaowitte alias Depawaowitte of K. W. D. Agidahamy and V. M. Rodrigo and others, south by the Kirillapone canal, and on the west by the property of B. D. William, Notary; containing in extent 2 roods and 32 perches.

(12b) All that allotment of land called Delkadaowitte, Depawaowitte, situated at Narahenpita aforesaid; bounded on the north by the Government cinnamon garden or road, on the east by the property of D. B. Jayamanne, Notary, on the south by Kirillapone canal, and on the west by the property of Welatantrige Solomon Boteju Appuhamy and others; containing in extent about 3 roods, but according to the survey plan thereof No. 321, dated January 13, 1902, made by the said W. Z. G. Rajapakse, and containing in extent 1 acre and 8 perches, registered in Colombo under title M101/258.

(12c) All that allotment of land called Delkadaowitte, situated at Narahenpita aforesaid; and bounded on the north by the Government drain, on the east by the owitte; on the south by the canal, and on the west by the owitte, containing in extent about 10 kurunies of paddy sowing; which said land is according to the survey plan thereof No. 322, dated January 13, 1902, made by the said W. Z. G. Rajapakse, described as being bounded on the north by the Government cinnamon garden or road, on the east by the property of Welatantrige Adrian Boteju and others, on the south by the Kirillapone canal, and on the west by the property of Kahawe Vidanalage Dona Agida Hamine and others; containing in extent 2 roods and 1 perch, registered in Colombo under title M101/259.

(13) All that remaining eastern $\frac{1}{2}$ portion of the land called Kajugahaowitte, situated at Narahenpita aforesaid; which said portion is bounded on the north by the Government cinnamon garden, on the east by the property of Lokuralage Don Peloris Appuhamy, on the south by the Kirillapone canal, and on the west by the property of A. M. Wickramasinghe Appuhamy; containing in extent about 2 acres and 2 roods, but according to the plan thereof No. 324, dated January 13, 1902, made by the said W. Z. G. Rajapakse, containing in extent 3 roods and 37 perches, registered in Colombo under title M100/288.

(14) All that allotment of land called Kajugahawatta, situated at Narahenpita aforesaid; bounded on the north by the Government cinnamon garden, on the east by the property of Lohuralaga Don Peloris Appuhamy, on the south by the Kirillapone canal, and on the west by the property of A. M. Wickramasinghe Appuhamy; containing in extent 2 acres and 2 roods (exclusive) of the eastern portion belonging to Welatantrige Frederick Boteju Appuhamy, which said land is according to the survey plan thereof No. 323, dated January 13, 1902, made by the said W. Z. G. Rajapakse, described as being bounded on the north by the Government cinnamon garden, east by the portion of the same property of Frederick Boteju Appuhamy, south by the Kirillapone canal, and on the west by the property of E. R. Jayamanne, Notary; and contains in

korale

extent 1 acre and 3 perches, registered in Colombo under ith M100/288.

426

(15) All that allotment of land Kapurunaidegeowitte, situated at Narahenpita aforesaid ; bounded on the north by the Crown cinnamon garden, on the east by the Kohillawalaowitte, the property of Mr. A. M. Wickramasinghe and others, on the south by the Kirillapone canal, and on the west by Kajugahaowitte, the property of Mr. A. M. Wickramasinghe; containing in extent 3 acres 1 rood and 23 perches as per plan dated May 1, 1882, made by H. M. Koelmeyer, Sarveyor, but according to a recent admeasure-ment or plan thereof No. 354, dated March 9, 1903, made by the said W. Z. G. Rajapakse, contains in extent (excluding of the road passing through the land) 2 acres 3 roods and 30 perches, registered in Colombo under title No. M106/197, all of which said several lands being contiguous now form one property and is according to the survey plan thereof No. 1,510, dated January 3, 1914, made by H. G. Dias, Licensed Surveyor, described as being bound on the north by part of the land described in title plan No.49,066, and Mr. Peter de Abrew and others, Greenland road, a dewata road, and the ainnamon garden, on the east by a dewata road and the property belonging to the estate of the late Mr. A. M. Wickramasinghe, on the south by the Kirillapone canal and a reservation, on the south-west by the property of Mr. H. Bastian, Fernando and Crown land, and on the west by the parts of the land described in title plan No. 49,066 of Mr. H. J. Pieris and Peter de Abrew and others; containing in extent 29 agres 1 rood and 10 perches, together with all the buildings, bungalows, stores, machinery, fixtures, furniture, tools, implements, cattle, and other, the live and dead stock, plantations, and crops standing, being, or growing thereon, or on some part or parts thereof or thereto belonging, and all the rights, privileges, easements, servitudes, and appurtenances whatsoever to the said several allotments of land, houses, buildings, bungalows, plantations, and premises, or any part or parts thereof belonging or on anywise appertaining, usually held, occupied, used, or enjoyed therewith, or reputed to belong or be appurtenant therete, and all the estate, right, title, interest, property, claim, and demand whatsoever of the defendants of, into, upon, or out of the said several allotments of land, houses, buildings, bungalows, plantations, and premises.

Fiscal's Office,	W. DE LIVERA,
Colombo, July 16, 1918.	Deputy Fiscal.

In the District Court of Colombo.

'alabdas Chellaram, by his attorney Gordhandas Vs.

No. 48,986.

Muniandy Chetty Ramasamy Chetty of SilversmithDefendant. lane, Colombo

NOTICE is hereby given that on Monday, August 12, 1918, at 3.30 o'clock in the afternoon, will be sold by public auction at the premises the following property declared bound and executable under the decree entered in the above action and ordered to be sold by the order of court dated May 28/30, 1918, for the recovery of the sum of Rs. 875, with interest thereon at 9 per cent. per annum from November 1, 1917, till date of decree (April 24, 1918), and thereafter on the aggregate amount at 9 per cent. per annum till payment in full, and costs of suit, viz. :-

All that allotment of land bearing assessment No. 29, situated at Silversmith street in Colombo, within the Municipality of Colombo; and bounded on the north-east by premises of Muttu Caruppen Chetty, on the south-east by the property of Samsey Lebbe Marikar, on the northwest by property of Siadoris Appu, and on the south-west by the property of Arisi Marikar Mohamado Lebbe Marikar, containing in extent 23 32/100 square perches, which said premises are also described as follows :- All that allotment of land bearing assessment Nos. 29 and 39, situated at Silversmith lane in Colombo aforesaid; bounded on the north-west by Silversmith lane and Hulftsdorp lane, on the north-east by the property of Muttu Carpen Chetty, on the south-east by the garden of Samjee Lebbe Marikar now of Siadoris Appu, and on the west by the property of Arisi

Marikar Mohamado Lebbe Marikar, and containing in extent 23 32/100 square perches, and all rights, privileges, easements, servitudes, and appurtenances thereunto belonging or appertaining.

Fiscal's Of	fice,	,	
Colombo, July	17,	1918.	

N. WICKRAMASINGHE, for Deputy Fiscal.

Ŀ	n the District Court of Colorabo.
Abdul Carim	Bai of Slave Island, Colombo
No. 49,397.	Vs.
Amarasinghe	Arachchige Don John Appuhany of
Dalugama,	in the Adikari pattu of Siyane

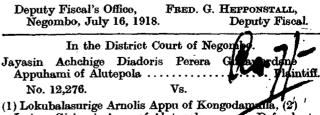
..... Defendant. NOTICE is hereby given that on Thursday, August 29. 1918, at 3.30 o'clock in the afternoon, will be sold by public auction at the premises the following mortgaged property declared bound and executable under the decree entered in the above action for the recovery of the sum of Rs. 499.50, with interest thereon at the rate of 9 per cent. per annum from March 1, 1918, till payment in full, and costs taxed at Rs. 109.55, and poundage, viz. :-

An undivided 36/1152 shares of all those three portions of garden, with the buildings standing thereon, situated on the road leading to Veustyke Tanque Salgado, within the Municipality of Colombo, in the District of Colombo, Western Province; and bounded on the north by the field of Ambepusseliyanage Amboris Perera, on the east by the garden and field of Mr. Benjamin, on the south by the road to Kottanchena and the garden of Karonchi Kankan and Wellewittage Mathes Appuhamy, and on the west by the high road to Veustyke; containing in extent 20 acres and 13 93/100 perches, and all the estate, right, title, interest, claim, and demand whatsoever in and to the said shares of the said land, and in the case of a sale by court of the said land then the money to which the defendant will be entitled by virtue of decree entered in case No. 32,666 of the District of Colombo.

Fiscal's Office, Colombo, July 16, 1918.	W. DE LIVERA, Deputy Fiscal.
In the District Cour (1) Setunga Mudalige Don E another No. 12,091. Vs.	
(2) Maipala Mudalige Simon Pa ad litem Maipala Mudalige	
NOTICE is hereby given that mencing at 10 o'clock in the forer auction at the premises the righ- said 2nd defendant in the followi	noon, will be sold by public t, title, and interest of the
An undivided 99/192 shares of gahalanda <i>alias</i> watta, situate a pattu of Alutkuru korale; and land of Anthony Paaris, east b	at Kattuwa, in Dunagaha bounded on the north by

Soysa, south by lands belonging to the trustees of Roman Catholic Church and Graciano Paaris, and on the west by the main road; containing in extent about 1 acre 3 roods and 12 perches.

Amount to be levied Rs. 62.251, and poundage.



Imiage Girigoris Appu of Alutepola... Defendants. NOTICE is hereby given that on August 10, 1918, commencing at 10 o'clock in the forenoon, will be sold by public auction at the premises the following property ordered to

be sold by the decree entered in the above case, viz. :-

(1) The eastern ½ share of the land called Dambugaha-tta, situate at Kongodamulla, in Dunagaha pattu of

Alutkuru korale, belonging to the said defendants upon deed No. 8,304 dated May 2, 1913, attested by Kirihetti Liyanage Don Honorias Albert Johannes Senanayaka, Notary Public, which said eastern half share is bounded on the north by the land belonging to Karangoda Kankanamalage Don Anthoni Appuhami, east by the lands depicted in plans Nos. 5,804 and 54,835 belonging to the said Don Anthony Appuhami and others, south by field, Delgahakumbura belonging to Piloris Vedarala and others, and on the west by the western half share of this land belonging to the said Don Anthony Appuhami and others ; containing in extent 1 acre 3 roods and 34 perches.

(2) An undivided $\frac{1}{4}$ share of the land called Bakinigahalanda, situate at Kongodamulla aforesaid; which said land is bounded on the north-west and north by land purchased by Ranaweera Arachchige Dona Isabellahami, Juse Appu, and Gabriel Appu, north-east by land described in plan No. 4,838, south-east by land claimed by Solanga Arachchige Don Gabriel Appuhami, and on the south-west and west by land purchased by Ranaweera Arachchige Dona Isabella; containing in extent about 1 acre 3 roods and 36 perches.

On August 12, 1918, commencing at 10 o'clock in the forenoon.

(3) An undivided 1 share of the land called Ambagahalanda, situate at Alutepola, in Dúnagaha pattu of Alutkuru korale, belonging to the 2nd defendant above-named upon deed of gift No. 3,938 dated June 11, 1896, attested by Maipala Mudalige Henry Thomas Perera Seneviratne, Notary Public; the said land is bounded on the north-east by land said to belong to the Crown, east by land said to belong to the Crown, the land depicted in plan No. 57,591, and the land said to belong to the vihare, south-east by land claimed by Imiyage Dochchohami and the land said to belong to the vihare, south by land claimed by Imiyage Poloris Appu, west by land claimed by Imiyage Poloris Appu, and on the north-west by lands claimed by Imiyage Poloris Appu, and on the north-west by lands claimed by Imiyage Poloris Appu, and on the north-west by lands claimed by Imiyage Poloris Appu, west by land claimed by Imiyage Poloris Appu, and on the north-west by lands claimed by Imiyage Poloris Appu, and on the north-west by lands claimed by Imiyage Poloris Appu, and on the north-west by lands claimed by Imiyage Poloris Appu, and on the north-west by lands claimed by Imiyage Poloris Appu, and on the north-west by lands claimed by Imiyage Poloris Appu, and on the north-west by lands claimed by Imiyage Poloris Appu, and on the north-west by lands claimed by Imiyage Poloris Appu, and on the north-west by lands claimed by Imiyage Poloris Appu, and on the north-west by lands claimed by Imiyage Poloris Appu, and on the north-west by lands claimed by Imiyage Poloris Appu, and on the north-west by lands claimed by Imiyage Poloris Appu, and on the north-west by lands claimed by Imiyage Poloris Appu, and on the north-west by lands claimed by Imiyage Poloris Appu, and on the north-west by lands claimed by Imiyage Poloris Appu, and on the north-west by lands claimed by Imiyage Poloris Appu, and on the north-west by lands claimed by Imiyage Poloris Appu, and on the north-west by lands claimed by Imiyage Poloris Appu, and on the north-west by lands claimed by

Amount to be avied Rs. 643 20, with interest on Rs. 550 at 9 per cent. per annum from October 15, 1917, till payment.

Deputy Fiscal's Office, FRED. G. HEPPONSTALL, Negombo, July 16, 1918. Deputy Fiscal.

In the District Court of Kalutara. ena B na Peena Suna Weerappa Pulle of No. 182, Plaintiff. street, Colombo No. 6,999. Vs.

Sultan Marikar Casi Lebbe Marikar of Deenagoda...Defendant,

NOTICE is hereby given that on Tuesday, August 13, 1918, at 11 o'clock in the forenoon, will be sold by public auction at the premises the right, title, and interest of the said defendant in the following property, mortgaged by the defendant with plaintiff and declared bound and executable for the decree entered in the above case for the recovery of Rs. 1,450, with interest at the rate of 20 per cent. per annum from August 9, 1916, till March 29, 1917, and thereafter at the rate of 9 per cent. per annum on the aggregate, viz :---

An undivided $\frac{1}{2}$ share of the entire soil and remaining trees, excluding the planter's $\frac{1}{2}$ share of a portion of Dabaragodakurunduwatta, situated at Ambepitiya in Beruwalbadda, in the District of Kalutara; and bounded on the north by a road, on the east by the half portion of this land, on the south by land claimed by P. L. M. Kumister upon the plan No. 27,905, and on the west by land belonging to John Fonseka Appuhamy and others; containing in extent about $2\frac{1}{2}$ acres.

Deputy Fiscal's Office, Kalutara, July 15, 1918. H. SAMERESINGHA, Deputy Fiscal. In the District Court of Colombo.

(1) Adonis Appu and his wife (2) Podihamy, hoth of Wadduwa, in Kalutara District......Defendants.

NOTICE is hereby given that on Friday, August 9, 1918, at 11 o'clock in the forenoon, will be sold by public auction at the premises the right, title, and interest of the said 2nd defendant in the following property for the recovery of Rs. 735 at 9 per cent. per annum from October 15, 1917, till payment in full, and costs, viz. :--

The soil and all the trees, together with the thatched house built with cabook by the defendant standing thereon of the land called Lindamulawatta *alias* Maradanawatta belonging to the 2nd defendant, situated at Molligoda; and bounded on the north by Kurunduwatta, east by Lindamulawatta, south by Gansabhawa road, and on the west by Mawatabodaowita *alias* Lindamulawatta; and containing in extent about $3\frac{1}{4}$ acres.

Deputy Fiscal's Office, Kalutara, July 15, 1918. H. SAMERESINGHA, Deputy Fiscal.

Central Province.

In the District Court of Kandy.

R. W. Jonklaas of Kandy.....Plaintiff.

N. H. A. D. P. Jayasingha of Kandy...Substituted plaintiff.

No. 21,806. Vs.

.

(1) W. S. Amunugama, (2) Amunugama Elsie Dullewe Kumarihamy, both of Welata, Kandy, (3) Amunugama Wilamune Medduma Kumarihamy of Wilamuna, Tekleniya Defendants.

NOTICE is hereby given that on Friday, August 30, 1918, will be sold by public auction at the respective premises the right, title, and interest of the said defendants in the following property mortgaged upon bond No. 448 dated September 23, 1910, and attested by E. L. Wijegoonewardene of Kandy, Notary Public, and decreed to be sold for the recovery of the sum of Rs. 3,317 77, together with interest on Rs. 2,600 at 8 per cent. per annum from September 23, 1912, till payment in full, and poundage, viz. :--

At 12 noon.

1. All that field called Hiripitiyakumbura of 5 pelas of paddy sowing in extent, situate at Siyambalapitiya in the Gangawata of Yatinuwara, in the District of Kandy, Central Province; and bounded on the east by Urakotuwahena, south by kele, on the west by ela or stream, and on the north by Hiripitiyawatta.

At 1 P.M.

2. All those contiguous lands called Angamulla of 6 lahas paddy sowing in extent and Kotakumbura of 3 pelas and 5 lahas paddy sowing in extent, situate at Siyambalapitiya aforesaid, which said two lands are adjoining each other and now forming one property, and containing in extent in the aggregate 1 amunam and 1 laha in extent; and is bounded on the east by Pitakotuahena, on the south by the bank of Thalagahamullawatta, on the west by the limit of the field called Radawagekumbura, and on the north by Mada-ela.

At 2 P.M.

3. All that land called Hiripitiyewatta of 1 amunam paddy sowing in extent, situate at Siyambalapitiya aforesaid; and bounded on the east by the cane bush, on the south by Hiripitiyakumbura, on the west by the field called Aratchigekumbura or Tumpelakumbura of Korala, and on the north by Thumpelakumbura, with all the buildings and plantations thereon.

Fiscal's Office, Kandy, July 15, 1918. A. V. WOUTERAZ, Deputy Frical. In the District Court of Kandy.

Sabzar Bai of King street, Kandy.....Plaintiff. No. 25,742. Vs.

Ajuru Darwasse Majeed Miskin alias Adjuru Dawarse

2/50

Miskin Abdul Majeed of Grand Hotel, Kandy. Defendant. 'NOTICE is hereby given that on Saturday, August 17, 1918, at 12 o'clock in the noon, will be sold by public auction at the Fiscal's Office, Kandy, the right, title, and interest of the said defendant in and to the mortgage bond No. 920 dated October 10, 1916, and attested by N. B. Jansze of Kandy, Notary Public, and in and to the principle sum of Rs. 16,000 and interest and other moneys affected thereby, for the recovery of the sum of Rs. 5,220 '14, with interest on Rs. 5,000 at 9 per cent. per annum from September 24, 1917, till payment in full. The defendant being one of the heirsat-law of the obligee therein named.

Fiscal's Office,	A. V. WOUTERSZ,
Kandy, July 15, 1918.	Deputy Fiscal.

In the District Court of Kandy.

Soona Pana Rawanna Mana Soona Pana Sayna Superamanian Chetty of Kandy......Plaintiff. No. 25,779. Vs.

Ramanayaka Mudiyanselage Ukku Banda of Kandy......Defendant.

NOTICE is hereby given that on Wednesday and Thursday, August 28 and 29, 1918, will be sold by public auction at therespective premises the right, title, and interest of the said defendant in the following property for the recovery of the sum of Rs. 705.55, with legal interest on Rs. 620.50 from November 17, 1917, viz. :--

On Wednesday, August 28, 1918, at 12 noon.

1. Undivided 9th part or share of and in all that field called Madakumbura *alias* Godabittaradepela of 2 pelas in paddy sowing extent and of and in the adjoining field called Atalaha of 1 timba in paddy sowing extent, situate at Gannoruwa, in Gangapalata of Yatinuwara, Central Province; which said fields are bounded on the east by the imawella of Udubowegederakumbura, on the south by water-course, west and north by the imawella of Sattambilegedera Appuhamy's field.

August 28, 1918, at 1 P.M.

2. Undivided 9th share of and in all that field called Madakumbura of 12 lahas in paddy sowing extent, situate at Gannoruwa aforesaid; and bounded on the east by ella of Alutkumbura, south by imawella of Appuhamy's field, west by imawella of Udubowegederakumbura, and on the north by imawella of Tikiri Mudiyanse's field.

August 28, 1918, at 2 P.M.

3. Undivided 9th share of the field called Welipela of 2 pelas in paddy sowing extent, situate at Gannoruwa aforesaid; and bounded on the east by limit of Galladdekumbura, south and west by ela, and north by limit of Walauwekumbura.

August 28, 1918, at 3 P.M.

4. Undivided 1/9th share of the lower portion of 8 lahas in paddy sowing extent of Udubowa, situate at Gannoruwa aforesaid; and bounded on the east by imawella of Appuhamy's field, south by imawella of Pinliyadda, west by imawella of Udubowa belonging to Siyatu, and north by below the ella of the garden belonging to Berakaraya.

August 28, 1918, at 4 P.M.

5. Undivided 1/9th share of Gurugamagederahena of 2 amunams in paddy sowing extent, situate at Gannoruwa; and bounded on the east by the stone fence of Jusey Appu's chena, south by the hana fence of Bulumullegederahena, west by a breadfruit tree (delgaha), and on the north by the limit of Naganagederahena.

On Thursday, August 29, 1918, at 12 noon.

6. Undivided 1/9th share of Galketiyehena of about 3 pelas of paddy sowing extent, situate at Gannoruwa aforesaid; and bounded on the east by the fence of Liyanamahatmayewatta, south by the fence of Appuhamy's chena, west by agala, and on the north by the limit of Bulumullegederahena.

August 29, 1918, at 1 P.M.

7. Undivided 1/9th share of Keliyalpitiyehena alias Daruwandemma Ellenpallahena of about 3 pelas in paddy sowing extent, situate at Gannoruwa aforesaid; and bounded on the east by the ditch and fence of Punchimenika's garden, south by limit of Siyatu's garden, west by ela, and north by delgaha (breadfruit tree).

August 29, 1918, at 2 P.M.

8. Undivided 1/9th share of all those contiguous allotments of land called (Welipolagederawatta) Wedipolagederawatta of about 3 amunams in paddy sowing extent, Galladdagekotuwa of 3 chundus in kurakkan sowing extent, and Galapitawatta of 1 pela in paddy sowing extent, situate at Gannoruwa aforesaid; and bounded on the east by the stone fence of Buluwattegammahelegederawatta and the stone fence of Ranhamy's garden, south by Mahagala and the stone fence of Tanipolgahawatta, west by stone fence, karanda tree, and bulu tree of Horanekarayewatta, and on the north by galdetta and humbaha of Ukkurala's chena and the stone fence of Kiri Appu's chena; together with the house and everything thereon.

August 29, 1918, at 3 P.M.

9. Undivided 1/9th share of Madigey Mudiyanselagegederawatta of 2 pelas in paddy sowing extent, situate at, Gannoruwa aforesaid; and bounded on the east by ela of Anga, south by the ela of Udubowa, west by the fence of Ukkurala's garden, and on the north by the fence of Puncha's garden.

Fiscal's Office,	A. V. WOUTERSZ,
Kandy, July 15, 1918.	Deputy Fiscal.

in the.	District	Court of	Kandy.	
---------	----------	----------	--------	--

Nanayakkara Hetti Arachchige Don Paulus Jeyasinghe

of Kano	iy	 .	· / J.	Plaintiff.
No. 2	5,847.	Vs.	12	.5/
William	Seneviratne	Amunugama	of	Welata
Kandy				Defendant,

NOTICE is hereby given that on Friday, August 30, 1918, will be sold by public auction at the respective premises the right, title, and interest of the said defendant in the following property, mortgaged upon bond No. 5,612 dated February 19, 1918, and attested by E. M. B. Seneviratne of Kandy, Notary Public, for the recovery of the sum of Rs. 2,768°35, together with interest on Rs. 2,591 at 9 per cent. per annum from December 14, 1917, till payment in full, and poundage, viz. :--

At 12 noon.

1. All that field called Kiripitiyekumbura of 5 pelas in paddy sowing extent, situate at Siyambalapitiya, in Gangawata korale of Yatinuwara in the District of Kandy, Central Province; and bounded on the east by Urakotuwehena, on the south by kele, on the west ela, and on the north by Kiripitiyewatta.

At 1 P.M.

2. All those contiguous lands called Angamulla of 6 lahas and Kotakumbura of 3 pelas and 5 lahas of paddy sowing in extent, situate at Siyambalapitiya aforesaid; and bounded on the east by Pitakotuwehena, on the south by the bank of Thalagahamullewatta, on the west by the limit of the field called Radawigekumbura, and on the north by Meda-ela.

At 2 P.M.

3. All that land called Kiripitiyewatta of 1 amunam of paddy sowing in extent, situate at Siyambalapitiya aforesaid; and bounded on the east by the cane bush, on the south by Hiripitiyekumbura, on the west by Aratchigekumbura, and on the north by Tunpelekumbura.

N.B.—(1) The first land above mentioned is generally known as Hiripitiyekumbura and its northern boundary is called Hiripitiyewatta, (2) the western boundary of the second land is called Radawagekumbura, and (3) the third land is called Hiripitiyewatta.

Fiscal's Office, Kandy, July 15, 1918. A. V. WOUTERSZ, Deputy Fiscal.

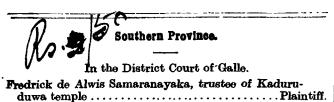
In the District Court of Kandy. I No. 126, Colombo street, Kandy... Plaintiff. M Ba 26.306. Vs. No

M. Abdul Hamid of Miskin Lodge, Haloluwa, in D

KandyDefendant.

NOTICE is hereby given that on Saturday, August 17, 1918, at 12 o'clock in the noon, will be sold by public auction at the Fiscal's Office, Kandy, the right, title, and interest of the said defendancian and to the mortgage bond No. 920 dated October 10, 116, and attested by N. B. Jansze of Kandy, Netary Public, and in and to the principle sum of Rs. 16,000, and interest and other moneys affected thereby, for the recovery of the sum of Rs. 2,072 97, with interest on Rs. 1,938 75 at the legal rate of 9 per cent. per annum from May 20, 1918, till payment in full, and poundage. The defendant being one of the heirs-at-law of the obligee therein named.

Fiscal's Office, Kandy, July 15, 1918. A. V. WOUTERSZ, Deputy Fiscal.



No. 14.278.

Vs. Mohamadu Hanifa Mohammadu Tassim of Katu-

godaDefendant. NOTICE is hereby given that on Monday, August 12, 1918, at 12 o'clock in the noon, will be sold by public auction, at the spot, the right, title, and interest of the said defendant in the following property, viz. :-

The land called Kalderanwatta, containing in extent about 1. acre, situate at Kaduruduwa, in Talpe pattu; bounded on the north by Pansala-addarakumbura, south by road leading to Morawak korale, east by Kalderanwatta-addarakumbura addarakumbura.

Amount of writ Rs. 516 55, and poundage.

Fiscal's Office. J. A. LOURENSZ. Galle, July 9, 1918 Deputy Fiscal. In the District Court of Galle. No. 15,976. Vs.

Kurulauasooriya Francis Dias and others of Dodan-

tuwa..... Defendants. NOTICE is hereby given that on Monday, August 12, 1918, commencing at 2 o'clock in the afternoon, will be sold by public auction, at the spot, the right, title, and interest of the said defendants in the following property, viz. :-

(1) 11/35 parts of all the soil and trees of lot No. 4 of Lindamulawatta, in extent 12 perches, situate at Degalla in Dodanduwa; bounded on the north-east by Government rail road, north by lot No. 3 of Lindamulawatta, west by high road from Galle to Colombo, south by let No. 5 of Lindamulawatta.

(2) 3 parts of all the soil and trees of lot No. 6 of Lindamulawatta, in extent 13 · perches, situate at Degalla in Dodanduwa; bounded on the north-east by Government rail road, east by lot No. 7. of Lindamulawatta, south by high road from Galle to Colombo, west by lot No. 5 of Lindamulawatta.

(3) § of all the soil and trees and of buildings standing thereon of lots Nos. 1, 2, and 3 of Lindamulawatta, in extent about 11 roods, situate at Degalla in Dodanduwa ; bounded on the north by Lunuweraniyagahawatta, east by rail road, south by lot No. 4, west by high road from Galle to Colombo.

Writ amount Rs. 2,937.21, with interest at 9 per cent. per annum from March 8, 1918.

Fiscal's Office, Galle, July 11, 1918. J. A. LOURENSZ, Deputy Fiscal, In the District Court of Colombo.

Hay de Saram of Colombo No. 48,973.

S. Grandpass, Jayawardene, Advocate. Colombo Defendant.

NOTICE is hereby given that on Tuesday, August 13, 1918, commencing at 12 o'clock in the noon, will be sold by public auction at the premises the right, title, and interest of the said defendant in the following property, Elsmyrene estate, viz. :-

1. Allotment of the land called Dawatagahaduwa. situate at Udumalagala ; bounded on the north and west by reservation along the roads, east by reservation along the road and T. P. 206,223, and on the south by lots 1639 and 1634 in P. P. 9,320; containing 1 acre 1 rood and 12 perches according to the survey and description thereof dated January 9, 1912, authenticated by R. S. Templeton, Esq., Surveyor-General, bearing No. 279,551. 2. Allotment of land called Dawatagahaduwa, situate

at Udumalagala ; bounded on the north by lands described in T. Ps.' Nos. 279,551 and 206,223, on the east by reservation along the road and lot 1634 in P. P. 9,320, on the south by lot 1634 in P. P. 9,320; containing in extent 17 perches according to the survey and description thereof bearing No. 282,329 dated July 23, 1912, authenticated by R. S. Templeton, Esq., Surveyor-General.

Allotment of land called Pashawulhenekanda, situate 3. at Udumalagala; bounded on the north, south, east, and west by Crown land; containing in extent, exclusive of the path and reservation on either side of it passing through the land, 1 acre and 4 perches according to the survey and description thereof bearing No. 277,612 dated July 27, 1911, authenticated by R. S. Templeton, Esq., Surveyor-General,

4. Allotment of land called Nal iyadeniya, situate at Udumalagala; bounded on the north by land described in T. P. 279,551 and lot 1639 in P. P. 9,320, on the east by reservation along the road, land described in T. P. 277,612. and lot 1621 in P. P. 9,320, on the south by lot 1621 in P. P. 9,320, and on the west by reservation along the road ; containing in extent 3 acres and 3 perches according to the survey and description thereof bearing No. 282,330 dated July 23, 1912, authenticated by R. S. Templeton, Esq., Surveyor-General.

Allotment of land called Akulehena, Pashawulhena, 5. and Horahenekanda, situate at Udumalagala; bounded on the north by lot 1634 in P. P. 9,320 and T. P. 277,612, east by reservation along the road, south by reservation along the Pashawulhenedola, and on the west by T. P. 180,820, reservation along the road, and lot 1634 in P. P. 9,320; containing in extent 23 acres 2 roods and 26 perches according to the survey and description thereof bearing No. 282,325 dated July 23, 1912, authenticated by R. S. Templeton, Esq., Surveyor-General.

6. Allotment of land called Horahenekandedeniya, situate at Udumalagala; bounded on the north and west by lot 1622 in P. P. 9,320, and on the south by reservation along the Akuluhenedola; containing in extent 1 rood and 9 perches according to the survey and description thereof bearing No. 282,331 dated July 23, 1912, authenticated by R. S. Templeton, Esq., Surveyor-General.

7. Allotment of land called Akulehena, Pashawulhena, and Horakandehena, situate at Udumalagala ; bounded on the north by reservation along the road and Pashawulhene-dola' and T. P. 180,820, east by reservation along the Pashawulhenedola and T. P. 278,522, south by Crown land, reservation along the Heendola, Akulehenedola, and road, and land described in T. P. 282,331, and on the west by reservation along the road ; containing in extent 44 acres and 3 roods according to the survey and description thereof bearing No. 283,502, authenticated by R. S. Templeton, Esq.; Surveyor-General, bearing date September 13, 1912.

8. Allotment of land called Akulehenekanda, situate at Udumalagala ; bounded on the north by Crown land, lot 83 in P. P. 8,942, and lot 25123 in P. P. 8,513, on the east by land described in T. P. 126,922, on the south and west by Crown land; containing in extent 2 acres 1 rood, and 10 perches according to the survey thereof bearing 19 37 dated October 13. 1911, authenticated by R. S. 🔊 Esq., Surveyor-General. BZ

9. Allotment of land called Batadombagaskanda, situate at Udumalagala; bounded on the north by reservation-along the road, on the east by land described in T. P. 126,922, on the south by lot 25123 in P. P. 8,513 and reservation-along the ela, and on the west by reservation along the ela and Crown land; containing in extent 1 acre and 18 perches according to the survey and description thereof bearing No. 278,141 dated September 14, 1911, authenticated by R. S. Templeton, Esq., Surveyor-General.

cated by R. S. Templeton, Esq., Surveyor-General. 10. Allotment of land called Ukdanduwaskanda, situate at Udumalagala; bounded on the north by reservation along the Heen-ela and Udumalagala-ela, lot 2206 in P. P. 9,477 and T. P. 253,016, on the south and west by Crown land; containing in extent 7 acres 3 roods and 25 perches according to the survey and description thereof bearing No. 286,778 bearing date January 3, 1913, authenticated by R. S. Templeton, Esq., Surveyor-General.

11. Allotment of land called Ukdanduwaskanda, situate at Udumalagala; bounded on the north by lot 525 in P. P. 9,028, on the east by land described in T. P. 253,016 and lots 528, 527, and 526 in P. P. 9,028, on the south by lot 526 in P. P. 9,028, and on the west by lot 524 in P. P. 9,028; containing in extent 3 roods and 12 perches according to the survey and description thereof bearing No. 283,571 bearing date September 13, 1912, authenticated by R. S. Templeton, Esq., Surveyor-General.

12. Allotment of land called Ukdanduwasokanda, situate at Udumalagala; bounded on the north and west by lot 2206 in P. P. 9,477, and on the east by T. P. 253,016; containing in extent 1 perch according to the survey and description thereof bearing No. 286,779 dated January 8, 1913, authenticated by R. S. Templeton, Esq., Surveyor-General.

13. Allotment of land called Kammalgodahena, situate at Udumalagala; bounded on the north by Paragahakumbura and land described in T. P. 223,799, on the east by lands described in T. Ps. 223,802 and 196,302, on the south by T. Ps. 171,575, 171,574, and 159,089, and on the west by Udumalagaladola; containing in extent 10 acres 1 rood and 20 perches according to the survey and description thereof bearing No. 246,128 bearing date October 28, 1907, authenticated by P. D. Warren, Esq., Surveyor-General. 14. Allotment of land called Kammalgodakanda or

14. Allotment of land called Kammalgodakanda or Addaragederabedda, situate at Udumalagala; bounded on the north by T.-P.1223,801, and Crown land, on the east by Crown land, on the south by Crown land and lands described in T. Ps. 223,803 and 196,302, and on the west by Crown land and lands described in T. Ps. 223,799 and 223,801; containing in extent 6 acres and 26 perches according to the survey and description thereof bearing No. 223,802 dated April 28, 1905, authenticated by P. D. Warren, Esq., Surveyor-General.

15. Allotment of land called Kammalgodakanda, situate at Udumalagala; bounded on the north by lots 19057 and 19056 in P. P. 6,888 and land claimed by natives, on the east by lot 19058 in P. P. 6,888 and T. Ps. 223,801 and 223,802, on the south by Crown land, and on the west by land claimed by natives and lot 19057 in P. P. 6,888; containing in extent 3 acres 3 roods and 24 perches according to the survey and description thereof bearing No. 223,799 dated April 27, 1905, authenticated by P. D.-Warren, Esq., Surveyor General.

16. Allotment of land called Addaragederahena, situate at Udumalagala : bounded on the north by land claimed by natives and lands described in T. Ps. 223,800 and 126,923 and Crown land, on the east by Crown land, on the south by land described in T. P. 223,802, and on the west by T. P. 223,799 and lot 19058 in P. P. 6,888 ; containing in extent 2-agres 1 rood and 36 perches according to the figure of survey bearing No. 223,801 dated April 28, 1905, authenticated by P. D. Warren, Esc., Surveyor-General. 17. Allotment of land called Kajjugahawatta, situate at

17. Allotment of land called Kajjugahawatta, situate at Udumalagala; bounded on the north by land described in T. P. 196,299, on the east by land described in T. P. 126,923, on the south by land described in T. P. 223,801 and land claimed by natives, and on the west by land claimed by natives; containing in extent 1 rood and 12 perches according to the survey and description thereof bearing No. 223,900 dated April 27, 1905, authenticated by P. D. Warren, Esq., Surveyor-General.

Amount of writ Rs. 2,784 96, with interest on Rs. 2,000, at the rate of 12 per cent. per annum from October 31, 1917, till December 4, 1917, and with further interest on the aggregate amount at the rate of 9 per cent. per annum from December 4, 1917, till payment in full, and cost of this action.

Fiscal's Office,	J. A. LOURENSZ,
Galle, July 10, 1918.	Deputy Fiscal.

In the District	Court (of Mata ra .	f
Kataluwe Totahewage Bais	Appu o	of Weligama	Plaintiff.
In the District Kataluwe Totahewage Bais No. 5,921.	Vs.	10.4	

Habusa Umma of Watagederamulla and others, Defendants.

NOTICE is hereby given that on Tuesday, August 13, 1918, at 2 o'clock in the afternoon, will be sold by public auction at the premises the following mortgaged property, viz.:-

1. All that undivided $\frac{3}{4}$ part of the soil and of all the fruit trees of the western $\frac{1}{4}$ portion of the land called Makawitagewatta and of the tiled house of 13 cubits standing thereon, situated at Watagederamulla; and bounded on the north by high road, east by western $\frac{1}{4}$ portion of the said land, south by Tajigewatta and Ganga-addarakoratuwa; and west by Koparagewatta and Ganga-addarakoratuwa; an undivided $\frac{3}{4}$ part of the two tiled rooms will towards the west and adjoining the aforesaid house and of the tiled house of 4 cubits adjoining the said two rooms; valued at Rs. 1,500.

2. All that undivided 1 part of the soil and all the trees of the land called Ganga-addarakoratuwa, situated at ditto; and bounded on the north by Koparagekella, east by Makawitagewatta and Watchigewatta, south by river, and west by Joolgahakoratuwa; valued at Rs. 150.

Writ amount Rs. 771 85, with legal interest on Rs. 600 from March 15, 1915, and Fiscal's charges.

Deputy Fiscal's Office, Matara, July 10, 1918.			REID, aty Fiscal.
In the District Don Simon Abeyweera Pa gama	Court of tabendi	Matara.	f Weli-
No. 7,479. Charles Peter Weerssekers	Vs.		

NOTICE is hereby given that on Thursday, August 15, 1918, at 1 o'clock in the afternoon will be sold by public auction at the premises the following mortgaged property, viz. :--

(1) An undivided $\frac{1}{2}$ share of the soil and fruit trees of the land called Wewehene alias Doowehene, situated at Midigama in Weligam korale of Matara District, Southern Province; and bounded on the north by Weweudadeniya, on the east by Rattambigewatta, south by Achariyakumbura, and on the west by Paragahawatta; containing in extent about 4 acres. Valued at Rs. 250. (2) An undivided $\frac{1}{2}$ of 6/7 Humbahapitiya of 1 amunam

(2) An undivided 1 of 6/7 Humbahapitiya of 1 amunam paddy sowing extent, situated at Pitiduwa in Weligam totamune of the Matara District aforesaid; and bounded on the ndrth by Ihalagewatte alias Batawala Walawwewatta, on the east by Bittara-amuna. on the south by Polpitia, and on the west by Radakumbura. Valued at Rs. 160.

(3) An undivided 1 share of the soil and trees of Uswattemaga *alias* Pelawatta, situated at Denuwala in Weligam korale aforesaid; and bounded on the north by Uswatta and Kopparapitiyewatta, on the east by Wellabodawatta and Kapugamagewatta, on the south by sea-shore, and on the west by Kalutotagewatta and Eramudugabawatta; containing in extent about 2 acres. Valued at Rs. 600.

(4) An undivided 1/16 share (save and except the planter's share of new plantation) of the land called Kongahakoratuwa, situated at Kapuwatta in Midigama aforesaid; and bounded on the north by Kongahakoratuwa, east by Annakkamullegederawatta, on the south by Patawatta, and on the west by Randudeniyewatta; containing in extent about $\frac{1}{2}$ an acre. Valued at Rs. 20.

(5) An undivided $\frac{1}{4}$ of $\frac{3}{4}$ share (together with the planter's share of the 2nd plantation) of the land called Galagawatotahenewatta, situated at Kapuwatta in Midigama aforesaid; and bounded on the north by river, east by Paluwatta alias Leanagahawatta, on the west by Randudeniyewatta, and on the south by Pitakoratuwa; containing in extent Valued at Rs. 50. about 4 an acre.

(6) An undivided 1 share of 11/12 shares of the land called Randudeniyawatta, situated at ditto; and bounded on the north by Randudeniyawela, on the east by Paranawatta alias Kongahakoratuwa, on the west by Kahatagahawatta, and on the south by Aluthgewatta; containing in extent about 1 acre and 2 roods. Valued at Rs. 300.

On Tuesday, August 20, 1918, at 1 P.M.

(7) An undivided] share of the field called Bamunukumbura of 9 bags paddy sowing extent, situated at Beraleliya in Weligam korale; and bounded on the north by Radakumbura, on the east by Puakwatta alias Radagewatta, on the west by Godewattegoda, and on the south by Uskella alias Egodawatta. Valued at Rs. 405.

Writ amount Rs. 3,201.92, with legal interest on Rs. 2,873.35 from April 24, 1917, till payment in full, and Fiscal's charges.

Deputy Fiscal's Office, J. R. TOUSSAINT, Matara, July 12, 1918. Deputy Fiscal. In the District Court of Matare 2. Pulihtiff John Enright of Matara ... No. 7,547. Vs.

Don Adirian Abeywardene Wickremesinghe....Defendant.

NOTICE is hereby given that on Tuesday, August 6, 1918, at 12 o'clock in the noon, will be sold by public auction at the premises the right, title, and interest of the said defendant in the following property for the recovery of Rs. 305 and Fiscal's charges at the risk of the original purchaser, viz. :

(1) The entire soil and plantation of the land Elagoraka-(1) The entries son and plantation of the land blagolada gahawatta 'and Galgodehena, adjoining each other and forming one property, in extent about 12 kurunies kurakkan sowing, situate at Krinda; and bounded on the north by the village limit of Udupellegoda, east by Kajugahacoratua, south by Delgamaliena, and west by Deniwalekadedeniya and Deniwalekada. Valued at Rs. 1,200.

Deputy Fiscal's Office, J. R. TOUSSAINT, Matara, July 11, 1918.

Deputy Fiscal.

In the District Court of Matara

James Poojitagoonawardena, Proctor, Malarav.

No. 7,632,

Edirisuriya Patabendige Don Bastian and wife, both of Dodampahala Defendants.

Vs.

NOTICE is hereby given that on Saturday, August 10, 1918, at 2 o'clock in the afternoon, will be sold by public auction at the premises the following mortgaged property, viz. :-

1. All the fruit trees and soil of the land Konuwewe-henewatta, situated at Dodampahala, and the thatched house of 13 cubits standing thereon, containing in extent about 8 acres; and bounded on the north by fence of Yaddehigewatta, east by bulu tree on the boundary of Bulugahahena, south by old high road, west by fence of the field; valued at Rs. 2,500. 2. All that fruit trees and soil of Gederawatta alias

Mahawatta alias Gederapadinchiwatta, in extent about 6 acres, situated at ditto; and bounded on the north by old high road and ditch, east by ditch of Alakoratuwa, south by land wherein Don Tusew Edirisuriya Patabendirala was residing, west by Walccumbura alias Kankanidiwela; valued at Rs. 1,500.

Writ amount Rs. 1,467 631, with legal interest on Rs. 1,226 from January 15, 1918, till payment in full, and Fiscal's charges.

Deputy Fiscal's Office, Matara, July 10, 1918.

T. REID, Deputy Fiscal. In the District Court of Matara.

Don Theadoris de Silva Wickrama Aracci Rajakarunaratna, Vidano Arachchi of Kamburugamuwa... Plainti No. 7,716. Vs.•

Assana Markar Abdul Hamidu of Beraleliya ... Defendant

NOTICE is hereby given that on Wednesday, August 14, 1918, at 1 o'clock in the afternoon, will be sold by public auction at the premises the following mortgaged property, viz. :-

(1) The planter's $\frac{1}{2}$ share of the 2nd plantation and the undivided $\frac{1}{2}$ part of the planter's $\frac{1}{2}$ share of the fruit trees of the 3rd plantation towards the east, and an undivided $\frac{1}{2}$ part of the soil and paraveni fruit trees of the land Suriyacharigewatta, situated at Kerawakbokka; and bounded on the north by Muttettugodatenna, east by Godaliyadda and wews, south by Alutgederawatta and Godaliyadda, and west by Bomure. Valued at Rs. 750.

(2) All those undivided 127/240 part of the land called Alutgederawatta alias Janclaikoratuwa, situated at ditto; and bounded on the north by Suriyatcharigewatta, east by Suriyatcharigewatta and Godaliyadda, south by Berawagodawatta and Arambewatta, west by Bombure. Valued at Rs. 25.

(3) An undivided i part of planter's i share of the 2nd plantation and an undivided 1 part of the soil and paraveni fruit trees of the land called Berawagodawatta, situated at ditto; and bounded on the north by Bomburekumbura, east by Godaliyadda, south by Berawagodakum-bura, and west by Helambagasketiya. Valued at Rs. 200. (4) Undivided ‡ part of soil and fruit trees of the land

Halingahawatta, situated at ditto; and bounded on the north by Hunugodawatta, east by Crown jungle, south by Puhulindakanatta, and west by Berawagodakumbura. Valued at Rs 20.

On Monday, August 19, 1918, at 1 P.M.

(5) An undivided 1 part of the soil and trees of the land called Radawatteowita, situated at Denepitiya; and bounded on the north by Mohottiwatta, east by pokuna, south by Radawatta, and west by Radaowitekebella. Valued at Rs. 30.

(6) The soil and all the remaining fruit trees, except the planter's i share of the fruit trees of the 3rd plantation. of the land called Radawatta, situated at Watagederamulla; and bounded on the north by owita and Hirigalkoratuwa, east by Wedakella, south by Wenangewatta, and west by Punchitottam. Valued at Rs. 250.

Writ amount Rs. 870.35 for principal, interest, and costs, with further interest on Rs. 710.75 at 9 per cent. from . September 7, 1917, till payment in full, and Fiscal's charges.

Deputy Fiscal's Office, J. R. TOUSSAINT, Matara, July 12, 1918. Deputy Fiscal.

In the District Court of Matara.

Don Sadiris Samarasingha, Registrar, of Pelena . . . Plan No. 7,858. Vs.

Seiyadu Aliya Marikkar Hadjiar Mohammadu Lebbe Marikkar, Wedarala, and wife Defendants.

NOTICE is hereby given that on Friday, August 16, 1918, at 1 o'clock in the afternoon, will be sold by public auction at the premises the following mortgaged property. viz. :-

(1) The undivided 1 part of the remaining fruit trees and soil (save and except the planter's } share of the new fruit trees) of the land called Bandurahena, in extent about 1 acres, situated at Kottegoda in Weligama; and bounded on the north by owita, east by Pangutottamwatta, south by Madamagewatta and Baranimarathaditottamwatta, and west by wela. Valued at Rs. 300.

(2) The undivided 1 part of all the fruit trees and of soil of the eastern portion, in extent about I rood, and of the buildings standing thereon of Haliakoratuwa and of northern 1 portion of the land called Dollisamtottam, both adjoining each other and forming one land, containing in extent about 1 an acre, situated at Galbokka; and the eastern portion is bounded on the north by road, east by i portion of Rilapaluwatta and Pokunenpita, Rilapalawatta,

south by the central portion of the land called Dollisamtottam, and on the west by the remaining portion of same land. Valued at Rs. 600.

(3) The planter's $\frac{1}{2}$ share of the fruit trees of first plantation and the undivided $\frac{1}{2}$ part of paraveni fruit trees and soil (save and except the planter's $\frac{1}{2}$ share of the fruit trees of second plantation) of the land called Digapota, in extent about $\frac{1}{2}$ an acre, situated at Galbokka; and bounded on the north by Anchmarataditottam, east by Hokkanwatta and Perumatottam, south by ela, west by Salmattapadiya and Dandiyalebbetottam *alias* Kaluamala Marikkargekella. Valued at Rs. 250.

(4) The soil and all the fruit trees of the southern portion, in extent about 1 rood, which is divided and separated for the $\frac{1}{2}$ share of the land called Dollisamtottam, situated at Galbokka aforesaid; which said portion is bounded on the north by the full of the central portion of same land, east by the land called Rilapaluwa, south by Settiatottam, and west by Mandadigewatta. Valued at Rs. 400.

(5) The undiveded $\frac{1}{2}$ part of all the fruit trees and of soil of the land Danketiya, in extent 2 roods 27 13/100 perches, situated at Bonhettimulla; and bounded on the north by Uswatta, east by Pelawatta *alias* Tangatchitottam, south by Radagewatta *alias* Reindagewatta, west by owita land. Mahapittaniya, together with the rents thereon. Valued at Rs. 250.

Thursday, August 22, 1918, at 1 P.M.

(6) The undivided $\frac{1}{2}$ part of the field called Kottatakumbura *alias* Kottawattekumbura, in extent 1 amunam of paddy and of allits appurtenances, situated at Horagoda; and bounded on the north by Welage Balappuwa and Ambagahakumbura, east by Horagalagewatta, south by Welakumbura, and west by doowa and deniya. Valued

at Rs. 360. (7) The undivided $\frac{1}{2}$ part of the field Korahiladeniya in extent about 15 kurunies of paddy and all its appurtenances, situated at ditto; and bounded on the north by Sinhalagewatta and Korahilawatta, east by Korahilagodehena, south by Korahilagodehena, and west by Kiralagahamulla. Valued at Rs. 75.

(8) The undivided 1 part of the field Pinnulla, in extent about 6 kurunies of paddy, and all its appurtenances, situated at ditto; and bounded on the north by Tewatta, east by Pinnulledeniya, south by Delgahakumburahena, and west by Pettandiyakumbura. Valued at Rs. 30.

Writ amount Rs. 2,261, with legal interest on Rs. 2,000 from April 30, 1918, till payment, and Fiscal's charges.

Deputy Fiscal's Office,	J. R. TOUSSAINT,
Matara, July 12, 1918.	Deputy Fiscal.

In the Court of Requests of Matara.

The kind called Migahawatta or Wadugedera, situate at Polwatta; and bounded on the north by Podduwawatta, east by Benmugederawatta, south by Kurunakiyawatta, and on the west by Samarawiragegederawatta, and all the buildings standing on the said land. Valued at Rs. 2,900.

Writ amount Rs. 128.82, and Fiscal's charges.

Deputy Fiscal's Office,	J. R. Toussaint,
Matara, July 9, 1918.	Deputy Fiscal.
In the District Cou K. L. M. M. Muttiah Chetty of C No. 48,788. Vs.	Colombo Plaintiff.
J.W. Samaraweers of Weligam	a Defendant.
NOTICE is hereby given tha	at on Saturday, August 17,
1918, at 1 o'clock in the aftern	oon, will be sold by public

auction at the premises the right, title, and interest of the said defendant in the following property, viz. :--

1. The soil and fruit trees of the land Awariyawatta, in extent 20 acres, and all the buildings standing thereon, situated at Kapparatota in Weligam korale; and bounded on the north by Induruwegewatta and Ihaladeniya, on the east by seashore, on the south by residing garden of D. C. Lorensuhewa, seashore, and Bandarawatta, on the west by Danpittaniya and Sahabanduwatta. Valued at Rs. 25,000.

2. The soil and fruit trees of the land Bandarawatta, in extent 3 acres at ditto; and bounded on the north by Awariyawatta, on the east by a portion of the same land belonging to S. P. Don Bastian, Vidane Arachchi, on the south by seashore, and west by Sattambigewatta. Valued at Rs. 3,000.

at Rs. 3,000. 3. The soil and fruit trees of the land Sattambigewatta, in extent 2 acres at ditto; and bounded on the east by Bandarawatta, west by Sahabanduwatta, on the south by land called Lunijjakaduwa, on the north by Awariyawatta. Valued at Rs. 2,000.

4. The soil and fruit of the land called Lunijjakaduwa, in extent $\frac{1}{2}$ an acre, at ditto ; and bounded on the north by Sattambigewatta, south by seashore, east by Bandarawatta, on the west by Sahabanduwatta. Valued at Rs. 500.

5. The land called Gedigelangasarangugewatta, in extent 1 of an acre, at Karaweediya; and bounded on the north by Anairthemutta watta, on the east and south by high road, on the west by Hettimudiyansegewatta and the buildings standing thareon. Valued at Rs. 500.

These lands to be sold subject to the claim in concurrence of the creditor in District Court, Colombo, writ No. 48,789.

Writ amount Rs. 9,434 22, with interest thereon at 9 per cent. per annum from October 10, 1917, till payment in full, less Rs. 240 43 recovered, and Fiscal's charges.

	-
Deputy Fiscal's Office,	J. R. TOUSSAINT,
Matara, July 13, 1918.	Deputy Fiscal.

In the District Court of Colombo.

John William Samaraweera of Primrose Hill Weligama,

presently of Cinnamon Gardens, Colombo ... Defendant. NOTICE is hereby given that on Friday, August 9, 1918, commencing at 3 o'clock in the afternoon, will be sold by public auction at the premises the following mortgaged property as one land, viz. :--

(1) All that allotment of land called Udawilakumburadeniya alias Horagahawiladeniya, situated in the village Udukawa in eligam korale, in the District of Matara, Southern Province; and bounded on the north by land described in plan No. 121,673, north-east by land described in plan No. 121,073 and land claimed by S. Don Cornelis Appu and others, south-east and south-west by land said to belong to the Crown, north-west by land claimed by Don Cornelis Appu and others; containing in extent 1 acre 2 roods and 12 perches. Valued at Rs. 150.

(2) All that allotment of land called Udawilakumburaowita, situated at Udukawa aforesaid; bounded on the west and north by land claimed by Punchibaba and others, north-east by land described in plan No. 121,675, east and south-east by land claimed by S. Don Cornelis Appu and others, and on the south-west by land described in plan No. 121,674; containing in extent 1 acre 2 roods and 14 perches. Valued at Rs. 150.

(3) All that allotment of land called Udawilawattedeniya, situated at Udukawa aforesaid; bounded on the north by land described in plan No. 121,677, east by lands described in plans Nos. 121,678 and 121,676, south by land claimed by S. Don Cornelis Appu and others, south-west by land described in plan No. 121,673, and on the west by land claimed by Punchibaba and others; containing in extent 2 roods and 5 perches. Valued at Rs. 100.

(4) All that allotment of land called Udawilawattedeniya, situated at Udukawa aforesaid; bounded on the north by land described in plan No. 121,678, south-east by land said to belong to the Crown, south-west by land claimed by S. Don Cornelis Appu and others, and on the west by land described in plan No. 121,675; containing in extent 2 roods and 7 perches. Valued at Rs. 75. (5) All that allotment of land called Kosgahahena, situated at Udukawa aforesaid; and bounded on the north by land described in plan No. 111,233, east by a water-course and land claimed by natives, south by a road, south-west by land claimed by natives and by Galamunewela, and on the north-west by land described in plan No. 111,232; containing in extent 59 acres and 1 rood. Valued at Rs. 1,850.

(6) All that allotment of land called Kosgahahena, situated at Udukawa aforesaid; and bounded on the north by Kitulgahaudumulla and land said to belong to the Crown, east by land described in plans Nos. 111,233 and 111,231, south by land described in plan No. 111,231, south-west by Galamunewela and Hinirandolakumbura, land said to belong to the Crown, and on the west by Kitulgahaudumulla; containing in extent, exclusive of the water-course passing through the land, 138 acres. Valued at Rs. 13,800.

(7) All the alletment of land called Kosgahahena, situated at Mukhra aforesaid; bounded on the north by land said to belong to the Crown and Mahadola, north-east and east by land said to belong to the Crown, south-east by land said to belong to the Crown, land described in plan No. 111,234, and water-course, south by land described in plan No. 111,231, and on the west by land described in plan No. 111,232 (exclusive of Maladola passing through the land); containing in extent 107 acres. Valued at Rs. 10,700.

(8) All that allotment of land called Batadolahena, situated at Udukawa aforesaid; and bounded on the north and north-east by a road, east by land described in plan No. 121,679, south-east by land said to belong to the Crown, south-west by land said to belong to the Crown and land described in plan No. 121,676, and on the west by land described in plan No. 121,675 and 121,677; containing in extent 17 acres 1 rood and 34 perches. Valued at Rs. 2,100.

(9) All that allotment of land called Batadolahena, situated at Udukawa aforesaid; and bounded on the north by a road, east and south-east by land described in plan No. 121,678, south by land described in plans Nos. 121,678 and 121,675, south-west by lands described in plan No. 121,675 and land claimed by Punchibaba and others, and on the west by lands claimed by Punchibaba and others; and Don Thiyadoris Samaraweera, Notary, and others ; containing in extent 3 acres 1 rood and 29 perches. Valued at Rs. 320.

(10) All that allotment of land called Puwakgahawilahena situated at Udukawa aforesaid ; and bounded on the northeast by a road, east and south by land said to belong to the Crown, and on the south-west and north-west by land described in plan No. 121,678 ; containing in extent 2 acres 3 roods and 24 perches. Valued at Rs. 330.

(11) All that allotment of land called Wila-addarahena, situated at Udukawa aforesaid ; and bounded on the northeast by land said to belong to the Crown and a path, east by a path, south by a road, west by land claimed by natives and water-course, and on the north-west by a water-course and land described in plan No. 111,232; containing in extent 23 acres 2 roods and 14 perches. Valued at Rs. 2,760.

(12) All that allotment of land called Batta-addaragodella, situated at Udukawa aforesaid; bounded on the east by land described in plan 111,234, south by land described in plan No. 140,596 and Batadolakumbura claimed by D. J. Samaraweera and others, south-west and west by Batadolakumbura claimed by D. T. Samaraweera and others; containing in extent 1 rood and 23 perches. Valued at Rs. 60.

(13) All that allotment of land called Batadolagodella, situated at Udukawa aforesaid ; and bounded on the north by land described in plan No. 140,595, east by land described in plan No. 111,234, south by a road, and on the west and north-west by Batadolakumbura claimed by D. T. Samaraweera and others ; containing in extent 1 rood and 27 perches. Valued at Rs. 60.

(14) All that allotment of land called Udawelawatta, situated at Udukawa aforesaid; and bounded on the east by Pitakoratuwa, west by Horagahawila and deniya, and north by Udawelakumbura, and on the south by ditch. Valued at Rs. 250.

(15) All that allotment of land called Batadola, situated at Udukawa aforesaid; and bounded on the north by Rasiwattata-aiytideniya and watta, east and west by Rasinwatta, and on the south by Udawelakumbura. Valued at Rs. 30. (16) All that allotment of land called Udawelawattedeniya, situated at Udukawa aforesaid; and bounded on , the east and north by jungle, west by Udawelakumbura, and , on the south by Udawelewatta; containing in extent 1 pelaof paddy sowing extent. Valued at Rs. 100.

(17) One twenty-fourth part or share of the field called Udawelakumbura, situated at Udukawa aforesaid; bounded on the east by jungle, north by Horagahawila, south by minor road, and on the west by the jungle; containing about 1 amunam of paddy sowing extent. Valued at Rs. 10. (18) All that allotment of land called Bakiniketiya

(18) All that allotment of land called Bakiniketiyaegodahagodawatta, situated at Udukawa aforesaid; and bounded on the west by Dola-ana, south by Bakiniketiya, east and north by Roseneath garden. Valued at Rs. 25. (19) All that allotment of land called Udawelawattapita-

(19) All that allotment of land called Udawelawattapitakoratuwa, situated at Udukawa aforesaid; bounded on the east by Puwakdola, west by ditch, Udawelawatta, and north by Udawelakumbura, and on the south by jungle. Valued at Rs. 40.

(20) A portion in extent about 2 pelas of paddy sowing, share of a portion in extent, 38 kurunies of paddy sowing, valued at Rs. 1,000, from.and out of the field called Udawelakumbura, situated at Udukawa aforesaid ; bounded on the east by Udawelawatta belonging to the notary, and jungle, west by high road, north by high road and jungle, and on the south by Horagahawilakumbura; containing about 5 bags of paddy sowing extent ; all which said several allotments of land adjoining each other and form one property and are according to the deed No. 649 dated May 26, 1915, and attested by S. T. Weerasingha, Notary Public, described as being bounded on the north by Crown land, on the east by Samaraweera Aramaya Jayawickramaunnehegeidama and Puwakgahawila, on the south by M. S. Gooneratne's land, and on the west by Bakniketiyagalamuna and Kitulgahaudumulla; and contains in extent 400 acres more or less, which said estate or property in according to a recent admeasurement and survey plan thereof dated September, 1915, made by J. D. D. Neise, Surveyor, and plan No. 733 dated July 4, 1916, made by A. R. Savundaranayagam, Surveyor; described as being bounded on the north by lands described in title plans Nos. 138, 394, 162, 190, 171, 679, title plans Nos. 148,094, 97,737, 97,736, and 122,286, and on the south by lands described in title plans Nos. 137,363 and 137,364, and on the west by Galamuna. wela, Kosgahahena, Mirirandolakumbura, and Kitulgahaudumulla ; and contains in extent 371 acres and 39 perches. Valued at Rs. 33,910.

Amount Rs. 65,775, with interest on Rs. 60,000 at 15 per cent. per annum from October 12, 1917, to November 2, 1917, and thereafter further interest on the aggregate amount at the rate of 9 per cent. per annum till payment in full, and costs.

Deputy Fiscal's Office, Matara, July 15, 1918. J. R. TOUSSAINT, Deputy Fiscal.

Northern Province.

In the Court of Requests of Jaffna.

Murugesu Mootoocumaru of Araly East Defendant.

NOTICE is hereby given that on Friday, August 16, 1918, at 10 o'clock in the forenoon, will be sold by public auction, at the spot, the right, title, and interest of the said defendant in the following property for the recovery of Rs. 267, with interest at the rate of 12 per cent. per annum from November 2, 1917, till payment in full, and Rs. 27.58 being costs of suit, and poundage and charges, viz. :--

In a piece of land situated at Araly South called Inthansi, containing or reputed to contain in extent 45% lachame of varagu culture; bounded or reputed to be bounded on the east by the property of Chittampalam Veluppillai, north by the property of Vaitilingam Sathasivam and Muttiahpillai Somasuntherem and others, west by the property of Vaitilingam Sathasivam and Sivakamasunthani Ammewife of Kandiah, and others, and on the south by the groperty of Sithamparappillai Sababathy.

Fiscal's Office,

Jaffna, July 11, 1918.

A. ARIAOVIA

Eastern Province.

In the District Court of Batticaloa.

E.M. Noogutampi of Puliyantivu......Plaintiff. No. 4,523. Vs.

A. M. S. Sinnalevvai Marakayer of Kattancudy...Defendant. NOTICE is hereby given that on Tuesday, July 30, 1918, at 9 o'clock in the morning, will be sold by public auction, at the spot, the right, title, and interest of the said defendant in the following properties, viz. :-

A garden belonging to the defendant, situated at Puliyantivu in Manmunai pattu; and bounded on the east by road, west by the gardens of Kasin and another, north by the garden of Kasin, south by the hospital premises belonging to the Wesleyan Mission; in extent eastern side 6 fathoms and 1 ft., western side 7 fathoms and 1 ft., northern side 21 fathoms and 5 ft., southern side 25 fathoms and 1 ft., house and produce.

Saturday, July 27, 1918, at 9 A M.

2. A paddy land called Palayaveli, situated at Kondavandavan in Naducadu in Sammanturai pattu; and bounded on the north by Vaddivelyodaivaikkal, south by Manelputtyvayal and limit of the field of Sintaturai Sinnapillai, east by stream, west by odai ; in extent 48 acres, with halting places, inlets, outlets, and water rights.

Wednesday, July 31, 1918, commencing at 9 A.M.

3. The central portion of the estate called Palayatotam, situated at Talancuda in Manmunai pattu; and which central portion is bounded on the north by the other share of this belonging to A. Asiatumma, south by the other share of this belonging to M. K. Ahamadulevvai, east by road, west by jungle land; in extent from north to south eastern side 16¹/₄ fathoms, western side 17¹/₄ fathoms, east to west northern side 137 fathoms, southern side 144 fathoms, with coconut trees and produce.

4. The northern portion of the estate called Puthuyathennamtotam; and which northern portion is bounded on the north by the southern limit of Mankattutotam, south by the limit of the estate of M. K. Ahamadolevvai Marakayer, east by road, west by jungle land; in extent from north to south eastern side 48 fathoms, western side 264 fathoms, east to west northern side 138 fathoms, southern side 140 fathoms, coconut trees and produce.

The northern half share out of the western half share 5. called Kanthaddivalavu, situated at Kattancudy in Manmunai pattu; and which northern half share is bounded on the north by the garden of Sinnalevvai Marakayer valavu, south by the other share of this belonging to Aliar, east by the garden of Mariampillai, west by lake shore ; in extent from north to south 7 fathoms, east to west 123 fathoms, with coconut trees and produce.

6. The southern portion of a garden called Kanthaddyvalavu, situated at Kattancudy in Manmunai pattu; and which outhern share is bounded on the north by the garden of P. H. Meerasaibo, south by lane, east by the garden of Mariampillai, west by lake shore ; in extent from north to south 7 fathoms, east to west 12³/₄ fathoms, with coconut trees and produce.

7. A garden called Sinnapalliadivalavu, situated at Kattancudy; and bounded on the north by the garden of Pattumma, south and east by lanes, west by lane and garden of Meeralevvai ; in extent 8 perches.

Judgment Rs. 2,719.20.

Fiscal's Office. S. O. CANAGARATNAM, Batticaloa, July 9, 1918. Deputy Fiscal.

North-Western Province.

In the District Court of Puttalam.

- R. L. V. Subramanian Chetty, by his attorney P. R. L. Viathian ChettyPlaintiff. Vs. No. 2,982.
- (1) Mohideen Meera Natchia, widow of Mohamado Ibrahim and (2) Mohamado Ibrahim Mohamado SadaikkuDefendants.

NOTICE is hereby given that on Saturday, August 10, 1918, at 12 o'clock noon, will be sold by public auction at the premises the right, title, and interest of the defendants in and to the following property, viz. :-

The tiled boutique bearing assessment No. 184, situate at Jaffna road, Puttalam town, Puttalam District, in extent from east to west 25 yards, south to north 91 yards; bounded on the north by Kuppe Pitche's boutique, east by Colombo-Jaffna rosa, south by Sinna Colande Allapitche Marikkai's boutique, west by boutique owned by Una Seena Mana Muhamado Cassim Marikar and others, the above land subject to a mortgage.

Amount of writ Rs. 626.75 and interest.

Deputy Fiscal's Office, S. M. P. VANDERKOEN. Puttalam, July 9, 1918. Deputy Fiscal.

In the District Court of Chilaw.

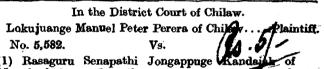
Vs. No. 5.249. Q. I

Defendant. Pathu Muthu of Pulichakulam ...

NOTICE is hereby given that on Saturday! August 17. 1918, at 4 o'clock in the afternoon, will be sold by public auction at the premises the right, title and interest of the said defendant in the following property, viz. :--

The divided lot D in plan No. 2,056 dated June 22, 1917, made by Mr. J. A. C. Corea, Surveyor; and bounded on the north by lot C in the said plan belonging to Warusa Umma, east by high road, south by lot E in the said plan and belonging to Mr. N. J. Martin, and west by land claimed by villagers; containing in extent 2 acres and 381 perches, subject to a lease for 10 years in favour of the 15th defendant. Amount to be levied Rs. 872.99 and poundage. Valuation Rs. 1,530.

Deputy Fiscal's Office, Chilaw, July 12, 1918. CHARLES DE SILVA. Deputy Fiscal.



Maradankulam and another.... Defendants.

NOTICE is hereby given that on Saturday, August 10, 1918, commencing at 4 o'clock in the afternoon, will be sold by public auction at the premises the right, title, and interest of the said defendants in the following property, which have been specially mortgaged, bound, executable by the decree entered in the above case, viz. :-

(1) An undivided 1 of Panamarathaditottam, situate at Maradankulam in Munnessaram pattu of Pitigal korale north in the District of Chilaw; and bounded on the north by portion of this land belonging to Kanawadi Pulle Nallaiah and others, east by fence of land belonging to heirs of Mudalihamy Arachchi and others, south by water-course and land of the heirs of Mudalihamy Arachchi, and west by field, Maduradivay 1 belonging to Thangamma's heirs; containing in extent 2 acres and 2 roods, exclusive of an undivided i share.

(2) The undivided 1 of Pathayathaditottam, situate at Maradankulam aforesaid; and bounded on the north by fence of land belonging to the heirs of Sinnakutti, east by fence of land of Anthony Appuhamy, south by fence of land belonging to the heirs of Sinnakutti and others, and west by footpath; containing in extent 2 acres and 2 roods, exclusive of an undivided i share.

(3) The two contiguous allotments of lands called Kongahakotuwa and Ambagahawatta, situate at Maradankulama; and bounded on the north by Kongahakotuwa. belonging to the heirs of Velappu and others, east by Mahawela, south by land of Juan Fernando and others, and west by Kongahakotuwa belonging to the heirs of Welappu and others; containing in extent 3 acres, exclusive of an undivided i share.

Amount to be levied Rs. 845 25, with interest on Rs. 500 at 1¹/₂ per cent. per annum from September 7, 1910, to November 2, 1916, with further interest at the legal rate till payment in full, and poundage.

Valuation Rs. 2,000. Deputy Fiscal's Office,

Chilaw, July 16, 1918.

CHARLES DE SILVA, Deputy Fiscal.

PART II CEYLON GOVERN	MENT GAZETTE - JULY 19, 1918 435
In the Court of Requests of Chile	Province of Sabaragamuws.
Sarpinu Tissera of Marawila	In the District Court of Ratnapura.
No. 18,483. Vs.	(1) Jane Agnes Sophia Mahawalatenne Jayawardana K
Warnakulasuria Marthelis Daberera of Marawila . Defendant,	Kumarihami, (2) Abraham Obeysekera Jayawar.
NOTICE is hereby given that on Saturday, August 17,	dana, both of BalangodaPlaintins.
1918, at 4.30 o'clock in the afternoon, will be soft by public auction at the premises the right, title, and interest of the	
said defendant in the following property, viz. :	(1) Rosemond Hilda Constance Mahawalatenne Rat- watte Kumarihami, (2) Meegastenne Mackenzie
An undivided ½ share of the land called Timbirigahawatta,	Barnes Ratwatte, both of Balangoda Defendants.
situate at Koswadiya in Yatakalan pattu of Pitigal korale	NOTICE is hereby given that on August 10, 1918 com.
south, in the District of Chilaw; and bounded on the north by land of Ana Kana Savul Hamidu, east by land of Ana	menting as 11 0 clock in the forenoon, win be sold by public
Kana Savul Hamido and dewata road, south by lands of	said plaintiffs in the following property for the recovery of
Nena Muna Ravuthther Saibo and others, and west by high road, containing in extent about 5 acres.	the sum of Rs. 671.17 and poundage, viz. :
Amount to be levied Rs. 140.28, with legal interest on	1. An undivided 1/5 share of the soil and plantations of
Rs. 117 from May, 1918, till payment in full, and poundage.	Mahabandarawatta, now kaywi as Balangodawalewatta of about 16 acres in extent, and of the buildings standing
Valuation Rs. 1500.	thereon; bounded on the north by Noid gewatta, east
Deputy Fiscal's Office, CHARLES DE SILVA,	by old road, south by the road leading to Bombuwa, west by kumbura, situate at Balangoda.
Chilaw, July 16, 1918. Deputy Fiscal.	2. An undivided 1/5 share of the Nindagama called
	Morahela Nindagama, of about 8,000 acres in extent, with
North-Central Province.	all the services and appurtenances thereto belonging; bounded on the north by Weliwaneathweti-ela, east by
	Hadayantenna, south by Olugantota, west by Rassagala,
In the District Court of Anuradhapura.	Kadurugasgoda, situate at Morahela. The above lands have also been seized under two other
Sinna Tamby Thambapillay of Jaffna Plaintiff.	writs of the same number for the recovery of the sums of
	Rs. 615 10 and Rs. 540 19 and poundage, respectively.
	Fiscal's Office,R. E. D. ABEYARATNA,Ratnapura, July 12, 1918.Deputy Fiscal.
S. K. Mohammadu Mastan of Anuradhapura Defendant.	In the District Court of Kegalla.
NOTICE is hereby given that on Saturday, August 10, 1918, at 3 o'clock in the afternoon, will be sold by public	Muhandiramalage Ukku Banda of KukulponePlaintiff
auction at the spot the right, title, and interest of the said	No. 3,699. Vs.
defendant in the following property for recovery of Rs. 1,128 [•] 80, with legal interest on Rs. 995 [•] 80 from January	(1) Horatalpedige Mohotha of Kohambadeniya, (2)
25, 1918, till payment in full :	Punchi Banda, (3) Dingiria, and (4) LentuaAdded defendants.
(1) All that two contiguous allotments of land Nos. 1300	NOTICE is hereby given that on August 24, 1918 at
and 1,300½ called Tissawewakele, bearing assessment No. 444, situated at Tissawewa in Anuradhapura town;	11 o'clock in the forenoon, will be sold by public auction at
and bounded on the north by land described in T. P. 150,877	the premises the right, fitle, and interest of the said 1st, 2nd, and 4th defendants in the following property, viz. :
and Crown land called Tissawewakele, on the east by reser- vation along the road, on the south by land described in	An undivided 1 shares of Mandandekumbura and Bata-
T. P. 159,046, and on the west by Crown land called Tissa-	dombagahamulaliyadda, in extent 1 amunam of paddy
wewakele; and containing in extent 7 acres 1 rood and 15	sowing, situated at Menikkadawara in Kuruwiti pattu east
(2) All those contiguous allotments of land Nos. 1301,	of Bel'gal korale in Kegalla District ; and bounded on the east by limitary dam of Muttettuwakumbura, on the south
13011, and 13011 called Tissawewakele bearing assessment	by ela and garden, on the west by limitary dam of Lekama-
No. 444, at Tissawewa, in Anuradhapura town; and bounded on the north by land reserved and land described	lagekumbura, on the north by bank of Kapugodella. To levy Rs. 669 27, with further damages at Rs. 30 per
in T. P. 159,781, on the east and south by reservation along	annum from the 1st defendant from date of decree.
the road, on the west by lands described in plans Nos. 150,879	Deputy Fiscal's Office, .R. G. WIJETUNGA,
and 150,878; containing in extent 12 acres 3 roods and 2 perches. The above two lands are subject to a mortgage	Kegalla, July 15, 1918. Deputy Fiscal.
thereof by bond No. 204 dated May 25, 1915, and attested	In the District Court of Kegalla.
by D. S. Arumugam, Notary Public, for Rs. 800, with interest thereon at the rate of 12 per cent. from the date	Imbulpitiye Atukorallage Punchi Menika of Mahin-
thereof if interest is paid yearly, and in default of such	kanda
yearly payment at the rate of 15 per cent.	No. 3,974. Vs.
(3) An allotment of land bearing assessment No. 5, with buildings thereon, situated at Puttalam road, in Anuradha-	 (1) Makewitage Baron Perera Appuhany of Morewatta, (2) Karawdeniye Gamarallage Ago Singho of Dera-
pura town, containing about 11 perches in extent; and	niyagala, (3) Diyagoda Aratchillage Mohottihamy of
bounded on the north by Cameron road, on the east by the property of the heirs of Seka Marikar, on the west by the	Nikawelamulla
land of K. R. Sittampalam, and on the south by Puttalam	NOTICE is hereby given that on August 31, 1918, at 12 o'clock in the noon, will be sold by public auction at the
road. Of this an undivided b share belonging to the indement debtor, subject and without projudice to the	premises the right title, and interest of the said plaintiff in
judgment-debtor, subject and without prejudice to the rights of the lessee under an indenture of lease bearing	the following property, viz. :
No. 1,741 dated February 22, 1918, and attested by D. S.	An undivided i Mare of Atukorallage Gammasama, in

extent 40 amunams of paddy sowing, situated at Imbul-pitiya in Panawal korale of Three Korales in the District of Kegalla ; and bounded on the east by rubber estate, on the south by Alutgamage Gammasama, on the west by Panniagammasama and Hathlahegala, on the north by subjer state and Kalugewatta.

To levy Rs. 1,273.02, with poundage.

Deputy Fiscal's Office, Kegalla, July 15, 1918. R. G. WING CONTEN Dep S€.

Fiscal's Office, Anuradhapura, July 15, 1918.

having been paid in advance.

Arumugam, Notary Public, for a term of 31 years, commencing from the said date, and under an indenture of lease bearing No. 841 dated June 18, 1916, and attested by D. S. Arumugam, Notary Public, for a term of 5 years, com-mencing from the said date. The rent for the said terms

> GODWIN DE LIVERA, Deputy Fiscal.



In the District Court of Colombo.

Order Nisi.

Jurisdiction. No. 6,208. In the Matter of the Intestate Estate of the late Jayaweera Aratchige John Appu of Bollate, in the Ragam pattu of Alutkuru korale, deceased.

Modaragamage Don Lorensu Appu of Bollate aforesaid......Petitioner.

And

(1) Pingamage Francina Hami, and (2) Jayaweera Arachchige Ana Hamine, both of Bollate . . Respondents.

THIS matternooming of the isposal before M. T. Akbar, Esq., Additional Disclov Judge of Colombo, on July 11, 1918, in the presence of Mr. J. H. Perera, Proctor, on the part of the petitioner above named; and the affidavit of the said petitioner dated July 10, 1918, having been read:

It is ordered that the petitioner be and he is hereby declared entitled, as the son-in-law of the above-named deceased, to have letters of administration to his estate issued to him, unless the respondents above-named or any other person or persons interested shall, on or before August 1, 1918, show sufficient cause to the satisfaction of this court to the contrary.

July 11, 1918.	M. T. Akbar,
	Additional District Judge.
	rict Court of Colombo.
0	rder Nisi.
Vurisdiction. the late No. 6,319. of No. 8 decease	
New Chetty street, Colo	And 53
(6) Narayanapillai Thi Chetty street. Colombo	aram, (C. Bathiravalu Sinna- Nidarajah) (4) Kathiravalu Favalu Raseletchiney, and agarajah, all of No. 8, New
THIS matter coming Wadsworth, Esq., Addition	on for disposal before William onal District Judge of Colombo, presence of Messrs. Kandaiya & on the part of the petitioner davit of the said petitioner dated
June 19, 1918, having been	n read :
declared entitled, as the wid to have letters of administ unless the respondents abo	petitioner be and she is hereby low of the above-named deceased, ration to his estate issued to her, we named or any other person or a or before August 1, 1918, show
Contrary.	tisfaction of this court to the
June 27, 1918.	tisfaction of this court to the W. WADSWORTH, Additional District Judge.
tionirary. June 27, 1918.	W. WADSWORTH,
June 27, 1918. In the Distric	W. WADSWORTH, Additional District Judge.
June 27, 1918. In the District Testamentary In the Ma June diction. late K No. 6,323: Appu of of Siyar	W. WADSWORTH, Additional District Judge. St Court of Colombo. Mer Nisi. tter of the Intestate Estate of the asthuri Arachielagalage Rapiel Udammita, in the Udugaha pattu ae korale, deceased.
kontrary. June 27, 1918. In the District Or Testamentary In the Ma Junisdiction. late K No. 6,323: Appn of of Siyar Uthuwanpathirannehelag mita	W. WADSWORTH, Additional District Judge. Additional District Judge. Additio
June 27, 1918. In the District Or Testamentary In the Ma Junisdiction. Late K No. 6,323: Appr of of Siyar Uthuwanpathirannehelage mita (1) Kasthuri Arachielagalage gama, by their guardia rannehelage Carolis Ap	W. WADSWORTH, Additional District Judge. St Court of Colombo. St Court of Colombo. Ster Nisi. ther of the Intestate Estate of the asthuri Arachielagalage Rapiel Udammita, in the ddugaha pattu he korale, decessed.

Colombo, on July 4, 1918, in the presence of Mr. A. R. Seneviratne, Proctor, on the part of the petitioner above named; and the affidavit of the said petitioner dated June 20, 1918, having been read: It is ordered that the petitioner be and she is hereby declared entitled, as the widow of the above-named deceased, to have letters of administration to his estate issued to her, unless the respondents above named or any other person or persons interested shall, on or before August 1, 1918, show sufficient cause to the satisfaction of this court to the contrary.

July 4, 1918.

L. M. MAARTENSZ, Additional District Judge.

In the District Court of Colombos



Testamentary Jurisdiction. No. 6,329. In the Matter of the Intestate Estate of the late Welatantrige Siman Boteju of Hokandera, in the Palle pattu of Hewagam korale, deceased.

Welstantrige Devid Boteju of Hokandera.....Petitioner.

THIS matter coming on for disposal before William. Wadsworth, Esq., Additional District Judge of Colombo, on July 5, 1918, in the presence of Mr. A. M. Rupesinghe, Proctor, on the part of the petitioner above named; and the affidavit of the said petitioner dated July 3, 1918, having been read:

It is ordered that the petitioner be and he is hereby declared entitled, as the son of the above-named deceased, to have letters of administration to his estate issued to him, unless the respondents above named or any other person of persons interested shall, on or before August 1, 1918, show sufficient cause to the satisfaction of this court to the contrary.

W. WADSWORTH,July 5, 1918.Additional District Judge.



Order Nisi.

Testamentary Jurisdiction. No. 6,330. In the Matter of the Mast Will and Testament of Joseph Victor Weerasinghe, late of Nuwara Eliya, decased.

THIS matter coming on for diplotal before William Wadsworth, Esq., Additional Diptrict Judge of Colombo, on July 15, 1918, in the presenced Mr. D. E. Wanigasooria, Esq., Proctor, on the part of the petitioner above named; and the affidavits (1) of the said petitioner dated June 13, 1918, and (2) of the attesting Notary dated June 6, 1918, having been read:

It is ordered that the last will and codicil thereto of the above-named deceased of which the originals have been produced and are now deposited in this court, be and the same are hereby declared proved, and it is further declared that the petitioner is the executrix named in the said will and that she is entitled to have probate thereof issued to her accordingly, unless any person or persons interested shall, on or before July 25, 1918, show sufficient cause to the satisfaction of this court to the contrary.

July 15, 1918.

W. WADSWORTH, Additional District Judge.

In the District Court of Colombo in this court be and the same is hereby declared proved, unless the respondents-(1) Kodisin Arachchige Lokuhamy Order Nisi. and husband, (2) Liana Arachchige Siadoris Appu of Gal-Testamentary In the Matter of the Last Will and Tes gomuwa, (3) Kithalawalane Kankanamalage Kechchinona ment of Tanmavarather Kengalanarat. Jurisdiction. of Gaspe-shall, on or before July 29, 1918, show sufficient No. 6,331. nam Sivaram of Sumner place, Borella, cause to the satisfaction of this court to the contrary. in Colombo, deceased. It is further declared that the said Hallawarallage Menchohamy of Galgomuwa be and she is entitled to have Aramogam Thambyah of Slave Island, Coletters of administration to the estate of the deceased above lombo .Petitioner. THIS action coming on for disposal before William Wadsworth, Esg., Additional District Judge of Colomno, on July 10, 1018; in the presence of Messrs. Rajanathan & Raju, Proctors, on the part of the potitioner above named; and the affidavits (1) of the said petitioner dated July 9, 1918, and (2) of the attesting witnesses also dated July 9, 1918, having been read. named issued to her, with copy of the will annexed, unless the respondents above named shall, on or before July 29, 1918, show sufficient cause to the satisfaction of this court to the contrary. 14 0.2 M. S. SRESHTA, June 29, 1918. District Judge. 1918, having been read : It is ordered that the last will of the late Tanmavarather Kengakularatnam Syaram, deceased, of which the original has been produced and is now deposited in this court be In the District Court of Kandy. and the same is hereby declared proved, and it is further declared that the petitioner is the executor named in the said will and that he is entitled to have probate thereof issued to him accordingly, unless and person or persons nterested shall, on or before July 25, 1918, show sufficient Testamentary In the Matter of the Estate of the lat ad dessalegedera Punchikira Yaddessa, de Jurisdiction. No. 3,410. ceased, of Madadeniya. THIS matter coming on for disposal before Felix Reginald Dias, Esq., District Judge of Kandy, on May 30, 1918, in the presence of Messrs. Beven and Leven, on the part of the petitioner Yaddessalegeden Thegri Ukku of Kandan-hena; and the affidevit of the said petitioner dated Decem-ber 4, 1917, having seen rad: loause to the satisfaction of this court to the contrary. W. WADSWORTH, July 10, 1918. Additional District Judge. It is ordered that the petitioner Yaddessalegedera In the District Court of Colomba. Dingiri Ukku be and she is hereby declared entitled to Order Nisi. letters of administration to the estate of the deceased, Testamentary In the Matter of the Intestate E Yaddessalegedera Punchikira Yaddessa above named, tte of Jurisdiction. Sally Mitchell Vanderstraaten of Lawrie's unless the respondents Wattappolawatte Dugganna Panikkiyale Godagandeniyegedera Surangana and Wattappola-No. C/6,332. road, Bambalapitiya, widow, deceased. watte Dugganna Panikkiyale Godagandeniyegedera Guna-Hector Skinner MacKenzie of Colombo Petitioner. mala alias Siridara, both of Mathgomuwa, the 1st respondent Vs. by her guardian ad litem the 2nd respondent shall, on or (1) James Skinner MacKenzie of Stenton Manse, Presbefore June 27, 1918, show sufficient cause to the satisfacton Kirk, Scotland, (2) Hugh Gallie MacKenzie of tion of this court to the contrary. ton Kirk, Scotland, (2) Hugh Gallie MacKenzie of Auburn Grove, Victoria, Australia, (3) Isabella Ross Deane of Elgin street, Victoria, Australia, widow, (4) Elizabeth Ikinner Gill of Auburn Grove, Victoria, Australia, widow, (5) Engelbert Hugh Vanderstraaten of Galle, (6) Margaret Loos, wife of (7) Frederick Christian Loos, both of Colombor-2, Respondents. THIS matter coming on for Assessal before Maas Thajoon Akbar, Esu., Acting Ad Kabar Pasty Judge of Colombo, on July 12, 1918, in the presence of Messrs. F. J. and G. de Saram, Proctors, on the part of the petitioner above named; and (1) the affidavit of the said petitioner dated July 10, FELIX R. DIAS, 3 May 30, 1918. District Judge. Date of showing cause extended to July 25, 1918. FELIX R. DIAS, District Judge. and (1) the affidavit of the said petitioner dated July 10, In the District Courtsof Kandy. 1918, and (2) minutes of consent from the 2nd, 3rd, and 4th respondents, the 1st respondent, and the 5th, 6th, and 7th Order Nisi. respondents dated respectively October 17, 1917, March 6, Testamentary In the Matter of the Estate of the late 1918, and June 17, 1918, having been read: It is ordered Galappatti Merenchige Charles Singhe, deceased, of Bagatuluwa in Ambaganuwa Jurisdiction. that the said Hector Skinner MacKenzie, as a nephew of No. 3,415. the said Sally Mitchell Vanderstraaten, deceased, is entitled korale of Uda Bulatgama. to administer the estate, and that letters of administration be issued to him accordingly, unless any person or persons interested shall, on or before July 25, 1918, show sufficient THIS matter coming on for disposed before Felix Reginald Dias, Esq., District Judge of Karly, on February 28, 1918, in the presence of Mr. A. H. Jan Langenberg, Proctor, on the part of the printional Duhyabaduge Nandias Appu of Bagatuluwa aforsaid; and the affidavit of the said peti-tioner dated December 20, 1917, having been read: cause to the satisfaction of this court to the contrary. M. T. AKBAR, July 12, 1918. Acting Additional District Judge. In the District Court of Negombo. It is ordered that the petitioner above named be and he is hereby declared entitled to letters of administration 🕻 Qrder Nisi declaring Will proved 🖌 🛃 . • the estate of the said deceased, as his brother-in-law, unles (1) Duliyabaduge Susan Nona, (2) Duliyabaduge Cecilia Nona, (3) Duliyabaduge Sugata Dasa by their guardian Testamentary the Matter of the Joint Last Wi Jurisdiction. stament of Kodisin Arachenige John No. 1,721. Sinno, decessed, of Calgomuwa, and of his wife Kithan at the Kankanamalage Kechchinona of Calgomuwa, and of THIS matter coming on irrelisposal before Mrs. Sreshta, Esq., District Judge of Vegombo, on oune 29, 1918, in the presence of Messrs. Silva & Perera, Proctors, on the part of the petitioner H llawarallage Menchohamy of Galgomuwa and the affidewits (1) of the petitioner (2) of the Netwy and ad litem Duliyabeiluge Siman Silva, all of Koggala in Talpe pattu, Galle, shall, on or before March 28, 1918, show sufficient cause to the satisfiction of this court to the contrary. FELIX R. DIAS, District Judge. and the affidavits (1) of the petitioner, (2) of the Notary and This Order Nisi is extended and re-issued for July attesting witnesses dated June 20, 1918, having been read : 1918.

It is ordered that the will of K. John Sinno, deceased, and wife Kechchinons, dated June 14, 1913, and now deposited

June 27, 1918.

437

In the District Court of Kandy. Order Nisi.

Testamentary In the Matter of the Estate of the late Jurisdiction. Illukmaliadde Aratchillegedera Mudali-No. 3.442: hamy, Korala, deceased, of Wariapola.

THIS matter coming on for disposal before Felix Reginald Dias, Esq., District Judge of Kandy, on June 27, 1918, in the presence of Mossrs. Wijegoonewardene & Wijayatilake on the part of the petitioner Illukmaliadde Aratchillegedera alias Palletenne Mudianselegedera Dingiri Banda, Korale Aratch'lla, of Wariapola ; and the affidavit of the Korale Aratchila, of Wariapola; and the amagine of the said petitioner dated May 30, 1918, heying been read: It is ordered that the petitioner Hummaliadde Aratchille-gedera alias Palletenne Middinselegedera Dingiri Banda, Korale Aratchila, arandine is hereby declared entitled to letters of administration to the estate of the deceased above named, unless the respondents—(1) Yapamudiansele Ukku Menika of Warapola, (2) Illukmaliadde Aratchille alias Palletenne Mudianselq Tikiri Menika of Matale, (3) Illukmaliadde Aratchille alias Palletenne Mudiansele Ukku Menika of Wariapola, (4) Illukmaliadde Aratchille alias Palletenne Mudiansele Rammenika of Wariapola, (5) Illukmaliadde Aratch'lle alias Palletenne Mudiansele Punchi Banda, (6) Illakmaliadde Aratchille alias Palletenne Mudiansele Mutu Handa, (7) Illukmaliadde Aratchille alias Palletenne Mudiansels Palingu Menika, (8) Illukmaliadde Aratchille alias Palletenne Midiansele Medduma Banda, all of Wariapola—or any person on persons interested shall, on or before July 25. 1918, show sufficient cause to the satisfaction of this court to the contrary

June 27, 1918.

FELIX R. DIAS, District Judge.

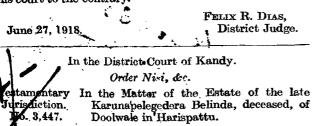
In the District Court of Kandy.

Order Nisi.

utisdiction. No. 3,444.

estamentary In the Matter of the Estate of the late Don Sedris Mayadunne, deceased, of Alawatugoda.

THIS matter coming on for disposal before Felix Reginald Dias, Esq., District Judge of Kandy, on June 27, 1918, plas, Esq., District Judge et Bandy, on June 27, 1918, in the presence of Messrs. Wijegoonewardene & Wijaya-tilake, on the part of the retitioner Jacodage Francina Hamine alias Mayadunne Hamine et Alawaturoda; and the affidavit of the sed retitioner dated tune 5, 1918, having been read: It sordered that petitioner Jagodage Francina Hamine alias Mayadunne Hamine of Alawatugoda be and she is hereby acclared entitled to letters of administration to the state of the deceased Don Sedris auministration to the petate of the deceased Don Sedris Mayadunne, unless the respondents—(1) Thosawatie Maya-dunne, (2) Piyasena Mayadunne, (3) Somawatie Mayadunne, (4) Wirasena Mayadunne, (5) Dullesena Mayadunne, (6) Wijesena Mayadunne, (7) Jagodage Don Hendrick Appuhamy, all of Alawatugoda, the 1st to 6th respondents by their guardian ad litem the 7th respondent - shall, on or before July 25, 1918, show sufficient cause to the satisfaction of this court to the contrary.



THIS matter coming on for disposal before Felix Reginald Dias, Esq., District Judge of Kandy, on July 8, 4918, in the presence of Messrs. R. W. Jonkhass & Co. Proctors, on the part of the petitioner, Kaunapelegedere Pusumba of Doolwale; and the antilavit of the said petitioner Karuna-pelegedere Pusumba dated July 8, 1918, and his petition merving that he may be canted latters of administration to praying that he may be granted letters of administration to the estate of the deceased above named as an heir of the said deceased, having been read :

It is ordered that the said petitioner Karunapelegedere Pusumba be and he is hereby declared entitled to letters of administration to the estate of the deceased above named Karunapelegedere Be'inda, unless the respondents-(1) Kasunapelegedere Horatella, (2) ditto Pasindu, (3) ditto Hapumälie, all of Doolwale, or any person or persons interested shall, on or before August 1, 1918, show sufficient cause to the satisfaction of this court to the contrary.

FELIX R. DIAS, Jnly 8, 1918. Dis rict Judge. In the District Court of Ga Order Absolute declaring Will rored Testamentary In the Matter of the Law Will and Testa-Jurisdiction. ment of Don Pedris de Silva Nagaha-

No. 4,892. watte Appuhamy, deceased, of Bope.

THIS matter coming on for disposal before L. W. C. Schrader, Esq., District Judge of Galle, on June 6, 1918, in the presence of Mr. W. P. Amarasinghe, Proctor, on the part of the petitioners (1) Don Cornelis de Silva Nagaha. part of the petitioners (1) Don Uorgens de Silva Nagana-watte Appuhamy, (2) Don Allis de Silva Nagahawatte Appuhamy; and the affidavit of the 1st petitioner dated April 16, 1918, having been read: Ut is ordered that the will of Don Pediris de Silva Nagahawatte Appuhamy, deceased, dated September 40, 1905, filed in testamentary case No. 3,923 of this court, be and the same is hereby declared proved.

It is further ordered that the said petitioners (1) Don Carolis de Silva Nagehawatte Appuhamy, (2) Don Allis de Silva Nagahawatte Appuhamy, are the executors named in the said will, and that they are entitled to have probate of ame issued to them accordingly. the

L. W. C. SCHRADER, June 6, 1918. District Judge.

Extended for publication for July 25, 1918.

July 4, 1918.

L. W. C. SCHRADER, District Judge.

In the District Court of Magara

Order Nisi. Testamentary In the Matter of the Istate of the late Işmail Lebbe Markar Noor deceased, of Kadeweediya Jurisdiction. ni Umma, No. 2,4:5.

THIS matter coming on for disposal before J. C. W. Rock, Esq., District Judge of Weber, on July 1, 1918, in the presence of Messrs. Recureman, Proctors, on the part of the petitioner Pawalakkodi Ismail Lebbe Markar Matticham Idross Lebbe Markar Hadjiar of Kadeweediya; and the affidavit of the said petitioner dated June 17, 1918, having been read: It is ordered that the said petitioner, as widower of the deceased above named, is entitled to have letters of administration issued to him accordingly, unless the respondent Lewana Markar Mohamadu Sahidu of Kadeweediya, Matara, shall, on or before August 1, 1918, show sufficient cause to the satisfaction of this court to the contrary.

July 1, 1918.

J. C. W. ROCK, District Judge.

state of the late

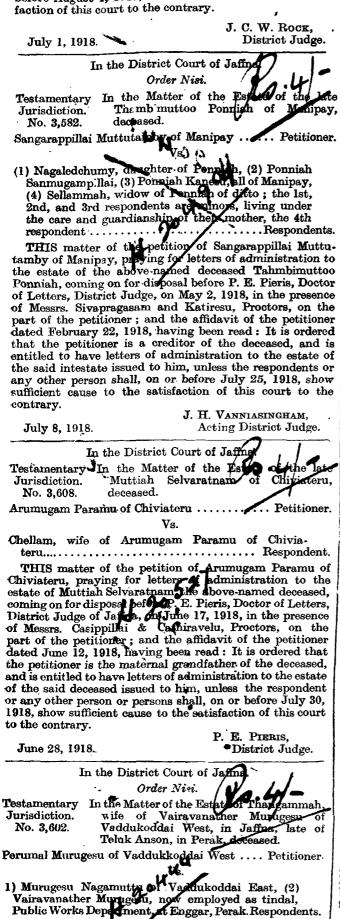
deceased, of

In the District Court of Matara, Order Nisi.

Testamentaiv Juindietinn. Say-9 450. Dondra. In the Matter of the Sayakkara Mestrigey Carolis

THIS matter coming on for disposable fore J. C. W. Rock, Esq., District Judge of diatara, on July I, 1918, in the presence of Messrs. Terminan, on the part of the petitioner Pratapa Sayetkerany Nonai Hami of Dondra; and the affidavit pi the said petitioner dated May 29, 1918, having been real. It is ordered that the said petitioner, as widow of the deceased above named, is entitled to have letters of administration issued to her accordingly, unless respondents, viz. :--(1) Sayakkara Mestrigey Mendis, (2) ditto Alice, (3) ditto B umpi, (4) ditto Punchihamy, allof Dondra, (5) Pratapa Sayakkaragey Charlis-shall, on or before August 1, 1918, show sufficient cause to the satisfaction of this court to the contrary.

It is further ordered that the said 5th respondent be appointed legal guardian *ad litem* over 1st, 2nd, 3rd, and 4th respondents junless the said respondents shall, on or before August 7, 1918, show sufficient cause to the satisfaction of this court to the contrary.



THIS matter of the petition of Perumal Murugesu of Vaddukoddai West, praying for letters of administration to the estate of the above named deceased Thang immah, wife of Vairavanather Murukesu, coming on for disposal before P. E. Pieris, Doctor of Letters, District Judge, on May 31, 1918, in the presence of Mr. S. Sittampalam, Proctor, on the part of the potitioner : and the affidavit of the said petitioner dated May 27, 1918, having been read: It is ordered that the petitioner be and he is hereby declared entitled, as one of the heirs of the said deceased, to administer the estate of the said deceased, and that letters of administration do issue to him accordingly, unless the respondent, above named or any other person shall, on or before June 25, 1919, show sufficient cause to the satisfaction of this court for the contrary.

e	faction of this court for the contrary.
	June 6, 1918. P. E. PIERIS, District Judge.
	Time to show cause extended to ugust 12, 1918.
	P. E. PIERIS, District Judge.
	In the District Court of Jaffna.
•	Order Nisi.
	Testamentary In the Matter of the Estate of the late Jurisdiction. Vairavan Paraman of Sulipuran, No. 3,596. deceased.
, ,	Murugan Velan of SulipuramPetitioner. Vs.
	 (1) Thankam, wife of Velan of Sulipuram, (2) Nagamma, daughter of Paraman of ditto, (3) Paraman Sathasivam of ditto, (4) Latchumy, daughter of Paraman of ditto, (5) Vairavan Ponnan of ditto; the 4th respondent a minor by her guardian ad litem the 5th respondent
	In the District Court of Jeffna.
	Order Nisi.
	Testamentary Jurisdiction. No. 3,616. No. 3,
ĺ	Karthikesar Ponniah of Vannarponnai West Petitioner.
	V s.
	Kuppammal, daughter of Ponniah, a minor, by her guardian ad litem Vaitianather Kantaiyah of Nallur
	THIS matter of the petition of Karthikesar Ponniah of Vannarponnai West, praying for letters of administration to the estate of the above thined deceased. Retnamma, wife of Ponniah of Vandarponnai West, coming on for disposal before P. P. Vieris, Doctor of Letters, District Judge, on July 4; 1918, in the presence of Mr. K. Siva- pirakasam, Proctor, on the part of the petitioner; and the affidavit of the petitioner dated June 24, 1918, having been read: It is declared that the petitioner is the lawful husband of the said intestate, and is entitled to have letters of administration to the estate of the said intestate issued to him, unless the respondent or any other person/shall, on or before July 23, 1918, show sufficient cause to the satis-
	faction of this court to the contrary.

July 9, 1918.

J. H. VANNIASINGHAM, Acting District June

440 In the District Court of Chil In the District Court of Jaffna. Order Nisi. Order Nisi. Testamentary In the Matter of the Int ate of the In the Matter of the Estate of the late tamentary Sellam, wife of Alvar Karthikesu, of late Rahimansa of Chilaw, de eased. furisaiction. Jurisdiction. No. 1.200. **NO. 3,617**. Moolai, deceased. John Henry de Costa of Chilaw Petitioner. Alvar Karthikesu of Moolai Petitioner. And Vs. (*) Wayenna, Tena Seeni Mohammado, (2) ditto Navuru Pitter, (3) ditto Savul Hamido, (4) ditto Sella Thangam (5) ditto Thangamuttu, (6) Wappu Marikar Thamy Marikar, all of Chilaw Respondents. (1) Sinnatambal Kanthiah and wife, (2) Achchippillai, and (3) Nagar Arumugam and wife (4) Valliammai, Maijkar Thamy Marikar, all of Chilaw Respondents. THIS matter coming on for disposed before Walter Hugh Bertram Carnery, Esq., District, Hidge of Chilaw, on May 8, 1918, in the presence of Mr. Ew. S. Storer, Proctor, on the part of the petitioner and we named : and the affidavit of the said petitioner and the respondents above named be and he is hereby declared entitled to administer the estate of the deceased above minut, and that letters of administra-tion do issue to one of the respondent, and the Secretary of the District Court be and he is hereby appointed, the Secretary of the District Court be and he is hereby appointed the later of the 2nd and 3rd respondents, who are minors, for the purpose of these pro-ceedings, unless the respondents above named or any other administration to the estate of the said intestate issued to him, unless the respondents or any other person shall, on or efore July 25, 1918, show sufficient cause to the satisfaction of this court to the contrary. P. E. PIERIS. July 3, 1918. District Judge. ceedings, unless the respondents above named or any other person or persons interested shall, on or before June 28, In the District Court of Chilaw. 1918. show sufficient cause to the contrary to the satisfaction Order Nisi. of this court. W. H. B. CABBEBY, **Festamentary** In the Matter of the Intestate Estate and Effects of Warneculasuriya Mahaguruge Mill Fernando, late of Mahawewa, deceard May 8, 1918. District Judge. Jurisdiction. No. 1,202. Date for showing cause is extended till July 23, 1918. By order, C. B. PAULICKPULLE. June 28, 1918. Secretary. The the District Court of Kegate Vs. (1) Warneculasuriya Mahaguruge Philip Fernando of Order Nisi. Testamenta, In the Matter of the Intestate Astate of Rethambura Athanayeka Devarate Walabapitiya, (2) Warneculasuriya Mahaguruge Peduru Fernando of Katuneriya, (3) Warnecula-suriya Patabendige Juan Perera of Katuneriya, (4) No. 581 Mudianselage Bandara Monikay, of Hal-Warneculasuriya Patabendige Martha Perera and pitiya, deceased. her husband (5) Pousiyanu Fernando, both of Lansiher husband (5) Pousiyanu Fernando, both of Lansi-gama, (6) Warneculasuriya Patabendige Veronica Perera and her husband (7) Mirgel Fernando of Lansigama; (8) . If Hestian Perera, (9) W. P. Mar-thinu Perera, (w) W. P. Lazarus Ferera, (11) W. P. Migel Perera, (12) W. P. Lazarus Ferera, (11) W. P. Migel Perera, (12) W. P. Franciscu Perera, 8th to 12th respondent; minors by their guardian ad litem the 3rd respondent : (13) Warneculasuriya Weligampitige Folnel Fernando of Mahawewa, (14) Warneculasuriya Sengampitige Manuel Fernando of Mugunuatawane, (15) Warneculasuriya Marthelis Croos of Thoduwawa. Kalukohowatte Kapuru Mudianselage Loku Banda of Udamakadawara Petitioner. Vs. (15) Warneculasuriya Marthelis Croos of Thoduwawe, (16) Warneculasuriya Veronica Croos and her husband (17) Hugo Fernando, both of Chilaw, (18) Warnecula. suriya Marku Maria Croos and her husband (19) Anthony Fernando of SittamadamaRespondents. THIS matter coming on for disposal before Walter Hugh of the children of Dingri Menikay, the sister of the deceased, is entitled to have letters of administration issued to him Bertram Carbery, Esq., District Judge of Chilaw, on May 29, 1918, in the presence of Mr. E. C. S. Storer, Proctor, to the estate of the said deceased, and that such letters will on the part of the petitioners above named; and the affidavit of the said 1st petitioner dated May 18, 1913, having been read: be issued to him accordingly, unless the respondents or any person or persons interested shall, on or before July 11, having been read : 1918, show sufficient cause to the contrary to the satisfaction It is ordered that the 1st petitioner be and she is hereby declared entitled, as sister and not t of kin of the deceased, to have letters of administration to the estate of the said of this court. H. E. BEVEN, June VI. District Judge. deceased, unless the respondents above named or any other person or persons interested shall, on or before July 30, Time for showing cause is extended for July 23, 1918. 1918, show sufficient cause to the satisfaction of this court to the contrary. H. E. BEVEN, W. H. B. CARBERY, 'hay: a ji May 29, 1918. District Judge. District Judge.