

### Bo rnment Chare

Published by Authority.

7.327 - FRIDAY,MAY 1923. No. 11.

# Part II.—Legal.

Separate paging is given to each Part in order that it may be filed separately.

Draft Ordinances Passed Ordinances Notifications of Criminal Sessions of the Supreme Court ..

Notices from District and Minor Courts Notices in Insolvency Cases Notices of Fiscals' Sales

347 347 348

PAGE

PAGE Notices in Testamentary Actions ... 361 List of Notaries List of Jurors and Assessors Council of Legal Education Notices

#### MINOR COURTS DISTRICT AND NOTICES.

NOTICE is hereby given that the claims made to the 13 brilliants mentioned in the notice published in the Ceylon Government Gazette No. 7,288 of October 13, 1922, having been dismissed, and no further claim having been made, the said 13 brilliants will be sold by public auction at the Police Court, Negombo, on Saturday, May 26, 1923, at 12 noon.

PAGE

NOTICE is hereby given that six motor car side curtains in an oil cloth cover were found on the road near the Inner-Harbour road on April 2, 1923.

If no claimant shall appear or prove his right to the curtains within a period of six months, the same shall be sold by public auction.

W. G. VALLIPURAM, CARL E. ARNDT. Police Court, Police Magistrate. Negombo, May 4, 1923. Trincomalee, May 3, 1923. Police Magistrate. NOTICES OF INSOLVENCY. District Court of Colombo. In the District Court of Colomba n the matter of the insufvency of J. L. M. Hasheen of Dematagoda in Colombo. In the No. 3,182. In the matter of the insolvency of Anthrese No. 3,191. Silva of Baillie street in Colombo. NOTICE is hereby given that a meeting of the creditors of the above-named insolvent will take place at the sitting NOTICE is hereby given that a meeting of the creditors of the above-named insolvent will take place at the sitting of this court on May 22, 1923, for proof of claim of P. R. S. of this court on June 19, 1923, for the grant of a certificate A. R. Arunasalam Pillai. of conformity to the insolvent. By order of court A. E. PERERA, By order of court, A. E. PERERA, Colombo, Ma for Secretary. Colombo, May 2, 1923. for Secretary. Court of Colombo, District In the District Court of Colombo. No. 3,189. In the ma F of the insolvency of Julius Wije-NOTICE is hereby green that a meeting of the creditors of the above-named insolvent will take place at the sitting of this court on May 22, 1923, for proof of claim of S. P. Allapitche Rawther & Brothers In the matter of the insolvency of Mohamado No. 3,215. Lebbe Marikar Mohamado Thahur of Maradana in Colombo WHEREAS M. L. M. Mohamado Thahur has filed a declaration of insolvency, and a petition for the sequestration of his estate has also been filed by M. I. N. A. Caffoor of Kalutara, under the Ordinance No. 7 of 1853: Notice is By order of fourt. A. E. PERERA, Colombo, May 9, 1923. for Secretary. hereby given that the said court has adjudged the said M. L. 347 BI

<u>M</u> Mahamado Thahur insolvent accordingly ; and that two public sittings of the court, to wit, on June 5, 1923, and on June 19, 1923, will take place for the said insolvent to surrender and conform to, agreeably to the provisions of the said Ordinance, and for the taking of the other steps set forth in the said Ordinance, of which creditors are hereby required to take notice.

By order of court, P. DE KRETSER, Colombo, May 4, 1923. Secretary.

In the District Court of Kandy.

No. 1,665. In the matter of the insolvency of Ahamad Lebbe Marikar Abdul Majid of Kandy.

NOTICE is hereby given that a meeting of the creditors of the above-named insolvent will take place at the sitting of this court on June 22, 1923, to consider the granting of a certificate of conformity to the above-named insolvent.

	By order of court,	P. MORTIMER,
Kandy, May 5, 1	.923.	Secretary.

In the District Court of Kandy.

No. 1,668. In the matter of the insolvency of Dr. H. Huybertsz of Kandy.

WHEREAS Dr. H. Huybertsz of Kandy has filed a declaration of insolvency, and a petition for the sequestration of the estate of the said Dr. H. Huybertsz has been filed by one A. R. Carim of No. 9A, Piachaud's lane, Colombo, under the Ordinance No. 7 of 1853: Notice is hereby given that the said court has adjudged the said Dr. H. Huybertsz insolvent accordingly, and that two public sittings of the court, to wit, on June 15, 1923, and on July 6, 1923, will take place for the said insolvent to surrender and conform to, agreeably to the provisions of the said Ordinance, and for the taking of the other steps set forth in the said Ordinance, of which creditors are hereby required to take notice.

By order of court, P. MORTIMER, Kandy, May 2, 1923. Secretary.

In the District Court of Nuwara Eliya holden at Hatton.

No. 9. In the matter of the insolvency of Pana Lana Sana Kana Sabapathy Pillai of Benachie estate, Watawala, and presently of Goodnestone, Rozelle.

NOTICE is hereby given that a meeting of the creditors of the above-named insolvent will take place at the sitting of this court on May 25, 1923, for the grant of a certificate of conformity to the insolvent.

By order, H. J. CHANDRAWARNAM, April 27, 1923. Secretary. In the District Court of Nuwara Eliya holden at Hatton.

No. 10. In the matter of the insolvency of Gan Hewage Saris de Silva and Punchi Hewage Davith Silva both carrying on business under the name, style, and firm of P. H. Davith Silva & Co., at Patana, Kotagala.

NOTICE is hereby given that a meeting of the creditors of the above-named insolvents will take place at the sittings of this court on May 25, 1923, for proof of further claims.

By order, H. J. CHANDRAWARNAM, April 27, 1923. Secretary.

In the District Court of Galle.

No. 494. In the matter of the insolvency of Mahadurage Martin of Dangedera in Galle.

NOTICE is hereby given that the certificate meeting in the above matter has been fixed for May 31, 1923.

By order of court, RICHARD L. PERERA, Galle, May 3, 1913. Secretary.

In the District Court of Galle.

No. 501. In the matter of the insolvency of Borelle Liyanage Charles Appuhamy of Kaluwella in Galle.

NOTICE is hereby given that the certificate meeting in the above matter has been fixed for May 28, 1923.

By order of court, RICHARD L. PERERA, Galle, May 2, 1923. Secretary.

In the District Court of Matara.

No. 19. In the matter of the insolvency of S. D. M. Sahabdeen of Kapuwatta.

NOTICE is hereby given that the 2nd sitting of this court in the above matter has been adjourned for June 5, 1923.

By order of court, E. C. DIAS, Matara, May 1, 1923. Secretary,

In the District Court of Ratnapura.

No. 50. In the matter of the insolvency of Matare Hapu Hennedige Endris Silva of Ratnapura.

NOTICE is hereby given that the sitting in the above case has been adjourned to June 7, 1923, for the examination of the insolvent.

By order of court, B. L. ABEYRATNE, Ratnapura, May 2, 1923. Secretary.

### NOTICES OF FISCALS' SALES.

Western Province.

In the District Court of Colorabo. C. Namasivayam ...... Plaintiff.

- No. 1,074/1920. Vs.
  (1) Don Salmon Yatawaka, administrator of the estate of W. A. Don Baron Appubately and W. A. Don William Appuhamy of Yatawaka, (2) W. A. Dona Emelia Hamine of Galle, (3) D. J. Subasinghe for the function of the estate of W. A.

himself and as administrator of the estate of W. A. Don Cornelis Appuhamy, (4) K. A. Menchi Nona of Yatawaka, (5) B. V. Rodrigo Hamine of Bopitiya, (6) Simon Rodrigo of Negombo, (7) S. A. Don Abraham of Yatawaka ..... Defendants.

NOTICE is hereby given that on Thursday, June 14, 1923, and on Friday, June 15, 1923, will be sold by public

auction at the respective premises the following mortgaged property ordered to be sold by the order of court dated February 27, 1923, for the recovery of the sum of Rs. 36,383 · 33, with interest on Rs. 18,500 at 10 per cent. per annum from June 1, 1920, till date of decree (March 8, 1921), and thereafter on the aggregate amount at 9 per cent. per annum till payment in full, and costs of suit, less Rs. 11,518 · 25 :--

6

#### SCHEDULE.

All that and those the estate plantations and premises called and known as Yatawaka, situated in the District of Colombo, Western Province, comprising the following allotments of lands forming one property, and which from their situation as respects each other can be included in one survey, to wit :---

#### First Part.

1. All that allotment of land called Batadombagahalande, situated in the village Bopagama, in Udugaha pattu of Siyane korale, in the District of Colombo, Western

348

Province; bounded on the north by lands described in plans Nos. 150,674 and 150,675, east by lands described in plans Nos. 150,673 and 11,454, south by Etambagahahena claimed by W. Baronchy Appu and land described in plan No. 72,214, and on the west by Gorakagahakumbura claimed by M. Singappu and an ela; containing in extent 6 acres 1 rood and 18 perches.

2. All that allotment of land called Panawaladolahena, situated at Bopagama aforesaid; bourded on the north by Crown land called Hikgahahena, east by Crown land called Hikgahahena and land described in plan No. 150,605, south by land described in plan No. 150,602, and on the west by an ela; containing in extent 4 acres and 24 perches.

3. All that allotment of land called Panawaladolahena, situated at Bopagama aforesaid; bounded on the east by Crown land called Hikgahahena and land described in plan No. 150,603, south by land described in plan No. 150,602, and on the west by land described in plan No. 150,604; containing in extent 3 acres and 26 perches.

4. An allotment of land situated at Bopagama; bounded on the north by Crown land called Hikgahahena, east by Hikgahahena-ela, south by Batadombagahalande claimed by K. Appu and Palingu Hamy and land described in plans Nos. 150,6073 and 150,605, and on the west by lands described in plans Nos. 150,605 and 150,604, and a water-course; containing in extent 6 acres 2 roods and 14 perches.

5. All that allotment of land called Belungalalanda, situated at Bopagama aforesaid; bounded on the north by Grown land called Hampelandegahalande, east by land described in plan No. 150,654, south by lands described in plans Nos. 150,657, 150,656, and 150,655, and on the west by the Bopagama-ela; containing in extent 7 acres 3 roods and 23 perches.

6. All that allotment of land called Horagahalande, situated at Bopagama aforesaid; bounded on the north by lands claimed by Siman Appu and Baba Appu, east by lands claimed by Baba Appu, Baronchy Appu, and Don Polan and Siman Appu, and by land described in plan No. 66,389, south by land claimed by Don Polan and Siman Appu and land described in plan No. 66,389, and by land said to belong to the Crown, west by land described in plan No. 66,392, and by land said to belong to the Crown, and on the north-west by land claimed by Siman Appu; containing in extent 28 acres and 1 rood.

7. All that allotment of land called Kadurugahahena, situated at Bopagama aforesaid; bounded on the north by lands described in plans Nos. 66,440 and 62,650, and by land said to belong to the Crown, north-east by land described in plan No. 61,005, east by land described in plan No. 52,651 and by land said to belong to the Crown, southeast by land described in plan No. 71,299, south by land described in plan No. 71,299, and on the west by lands described in plans Nos. 71,298 and 66,440; containing in extent 14 acres 1 rood and 15 perches.

8. All that allotment of land called Katuwelande, situated at Bopagama aforesaid; bounded on the northwest and north by land described in plan No. 71,299, northeast by land described in plan No. 71,299 and by lands said to belong to the Crown, east by land said to belong to the Crown, south-east by land described in plan No. 71,303, south by land said to belong to the Crown, and on the south-west by land said to belong to the Crown, and by land elaimed by Samuel Appu; containing in extent 18 acres 3 roods and 11 perches.

9. All that allotment of land called Dehiyakele, situated at Bopagama aforesaid; bounded on the north by land claimed by K. Baba Appu and another and land said to belong to the Crown, north-east by land described in plan No. 124,778, east by a stream and land said to belong to the Crown, south-east by land described in plan No. 124,679, south and south-west by land described in plan No. 124,679, south and south-west by land said to belong to the Crown, west by Nagas-ela, a stream, and land claimed by K. Baba Appu and another, north-west by land claimed by K. Baba Appu and another and land described in plan No. 124,687; containing in extent 75 acres and 3 roods.

11. All that allotment of land called Talawatukande, situated in the village Yatawaka in Udugaha pattu of Siyane korale, in the District of Colomboa foresaid; bounded on the west and north by land claimed by J. Appusingho, east by land described in plan No. 13,863, and on the south by Crown land; containing in extent 1 acre 3 roods and 33 perches. 12. All that allotment of land called Talawatukande, situated at Yatawaka aforesaid; bounded on the west by land described in plan No. 130,864 and on all other sides by Crown land; containing in extent 1 acre 3 roods and 38 perches.

13. All that allotment of land called Kahatagahalande, situated at Bopagama aforesaid; bounded on the north by land described in plan Nos. 146,547 and 146,546, north-east by land described in plan No. 146,547, east by Crown land called Hikgahahena and an ela, south-east and south by an els, south-west by land described in plan No. 146,549, west by land described in plan No. 65,957 and Belungalahena claimed by Gilis Appu, and on the north-west by Belungalahena claimed by Gilis Appu and Belungalalande claimed by Gilis Appu and others; containing in extent 9 acres 2 roods and 12 perches.

14. All that allotment of land called Caloogahalande, situated at Meewitigamana, in Udugaha pattu of the Siyane korale, in the District of Colombo aforesaid; bounded on the north by land described in plan No. 52,672, east by land described in plan No. 52,675, south-east and south by land said to belong to the Crown, and on the west by a road; containing in extent 4 acres 1 rood and 7 perches (according to the survey and description thereof No. 52,674).

15. All that allotment of land called Caloogahalande, situated at Meewitigamana aforesaid; bounded on the north-east by land described in plan No. 52,673, south-east and south by land said to belong to the Crown, west by land described in plan No. 52,674, and on the north-west by land described in plan No. 52,678; containing in extent 2 acres 3 roods and 17 perches.

16. All that allotment of land called Katuwakelelande, situated at Dinnapamunuwa, in Udugaha pattu of Siyane korale aforesaid; bounded on the north and east by lands said to belong to the Crown, south by land said to belong to the Crown, and on the south-west and west by a road; containing in extent 9 acres 1 road and 2 perches.

17. All that allotment of land called Batadombagahalande, situated at Popagama aforesaid; bounded on the east by land described in plan No. 66,390 by land said to belong to the Crown, south by lands said to belong to the Crown, south-west by land said to belong to the Crown and by land claimed by Kusal Hamy, and on all other sides by land said to belong to the Crown; containing in extent 19 acres and 14 perches.

18. All that allotment of land called Millagahawatta, situated at Yatawaka aforesaid; bounded on the east by Achcharigewatta and field, south by Kadurugahalande, west by Katuwelande, and north by field; containing in extent about 30 acres more or less.

19. All that allotment of land called Horagahalande, situated at Bopagama aforesaid; bounded on the east by the field, south by the land of Nonchyhamy, west by land belonging to Juan Appu and others, and north by ditch; containing in extent 4 acres more or less.

20. All that allotment of land called Millagahawatta, situated at Yatawaka aforesaid; bounded on the north and north-west by land said to belong to the Crown and by land claimed by V. A. Punchappuhamy, north-east and east by land described in plan No. 52,950, and by land claimed by V. A. Punchappuhamy, south-east by land claimed by Galwadugey Juse Naide and by land said to belong to the Crown, and on all other sides by land said to belong to the Crown; containing in extent 8 acres I rood and 34 perches.

21. All that field called Halgahakumbura, situated at Yatawaka aforesaid; bounded on the east by the watercourse, south by the limitary dam of Nadukumbura, west by Halgahawatta, and on the north by the field of Wickremeachchiappuhamillagey people; containing in extent about  $4\frac{1}{2}$  bushels of paddy sowing.

22. All that field called Polonkumbura, situated at Yatawaka aforesaid; bounded on the east by Yatawaka canal, south by Sahitakumbura, west by high land, and north by a portion of this field belonging to Sanchy Appu; containing in extent about 6 bushels of paddy sowing.

23. All that field called Halgahakumbura, situated at Yatawaka aforesaid; bounded on the east by Yatawaka canal, south by high land, west by Achcharigekumbura, and north by Halgahakumbura; containing in extent about 3 bushels of paddy sowing. 24. All that field called Garapatakumbura, situated at Yatawaka aforesaid; bounded on the east by Yatawaka canal, south and west by the boundary dam of the field belonging to Jagodiaratchigey Ege, and on the north by Yatawaka canal and high land; containing in extent about 3 bushels of paddy sowing.

25. All that allotment of land called Wekandewatta, situated at Yatawaka aforesaid; and bounded on the east by field and ditch, south by Werakumbura, west by Yatawaka-oya, and north by field; containing in extent 3 acres.

26. All that allotment of land called Welikumburawatta, situated at Bopagama aforesaid; bounded on the east by land belonging to Yaddehige people, south by Wickremeachchigewatta, west by canal, and north by Wanekumbura; containing in extent about 6 bushels of paddy sowing.

27. All that allotment of land called Katuwalande, situated at Yatawaka aforesaid; bounded on the east by Milagahawatta, south by Kadurugahalanda, west by field, and north by land belonging to Don Sinochy Appuhamy; containing in extent 20 acres, which said land is according to the title plan No. 71,299 dated February 29, 1868, authenticated by the said A. B. Fyers described as follows:---

All that allotment of land called Katuwalanda, situated at Bopagama aforesaid; bounded on the north by land described in plans Nos. 71,298, 71,315, and 52,951, east by land said to belong to the Crown and by land described in plan No. 52,951, south-east by land described in plan Nos. 52,951 and 71,302, and by land said to belong to the Crown, south by land described in plan No. 71,302, and on the west by land claimed by Samuel Appu and Amarasekera; containing in extent 20 acres.

28. All that allotment of land called Kalahugahalanda, situated at Meewitigamana aforesaid ; bounded on the east by Kadurugahalandewatta and field, south by ditch, west by land belonging to Hakgalagey Issan Appu and others, and north by land belonging to Baronchy Appu and others ; containing in extent about 15 acres, which said land is according to the title plan thereof No. 52,673 dated August 4, 1860, authenticated by the said Charles Sim described as follows :—

All that allotment of land called Caloogahalande, situated at Meewitigamana aforesaid; bounded on the south-west by land said to belong to the Crown and by lands described in plans Nos. 52,605 and 52,672, and on all other sides by land said to belong to the Crown; containing in extent 14 acres 2 roods and 9 perches.

29. All that field called Helikumburakumbura, situated at Yatawaka aforesaid; bounded on the east by the high land, south by Pinliyadde, west by Ihalawanata of Halgahakumbura belonging to Madurupitiraddage people, and on the north by Helikumbura purchased by W. Karmanis Appuhamy; containing in extent 4 bushels and 2 pecks of paddy sowing.

30. All that field called Sahitakumbura, situated at Yatawaka aforesaid: bounded on the east by Beliaddeliyadde, south by Achcharigeykumbura, west by Achcharigewatta, and on the north by the boundary dam of Polonkumbura; containing in extent 3 bushels of paddy sowing,

31. All that field called Muladarakumbura, situated at Yatawaka aforesaid; bounded on the east by Yatawakaela, south by Polonkumbura of Wickreme Achchi Appuhamy, west by Raddagewatta, and north by Radagekumbura; containing in extent 3 pecks of paddy sowing.

32. All that field called Garapatakumbura, situated at Yatawaka aforesaid : bounded on the east by the high land, south and west by Yatawaka-ela, and on the north by Pinkumbura belonging to Yatawaka temple ; containing in extent 4 bushels of paddy sowing.

33. All that field called Helumburakumburairawella, situated at Yatawaka aforesaid; bounded on the east by the boundary dam of Delgahakumbura of Karanis Appuhamy, south by field belonging to Gaspe Buddharakkhita Terunnase, west by Irawella of this field and by ela, and north also by ela; containing in extent  $1\frac{1}{2}$  bushel of paddy sowing.

34. All that field called Amunukumbura, situated at Yatawaka aforesaid; bounded on the east by Aswedduma and by high land, south by high land, west by field of Allis Appu and by Radagekumbura, and north by Galwaduachcharigeyaswedduma; containing in extent 4 bushels of paddy sowing.

35. All that field called Kotadeniyawekumbura, situated at Yatawaka aforesaid; bounded on the east by the canal, south by Ambagahakumbura belonging to Jagodige Samuel Appu, west by the dam of the canal, and north by Kotadeniyawekumbura belonging to Jagodigey Samuel Appu and others; containing in extent 2 bushels of paddy sowing.

36. All that allotment of land called Nugagahalande, situated at Bopagama aforesaid; bounded on the east by Malhamigekumbura, and south-west and north by land purchased by Wickremeachchi Appuhamillage Baronchy Appuhamy; containing in extent 1 acre 1 rood and 10 perches.

37. All that field called Haduwila, situated in the village Dorandewella, in Meda pattu of Siyane korale, in the District of Colombo aforesaid; bounded on the east by the field of Mapege Siman Appu and others, south by the field of Mapege family and Depawella, west by the field purchased by Edirisuriachchariralagey Don Bastian Appuhamy, and north by the high ground; containing in extent about 7 bushels of paddy sowing.

#### Second Part.

1. All that allotment of land called Haliyamadapamunuwa, situated at Karasuagala in Udugaha pattu of Siyane korale aforesaid; bounded on the north by land described in plan 137,804, a footpath, reservation for a road, Dunakeliyadenilande claimed by Balahamy and others, east by Crown land called Moratulapalekele, south by land described in plan No. 150,569 and a footpath, and on the west by Crown land called Bulatwalagollepale; containing in extent (exclusive of the footpath passing through the land) 3 acres 1 rood and 35 perches.

5. All that allotment of land called Kongahalande, situated at Bopagama aforesaid; bounded on the north by T. P. 204,663 and Crown land, east by Crown land and T. P. 204,665, south by T. Ps. 204,665 and 204,666, and on the west by T. Ps. 204,666 and 146,545; containing in extent 6 acres 1 rood and 22 perches.

6. All that allotment of land called Kongahalande, situated at Bopagama aforesaid; bounded on the north by T.Ps. 146,546 and 146,545, east by T.Ps. 204,664 and 204,665, a path, and Hikgaha-ela, south by T.P. 167,514, and on the west by T. P. 146,548; containing in extent (exclusive of the path passing through the land) 7 acres and 1 rood.

7. All that allotment of land called Alubogahalande, situated at Bopagama aforesaid; bounded on the north by Bopagama-ela, and on all other sides by Crown land; containing in extent 1 rood and 35 perches.

#### Third Part.

1. One undivided  $\frac{1}{2}$  part or share of and in all that allotment of land called Kahatagahalande, situated at Yatawaka aforesaid; bounded on the north by land claimed by V. A. Baronchiappu, by Dalukatuladola, land described in plan No. 124,179, and land said to belong to the Crown, east and south by land said to belong to the Crown, and on the west by lands claimed by H. V. Kusalhamy, G. A. Kirinaide, and V. A. Baronchy Appu, and by Bopagama-ela; containing in extent 57 acres 2 roods.

#### Fourth Part.

One undivided  $\frac{1}{2}$  part or share of and in all that allotment of land called Heiyahena, situated at Meewitigamana aforesaid; bounded on the north by land claimed by Sinchy Appu and Punchiappu, east by land claimed by Samel Appu, south-east by land said to belong to the Crown, south by land described in plan No. 66,442, and south-west and north-west by land claimed by Amaris Appu; containing in extent 10 acres and 6 perches.

3. A portion in extent 7 acres 3 roods and 20 perches out of an undivided  $\frac{1}{2}$  part of the land called Dombagahalande, situated at Dinapamunuwa aforesaid; which entire land is bounded on the north by land described in plan No. 71,738 and land claimed by Hakgalagehamy, north-east by land purchased by D. N. Wijesinghe Lama Etena, east by land purchased by D. N. Wijesinghe Lama Etena, and lands described in plans Nos. 52,825, 113,807, and 66,440, south by land described in plans Nos. 71,298 and 113,806, and on the south-west and west by lands claimed by Issan Appu and others, Hatcha and others, David Appu and others, Geronis and others, and Kusalhamy and others, lands said to belong to the temple, and land described in plan No. 113,798; containing in extent 19 acres and 3 roods. 4. All the right, title, interest, and claim whatsoever of the 1st, 2nd, 3rd, and 4th defendants into, upon, or out of the said several premises.

The said properties are more correctly described as follows :---

#### Lot No. 6.

### On Thursday, June 14, 1923, at 12 noon.

All that allotment of land called Haliyamadapamuna, situated at Karasnagalla, in Udugaha pattu of the Siyane korale aforesaid; bounded on the north by land described in plan No. 137,804, a footpath, reservation for a road, Dunukeiyadenilanda claimed by Balahamy and others, east by Crown land called Moratulapallekela, south by land described in plan No. 150,569 and a footpath, and on the west by Crown land called Bulatwalagolapalle; containing in extent, exclusive of the footpath passing through the land, 3 acres 1 rood and 35 perches.

#### Lot No. 7.

#### On Thursday, June 14, 1923, at 2 P.M.

All that field called Kotadeniyawekumbura, situated at Yatawaka aforesaid; and bounded on the east by the canal, south by Ambagahakumbura belonging to Jagodigey Samuel Appu, west by the dam of the canal, and north by Kotadeniyawekumbura belonging to Jagodigey Samuel Appu and others; containing in extent 2 bushels of paddy sowing.

#### Lot No. 8.

#### On Thursday, June 14, 1923, at 2.30 P.M.

All those two allotments of lands forming one property consisting of-

 All that field called Garapatakumbura, situated at Yatawaka aforesaid; bounded on the east by Yatawaka canal, south and west by the boundary dam of the field belonging to Jagodiaratchigey Egi, and on the north by Yatawaka canal and high land; containing in extent about 3 bushels of paddy sowing.
 All that field called Garapatakumbura, situated at

2. All that field called Garapatakumbura, situated at Yatawaka aforesaid; bounded on the east by the high land, south and west by Yatawaka-ela, and on the north by Pinkumbura belonging to Yatawaka temple; containing in extent  $4\frac{1}{2}$  bushels of paddy sowing.

#### Lot No. 9.

#### On Thursday, June 14, 1923, at 3 P.M.

All those two allotments of lands forming one property consisting of-

1. All that allotment of land celled Talawatukanda, situated in the village Yatawaka, in Udugaha pattu of Siyane korale, in the District of Colombo aforesaid; bounded on the west and north by land claimed by J. Appoosingho, east by land described in plan No. 130,863, and on the south by Crown land; containing in extent 1 acre 3 roods and 33 perches.

2. All that allotment of land called Talawatukanda, situated at Yatawaka aforesaid; bounded on the west by land described in plan No. 130,864, and on all other sides by Crown land; containing in extent 1 acre 3 roods and 38 perches.

#### Lot No. 10.

#### On Thursday, June 14, 1923, at 4.30 P.M.

All that allotment of land called Belungalalanda, situated at Bopagama aforesaid; bounded on the north by Crown land called Hampalandagahalanda, east by land described in plan No. 150,654, south by lands described in plans Nos. 150,657, 150,656, and 150,655, and on the west by the Bopagama-ela; containing in extent 7 acres 3 roods and 23 perches.

#### Lot No. 11.

#### On Thursday, June 14, 1923, at 5 P.M.

All that allotment of land called Alubogahalanda, situated at Bopagama aforesaid; bounded on the north by Bopagama-ela, and on all other sides by Crown land; containing in extent 1 rood and 35 perches.

#### Lot No. 12.

#### On Thursday, June 14, 1923, at 5.30 P.M.

All those seven allotments of lands forming one property consisting of-

1. All that allotment of land called Kongahalanda, situated at Bopagama aforesaid; bounded on the north by T. P. 204,663 and Crown land, east by Crown land and T. P. 204,665, south by T. P. 204,665 and 204,666, and on the west by T. Ps. 204,666 and 146,545; containing in extent 6 acres 1 rood and 22 perches. 2. All that allotment of land called Kongahakande,

2. All that allotment of land called Kongahakande, situated at Bopagama aforesaid; bounded on the north by T. Ps. 146,546 and 146,545, east by T. Ps. 204,664 and 204,665, a path, and Hikgaha-ela, south by T. P. 167,514, and on the west by T. P. 146,548; containing in extent (exclusive of the path passing through the land) 7 acres and 1 rood.

3. All that allotment of land called Kahatagahalanda, situated at Bopagama aforesaid; bounded on the north by land described in plans Nos. 146,547, and 146,546, northeast by land described in plan No. 146,547 east by Crown land called Hikgahahena and an ela, south east and south by an ela, south-west by land described in plan No. 146,549, west by land described in plan No. 65,957 and Belungalahena claimed by Jilis Appu, and on the north-west by Belungalahena claimed by Jilis Appu and BelungalaInda claimed by Jilis and others; containing in extent 9 acres 2 roods and 12 perches.

4. All that allotment of land called Panawaladollehena, situated at Bopagama aforesaid; bounded on the north by Crown land called Hikgahahena, east by Crown land called Hikgahahena and land described in plan No. 150,675, south by land described in plan No. 150,672, and on the west by an ela; containing in extent 4 acres and 24 perches.

5. All that allotment of land called Panawaladollehena, situated at Bopagama aforesaid; bounded on the east by Crown land called Hikgahahena and land described in plan No. 150,673, south by land described in plan No. 150,672, and on the west by land described in plan No. 150,674; containing in extent 3 acres and 26 perches.

6. An allotment of land situated at Bopagama aforesaid; bounded on the north by Crown land called Hikgahahena, east by the Hikgahahena-ela, south by Batadombagahalanda claimed by K. Appu and Palinguhamy and land described in plans Nos. 150,675, 150,675, and on the west by land described in plans Nos. 150,675 and 150,674, and a water-course; containing in extent 6 acres 2 roods and 14 perches.

7. All that allotment of land called Batadombagahalanda, situated in the village Bopagama, in Udugaha pattu of Siyane korale, in the District of Colombo, Western Province; bounded on the north by lands described in plans Nos. 150,674, 150,675, east by lands described in plans Nos. 150,673 and 11,454, south by Etambagahahena claimed by W. Baronchy Appu and land described in plan No. 72,214, and on the west by Gorakagahakumbura claimed by M. Singappu and an ela; containing in extent 6 acres 1 rood and 18 perches.

#### Lot No. 13.

#### On Friday, June 15, 1923, at 9 A.M.

All that allotment of land called Welikumburawatta, situated at Bopagama aforesaid; bounded on the east by land belonging to Yaddehige people, south by Wickremeachchigewatta, west by canal, and north by Wanekumbura; containing in extent about 6 bushels of paddy sowing.

#### Lot No. 14.

### On Friday, June 15, 1923, at 9.30 A.M.

All those nine allotments of land forming one property consisting of-

 All that field called Muladarakumbura, situated at. Yatawaka aforesaid; bounded on the east by Yatawaka ela, south by Polonkumbura of Wickreme Achchi Appuhamy, west by Raddagewatta, and north by Raddagekumbura; containing in extent 3 pecks of paddy sowing.
 All that field called Polonkumbura, situated at

2. All that field called Polonkumbura, situated at Yatawaka aforesaid; bounded on the east by Yatawaka canal, south by Sahitakumbura, west by high land, and north by a portion of this field belonging to Sanchy Appu; containing in extent about 6 bushels of paddy sowing. 3. All that field called Helumburakumburairawella, situated at Yatawaka aforesaid; bounded on the east by the boundary dam of Delgahakumbura of Karmanis Appuhamy, south by field belonging to Gaspe Buddharakkhita Terunnanse, west by Irawella of this field and by ela, and north also by ela; containing in extent  $1\frac{1}{2}$  bushel of paddy sowing.

4. All that field called Sahitakumbura, situated at Yatawaka aforesaid; bounded on the east by Beliatteliyadde, south by Achcharigeykumbura, west by Achcharigewatta, and on the north by the boundary dam of Polonkumbura; containing in extent 3 bushels of paddy sowing.

5. All that field called Halgahakumbura, situated at Yatawaka aforesaid; bounded on the east by Yatawaka canal, south by high land, west by Achcharigeykumbura, and north by Halgahakumbura; containing in extent about 3 bushels of paddy sowing.

6. All that field called Halgahakumbura, situated at Yatawaka aforesaid; bounded on the east by the watercourse, south by the limitary dam of Nadukumbura, west by Halgahawatta, and on the north by the field of Wickremeachci Appuhamillagey people; containing in extent about 4½ bushels of paddy sowing. 7. All that field called Amunukumbura, situated at

7. All that field called Amunukumbura, situated at Yatawaka aforesaid; bounded on the east by Aswedduma and by high land, south by high land, west by field of Allis Appu and by Raddagekumbura, and north by Galwadduachcharigeyaswedduma; containing in extent 4 bushels of paddy sowing.

8. All that allotment of land called Wekandewatta, situated at Yatawaka aforesaid; bounded on the east by field and ditch, south by Warakumbura, west by Yatawakaoya, and north by field; containing in extent 3 acres. 9. All that field called Helikumburakumbura, situated

9. All that field called Helikumburakumbura, situated at Yatawaka aforesaid; bounded on the east by the high land, south by Pinliyadde, west by Ihalawanatte of Halgahakumbura belonging to Madurupitiraddage people, and on the north by Helikumbura purchased by Wickremeachchi Appuhamillagey Karmanis Appuhamy; containing in extent 4 bushels and 2 pecks of paddy sowing.

#### Lot. No. 15.

#### On Friday, June 15, 1923, at 10 A.M.

One undivided half part or share of and in all that allotment of land called Kahatagahalanda, situated at Yatawaka aforesaid; bounded on the north by land claimed by V. A. Baronchy Appu, by Dalukatuladola, land described in plan No. 124,179, and land said to belong to the Crown, east and south by land said to belong to the Crown, east and south by land said to belong to the Crown, and on the west by lands claimed by H. V. Kusalhamy and G. A. Kirinaide and V. A. Baronchy Appu and by Bopagama-ela; containing in extent 57 acres 2 roods.

#### Lot No. 16.

#### On Friday, June 15, 1923, at 10.30 A.M.

All those twelve allotments of lands forming one property consisting of :---

1. All that allotment of land called Kadurugahahena, situated at Bopagama aforesaid; bounded on the north by lands described in plans Nos. 66,440 and 62,650, and by land said to belong to the Crown, north-east by land described in plan No. 61,005, east by land described in plan No. 52,651, and by land said to belong to the Crown, southeast by land described in plan No. 71,299, south bý land described in plan No. 71,299, and on the west by land described in plans Nos. 71,298 and 66,440; containing in extent 14 acres 1 rood and 15 perches. 2. All that allotment of land called Katuwelande,

2. All that allotment of land called Katuwelande, situated at Bopagama aforesaid; bounded on the northwest and north by land described in plan No. 71,299, north-east by land described in plan No. 71,299, and by land said to belong to the Crown, east by land said to belong to the Crown, south-east by land described in plan No. 71,303, south by land said to belong to the Crown, and on the south-west by land said to belong to the Crown and by land claimed by Samuel Appu; containing in extent 18 acres 3 roods and 11 perches.

by land chained by balluer Appu; containing in called 18 acres 3 roods and 11 perches. 3. All that allotment of land called Katuwelande, situated at Bopagama aforesaid; bounded on the north by land described in plans Nos. 71,298, 71,315, and 52,951, east by land said to belong to the Crown and by land

described in plan No. 52,951, south-east by land described in plans Nos. 52,951 and 71,302 and by land said to belong to the Crown, south by land described in plan No. 71,302, and on the west by land claimed by Samuel Appu and Amarasekera; containing in extent 20 acres.

4. All that allotment of land called Kalugahalanda, situated at Meewitigamana, in the Udugaha pattu of Siyane korale aforesaid; bounded on the north by land described in plan No. 52,672, east by land described in plan No. 52,675, south-east and south by land said to belong to the Crown, and on the west by a road; containing in extent 4 acres 1 rood and 7 perches.

5. All that allotment of land called Kalugahalanda. situated at Meewitigamana aforesaid; bounded on the northeast by land described in plan No. 52,673, south-east and south by land said to belong to the Crown, west by land described in plan No. 52,674, and on the north-west by land described in plan No. 52,678; containing in extent 2 acres 3 roods and 17 perches.

6. All that allotment of land called Kalahugahalanda, situated at Meewitigamana aforesaid; bounded on the east by Kadurugahalandawatta and field, south by ditch, west by land belonging to Hakgalagey Issan Appu and others, and north by land belonging to Baronchy Appu and others; containing in extent about 15 acres, which said land is according to title plan thereof No. 52,673 dated August 4, 1860, authenticated by Charles Sim, described as follows:—

All that allotment of land called Kalugahalande, situated at Meewitigamana aforesaid; bounded on the south-west by land said to belong to the Crown, and by land described in plans Nos. 52,675 and 52,672, and on all other sides by land said to belong to the Crown; containing in extent 14 acres 2 roods and 9 perches.

7. All that allotment of land called Batadombagahalanda, situated at Bopagama aforesaid; bounded on the east by land described in plan No. 66,390 by land said to belong to the Crown, south by land said to belong to the Crown, south-west by land said to belong to the Crown and by land claimed by Kusalhamy, and on all other sides by land said to belong to the Crown; containing in extent 19 acres and 14 perches.

8. All that allotment of land called Horagahalanda, situated at Bopagama aforesaid; bounded on the north by lands claimed by Siman Appu and Baba Appu, east by lands claimed by Baba Appu, Baronchy Appu, and Don Polan and Siman Appu, and by land described in plan No. 66,389, south by lands claimed by Don Polan and Siman Appu, and land described in plan No. 66,389, and by land said to belong to the Crown, west by land described in plan No. 66,392 and by land said to belong to the Crown, and on the north-west by land claimed by Siman Appu; containing in extent 28 acres and 1 rood.

9. All that allotment of land called Horagahalanda, situated at Bopagama aforesaid; bounded on the east by the field, south by the land of Nonchy Hamy, west by land belonging to Juan Appu and others, and north by ditch; containing in extent 4 acres more or less.

10. All that allotment of land called Millagahawatta, situated at Yatawaka aforesaid; bounded on the north and north-west by land said to belong to the Crown, and by land claimed by V. A. Punchiappuhamy, north-east and east by land described in plan No. 52,950, and by land claimed by Punchiappuhamy, south-east by land claimed by Galwaduge Juanis Naide and by land said to belong to the Crown, and on all other sides by land said to belong to the Crown; containing in extent 8 acres 1 rood and 34 perches.

11. All that allotment of land called Millagahawatta, situated at Yatawaka aforesaid; bounded on the east by Achcharigeywatta and field, south by Kadurugahalanda, west by Katuwalanda, north by field; containing in extent about 30 acres more or less.

12. All that allotment of land called Nugegahalanda, situated at Bopagama aforesaid; bounded on the east by Malhamigeykumbura, and south-west and north by land purchased by W. A. Baronchy Appuhamy; containing in extent 1 acre 1 rood and 10 perches.

#### Lot No. 17.

#### On Friday, June 15, 1923, at 11 A.M.

One undivided half part or share of Heenahena, situated at Meewitigamana aforesaid; bounded on the north by land claimed by Senchy Appu and Punchiappu, east by land claimed by Samuel Appu, south-east by land said to belong to the Crown, south by land described in plan No. 66,442, and south-west and north-west by land claimed by Amaris Appu; containing in extent 10 acres and 6 perches.

#### Lot No. 18.

#### On Friday, June 15, 1923, at 11.30 A.M.

A portion in extent 7 acres 3 roods and 20 perches out of an undivided half part of the land called Dombagahalanda, situated at Dinapamunuwa aforesaid; which entire land is bounded on the north by land described in plan No. 71,738 and land claimed by Haggalagey Hamy, north-east by land purchased by D. N. Wijesinghe Lama Etena, east by land purchased by D. N. Wijesinghe Lama Etena, and lands described in plans Nos. 52,825, 113,807, 66,440, south by lands described in plans Nos. 71,298, 113,806, and on the south-west and west by land claimed by Issan Appu and others, Hatcha and others, David Appu and others, Jeronis Appu and others, and Kusalhamy and others, land said to belong to the temple, and land described in plan No. 113,798; containing in extent 19 acres and 3 roods.

### Lot No. 19.

#### On Friday, June 15, 1923, at 3 P.M.

All that field called Haduwila, situated in the village Doranadewella in Meda pattu of Siyane korale, in the District of Colombo aforesaid; bounded on the east by the field of Mapage Siman Appu and others, south by the field of Mapagey family and depawella, west by the field purchased by Edirisuriaratchirallagey Don Bastian Appuhamy, and north by the high ground; containing in extent about 7 bushels of paddy sowing.

Fiscal's Office,	W. DE LIVERA,
Colombo, May 8, 1923.	Deputy Fiscal, W. P.
In the District Co	urt of Colombo.
R. M. M. R. Murusapha C	hetty of Sea street,
Colombo	
(1) Jacob F. de Silva, (2) Ha	arriet Silva, 🏈 J. G.

All that portion of the land called Talagahawatta, situated at Wewala, in the Palle pattu of Salpiti korale; bounded on the north, east, and south by Brookside estate, and on the west by the river; containing in extent about 14 acres.

Fiscal's Office, W. DE LIVERA, Colombo, May 9, 1923. eputy Fiscal, W. P. Mohideen Kanto Adumay Kannu of Mutwal, Colombo......Plaintift.

(1) Tiramunige Seyna Fernando, (2) Susewhewage Jayaneris Fernando, both of 161, Mutwal street, Colombo ...... Defendants.

NOTICE is hereby given that on Wednesday, June 6, 1923, at 2 P.M., will be sold by public auction of the premises the right, title, and interest of the said defendants in the following property for the recovery of the sum of Rs. 595, being plaintiff's taxed costs, less Rs. 120 paid, viz. :---

All that portion of land called Ambağahawatta together with the plantations and buildings standing thereon bearing assessment No. 3,618 and 161, situated at Mutwal street, within the Municipality of Colombo, Western Province; bounded on the north by a portion of this land belonging to Tiramuni Girigoris Fernando, east by land belonging to Tiramuni Peris Fernando, south by a portion of this land belonging to Susewhewage Daniel Fernando, now of the plaintiff, and on the west by high road; containing in extent 21 80/100 square perches according to plan dated October 4, 1899, made by C. C. Smith, Surveyor.

Fiscal's Office,	W. DE LIVERA,
Colombo, May 7, 1923.	Deputy Fiscal, W. P.
In the District C	ourt of Colombo.

In the District Court of Colombo.

N. S. Wijeyasekera, carrying on business under the firm, name, and style of N. S. Fernando and Sons in the Pettah, Colombo ...... Defendants.

NOTICE is hereby given that on Wednesday, June 6, 1923, at 10 A.M., will be sold by public apetion at the defendant's shop, No. 17, Norris road, Colombo, the following movable property for the recovery of the sum of Rs. 1,550.23, with interest thereon at 9 per cent. per annum from August 12, 1921, till payment in full, and taxed costs, viz. :--

One show case, 2 glass almirahs, 2 wall show cases, 1 counter, 1 counter with drawers, 1 cashier's cash box (damaged), 1 clock, 2 large jars, 2 writing tables with drawers, 2 tables, 8 pictures, 5 bentwood chairs, 1 lot blank books, 1 lot envelopes and paper, 1 lot Wesak lamps, 1 type writer, 1 teakwood large writing table with drawers, 1 small table, 2 round chairs, 1 copying press with stand, 1 writing table with drawers, 1 chest of drawers, 1 almirah, 1 long counter, 1 glass box, 1 small table with one drawer, 2 chairs, 1 small show case, 2 ladders, 1 scale, 25 inkstands.

# Fiscal's Office,W. DE LIVERA,Colombo, May 9, 1923.Deputy Fiscal, W. P.In the Court of Requests of Colombo.

#### In the court of requests of constitut,

I. L. M. Mohamed Hassen of Messenger street, Colombo ...... Plaintiff No. 2,294. Vs.

S. L. Mohideen of No. 118A. Colpetty, Colombo . . Defendant.

NOTICE is hereby given that on Saturday, June 9, 1923, at 1 P.M., will be sold by public auction at the premises the right, title, and interest of the said defendant in the following property for the recovery of the sum of Rs. 200, with legal interest thereon from June 5, 1922, till payment in full, and costs of suit, Rs. 23.65, viz. 1-

All that divided 1 part of premises No. 23, San Sebastian ; street, and No. 232, Dam street, Colombo, Western Province; which said divided portion marked B in plan No. 2,379 dated February 5, 1921, made by H. G. Dias, Licensed Surveyor, being bounded on the north by Dam street and lot A, on the east by lot A, on the south by premises No. 22 of N. M. N. Abdul Rahiman, and on the west by premises No. 21 of G. P. Fernando; containing in extent 11 25/100 perches.

Fiscal's Office, Colombo, May 9, 1923.	W. DE LIVERA, Deputy Fiscal, W. P.
In the District Co	urt of Colombo.
L. L. Perera of Colombo	·····Plaintiff
No. 5,281. Vs	•
N. Ratnasabapathy of Jaffm Colombo	Defendant.
NOTICE is hereby given tha will be sold by public auction the right, title, and interest o	at the respective premises
following property for the reco	very of the sum of Rs. 3,446,

construction) standing thereon, situated at Wellawatta, near the Railway station, facing the sea, between Alexandra and Francis road; bounded on the north by the house property belonging to N. Ratnasabapathy, on the east by house known as "Margate belonging to Mrs. Wadsworth, on the west by road adjoining the railway line, on the south by property belonging to D. E. Wanigasooria, Proctor; containing in extent 1 rood more or less.

#### At 2.30 P.M.

2. All that upstair bungalow and premises facing the sea near the Wellawatta Railway station, within the Municipality of Colombo; bounded on the north by Francis road, on the west by road adjoining the railway line, on the south by property belonging to Mr. Ratnasabapathy, east by house called Margate belonging to Mrs. Wadsworth; . Containing in extent about 2 roods more or less.

Fiscal Office,	W. DE LIVERA,
Colombo, May, 7, 1923.	Deputy Fiscal, W. P.

In the District Court of Colombo. tephen Perera Jayawardana of Kelaniya ..... Plaintiff. No. 52,749. Vs.

following property, mortgaged with the plaintiff by bond No. 962 dated February 20, 1917, and decreed and ordered to be sold by the order of court dated May 26, 1920, for the recovery of the sum of Rs. 5,875, with interest on Rs. 5,000 at the rate of 12 per cent. per annum from March 15, 1919, to September 8, 1919, and thereafter further interest on the aggregate amount at the rate of 9 per cent. per annum till payment in full, and costs, and less Rs. 1,850 paid, viz, 1-

All that allotment of land situated in the village Koratota alias Horatota, in the Palle pattu of Hewagam korale, in the District of Colombo, Western Province; and bounded on the north, north-east, and east by land claimed by Don Daniel Appuhamy, on the south-east and south by land claimed by Don! Daniel Appuhamy and by land purchased by Mr. J. Carroll, on the south-west and west by path, and on the north-west by land said to belong to the Crown; and containing in extent 20 acres 3 roods and 33 perches according to the survey and description thereof bearing No. 63,802 dated April 29, 1865, duly authenticated by Lieut.-Colonel Charles Sim, Surveyor-General.

Fisceri's Office, Colomby, May 9, 1923.	W. DE LIVERA, Deputy Fiscal, W. P.
2 In the District Cou	art of Colombo.
Alondaman Aratchige Victoria others, all of Kelaniya	Gomis Hamine and two
No. 54,426. Vs.	
<ol> <li>Meegodage Caithan, (2)</li> <li>Paulis Dias, (3) ditto M Madalena Gomis, (5) Atauda of (6) Makewitage Thoma Amarasinha Aratchige Jama</li> </ol>	arku Dias, (4) Maria a Aratchige Leisa, wife s Perera, (77 Angoda

of Kelaniya, (9) Makewitage Francis Perera of Dalu-gama, (10) ditto Cyril Perera of Wedamuga...Defendants Mudalige Aron Perera, for himself and as guardian ad litem, (2) Mudalige Catherine Perera, Joth of Kela-

niya, and two others ..... ..... Added Defendants. NOTICE is hereby given that on Tuesday, June 12, 1923, will be sold by public auction at the respective premises in the following property for the recovery of the sum of Rs. 910·12, being costs of suit and poindage, in manner following: from 1st defendant, Rs. 47<sup>-40</sup>; 2nd defendant, Rs. 33.32; 3rd defendant, Rs. 47<sup>-40</sup>; 2nd defendant, Rs.  $33 \cdot 32$ ; 3rd defendant, Rs.  $16 \cdot 16$ ; 4th defendant, Rs.  $188 \cdot 28$ ; 5th defendant, Rs.  $190 \cdot 40$ ; 7th defendant, Rs.  $95 \cdot 20$ ; 8th defendant; Rs.  $95 \cdot 20$ ; and from 1st and

#### • At 1 р.м.

2nd added defendants, Rs. 18.96, viz. :-

The right, title, and interest of the 1st defendant in and to the following property, to wit :-

1. The lot I in survey plan No. 1,934 dated May 25, 1921, made by D. A. Jayawardana, Licensed Surveyor, out

of the excluded area (etched red lines) of the land called Parabodawatta alias Ritigahawatta, situated at Kelaniya in the Adikari pattu of Siyane korale, in the District of Colombo; which said lot is bounded on the north by the property (field) now the vihare, east by the lot marked II allotted to the 4th defendant, and 1st and 2nd added defendants, Maria Madalena Gomis Hamine, Mudalige Aron Perera, Mudalige Catherine Perera, on the south by the road from Kelaniya to Biyagama, and on the west by the lot marked B allotted to the 1st plaintiff Thondaman Aratchige Victoria Gomis Hamine; and containing in extent 25 perches.

#### At 1.30 р.м.

The right, title, and interest of the 2nd and 3rd defendants in and to the following property, to wit :-

2. The lot III in survey plan No. 1,934 dated May 25, 1921, made by D. A. Jayawardana, Licensed Surveyor, out of the excluded area (etched red lines) of the land called Parabodawatta alias Ritigahawatta, situated at Kelaniya aforesaid; the said lot marked III is bounded on the north by the property (field) now of the vihare, east by the lot marked C allotted to the 9th and 10th defendants, Makewitage Francis Perera and Makewitage Cyril Perera, on the south by the road from Kelaniya to Biyagama, on the west by the lot marked II allotted to the 4th defendant, Maria Madalena Gomis Hamine and the 1st and 2nd added defendants, Mudalige Aron Perera and Mudalige Catherine Perera; and containing in extent 15 perches.

#### At 2 р.м.

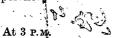
The right, title, and interest of the 4th defendant and 1st and 2nd added defendants in and to the following property, to wit :-

3. The lot II in survey plan No. 1,934 dated May 25, 1921, made by D. A. Jayawardana, Licensed Surveyor, out of the excluded area (etched red lines) of the land called Parabodawatta alias Ritigahawatta, situated at Kelaniya aforesaid ; the said lot 11 is bounded on the north by the property (field) now of vihare, on the east by the lot marked III allotted to the 2nd and 8th defendants, Amaratunga Aratchige Paulu Dias and Amaratunga Aratchige Marku Dias, on the south by the road from Kelaniya to Biyagama, and on the west by lot marked I allotted to the 1st defendant, Meegodage Caithan Perera; and containing in extent 3 roods.

#### At 2.30 P.M.

The right, title, and interest of the 5th defendant in and to the following property, to wit :-

4. The lot A appearing in plan No. 1,934, dated May 5, 1921, made by D. A. Jayawardana, Licensed Surveyor, of the land called Parabodawatta alias Ritigahawatta, situated at Kelaniya aforesaid; and the said lot is bounded on the north by the property of Thondaman Aratchige Ennonis Gomis and others, east by the lot marked B allotted to the 1st plaintiff, Thondaman Aratchige Victoria Gomis Hamine, south by road from Kelaniya to Biyagama, and on the west by road to Dalugama; and containing in extent 2 roods and 27.6 perches



The right, title, and interest of the 7th and 8th defendants in and to the following property, to wit :

The lot E appearing in plan No. 1,934 dated May 5, 1921, made by D. A. Jayawardana, Licensed Surveyor, of the land called Parabodawatta alias Ritigahawatta, situated at Kelaniya aforesaid; and the said lot is bounded on the north by the property (field) now of the vihare, east by the property of the heirs of the late Andrew Perera Sandarasekara Samarasinha, Notary, south by the road from Kelaniya to Biyagama, and on the west by the lot marked D allotted to the said plaintiff, Liyanage Don Joharias Silva; and containing in extent 2 roods and 27.6 perches.

Fiscal's Office, Colombo, May 9, 1923.

W. DE LIVERA, Deputy Fiscal, W. P.

354

 $\mathbf{S}$ 

CEYLON GOVERNMENT GAZETTE - May 11, 1923

### In the District Court of Colombo.

Brown & Company, Limited, Colombo ...... Plaintiffs. Vs. No. 5,775.

W. E. de Zylva of Negombo ...... Defendant. NOTICE is hereby given that on June 5, 1923, com-mencing at 10 o'clock in the forenoon, will be seld by public auction at the premises the right, title, and interest of the said defendant in the following property, viz. :-

The land called Keenagahalanda and Thekkawatta, now called Wilfred House, situate at Maha Hunupitiya in Duna-gaha pattu, Negombo District; and bounded on the north by land called Polkapapuwatta, east by a portion of land called Uduambalama, south also by a portion of land called Uduambalama, and west by road leading to Dunagaha; containing in extent about 10 acres, and buildings thereon.

Amount to be levied Rs. 2,021.59, with interest thereon at 9 per cent. per annum from June 27, 1922, till payment, and poundage.

Deputy Fiscal's Office, Negombo May 8, 1983 Deputy In the District Court of Negombo. FRID. G. HEPPONSTALL, Deputy Fiscal.


Ana Nana Seena Thena Rawanna Muna Ramanadan Chetty by his attorney Veyanna Rana Kanapathy Pulle of Negombo ..... Plaintiff. Vs.

No. 15.903.

John Edward de Zoysa and Nicholas Emmanuel de Croos, both of Negombo ..... Defendants.

said Ibrahim Beir Mohamadu, by Indone Johnson and Others others, and Eythe high read from Negombo to Mirigama, east by read leading to Dagona, south by the trench separating the lands of Gordiano and others and of Juan Appu and others, by the wire fence separating the land of Lorensu Appu, and by the trench separating the land of Rosa Hami and others, Proctor Siriwardane, Jeramano Appu, and Albert Officer, and west by the trench separating the lands belonging to the said Albert Officer and Emaliano and others; containing in extent about 100 acres, with the buildings thereon.

Amount to be levied Rs 2,419 40, with interest on Rs 2,000 at 15 per cent. per annum from March 1, 1923, till April 11, 1923, and thereafter at g per cent. per annum till payment.



1. An undivided 9/16 shares of the land called Kandettaaddarakumbura of about 2 roods and 11 perches in extent in the whole, situate at Warapitiya in Udasiya pattu of

Matale South ; and bounded on the east and south by the field of the Arachchi, west by an oya, and on the north by the remaining portion of this land.

An undivided 9/16 shares of Tuttiripitiyehena cf 2 about 8 acres in extent in the whole, situate at Warapitiya aforesaid; and bounded on the east by the villege Nawara-goda, south by Degodagederahena (Degalagederahena), west by the garden of Arachchi and another, and on the north by Indigahamulahena.

3. An undivided 9/16 shares of the upper portion of Walakumbura of about 28 perches in extent, situate at Warapitiya aforesaid; and bounded on the east by ela, south by the field of Arachchi, west by the remaining portion of this field, and on the north by the field of Kalu Banda.

4. An undivided 9/16 shares of Gamatennewatta of about 3 acres in extent in the whole, situate at Dumbukola in Medasiya pattuwa of Matale South; and bounded on the north by Gamatennewatta, south by the fence of Loolpolawatta, west by the fence of the land belonging to Karo Appu and Schoolmaster, and on the east by ela.

Amount of writ Rs. 12,704, and interest and costs of suit.

Deputy Fiscal's Office, C. SENARATNE. Matale, May 7, 1923. Deputy Fiscal.

### Southern Province.

In the District Court of Matara.

Don Theadoris Basnayaka Appuhamy of Aturaliva..... Plaintiff Vs. No. 48.

Don Hendreck Samarasinha Dissanayaka Appuhamy of Palatuwa ...... Defendant,

NOTICE is hereby given that on the following dates, at the hours specified below, will be sold by public auction at the respective premises the right, title, and interest of the defendant in the following property for the recovery of Rs. 411.45, together with legal interest on Rs. 327.25 from May 15, 1922, till payment :--

On Saturday, June 30, 1923, commencing at 9 A.M.

(1) An undivided 1/12 part of the land called Maragalia wala, situated at Palatuwa, in the Gangaboda patter Matara District, Southern Province, and bounded on the north by Kebedduwakumbura, east by Piyadikumbura, south by Murutagahawala, and west by Madagepolonduwa ; and containing in extent about 1 amunant of paddy sowing. Valuation Rs. 60.

(2) An undivided 1 part of Wijesingepolonduwa, situated at ditto; and bounded on the north by Weera-tungeipolonduwa, east by Kebedduwakushbura, south by Madagepolonduwa, and on the west by Medakumbura; and containing in extent about 2 pelas of paddy sowing. Valuation Rs. 90.

(3) An undivided & part of Kuluwagahakumbura, situated at ditto; and bounded on the north by Dene-godella, east by Abensugekaluwagahakumbura, south by Walauwe Indurukuna, and on the west by river; and containing in extent 1 amunam of paddy sowing. Valuation Rs. 120.

(4) An undivided 1 part of Tuduwagahagodella, situated ditte; and bounded on the north by river, east by Muttettuhelpatha, south by Mohottigewila, and on the west by Modarayakumbura; and containing in extent about 1 amunam of paddy sowing. Valuation Rs. 90. (5) An undivided 131 kurunies of paddy sowing extent

of the field called Muttettuhelpatha, situated at dittc ; and bounded on the north by river, east by Bakmeegaha-helpatha, south by Mohottigewila, and on the west by Thuduwagodella; and containing in extent about 1 amunam of paddy sowing. Valuation Rs. 200.

(6) An undivided 1 part Padiligewila, situated at ditto; and bounded on the north by Godakadura, east by Wewed dugoda, south by Werellakatiya, and on the west by Potukunewatta ; and containing in extent about 1 amunam

of paddy sowing. Valuation Rs. 180. (7) An undivided 4 part of Mirissaliadda, situated at Palatuwa aforesaid; and bounded on the north by river, east by river, south and west by river; and containing 'n extent about 2 bags of paddy sowing. Valuation Rs. 90. extent about 2 bags of paddy sowing. B 2

(8) An undivided  $\frac{1}{2}$  part of the portion G of Nadaaddara, situated at ditto; and bounded on the north by Gedarawatta, east by portion A of same land and Egodawatta, south by Kebellagaha-addara, and on the west by portion F of the same land; and containing in extent about 1 acre. Valuation Rs; 120.

(9) An undivided  $\frac{1}{5}$  part of Deegodakumbura, situated at ditto; and bounded on the north by Ganhewagewatta and Andarayawatta, east and south by river, and west by Maragahaira; and containing in extent 3 amunams of paddy sowing. Valuation Rs. 720.

(10) An undivided  $\frac{1}{2}$  part of Gangadegoda Nekettaira, situated at ditto; and bounded on the north by Maragahaira, east by Modaragekumbura, south by Mohottigewila, and on the west by Elenegoda and Puranatchigewila; and containing in extent about 1 amunam of paddy sowing. Valuation Rs. 360.

(11) An undivided & part of Gallala-addara, situated at ditto; and bounded on the north by Hittatiyawila, east by Mudungodella, south by Gallalaliadda, and on the west by Dewalagoda; and containing in extent about 1 amunam of paddy sowing. Valuation Rs. 450.

1 amunam of paddy sowing. Valuation Rs. 450. (12) The field called Gallalaliadda, situated at ditto; and bounded on the north by Dewalagoda, east by Mudungodella, south by river, and on the west by Kudakkuttige Gallalaliadda; and containing in extent about 3 pelas of paddy sowing. Valuation Rs. 540.

(13) An undivided 1 part of Owitaliadda, situated at ditto; and bounded on the north by Mahaowita, east by Meekandakumbura, south by Radagediwela, and on the west by Owitakumbura; and containing in extent about 1 amunam of paddy sowing. Valuation Rs. 180. (14) An undivided 1 part of Helpatha alias Kuruppuge

(14) An undivided  $\frac{1}{2}$  part of Helpatha alias Kuruppugekumbura, situated at ditto; and bounded on the north by Mohottigewila, east by Siribaddanagehelpatha, south by river, and on the west by Moraduwaniyara; and containing in extent about 10 bags of paddy sowing. Valuation. Rs. 900.

(15) An undivided  $\frac{1}{2}$  part of Maragaha-addara, situated at ditto; and bounded on the north by Karanduwakumbura, east by Indurukuna, south by Gallala-addara, and on the west by Malittaliadda; and containing in extent about 2 bags of paddy sowing. Valuation Rs. 120.

(16) An undivided 1 part of Hittatiya-ira, situated at ditto, and bounded on the north by river, east by Indurukuna, south by Gallala-addara, and on the west by Malittaliadda; and containing in extent about 6 bags of paddy sowing. Valuation Rs. 554.
(17) An undivided 22 kurunies extent of paddy sowing

(17) An undivided 22 kurunies extent of paddy sowing of Dawatagaha-addara, situated at ditto; and bounded on the north by river, east Tantirige Indura, south by Radapittaniyawatta, and on the west by Dimiyannemulla; and containing in extent 10 bags of paddy sowing. Valuation Rs, 360.

(18) An undivided is part of Elenegoda, situated at Palatuwa aforesaid; and bounded on the north by river, east by Mohottigewila, south by Moraduwakumbura, and on the west by the river; and containing in extent about 1 amunam of paddy sowing. Valuation Rs. 90.

(19) An undivided 2 bags and 4 kurunies extent of paddy sowing of the field called Dewalagodawila, situated at ditto; and bounded on the north by Andiyakella, east by Kankanangewila, south by Patiranagewila and Giththannewila, and on the west by river; and containing in extent about 1 amunam and 8 kurunies. Valuation Rs. 320.

(20) An undivided 1 part of Helpatha, situated at ditto; and bounded on the north by Boralagepitawagura, east by Weligamalamahamigehelpatha, south by Iriconda, and on the west by river; and containing in extent about 1 amunam of paddy sowing. Valuation Rs. 340.

On Saturday, July 7, 1923, commencing at 9 A.M.

(21) An undivided <sup>3</sup>/<sub>8</sub> parts of Divelpitawagura, situated at Malimboda in the Weligam korale of Matara District, Southern Province; and bounded on the north by Indurukuna, east by Odeliadda, south and west by river; and containing in extent 1<sup>i</sup> amunam of paddy sowing. Valuation Rs. 450.

Deputy Fiscal's Office, Matara, May 8, 1923.

E. T. GOONEWARDENE, Deputy Fiscal. In the District Court of Matara

Omeru Neina Marikkar Matichehan Abdul Rahiman, Registrar of Marriages, &c., residing at Kadeweediya

Omeru Saibu Matichchan Mahamman Hanifa Hadjiar Matichchan ..... Defendant.

NOTICE is hereby given that on the days and at the hours specified below will be sold by public auction at the respective premises the right, title, and interest of the said plaintiff in the following property for the recovery of Rs. 799.28, viz. :--

On Wednesday, June 6, 1923, at 9 A.M.

1. The boutique No. 991 and the ground on which it stands on the land Joolgahawatta, situate at Kadeweediya in the Four Gravets of Matara District; and bounded on the north by a portion of the same land, east by another portion of the same land, south by high read, and on the west by boutique No. 990. Valuation Be. 700.

#### On Wednesday, June 13, 1923, at 2 P.M.

2. An undivided 2 parts of the land called Peragastudella, in extent about 20 acres, signate at Welihena in the Gangaboda pattu of the aforesaid District; and bounded on the north by Modingewile alogs Meeyannawila, east by Galgodawila, south by Crown jungle, and on the west by Modingewila alias Meeyannawila. Valuation Rs. 600.

3. The soil and trees of Hirimandiya in extent about 3 acres, situate at Welihena and Howpe in ditto; bounded on the north by Ihalawewa and Hirimandiyakumbura, east by Bowitiyaketiya, south by Peragaswila, and on the west by Meeyannawila *alias* Modingewila. Valuation Rs. 300.

Deputy Fiscal's Office, Matara, May 7, 1923. E. T. GOONEWARDERE, Deputy Fiscal.

#### In the District Court of Matara

M. J. Nanayakkara of Fort, Matara, and others . . Plaintiffs. No. 8,794. Vs.

(1) Lokupattiyege Don Andiris, Police Officers, Police Aparekka, and (3) Lokupattiyege Dans of ditto

ditto ...... Defendents. NOTICE is hereby given that on the dates and at the hours specified below will be sold by public auction at the respective premises the right, title, and interest of the said lst and 3rd defendants in the following property for the recovery of Rs. 2,500, and Fiscal's charges

N.B.—The properties marked Nos. 445, 7, 14, 20, 23, 25, and 26 will be sold subject to existing incumbrances.

#### On Friday, June 1, 1923, commencing at 9 A.M.

1. All that undivided 3/13 parts of the land called Mahawatta, situated at Uda Aparkka in the Wellaboda pattu of Matara District, Southern Ruovince; and bounded on the north by Lewdeniya, east by Badukoratuwa and Acharigewatta, south by Delgahahena, and on the west by Waladanagehena and Urapalaralagewatta; containing in in extent 2 acres 2 roods and 19 perches. Valuation Rs. 1,000.

2. All that undivided ½ part of the soil and fruit trees of the land called Digaheliyagahawatta, together with all the buildings standing thereon, at the said Palle Aparekka; and bounded on the north by Godellehena, east by a portion of Helhenewatta on which Lokupattivege Don Bastian resided, south by high road, and west by Kahatagahawatta; in extent about 2 acres. Valuation Rs. 4,000.

3. All that undivided  $\frac{1}{2}$  part of the soil and fruit trees of the land called Perakoratuwa, situated at Palle Aparekka aforesaid; and bounded on the north and east by high road, south by wela, and west by Perakoratuwe watta; in extent about  $\frac{1}{2}$  acre. Valuation Rs. 125.

4. All that undivided 4 kurunics extent of paddy sowing of the field Mallekumbura, situated at ditto; and bounded on the north by Perakoratuwa, east by high rcad, south by Ihalakumbura and on the west by Pinliadda; containing in extent 1 amunam of paddy sowing. Valuation Rs. 160. 6. All that field called Ihalakumbura at Palle Aparekka; and bounded on the north by Malakumbura, east by Tumpakumbura, south by Maha-ela, and on the west by Irikonda; containing in extent 6 bags of paddy sowing. Valuation Rs. 1,100.

7. Four kurunies of paddy sowing extent of the field called Irikonda, situated at ditto; north by Mallekumbura and Pinliadda, east by Ihalakumbura, south by Maha-ela, and on the west by Edandekumbura. Valuation Rs. 50.

8. All that undivided  $\frac{1}{5}$  part of the soil and fruit trees of the lands called Ambalagewatta and Paranagedarawatta *alia*: Hombawagawakoratuwa, at Palle Aparekka aforesaid; and bounded on the north by Medawatta, east by Crown land, south by field, and west by Elhenewatta; in extent about 5 acres. Valuation Rs. 200.

about 5 acres. Valuation Rs. 200. 9. All that undivided  $\frac{1}{2}$  part of the field called Kanuketiya, situated at ditto; and bounded on the north by Paranagederawatta, east by Andigewatta and Hapugodagewatte, south by Pinmulana, and on west by Udapitamulla; in extent 1 amunam of paddy sowing. Valuation Rs. 500.

10. All that undivided 1/12 part of the soil and fruit trees of the land called Yaddehigewatta, situated at ditto; and bounded on the north by Crown lands, east by Rajapaksagewatta, south by Pahalwatta, and on the west by Dandeniyegedera and Ihalawattekoratuwa. Valuation Rs, 100.

### 6 63

## On Saturday, June 9, 1923, commencing at 9 A.M.

11. All that undivided  $\frac{1}{2}$  part of Polpitideniya, at Palle Aparekka aforesaid; and bounded on the north and east by high road, south by Andigewatta, west by wela; in extent about 1 acre. Valuation Rs. 150.

12. All sthat land called Berawainnewatta, situated at Palle Aparekka aforesaid; and bounded on the north by Ihalah watta and Siyambalagahawatta, east by Godellewalawwa and Crown land, south by Godellewalawwa, and on the west by high road and Weebaddewalauwa; containing in extent about 3 acres. Valuation Rs. 1,500.

13. All that field called Aswadduma, situated at ditto; bounded on the north by Galpagodakuttiya, east by Piatakande, south by Walawwewatta, west by Radaliyadde; in extent 8 kurunies of paddy sowing Valuation Bs 200

in extent 8 kurunies of paddy sowing. Valuation Rs. 200. 14. All the soil and rubber plantations of the land called Kuruwitiyawatta, situated at Palle Aparekka aforesaid; bounded on the north by Watukumbura, east by Kuruwitiyawatta (another one), south by land belonging to the Crown, and on the west by high road; containing in extent about 5 acres. Valuation Rs. 1,800.

15. An undivided 1 part of the soil and trees of Kirimatimullewatta at ditto; and bounded on the north by Talawatta, east, by wela, south by Kolambainnewatta, west by Kirimatimulla, in extent 2 acres. Valuation Rs. 300.

16. All that undivided 1 part of the field called Udaparagahakumbura, at Palle Aparekka aforesaid; and bounded on the north by Lawallagahakumbura, east by Ceissarahakumbura, south by Gansabhawa road, and west by Pahenpanguparagahakumbura; in extent about 10 kurunies of paddy sowing. Valuation Rs. 100.

17. All that undivided 10 kurunies extent of the field called Pahenpanguparagahakumbura, at Palle Aparekka aforesaid; and bounded on the north by Lawallagahakumbura, east by Udaparagahakumbura, south by Gansabhawa road, and west by Livanaparagahakumbura; in extent about 24 kurunies of paddy sowing. Valuation Rs. 200.

18. All that undivided  $\frac{1}{2}$  part of the soil and fruit trees of the land called Poottugahakoratuwa, at the said Palle Aparokka; and bounded on the north by Gansabhawa road, east by Bogahakuttiya, south by Pattiyagodawatta, and west by Puwakwatta; in extent about 2 acres. Valuation Rs. 500.

### On Saturday, June 16, 1923, commencing at 9 A.M.

19. All that undivided  $\frac{1}{2}$  part of the land called Halmadinamulla, situated at ditto; and bounded on the north by Gansabhawa road, east by Paluwatta, south by Peelehena, west by Banakiyanagewatta; in extent about  $\frac{1}{2}$  acre. Valuation Rs. 20.

20. The undivided 9/10 parts of the eastern portion of Udumullehena, in extent about 12 acres, situated at Palle Aparekka in the said Wellaboda pattu; and bounded on the north by Bogahakuttiya and Koralegodella, east by Talahena and Divigalahena, south by Pattuweralagehena, and on the west by Udumulledeniya and Udumullehenekella. Valuation Rs. 180. 21. The undivided 8/28 parts of the eastern portion of

21. The undivided 8/28 parts of the eastern portion of Kuruwitiyawatta, in extent about 4 acres, situated at ditto; and bounded on the north by Watukumbura, east by Walandanagewatta and Galketiyehena, south by Kapudehena and on the west by the western portion of the same land. Valuation Rs. 50. 22. All that land called Paluwatta, at Kadawedduwa

22. All that land called Paluwatta, at Kadawedduwa in the said pattu; and bounded on the north by Polpelakoratuwa *alias* Gorakagahawatta, east by Wewakumbura, south by high road, and west by Wewagawawatta; in extent about 1 acre, together with the  $\frac{1}{2}$  part of the boiler standing on the said land. Valuation Rs. 500.

23. All that divided northern portion of the land called Meegahawatta, situate at Kadawedduwa in the said pattu; and bounded on the north by Pattinigewatta, east by Maharalageruppa, south by southern portion of the same land, west by Woekandedeniya, in extent about 3 roods, together with the tiled house of five cubits. Valuation Rs. 200.

24. All that undivided  $\frac{3}{4}$  parts of the soil and fruit trees together with the planter's  $\frac{1}{2}$  share of the second plantation of the land called Kirigahahenekoratuwa, situate at ditto; and bounded on the north by Sapugahawatta, east by Don Naidelaiwatta *alias* Wewagawawatta, south by Wedaralagekoratuwa, and west by Idippiligederawatta and Kirigahahena; in extent about 1 acre. Valuation Rs. 300.

#### On Saturday, June 23, 1923, commencing at 9 A.M.

25. All that undivided 12 kurunies of the field called Hewadiwala, situated at Uduwa in the Gangaboda pattu of the said district; and bounded on the north by Udumahakumbura, east by Maweekumbura, south by Bajjanliadda, and west by Walawwepallimahakumbura; in extent about 1 amunam of paddy sowing. Valuation Rs. 300.

26. All that undivided <sup>4</sup>/<sub>4</sub> parts of Ellanbene, situated at Uduwa aforesaid; and bounded on the north by Kendagahairikonda, east by Beliakula and Katirialiadda, south by Udumahakumbura, and west by Attalairikonda; in extent about 1 amunam of paddy sowing. Valuation Rs. 1,080.

27., All that field called Bajjamliadda, at Uduwa aforesaid; and bounded on the north by Hewadiwela, east by Kiralatteketiya, south by Peeligodakumbura, and west by Polkoratuwa and Tadegeliadda; in extent about 2 bags of paddy sowing. Valuation Rs. 720.

28. All that undivided 1/12 part of the field called Helpatha, at Uduwa aforesaid; and bounded on the north by Puwakgahakumbura and Marakkalapotuketiya, east by Udupilageliyadda, south by ela, and west by Elakajjugahaliadda and other portions of same field; in extent about 60 kurunies of paddy sowing. Valuation Rs. 200. 29. All that undivided  $\frac{1}{2}$  part of the soil and fruit trees

29. All that undivided  $\frac{1}{2}$  part of the soil and fruit trees of the land called Henewatta *alias* Alutwatta, situated at Uduwa aforesaid; and bounded on the north by Kopiwatta, east by Batalawelkoratuwa, south by Wadanapahewatta, and west by wela; in extent about  $1\frac{1}{2}$  acre. Valuation Rs. 400.

30. All that undivided 1/12 part of the soil and fruit trees of the land called Wadanapahewatta, at Uduwa aforesaid; and bounded on the north by field, east by Baduwatta, south by Henewatta *alias* Alutwatta, and west by a field; in extent about 1½ acre. Valuation Rs. 100.

31. The undivided  $\frac{1}{2}$  part of the divided and separated portion A of the field called Kompradoruwila *atias* Etambagahawila, in extent 16 acres 3 roods and 19 perches, situated at Palle Aparekka in the said Wellaboda pattu; and bounded on the north by Ata-amuna, east by portion B of the same field and Sahabanduwila and Kebellagahawala, south by Wenawattehena, and on the west by Deeyagaswila and Ulupallewila. Valuation Rs. 1,822.

32. The divided and separated portion B of the field called Kompradoruwila alias Etambagahawila, in extent 3 acres and 35% perches, situated at ditto; and bounded on the north by Ata-amuna, east by portions C and D of the same field, south by Sahabanduwila, and on the west by portion A of the same land. Valuation Rs. 678.

33. The divided portion C of the field called Kompradoruwila alias Etambagahawila, in extent 3 acres and  $35\frac{1}{8}$ perches, situated at ditto; and bounded on the north by Ata-amuna, east by Radagekumbura, south by portion D of the same land, and on the west by portion B of the same land. Valuation Rs. 678.

All that defined portion of the field called Wewe-34. watta, situated at Deeyagaha in the Wellaboda pattu aforesaid; and bounded on the north by Gansabhawa road, east by a portion of same land, south by a 3-feet road, and on the west by land described in plan No. 187,751; and containing in extent in length 46 fathoms from the western boundary towards the eastern boundary, and in breadth 4 fathoms from the 3-foot road to the northern boundary. Valuation Rs. 50.

35. All that undivided  $\frac{1}{5}$  part of the soil and fruit trees of, together with an undivided } part of the tiled house of 9 cubits standing on, the land called Wewewatta, at Palle Aparekka aforesaid; and bounded on the north by Weweatmaga, east by Crown land, south by portion of Wewewatta, and west by wewa and Lianagekoratuwa; containing in extent about 5 acres. Valuation Rs. 500.

	puty Fiscal's Officiatara, May 2, 1		E. T. Go	ONEWARDE Deputy H	
In the District Court of Matara.					
1) A. P. D. Abeysuriya, Proctor, of Matara, (2) Dr. A. F. Abeysuriya, by his atterney (3) A. P. E.					
Ab	ysuriya of Mata	ra	atterne	у (з) д. г. 	aintiffs.
Å	io. 9,604.	Vs			
	Samel Wirara	tnė. Ki	misteru	Arachehi	of

Docampahala ...... Defendant.

NOTICE is hereby given that on the following days, at the hours specified below, will be sold by public auction at the respective premises the right, title, and interest of the said plaintiffs in the following property for the recovery of a sum of Rs. 888.41.

Saturday, June 16, 1923, at 9.30 A.M.

(1) All that the lands called Udawalawatta, Pitakora-tuwa, Batadolahena, Udawalawattedeniya, Batadolakum-bura, Batadolagodella, Bata-addaragodella, and Puwak-gahawilahena (together with all the plantations and build-ings thereon), situated at Udukawa in Weligam korale of Matara District, Soutiern Province; and bounded on the north by Rasinwattata-aitideniya, east by Wella-addera-hena, Batadolahena, and Rosemount estate, south by Companghena, and west by Uduwilakumbura and Kos Compannehena, and west by Uduwilakumbura and Kos-gahahena; and containing in extent 14 acres and 10 perches. Valuation Rs. 4,500.

#### Monday, June 18, 1923, at 9 A.M.

(2)  $\frac{1}{4}$  of Kopikoratuwa (together with the buildings standing thereon), bearing assessment No. 115, situated at Kotuwegoda in Matara; and bounded on the north by high road, east by Maga-addaragederawatta, south by Mahawatta, and west by Vidane Appupadinchiwasitiya-watta; and containing in extent 6.31 perches. Valuation Rs. 3,000.

(3) 1 of Mahawatta alias Koggalahewage Uswatta (with the 13 cubits tiled house and the other buildings standing thereon), bearing assessment No. 115, situated at Kotuwegoda in Matara; and bounded on the north by Kopiwatta, east by Perumana Lebbegewatta, south by Kahakatchikankanangewatta, and west by Jankuruhennedigederawatta; and containing in extent 35.25 perches. Valuation Rs. 22,000.

Deputy Fiscal's Office, Matara, May 5, 1923. E. T. GOONEWARDENE, Deputy Fiscal.

		In the District Court of Matara.	
C.	А.	Gunawardena and another	H.Plaintiffe

Vs. No. 9,742. Inbu-(3) D. V. J. W. D. S. Abeygunawardena

ment Creditor. rana in Matara

(4) Hewaweraduwage Don Arnolis Wijeratna of Pamburana aforesaid ...... Judgment Debtor.

NOTICE is hereby given that on Tuesday, June 5, 1923, at 9 o'clock in the forenoon, will be sold by public auction at the spot the right, title, and interest of the said judgment debtor in the following property for the recovery of Rs. 152.02, viz. :--

All the soil and fruit trees of the land called Rajakan-kananappu Padinchiwahitiya Alugederawatta, in extent about 1 rood, situate at Pamburana aforesaid, in the Four Gravets of the Matara District ; and bounded on the north by Dalukattewatta, east by Kaluachchigewatta, south by Paranagederawatta, and on the west by Madihegewatta. Valuation Rs. 2,000.

Deputy Fiscal's'Office, E. T. GOONEWARDENE, Deputy Fiscal. Matara, May 7, 1923.

In the Additional Court of Requests, Matara.

Wickramage Don Juwanis of Wenagama and 

Vs.

No. 12,265.

(1) Dona Cornelia Wellappuli Wijeratne, (2) Nancy Dissanayake and husband (3) Andrayas Wajefingha Gunatilaka, (4) Francis Dissanaike, and (5) Rijindon Lefendants. Dissanayake, all of Ranchagoda . ...

NOTICE is hereby given that on Apturday, June 9, 1923, at 11 o'clock in the forenoon will be sold by public auction at the spot the right, title, and interest of the said defendents in the following defendants in the following property for the recovery of a sum of Rs. 56.45, being costs and damages :-

The soil and fruit trees of and the thatched house of 7 cubits standing on the land called Galpottedeniyemaha-watta, containing in extent about 22 acres, and situated at Banchagoda in Kendeboda Ranchagoda in Kandaboda pattu of Matara District, Southern Province; and bounded on the north by the Crown jungle, east by deniya alias Peragaswatta, west by Polhena, and south by Galpottedeniya.

Deputy Fscal's Office, E. T. GOONEWARDENE, Matara, May 4, 1923. Deputy Fiscal.

In the District Court of Matara.

No. 9,604. Vs.

Don Samel Wiraratne Kumesteru Argenchi . . . Pefendant.

NOTICE is hereby given that on Monday, May 28, 1923, at 3 P.M., will be sold by public auction of the premises the right, title, and interest of the plainter in the following property for the recovery of Rs. 888 4 5 viz. :--

#### At Mamadala.

One-third share of the southern portion in extent 59 acres 1 rood and 5 perches of the distern  $\frac{1}{2}$  share marked C. E. 2 of the eastern  $\frac{1}{2}$  share of bt C of the land called Mamadale Debaragasellelebima in East Giruwa pattu of the Hambantota district; which said southern portion is bounded : north, Walawe ganga, east, Mr. W. H. Jansz's property, now belonging to Abusackker; south, remaining portion of the said eastern 1 share marked C. E. 2 belonging to D. S. Wiraratne and described in deed No. 3,899 of December 27. 1912, attested by C. A. Gunaratne, Notary; and west, lot C, E. 1 of the same land belonging to the heirs of the late D. C. Wickramasuriya.

Deputy Fiscal's Office, Tangalla, May 2, 1923. J. E. SENANAYAKE, Deputy Fiscal.

rn Province In the District Court of Jaffna.

Ponnuppillai, widow of Vairavanather Vaitilingam of Vannarponnai East, personally and as administratrix No. 4,831, Testamentary, D. C., Jaffna. ..... Plaintiff. No. 17.321. Vs.

NOTICE is hereby given that on Wednesday, June 13, 1923, at 10.30 in the forenoon, will be sold by public auction at the spot the following decread property for the recovery of Rs. 925, with interest on 18. 500 at the rate of 12 per cent. per annum from November 30, 1922, until payment in full, provided such interest does not exceed Rs. 75, and costs Rs. 120 12, poundage, and charges, viz :---A piece of land situated at Trunelvely, Nallur Parish, Jaffna division of the Jaffna Bistrict, Northern Province, called Metkatheveerathunkapulam; containing or reputed to contain in extent 51 lachams varagu culture, of this

to contain in extent 51 lachams varagu culture, of this excluding the portion transferred, the remaining 31 lachams varagu culture with share of water belonging hereto in the well lying in the northern boundary land, way, and water course, house, and plantations; bounded or reputed to be bounded on the east by the property of Parupathy, wife of Vinasitamby, on the north by the property of Rasamma, wife of Kandiah, on the west by road, and on the south by lane.

A. VISVANADHAN, Fiscal's Office, Jaffna, May 8, 1923. Deputy Fiscal. Eastern Province. 1.1.1. In the preset Cour of Batticaloa. 1.100 K. V. Markandan of Puliantivu . .....Plaintiff. No. 5,236. Vs.

Saibothamby, Muhamadu Abdul Carder of Pottuvil ......Defendant.

NOTICE is hereby given that on Monday, May 28, 1923, commencing at 9 o'clock in the morning, will be sold by public auction at the spots the right, title, and interest of the said defendant in the following property, decreed to be sold for the recovery of the sum of Rs. 4,087 50, with legal interest from March 7, 1922, till payment in full, and costs Rs. 175 37<sup>1</sup>/<sub>2</sub>, interest shall not exceed Rs. 912 50 viz. :--

(1) A land lot No. 93,105 mentioned in play No. 3,640, A land lot No. 93,105 mentioned in plan No. 3,640, situated at Pottuvil in Panamai pattu, Battin loa District, Eastern Province; and bounded on the east by the land lots Nos. 93 and 106 mentioned in plan No. 3,640, south by the land mentioned in plans Nos. 245 and 242, west by the land lots Nos. 93 and 104 described in plan No. 3,640, and north by the land reserved for road; in extent 3 roods and 32 perches, with coconut trees and produce.
 The land called Pottur loadu, bearing lot No. 3,640,93,114, situated at the atorsaid place; and bounded on the north by the land reserved for road, east by land lots Nos. 77 and 624 and the land lots Nos. 77 and 625

lots Nos. 77 and 624 and the land lots Nos. 77 and 625 described in plan-No. 2,691, and west by the land lots Nos. 93 and 113 described in plan No. 3,640; in extent 1 acre and 38 perches, with all its rights.

(3) The land-lot Nos. 3,640/93,106 known as Pottuvil-kadu, situated at the aforesaid place; and bounded on the north by the land reserved for road, east by the land described in plans Nos. 2,160 and 843, south by the land lots Nos. 245 and 241, and west by the land mentioned in plans Nos. 262 and 927; in extent 3 roods and 32 perches, with all its rights.

(4) The land lots Nos. 77 and 703 known as Pottuvilpoomi, situated at the aforesaid place ; and bounded on the north by land in plans Nos. 211 and 707, east by the land reserved for road and the land mentioned in plans Nos. 194 and 823, south by land mentioned in plans Nos. 194 and 824, and west by lands mentioned in plans Nos. 194, 824 and

211,788, and the lot No. 77,702 described in plan No. 2,696; in extent 2 roods and 12 perches, with all its rights. (5) The land lot No. 77,707 known as Pottuvilpoomi,

situated at the aforesaid place ; and bounded on the north c by the land described in plan No. 211,790, east by road, south and west by land reserved for road; in extent 8 perches, with all its rights.

(6) The land lot No. 4,042/94,644, known as Savalaiveli, situated at the aforesaid place; and bounded on the north by the land lot No. 94,642 described in plan No. 4,042, east by the land mentioned in plan No. 155,298, south by the land mentioned in plan No. 155,298 and the land lot No. 94,642 mentioned in plan No. 4,042, and west by the land lot No. 94,642 described in plan No. 4,042 and the land in plan No. 155,298; in extent 2 roods and 17 perches, excluding the road passing through this, out of the land of this description and all rights an undivided.just half share.

(7) The land lots Nos. 4,042/94,642 and 941,645 known as Savalaiveli, situated at the aforesaid place; and bounded on the north by Crown land, the land lot No. 94,641 described in P. P. No. 4,042, and the land described in plan No. 155,298, east by Crown land and the land described in plan No. 155,298, and the land lot No. 94,644 described in plan No. 4,042, south by Crown land and the land reserved by the side of the bund, and west by Crown land; in extent 10 acres 2 roods and 10 perches, excluding the road passing through this, and of the land of this description and all

rights an undivided just half share. (8) The land lots Nos. 93,711, 93,717, and 93,718 described in P. P. No. 3,813 known as Periavattai and Sinnavattai, situated at the aforesaid place ; and bounded on the north by Crown land and road, south by the estate of Mr. Brown and Neerodai, east by village Crown land and road, and west by the land lot No. 93,719 described in P. P. No. 3,813 and Crown jungle; in extent 48 acres 3 roods and 36 perches, out of the land of this description and all rights an undivided i share. (9) The land lots Nos. 1,733/5,348 known as Sinna-

puthuveli, situated at the aforesaid place; and bounded on the north by the land lot No. 2,063 described in plan No. 11,708 Kantaiaar, east and south by land lot No. 2,065 described in P. P. No. 1,170, and west by the land described in plan No. 184,947; in extent 19 acres 3 roods and 32 perches, out of the land of this description and all rights an undivided 🚦 share.

(10) The land lot No. 5,347 known as Sinnaputhuveli, situated at the aforesaid place; and bounded on the north by the land lots Nos. 2,067 and 2,063 described in P. P. No. 1,170 and Kanthaiaar, east by land lot No. (1,788, south by the land lot No. 2,065 described in P. P. No. 1,170, and Palamadolai, and west by the tank of Puthuveli Grown land and the land lot No. 2,067 described in P. P. No. 1,170 in extent 28 acres 3 roods and 34 perches, out of the land of this description and all rights an undivided  $\frac{1}{3}$  share.

(11) The land lot No. 2,634/77,643 known as Palamunankuveli, situated at the aforesaid place; and bounded on the west by Crown land and the land lot No. D61 described in P. P. No. 2,694, and on all other sides by Crown land; in extent 2 acres 1 rood and 20 perches, out of the land of this description and all rights an undivided 1 share.

(12) A paddy land called Puthuveli, situated at the aforesaid place; and bounded on the north by Puthuveliodai and common bund of Kandupuliadiveli, east by Sinnodai, south by Crown land and Kampulianodai, and west by tank bund; in extent 52 acres, out of the land of this description and all rights an undivided 43/312 shares, an undivided share of the extent of 7 acres and 263 perches.

(13) A paddy land called Puthuveli, situated at the aforesaid place; and bounded on the east by Vadichalodai, west by tank and jungle, north by Pulliadipuddiveli, and south by Kanthaiaar; in extent 52 acres 3 roods, out of the paddy land of this description and all rights an un-divided  $\frac{1}{5}$  share.

(14) The land lot No. P23, known as Periasavalai, situated at the aforesaid place; and bounded on all sides by Crown land called Periasavalaicadu; in extent 8 acres 2 roods and 4 perches, out of this land of this description and all rights an undivided just 1 share.

Fiscal's Office, Batticaloa, May 3, 1923.

S. THURIYAPPAH, Deputy Fiscal. PART II. - CEYLON GOVERNMENT GAZETTE - MAY 11, 1923

In the District Court of Trincomalee.

360

S. Somasegarampillai ..... Plaintiff. No. 910. Vs.

Periyatamby Conamalai ......Defendant.

NOTICE is hereby given that on days, dates, hours, and places mentioned below will be sold by public auction the right, title, and interest of the said defendant to the following properties for the recovery of Rs. 2,562.30½, with further interest on Rs. 2,415.66 at 9 per cent. per annum from August 18, 1922, till payment in full, and poundage, to wit:—

### On Saturday, June 2, 1993, commencing at 9 A.M., at the spot.

1. A piece of land bearing issessment No. 17, together with the ola thatched houses and plantations standing thereon, situate at Division No. 4, Trincomalee, Eastern Province; boundaries: north, land belonging to Murugapper Vyramuttu; east, and belonging to Periyatamby Conamalai; south, road; and west, land belonging to Murugapper Vyramuthu; extent: east and west 24 fathoms and 1 cubit on each side, north and south 36 fathoms and 1 cubit on each side.

2. A piece of land bearing assessment Nos. 56 and 57, together with the ola thatched houses standing thereon, situate at Division No. 2, Trincomalee, Eastern Province; boundaries: north-east, land belonging to John Kelly and others; south-east, road and land belonging to J. M. S. Miranda; south-west, land belonging to Sinnatamby Nallatamby and others; and north-west, land belonging to Vetavanam Ponniah; extent, 1 road 2.40 square perches.

#### On Thursday, June 7, 1923, at 4 o'clock in the afternoon, at the spot.

3. A piece of land called Vatanapodialavarai (asai Gury, asaas), described as F60/1, situate at Mallikaitivu in Koddiyar pattu, Trincomalee District, Eastern Province; boundaries: north, Crown lands; east, Kanangkadduveli; south, water-course and Periyakeetuvial; and west, Pulavanarkeetuvial; extent, 20 acres 2 roods and 33 perches.

Fiscal's Office, C. VELUPILLAI, Trincomalee, May 4, 1923. Deputy Fiscal. North-Western Province. In the District Court of Kegalla. 2 Don Thelenis Ranasingha Appuhamy, Ranasin Appuhamillage Velun Peter Appuhamy, both of Hakurukumbura ..... Plaintiffs. No. 6,134. Vs. Punchi Banda Nellawa, on his own behalf and as an administrator of the estate of Dolly Illangakoon Gunawardana Kumarihamy, deceased ..... Defendant. NOTICE is hereby given that on Saturday, June 9, 1923, at 10 o'clock in the forenoon, will be sold by public auction at the premises the right, title, and interest of the said defendant in the following mortgaged property decreed to be sold under the decree entered in the above case, viz. :--1. The land called Weldehikamburagalagawapillewa of 1. The land called weatering in our agains a waphieve of 2 roods and 39 44/100 perchessin extent, situate on the Circular road in the town of Kurunegala; and bounded on the north by Circular road, on the east by kala tree and the land belonging to D. E. Dias, on the south by the limitary ridge of Weldehikumbura belonging to Appurala,

the land belonging to D. E. Dias, on the south by the limitary ridge of Weldehikumbura belonging to Appurala, and on the west by the land which had belonged to Esandy and now belonging to Samaranayake and the limitary ridge of the field belonging to Hapuwa; with the tiled house standing thereon.

#### Same day at 1 P.M., at the Premises.

2. The undivided southern 1 share of the contiguous lands called and known as Narangahamulahena of 2 pelas and 5 lahas paddy sowing and Malbuluwagawahena of 2 pelas and 5 lahas of paddy sowing in extent, situate at Nelawa, in Tiragandahe korale of Weudawili hatpattu, in the District of Kurunegala, North-Western Province; and

bounded on the north by the fence of the garden belonging to Ranhami Vidane, on the east by stream belonging to the Crown, on the south by the limit of the chena belonging to Punchibanda and the limit of Dingirinaidegehena, and on the west by the limit of Lunukahawanagalagawahena and mahakala tree.

3. The land called Palagalehenyaya of about 10 kurunies of kurakkan sowing in extent, situate at the aforesaid village; and bounded on the north by the fence of Ranhamividanegewatta and the village limit of Bogamuwa, on the east by the ela and the limit of Bandiralagehena, on the south by limit of Dingirinaidegehena and the limit of Bandiralagehena, and on the west by the Crown forest and galenda.

4. And undivided  $\frac{1}{3}$  share of the contigous lands called and known as Malbuluwagawahena, Imbulamulahena, Peragollehena, and Kandehena, containing in extent 3 pelas of kurakkan sowing, situate at the aforesaid village; and bounded on the north by the fence of the chena and the garden belonging to Ranhami Vidane and others, on the east by ela, on the south by imbul tree and limits of Narangahamulahena and of Matawawalawwehena, and on the west by Crown forest and rock.

5. An undivided 2/3 shares of Narangahamulahena of 7 lahas of kurakkan sowing in extent, situate at the aforesaid village; and bounded on the north by the imbul tree and Imbulamulahena, on the east by ela, on the south by Matawawalawwehena, and on the west by Kandehena.

6. The land called Ihalawattehena of about 1 pela of kurakkan sowing in extent, situate at the aforesaid village; and bounded on the north by the ditch of Matawawalawwehena and the limit of Radaunnechena, on the east by the limit of the chena belonging to Punchirala and others, on the south by the fence of Madahapolagekumbura, and on the west by Nelawa-ela.

7. Beruwekumbura of about 2 pelas paddy sowing in extent, situate at the aforesaid village; and bounded on the north by Dingirianpugekumbura, on the east by threshing-floor, on the south by Appuhamiaraccigekumbura, and on the west by Berupillawa. 8. Rukattanakumbura of about pelas of paddy sowing in extent, situate at the aforesaid village; and bounded on the worth by Foreidumatumbure on the onst by Bate

8. Rukattanakumbura of about a pelas of paddy sowing in extent, situate at the aforesaid village; and bounded on the north by Esseddumekumbura, on the east by Batapothamullekumbura belonging to the said Punchibanda Nelawa, on the sonth by Nakatigekumbura, and on the west by Mudalihamihitapuaratchilagekumbura.

9. An undivided 5/6 shares of Delgahakumbura of 3 pelas paddy sowing in extent, situate at the aforesaid village; and bounded on the north by limitary ridge of Casi Lebbelagekumbura, on the east by Delgahakumburawatta, and Ukkunaidegekumbura, on the south by limitary ridge of Punchiralavedaralagekumbura, and on the west by limitary ridge of the fields belonging to Bandirala and Appuhamy.

Âmount to be levied Rs.  $9,576 \cdot 74$ , with further interest on Rs. 5,000 at  $12\frac{1}{2}$  per cent. per annum from July 27, 1922, till date of final decree. and thereafter with legal interest on the aggregate amount of the principal and interest till payment in full and poundage.

Fiscal's Offic Kurunegala, May		S. D	. SAMABASINGHE, Deputy Fiscal.	
In the District Court of Chilaw.				
No. 6,966.		Vs.	vPlaintiff.	
Warnakulasuriya Chilaw	John	James	Permandel ofDefendant.	

NOTICE is hereby given that on Friday, June 8, 1923, at 9 o'clock in the forenoon, will be sold by public auction at the premises the right, title, and interest of the said defendant in the following property, for the recovery of Rs. 960.27, with interest on Rs. 995.22 at 15 per cent. per annum from January 7, 1921, up to May 30, 1922, and thereafter at the legal rate on the aggregate sum till payment in full, costs of suit, and poundage, viz. ;—

(1) An undivided 1 share of the boutique and premises, situate at 1st Cross street in Chilaw town; and bounded

on the north by land belonging to Ana Kana Savul Hamidu, east by the land of H. de Costa, south by the boutique of the heirs of Simon Moraes, and west by the high road; containing in extent about 10 perches.

(2) An undivided 5 share of the garden called Kohomba-gahawatta qlias. Nawalamarattaditottam and of the buildings standing thereon, situate at Sea street in Chilaw town aforesaid; and bounded on the north by dewata road, east by Piscal's road, south by garden of the heirs of Davidu Fernando and Savary Janse, and west by Sea street; containing in extent about 13 acre. (3) The land situate at Sea street in Chilaw town afore-

said; and bounded on the north and west by dewata road, east and south by the land of Mr. V. J. Cooke; containing in extent about 20 perches, together with the buildings standing thereon.

### At 3 o'clock in the afternoon.

(4) An undivided ‡ share of an allotment of land planted by Miguel, situate at Timilla in Anavilundan pattu of Pitigal korale north, in the District of Chilaw; and bounded on the north by the fields of Nicholas Fernandc and others, east by Akkarayankotuwa belonging to Nicholas Fernando and others, south by land belonging to Mr. S. A. Martin,

and west by high road; containing in extent about 3 acres. (5) An undivided  $\frac{1}{4}$  share of the lands called Kaliammalkoviltottam and Ambagahawatta, situate at Timilla aforesaid : and bounded on the north by the garden of Mr. Schrader and the land of Kumaran and others, east by the field of Nicholas Fernando and others, south by the garden of A. M. Fernando and others, and west by high

(6) An undivided share of the field called Kalithivayal, situate at Timilla aforesaid; and bounded on the north by Kaliviantottant belonging to the heirs of Andiappu Gamarala, east by the field of the heirs of A. J. Fernando, Notary, south by water course, and west by the field of H. de Costa; containing in extent about 40 parrahs of paddy sowing soil.

(7) An undivided 1 share of the field called Akkaravankotuwa, situate at Akkarayankotuwa in Anavilundan pattu aforesaid; and bounded on the north by Timillavelyaya, east by field belonging to Sadayan Gamarala and others, south by the garden belonging to the heirs of Alensu Fernando and others, and west by the gardens of Mr. S. A. Martin and others ; containing in extent about 40 parrahs of paddy sowing soil.

(8) An undivided 1 of 3 share of the garden called Monniankotuwa, situate at Timilla aforesaid; and bounded on the north by bund of Timillawewa, east by the field of Kandan Aiyan Pillai, south by garden of Andiappu Gamarala, and west by the water-course called Mudalikotuwa;

containing in extent about 10 parrahs of paddy sowing soil. (9) An undivided  $\frac{1}{4}$  share of the land bearing Z 615 called Kattialabiankotuwa, situate at Timilla aforesaid; and bounded on the north by the garden presently belonging to Mr. George Schrader, east by railway road, south by the Kalaviyankumbura belonging to Notary A. J. Fernando and others, and west by the garden belonging to Kanni Amman Kovil ; containing in extent about 5 acres.

Amman Rovn; containing in oracle of the field called Mudali-(10) An undivided  $\frac{1}{2}$  share of the field called Mudali-kotuwa, situate at Timilla aforesaid; and bounded on the north and south by gardens of Notary A. J. Fernando, east by the bund of Timillawewa, and west by gardens of the heirs of Andiappu Gamarala; containing in extent 25 parrahs of paddy sowing soil.

(11) An undivided 1 share of the land called Sittithinkial, situate at Timilla aforesaid; and bounded on the north by Kalianthottam, east by bund of Timillawewa, south by water-course, and west by Puttalam road ; containing in extent 20 parrahs of paddy sowing soil.

(12) An undivided i share of the field called Pariyarivayal, situate at Timilla aforesaid; and bounded on the north by field called Kalaviyantottam of A. J. Fernando, Notary, and Kumaravel, east by bund of Timillawewa, south by the water-course, and west by Puttalam road ; containing in extent about 1 parrah of paddy sowing soil.

Deputy Fiscal's Office, Chilaw, May 8, 1923. A. BASNAYAKA. Deputy Fisca!.

TCES IN TESTAMENTARY ACTIONS. Court of Colombo. In the Di unless the respondents above named, or any o her person or persons interested shall, on or before May 31, 1923, show der Nisi. sufficient cause to the satisfaction of this court to the In the Testamentary contrary. Matter of the Intestate Estate of the late Salpadoruge Charlotte Lousia Perera of Saunders place, San Sebastian, Jurisdiction. V. M. FERNANDO. No. 1,212. April 23, 1923. District Judge. Colombo, deceased. Salpadoruge David Perera of Saudders place, San Sebastian, Oolombo...... Petitic In the District Court of Colombo. F.... Petitioner. Order Nisi. Testamentary In the Matter of the Intestate Estate of th And late Jasinge Don Johanis Gunasekere Jurisdiction. (1) Salpadoruge Peter Henry Perera, (2) Salpadoruge Dedigomuwa in the Palle pattu of Hewa-No. 1,213. Arthur Francis Perera of Saunders place, San Sebasgam korale, deceased. tian, Colombo, (3) Salpadoruge Abraham Peter Bamunustchige Nona Hamy of Dedigomuwa Petitioner. Perera of Weedagama in the Adikari pattuof Rayigam korale . . ..... Respondents. And 🚴 THIS matter coming on for disposal before V. M. Fernando, Esq., Acting District Judge of Colombo, on April 23, 1923, in the presence of Mr. O. A. Jayasekera, District are the presence of Mr. O. A. Jayasekera, (1) Jasinge Don Romanis Gunasekere of Habarakada (2) Jasinge Dona Leisa Gunasekere, and her husband
(3) Kapuruge Don Charles, both of Panagoda, (4) Jasinge Don James Gunasekere, (5) ditto Don Bas-tian Gunasekere, (6) ditto Don Agris Gunasekere, all Proctor, on the part of the petitioner above named; and the affilavit of the soid petitioner dated April 29, 1923, having been read :

It is ordered that the petitioner be and he is hereby declared entitled, as father of the above-named deceased, to have letters of administration to his estate issued to him, of Dedigomuwa, in the Palle pattu of Hewagam korale ..... Respondents.

THIS matter coming on for disposal before V. M. Fernando, Esq., Acting District Judge of Colombo, on

April 23, 1923, in the presence of Mr. O. A. Jayasekera, Proctor, on the part of the petitioner above named; and the affidavit of the said petitioner dated March 24, 1923, having been read :

It is ordered that the petitioner be and she is hereby declared entitled, as widow of the above-named deceased, to have letters of administration to his estate issued to her, unless the respondents above named, or any other person or persons interested shall, on or before May 31, 1923, show sufficient cause to the satisfaction of this court to the contrary.

V. M. FERNANDO. April 23, 1923. District Judge. ۰. ,

> In the District Court of Colombo. Order Nisi.

Testamentary In the Matter of the Last Will and Testament of James Vanlangenberg Francis Mellonius of Colombo, deceased. Jurisdiction. No. 1,214.

Mellonius of Braybrooke place, Eva Gertrude Solembo ..... .....Petitioner.

THIS matter coming on for disposal before V. M. Fornando, Esq., Acting District Judge of Colombo, on April 23, 1923, in the presence of Messrs. P. D. A. Mack & Sons, Proctors, on the part of the petitioner above named ; and the affidavits (1) of the said petitioner dated April 5, 1923, and (2) of the attesting notary also dated April 5, 1923, having been read :

It is ordered that the last will of James Vanlangenberg Francis Mellonius, deceased, of which the original has been produced and is now deposited in this court, be and the same is hereby declared proved; and it is further declared that the petitioner is the executrix named in the said will, and that she is entitled to have probate thereof issued to her accordingly, unless any person or persons interested shall, on or before May 31, 1923, show sufficient cause to the satisfaction of this court to the contrary.

V. M. FERNANDO, April 23, 1923 District Judge. in the District Court of Colombo. V. Order Nasi. **G**pi V h the Matter of the Intestate Estate of the late Wriesinghe Kankanamge Nona Hamine of No. 23, Maligakanda in Testamentar Jurisdiction No. 1,223. Colombo, deceased. Kollura Appuhamillage Don Paulu Appuhamy of No. 23, Maligakanda in Colombo ..... Petitioner. And (1) Kollura Appuhamillage Dona Baby Nona, (2) ditto Margaret, (3) ditto Don Edwin Singho, all of No. 23, Maligakanda, in Colombo ..... Respondents. THIS matter coming on for disposal before V. M. Fernando, Esq., Acting District Judge of Colombo, on April 23, 1923, in the presence of Mr. T. C. S. Jayasingha, Proctor, on the part of the petitioner above named; and the affidavit of the said petitioner dated March 28, 1923, having been read: It is ordered that the petitioner be and he is hereby declared entitled, as widower of the above-named deceased, to have letters of administration to her estate issued to him. unless the respondents above named or any other person or persons interested shall, on or before May 31, 1923, show sufficient cause to the satisfaction of this court to the

April 23, 1923.

contrary.

V. M. FERNANDO, District Judge.

### In the District Court of Colombo

Order, Nisi.

Testamentary Jurisdiction. No. 1,225. In the Matter of the Intestore Estate of the late Domingo Robrigo Kankanamalage Magarida Maria Rodrigo Hamine of

Kandana, in the Ragam pattu of Alutkuru korale, deceased. Ą

Dona Francina Dissanayake Hamine of Kandana. Petitioner. THIS matter coming on for disposal before V. M. Fernando, Esq., Acting District Judge of Colombo, on April 23, 1923, in the presence of Mr O. A. Jayasekera, Proctor, on the part of the petitioner above named; and the affidavit of the said patitioner dated March 24 1023 the affidavit of the said petitioner dated March 24, 1923, having been read :

It is ordered that the petitioner be and she is hereby declared entitled, as mother of the above-named deceased, to have letters of administration to her estate issued to her, unless any person or persons interested shall, on or before May 31, 1923, show sufficient cause to the satisfaction of this court to the contrary.

April 23, 1923.

V. M. FERNANDO, District Judge.

In the District Court of Colombo. つり Order Nisi.

Testamentary In the Matter of the Intestate Estate of Jurisdiction. the late Peers Mohamadu Sarah of No. 1,226. Colpetty, decoused.

P. Noor Mohammadu of No. 7 Colpetter, S. Petitioner. THIS matter coming on for disposal before V. M. Fernando, Esq., Acting District Lydge of Colombo, on April 23, 1923, in the presence of Mr. D. W. Walpola, Proctor, on the part of the petitioner above named ; and the affidavit of the said petitioner dated March 22, 1923, houring boon mod.

having been read : It is ordered that the petitioner be and he is hereby declared entitled, as sone of the above-named deceased, to have letters of administration to his estate issued to him, unless any person or persons interested shall, on or before May 31, 1923, show sufficient cause to the satisfaction of this court to the contrary.

April 23, 1923.

V. M. FERNANDO, District Judge.

1

No. 7,

In the District Court of Colombo. Order Nisi.

In the Matter of the Intestate Estate of Testamentary the late Peer Mohamady Pathumma of Colpetty, decea Jurisdiction. Mohideen No. 1,227.

Peer Mohamadu Mohammadu Abulacher of No. 7, Colpetty ..... .Petitioner.

d

8.2m Peer Mohammadu Mohigeen Ismail Colpetty ..... ...Respondent.

THIS matter coming on for disposal before V. M. Fernando, Esq., Acting District Judge of Colombo, on April 23, 1923, in the presence of Mr. D. W. Walpola, Proctor, on the part of the petitioner above named; and the affidavit of the said petitioner dated March 22, 1923, having been read :

It is ordered that the petitioner be and he is hereby declared entitled, as brother of the above-named deceased, to have letters of administration to his estate issued to him, unless the respondent above named or any other person or persons interested shall, on or before May 31, 1923, show sufficient cause to the satisfaction of this court to the contrary.

April 23, 1923.

V. M. FERNANDO, District Judge.

CEYLON GOVERNMENT GAZETTE - MAY 11, 1923 363 to the said Clifford Henry Figg accordingly, with power ourt of Colombo reserved to John Heriot Hay, the other executor named in Order Nisi. the said will to apply for and obtain a similar grant. Testamentary In the Matter of the Intestate Estate of the Jurisdiction. late Peer Mohanabadu Mohamadu Asiya V. M. FERNANDO No. 1,228. Colombo, May 8, 1923. Acting District Judge. of No. 7, Petitioner. Peer Mohamadu Mohammadu Abubacker of No. 7, Colpetty ..... In the District Court of Colombo. Order Nisi. 121 And Mohammadu Ighideen Ismail of No. 7, In the Matter of the Intestate Estate of t Peer Testamentary late Maniangama Dewagey Helena Peref of Hiswella, in the Gangaboda patter of Siyane korale, in the District of Colomba, deceased Jurisdiction. No. 1,252. deceased. the affidavit of the said petitioner dated March 22, 1923, .....Petitioner having been read : It is ordered that the petitioner be and he is hereby And declared entitled, as brother of the above-named deceased, to have letters of administration to his estate issued to him, Kahangama Dewagey Lucia of Hiswella, in the Gangaboda pattu of Siyane korale, in the District of unless the respondent above named or any other person or persons interested shall, on or before May 31, 1923, show sufficient cause to the satisfaction of this court to the THIS matter coming on for disposal before V. M. Fernando, Esq., Acting District Judge of Colombo, on contrary. M. FERNANDO, May 8, 1923, in the presence of Mr. S. Ratnaswamy, Proctor, District Judge. April 23, 1923. on the part of the petitioner above named ; and the affidavit of the said petitioner dated May 8, 1923, having been read : It is ordered that the petitioner be and he is hereby declared entitled, as brother of the above-named deceased, Court of Colombo. to have letters of administration to her estate issued to nler Nisi. him, unless the respondent above named or any other person or persons interested shall, on or before May 24, In the Matter of the Intestate Estate of the late Rupasingly Aratchige Helena Perera of Nedimals, in the Palle pattu of Salpiti topal decased. Testa mentary 1923, show sufficient cause to the satisfaction of this court Jurisdiction. to the contrary. No. 1,237. V. M. FERNANDO, Lathpandurage Beterhella Perera and her husband
 Jayasinghage Don Cornelis Appthamy, both of Nedimala, in the Palle pattu of Salppi korale. . Petitioners. À May 8, 1923. District Judge. In the District Court of Negombo THIS matter coming on for disposal before V. M. Fer-nando, Esq., Acting District Judge of Colombo, on April 27, 1923, in the presence of Mr. O. & Jayasekere, Proctor, on the Order Nisi Testamentary Jurisdiction. No. 2,078. In the Matter of the Infestate Estate of Warnakulasooriya Keleti and Fernando of Mirisankotuwa, deceased. part of the petitioners above named ; and the affidavit of the said petitioners dated April 20, 1923, having been read : It is ordered that the 1st petitioner be and she is hereby THIS matter coming on for disposal before F. D. Riefls, Esq., District Judge of Negombo, of January 8, 1925 in the presence of Messrs, Corda & Cord, Proctors, on the par-of the petitioner Warnakulesoories Madelena Fernando of Mirisankotuwa, in the District of Chilaw; and the affidavit of the said petitioner dated January 4, 1923, having been read. declared entitled as daughter of the above-named deceased, to have detters of administration to her estate issued to her, unless any person or persons interested shall, on or before May 24 1923, show sufficient cause to the satisfaction of this court to the contrary. read : It is ordered that the 2nd respondent be and he is hereby V. M. FERNANDO, appointed guardian ad litem over 5th, 6th, 7th, 8th, and 9th April 27, 1923. District Judge. minor respondents for the purpose of this testamentary action, unless sufficient cause be shown to the contrary on District Cours of Colombo. or before January 30, 1923: It is further ordered that the petitioner be and she is X Will proved. Order Absolute Declyring Will proved. Testamentary In the fatter of the Last Will and Testahereby declared entitled, as the widow of the said deceased, to administer the estate of the deceased above named, and that letters of administration do issue to her accordingly, unless ment of Clifford William Booty of Little Jurisdiction. the respondents (1) Warnakulasooriya Porlentina Fernando, Moon, Rypon Dorrington, Shrewsbury, No. 1,250. her husband (2) Warnakulasooriya Selestinu Fernando, England, deceased. (3) Ana Fernando, (4) Migel Fernando, (5) Victoria Fernando, (6) Veronica Fernando, (7) Thomas Fernando, (8) Eizabeth Fernando, (9) Julius Fernando, all of Mirisan-THIS matter coming on for determination before V. M. Fernando, Esq., Acting District Judge of Colombo, on May 8, 1923, in the presence of Messrs. F. J. & G. de Saram, kotuwa, or any other person or persons interested shall; on or before January 30, 1923, show sufficient cause to the satis-Proctors for the petitioner Clifford Henry Figg of Colombo faction of this court to the contrary. and (1) the affidavit of the said Clifford Henry Figg dated April 30, 1923, and (2) the order of the Supreme Court dated April 23, 1923, having been read; and, on the motion of Messrs. F. J. & G. de Saram, it is ordered that the will F. D. PIERIS, District Judge. of the above-named Clifford William Booty, deceased, dated Time for showing cause is extended to May 15, 1923, November 6, 1922, an exemplification of which, under the before the District Court of Chilaw, in case No. 1,488. Seal of His Majesty's High Court of Justice in England, has been produced and now deposited in this court be and the same is hereby declared proved, and that probate of the said will of the said Clifford William Booty, deceased, be issued

N. M. BHARUCHA, District Judge. B 3 In the District Court of Negombo.

Order Nisi.

Testamentary Jurisdiction. No. 2,103.

364

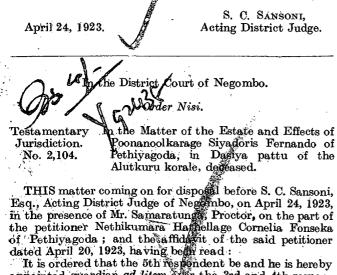
In the Matter of the Estate and Effects of Nethikumara Hathellage William Fonseka of Pethiyagoda, in Dasiya pattu of the Alutkuru korale, deceased.

THIS matter coming on for disposal before S. C. Sansoni, Esq., Acting District Judge of Negombe, on April 24, 1923, in the presence of Mr. D. W. Samaratunga, Proctor, on the part of the petitioner Nethikungara Hathellage Marie Fonseka of Pethiyagoda; and the affidavit of the said petitioner dated April 20, 1923, having been read: It is ordered that the 0th respondent be and he is berefy

It is ordered that the 9th respondent be and he is hereby appointed guardian *ad hiem* over the 3rd, 4th, 5th, 6th, Ath, and 8th minor respondents for the purpose of this testamentary action, unless spifficient cause be shown to the contrary on or before May 21, 1923.

It is further ordered that the petitioner be and she is hereby declared entitled, as the widow of the said deceased, to administer the estate of the deceased above named, and that letters of administration do issue to her accordingly, unless the respondents—(1) Murian Meta Cecilia Fonseka, assisted by her husband (2) Akelis Singho, (3) Arthur Daniel Fonseka, (4) Susan Geta Cecilia Fonseka, (5) Tellis Mary Fonseka, (6) Arthur Thomas Fonseka, (7) Edmund Henry Fonseka, (8) Martha Josephine Fonseka, (9) Suwaris Fonseka, all of Pethiyagoda—or any other person or persons interested shall, on or before May 21, 1923, show sufficient cause to the satisfaction of this court to the contrary.

The 9th respondent is hereby ordered to produce the said minors before this court at 10 A.M. on May 21, 1923, in connection with the above case.



It is ordered that the 5th respondent be and he is hereby appointed guardian *ad litem* over the 3rd and 4th respondents, who are minors, for the purpose of this testamentary action, unless sufficient cause be shown to the contrary on or before May 21, 1923.

It is further ordered that the petitioner be and she is hereby declared entitled, as the widow of the said deceased, to administer the estate of the said deceased above named, and that letters of administration do issue to her accordingly, inless the respondents—(1) Poonanoolkarage Agnes Fernando of Pethiyagoda, assisted by her husband (2) Leeniyakumarage Peter Jayasuriya of ditto, (3) Poonanoolkarage Carò Singho of ditto, (4) ditto Milly Fernando of ditto, (5) ditto 'Davith Singho of ditto—or any other person or persons interested shall, on or before May 21, 1923, show sufficient cause to the satisfaction of this court to the contrary.

The 5th respondent is hereby ordered to produce the said minors before this court at 10 A.M., on May 21, 1923, in connection with the above case.

April 24, 1923.

S. C. SANSONI, Acting District Judge.

# In the District Court of Negombo.

u

Order Nisi.

Testamentary Jurisdiction. No. 2,106. In the Matter of the Intestate Estate of Jayasinghe Appuhanillage Opn Samelis Appuhamy of Vithaner of A, deceased.

THIS matter coming on for disposal before F. D. Peries, Esq., District Judge of Negombo, on May 1, 1923, in the presence of Mr. D. L. E. Amarasinghe, Proctor, on the part of the petitioner Ariyapperuma Aratemic Dona Johana Cornelia Hamine of Vithana nulla, and the affidavit of the said petitioner dated March 18, 1993, having been read:

It is ordered that 5th respondent be and he is hereby appointed guardian *ad litem* for the purpose of this action, unless sufficient cause be shown to the contrary on or before May 24, 1923.

It is further ordered that the petitioner be and she is hereby declared entitled, as the undow of the said deceased, to administer the estate of the deceased above named, and that letters of administration do issue to her accordingly, unless the respondents—(1) Jayasinghe Appuhamillage David Appuhamy, (2) ditto Mary Nona, (3) ditto Eugin Nona, (4) ditto Podinona, (5) ditto Sadiris Appahamy, all of Vithanamulla—or any other person or persons interested shall, on or before May 24, 1923, show sufficient cause to the satisfaction of this court to the contrary.

F. D. PERIES District Judge. May 1, 1923. R In the District Court of Kalutara. Order Nisi.

Testamentary Jurisdiction. No. 1,514.

In the Matter of the Estate of the late Warsavitharanaget Meraya de Silva Lama Etana, deceased of Sriwedawalauwa, Nalluriwa, in Ranalure.

THIS matter coming on for disposal before W. H. B. Carbery, Esq., District Judge of Kalutara, on December 7, 1922, in the presence of Nr. L. O. K. Goonetilleke, Proctor, on the part of the petitioner Wadugey Daniel Fernando Waidyasekera, Ved. Muhandirahn of Siriwedawalauwa, Nalluruwa, in Panelure; and the addart of the said petitioner dated December 7, 1922, the ting been read : It is ordered that the said setitioner be and the is declared entitled, as the husband of the above-named deceesed, to have letters of the administration to her estate issued to

It is ordered that the said settiioner be and the is declared entitled, as the husband of the above-named deceased, to have letters of the administration to her estate asked to him, unless the respondents—(1) Wadraey Namey Waidyasekera, (2) Wadugey Somayati Waidyasekera Hamine, 1st and 2nd minors by their guardian *ad sitem* (3) Deheragoda Mudiyanselagey Lokumahatmaya, Deheragoda, all of Siriwedawalauwa, Nalluruwa; in Panadure—or any other person or persons interested shall, on or before March 13, 1923, show sufficient cause to the satisfaction of this court to the contrary.

It is further declared that the said 3rd respondent be and he is hereby appointed guardian *ad litem* over the 1st and 2nd respondents, mindes, for all the purposes of this action, unless the respondents of any other person or persons interested shall, on or before March 13, 1923, show sufficient cause to the satisfaction of this court to the contrary.

W. J February 21, 1923.

W. H. B. CARBERY, District Judge.

The date for showing cause against the above Order Nisi is extended to April 24, 1923.

March 13, 1923.

ARTHUR DE ABREW, Acting District Judge.

The date for showing cause against the above Order Nisi is extended to May 22, 1923.

April 24, 1923.

W. H. B. CABBERY, District Judge...



THIS matter coming on for disposal before W. H. B. Carbery, Esq., District Judge of Kalutara, on March 22, 1923, in the presence of Mr. D. E. de Zilva, Broctor, on the part of the petitioner Bogodage Baby Nong ef Udahamulla; and the affidavit of the said petitioner dated February 14, 1923, having been read :

It is ordered that the said petitioner be and she is hereby declared entitled, as widow of the above-named deceased, to have letters of administration to this estate issued to her, unless the respondents (1) Manage Rennie Sinno, (2) Melius Sinno,  $r_{3}$ : Instina Harry, (4) Daniel Sinno, (5) Engeltina Harry, minors, by their guardian *ad litem* (6) Madavitavitanage Simon Barers of Talpitiya—or any the property of the prop other person or persons interested shall, on or before May 17, 1923, show sufficient cause to the satisfaction of this

court to the contrary, 1/2 It is further ordered that the said 6th respondent be and he is hereby appointed guardian *ad litem* over the 1st to 5th respondents, minors, for all the purposes of this action, unless the respondents or any other person or persons interested shall, on or before May 17, 1923, show sufficient cause to the satisfaction of this court to the contrary.


B. CARBERY, March 22, 1923. District Judge. In the District Court of Kalutara.

The the Matter of the Estate of the late Cyril Constants de Silva Jayasooriya Koonewardene, deceased of Panadure. Testamentai Jurisdiction No. 1,545.

rder Nisi.

THIS matter coming in for disposal before W. H. B. Carbery, E. District Judge of Kalutara, on April 14, 1923, in the presence of Mr. J. E. L. Wiresingha, Proctor, on the part of the petitioner Mildred Flora de Silva Jayasooriya Goonewardene (nee Wijeskriya) of Dodanduwa; and the affidavit of the said petitizher dated February 16, 1923, having been read :

It is ordered that the said perificiner be and she is hereby declared entitled, as the widow of the above-named deceased, to have letters of administration to his estate issued to her, unless the respondent-(1) Cyril Claude Goonewardene, minor, by his guardian ad litem, (2) S. R. Wijesuriya of Dodanduwa—or any other person or persons interested shall, on or before May 31, 1923, show sufficient cause to the satisfaction of this court to the contrary.



Matter of the Estate of the late Cicy Testamentary In the de Livera, deceased, of Horana. Jurisdiction. No. 1,547.

THIS matter coming on for disposal before W. H. B. Carbery, Esq., District Judge of Kalutara, cn April 26, 1923, in the presence of Mr. J. B. L. AViresingha, Proctor, on the part of the petitioner Dr. Fredrick de Livera of Horana; and the affidavit of the petitioner and of the attesting witnesses dated March 17, 1923, having been read: It is and what that the init heat will and testament of

It is ordered that the joint last will and testament of Cicy de Livera of Horana, deceased, and of Dr. Frederick de Livera of Horana, dated August 29, 1922, and now deposited in this court, be and the same is hereby declared proved, unless any person or persons interested shall, on or before June 14, 1923, show sufficient cause to the satisfaction of this court to the contrary.

It is further declared that the said Dr. Fredrick de Livera is the executor named in the said will, and that he is entitled to have probate of the same issued to him accord- . ingly, unless any person or persons interested shall, on or before June 14, 1923, show sufficient cause to the satisfaction of this court to the contrary.

W. H. B. CARBERY, District Judge. April 26, 1923.

### In the District Court of Kandy.

#### Order Nisi.

Testamentary Jurisdiction. No. 3,988.

In the Matter of the Estate of the last Kerutta Meydin Lebbe's son Mata Lebbe, deceased, of Pilhiledeniya Udagampaha of Pata Dumbara

THIS matter coming on for disposal before Pathue Edward Pieris, Doctor of Letters, District Judge, on March 27, 1923, in the presence of Mr. H. A. C. Wickremeratne, Proctor, on the part of the petitioner Mulandrimalagegeder Kuppa Umma of Pihilledeniya : and the affidavit of th said petitioner dated March 27, 1923, and his petition having been read :

It is ordered that the said partitioner Muhandrimalage-gelera Kuppa Umma, as the vidow of the deceased above named, be and she is hereby geclared entitled to have letters of administration to the extert of the deceased issued to her accordingly, unless (1) Muhandrimalagegedera Sara Umma, (2) Saboor Umma, both of Pihilledeniya, or any person or persons interested shall, on or before May 21, 1923, show sufficient cause to the satisfaction of this court to the contrary.

March 27, 1923.

P. E. PIERIS, District Judge.

#### In the District Court of Kandy.

Testamentary In the Matter of the Estate of the late Jurisdiction. Velu Pulle's daughter Sella Muttu, de No. 3.993. ceased, of Matale.

THIS matter coming on for disposal befores Paulus Edward Pieris, Doctor of Letters, District Judge, Kandy, on March 29, 1923, in the presence of Messae. Wijayatilake & Wijayatilake, Proctors, on the part of the petitioner Setti Karupanner Ramalingam; and the affidavit of the said petitioner dated March 28, 1933, and his petition having been read :

It is ordered that the said petitioner Setti Karupanner Ramalingam, as the husband of the deceased above named, be and he is hereby declared ensitled to have letter of administration to the deceased state, issued to him accordingly, unless the respondents, Kadirawail's widow, Sinnatchy of Karandapone in Kinigoda korale, Kegalla, or any person or persons interested shall, on or before May 21, 1923, show sufficient cause to the satisfaction of this court to the contrary.

March 29, 1923.

P. E. PIERIS. District Judge.

In the District Court of Galle.

#### Order Nisi.

Testamentary In the Matter of the Estate of the late Jurisdiction. Meilo Thabrew Wijeratne, decrased, of No. 5,757. Patagangoda in Welitara.

THIS matter coming on for disposal before A. P. Boone, Esq., District Judge, Galle, on April 16, 1223, in the pre-/ sence of the petitioner Mr. Richard Lavi Ferera, Secretary of the District Court of Galle; and the affidavit of the said nettioner dated April 16, 1923, how of the said petitioner dated April 16, 1923, having been read : It is ordered that the said petitioner, as secretary of this court, be and he is hereby appointed as official administrator to the estate of the deceased above named, and that letters of administration be issued to him accordingly, unless the respondents, viz., (1) Grace Joslin de Soysa Siriwardene,

(2) Wilfred Arthur de Zoysa Siriwardene, (3) Nelly Mar-garet de Zoysa Siriwardene, (4) Milly Violet de Zoysa garet de Zoysa Siriwardene, (4) Milly Violet de Zoysa Siriwardene, (5) Beatrice Rita de Zoysa Siriwardene, all of Patagangoda in Welitara, (6) Clement Alexander Thabrew of Patagangoda in Welitara, shall, on or before May 31, 1923, show sufficient cause to the satisfaction of this court to the contrary.

It is further ordered that the said 6th respondent be appointed guardian ad litem over 1st to 5th minor respondents, unless the said respondents shall, on or before May 31, 1923, show sufficient cause to the satisfaction of this court to the contrary

A. P. BOONE, April 16, 1923. District Judge. the Districe Court of Matara. Order Nisi. Testamentary the Matter of the Intestate Estate of late Hewaradage Caro of Kebiliyapola, No. 2,901. deceased. Rangappulige Babappu of Kebillyapola .... Petitioner. Vs. (1) Hewaradage Sedoris of Ittadeniya, (2) ditto Sabo of ditto, (3) ditto Sadina of ditto, (4) ditto Salaman of ditto, (5) ditto Cristina of ditto, (6) ditto Salaman of ditto (7) ditto Babanchoo of ditto, (8) Kalubada-nage Sinnappu of ditto, (9) Gajasinradage Babanis of ditto, (10) Hewaradage Caro of ditto .... Respondents. THIS matter coming on for disposal before E. Rodrigo, Esq., District Judge of Matara, on March 8, 1923, in the presence of Mr. R. B. Gooneratne, Proctor, on the part of the petitioner above named ; and the petition and affidavit of the said petitioner dated March 6, 1923, having been read : It is ordered that the petitioner Rangappulige Babappu be and he is hereby declared entitled to have letters of administration to the estate of the said deceased issued to him accordingly, unless the respondents above named shall, on or before June 1, 1923, show sufficient cause to the satisfaction of this cougt to the contrary. E. RODRIGO, March 8, 1923. District Judge. e District Court of Matara. Matter of the Estate of the deceased Testamentary leegasdeniye Kankanange Dingiappu. Jurisdiction. No. 2,903. late of Urugamuwa. Under Rs. 2,500. Meegasdeniye Kankanange Jamis Appu of Uru-... Petitioner. gamuwa ..... Vs. (1) Hewa Nayakage Balahamy of Urugamuwa, (2) Meegasdeniye Kankanange Nanhamy of ditto, (3) ditto Dingihamy of ditto, (4) ditto Deonis of ditto, (5) ditto Hinnihamy of ditto......Respondents. THIS matter coming on for disposal before E. Rodrigo, Esq., District Judge, Matara, in the presence of Mr. J. S. Wirasinha, Proctor, on the part of the petitioner above named; and the petition and affidavit of the said petitioner dated February 13, 1923, having been read : It is ordered that the petitioner Meegasdeniye Kankanange Jamis Appu sufficient cause to the satisfaction of this court to the be and heis hereby declared entitled, asson of the deceased,

to administer the said estate, and that letters of administration do issue to him, unless the respondents above named shall, on or before May 14, 1923, show sufficient cause to

the satisfaction of this court to the contrary.

It is also ordered that the 1st mspondent, Hewa Nayakage Balahamy, be and she is hereby appointed guardian ad litem over the minors 2nd to 5th respondents, unless sufficient cause shown to the contrary.

Å

March 26, 1923.

E. RODRIGO, District Judge.

In the District Court of Matara. Order Nisi. In the Matter of the Estate of the late James Dias Siriyardona Samaraweera, ex Vidane Aracheli of Paradinya, deceased. No. 2,908. Under Rs. 2,500. aveera Pol-Dona Carlina Siriwardena Sanda . Petitioner. watta Vs. (1) Alice Siriwardena Samaraweera of Kolwatta, (2) nes Dias Siriwardena Samaraweera of Johannes Dias Siriwardena Respondents. ditto

THIS matter coming on for disposal before E. Rodrigo, Esq., District Judge of Matara, on April 17, 1923, in the presence of Mr. E. P. Wijetunge, Prostor, on the part of the petitioner above named; and the petition and affidavit of the said petitioner dated April 17, 1923, having been read:

It is ordered that the petitioner, Dona Carlina Siriwardena Samaraweera be and she is hereby declared entitled, as sister of the said deceased, to administer the said estate, and sister of the said deceased, to administer the said estate, unless letters of administration do issue to her accordingly, unless the respondents above named shall, on or before May 30, 1923, show sufficient cause to the satisfaction of this court to the contrary.

It is also ordered that the 2nd respondent Johannes Dias Siriwardena Samaraweera be and she is hereby appointed guardian ad litem over the 1st respondent (a minor) Alice Siriwardena Samaraweera, unless sufficient cause be shown to the contrary, on or before May 30, 4923.

E. RODRICO, April 17, 1923. District Judge. In the District Court of Jaffna. Order Nisi. Testamentary In the Matter of the Estate and Effects of Parupathippillai, wife of Munigesu, late of Karaitivu West, second Jurisdiction. No. 5.042. Arumugam Murugesu of Karaitiyu West . Petitioner. (1) Murugesu Rajaratmam of Karativu West and (2) Murugar Arumugam of ditto, the lat respondent is a minor and appears by his guardian by *litem* the 2nd respondent ...... Respondents. THIS matter of the petition of the above named peti-tioner, praying for letters of administration to the estate of the above-named deceased, copping on for disposal before G. W. Woodhouse, Esq., District Judge of Jaffna, on March 13, 1923, in the presence of Messrs. Casippillai & Cathiravelu, Proctors, on the part of the petitioner; and the affidavit of the petitioner dated January 31, 1923, having been read : It is declared that the petitioner is the husband of the deceased, and is entitled to have letters of administration to the estate of the deceased issued to him, unless the respondents shall, on or before May 15, 1923, show

March 20, 1923.


contrary.

G. W. WOODHOUSE. District Judge. (1) Kanakammah, daughter of Tambiah (2) Parupatham, widow of Thamu of Tellippathi, the 1st respondent is a minor by her guardian and litem the 2nd respondent ...... Respondents.

THIS matter of the petition of Aromugan Charles Chellappah of Tellippallai, praying for letters of administra-tion to the estate of the above named deceased, Ponnammah, wife of Vythialingain Tambian, coming on for disposal before G. W. Woodhouse, Ksq., District Judge, on April 23, 1923, in the presence of Mr. M. Cooke Thurairetnam, Proctor, on the part of the petitioner; and the affidavit of the petitioner dated February 14, 1923, having been read: the petitioner dated February 14, 1923, having been read : It is declared that the petitioner is the next of kin of the said intestate and is entitled to have letters of administration to the estate of the said intestate issued to him, unless the respondents of any other person shall, on or before May 15, 1923, show sufficient cause to the satisfaction of this count to the contrary.

April 23, 1923. W. WOODHOUSE, District Judge. In the District Court of Jaffna. Nisi. y In Testamentary Kanthar Nagalingan of Mathagal, dethe Jurisdiction. No. 5,074 ceased. 2 Kanthar Vythilingam of N gal ..... Petitioner. 12 4.1 (1) Ramasy, widow of Nagalingam of Mathagal, (2) Nagalingam Kanapathy of ditto, and (3) Parupatham, daughter of Nagalingam of ditto; the 2nd and 3rd 

THIS matter of the petition of Kanthar Vythilingam, the above-named petitioner, praying for letters of administration to the estate of the above-named deceased, Kanthar Nagalingam of Mathagal, coming on for disposal before G. W. Woodhouse, Esq., District Judge, on April 26, 1923, in the presence of Mr. M. Vythialingam, Proctor, on the part of the petitioner; and the affidavit of the petitioner dated May 2, 1923, having been read : It is declared that the petitioner is the lawful brother of the said intestate and is entitledite have letters of administration to the estate of the said intestate issued to him, unless the respondents or any other perion shall, on or before May 17, 1923, show sufficient cause to the satisfaction of this court to the contrary.



ditto, (3) Vettivaloe Kanagasabai of ditto. . Respondents.

THIS matter of the petition of the above-named petitioner, praying that the above-named 3rd respondent be

appointed guardian ad litem over the minors, the 1st and 2nd respondents, and that letters of administration to the estate of the above-named deceased be issued to the petitioner, coming on for disposal before G. W. Woodhouse; Esq., District Judge, on April 20, 1923, in the presence of Mr. V. T. Swaminather, Proctor, on the part of the petitioner; and the affidavit of the petitioner dated April 5, 1923; having been read :

It is ordered that the above-named 3rd respondent be appointed guardian ad litem over the minors, the 1st and 2nd appointed guardian *au intern* over the minors, the 1st and 2nd respondents, for the purpose of representing them in this case, and that the petitioner, be declared enabled to have letters of administration to the estate of the said intertain issued to him, as her lawful furband, unless the above name respondents or any other person interested shall, on or before May 22, 1923, show sufficient cause to the satisfaction of this court to the contrary this court to the contrary.

April 25, 1923.

G. W. WOODHOUSF, District Judge.  $\sim M_{\odot} g^{1/2}$ 

1 A #

In the District Court of Puttalam.

#### Anna the Order Nisi.

Testamentary In the Matter of the Intestate Estat David Richard Brito, late of Puete Jurisdiction. No. 536. deceased.

### Between

.... Petitioner, Charles Wilmot Brito of Puttalam ...

#### And

THIS matter coming on for disposal before George Cockburn Miles, Esq., Additional District Judge, Puttelam, on April 18, 1923, in the presence of Mr. V. M. Anthonippillar, Proctor, on the part of the petitioner; and the petitioner's affidavit and petition having been read:

It is ordered that the petitioner be and he is hereby entitled to have letters of administration to the abovenamed estate issued to him, unless the respondents above named shall, on or before May 15, 1923, show sufficient cause to the contrary to the satisfaction of this court.

May 1, 1923.

G) C. MILES, Additional District Judge. 8

#### In the District Court of Chilaw. 4

#### Order Nisi.

In the Matter of the Intestate Estate of the late Warn kula Weerasooriya Jayatilleke Cathanne Rowel Bandirippuwa, deceased.

#### Between

Costa Patabandige John Stephen/Dalpadado റെ Bandirippuwa ..... ..... Petitioner.

(1) Costa Patabandige Mary Benedicta Dalpadado, (2) Mary Caroline Dalpadado, both of Bandirip-

THIS action coming on for disposal before N. M. Bharucha, Esq., District Judge of Chilaw, on April 16, 1923, in the presence of Mr. E. J. S. Ameresekere, Proctor, on the part of the petitioner; and the affidavit of the petitioner dated February 13, 1923, having been read : It is ordered (1) that the petitioner, as son-in-law of the deceased be and he is hereby declared entitled to have letters of administration to the estate of the deceased issued

to him, (2) that the 2nd respondent be and she is hereby appointed guardian ad litem of the 1st minor respondent for all the purposes of this action, unless any person or persons interested shall, on or before May 16, 1923, show sufficient cause to the satisfaction of this court to the contrary.

N. M. BHARUCHA, April 16, 1923. District Judge. the District Court of Chilaw. Testamentary n the Matter of the Intestate Estate of Surva Hetti Mudiyanselage Appuhamy of Kumarakattuwa, deceased. Įn. Jurisdiction. No. 1,477. Suriya Hetti Mudiyanselage Pinhamy of Mandalana ..... ..... Petitioner. And (1) Ranmenika, (2) Poiya and huspand (3) James, all of Mandalana, (4) Allis Appu, (5) Graciyanu, both of Dummaladeniya ..... ..... Respondents. THIS matter coming on for disposal before N. M. Bharucha, Esq., District Judge of Chilaw, on December 13, 1922, in the presence of Messrs. Corea & Corea, Proctors, on the part of the petitioner above named; and the affidavit of the said petitioner dated December 13, 1922, having been read : > It is ordered that the petitioner above named be and he is hereby declared entitled, as brother of the above-named deceased, to have letters of administration to his estate issued to him accordingly, and that the 6th respondent be appointed guardian ad litem over the 5th respondent, who is a minor, for the purpose of these proceedings, unless any person or persons interested shall, on or before May 18, 1923, show sufficient cause to the satisfaction of this court to the contrary. N. M. BHARUCHA, December 13, 1922 District Judge. n the District Court of Chilaw. Orden Nisi. the Matter of the Intestate Estate of the Testamentary 4 at Alahakonmudalige Allis Appuhamy Jurisdiction. n Sandanangani, deceased. Rodi Sing Appuhamy of Sanda-No. 1.493. Alahakonmudalige ..... Petitioner. nangama ..... And Ratnayakemudalige Kaluhainy of Sandanangama,
 (2) Alahakonmudalige Henda muhamy of Pothuwatawana,
 (3) Alahakonmudalige Hendrick Appuhamy of Kahatawila,
 (4) Yapahamillage Ransohamy, her husband (5) Andris Sinno, foth of Haldanduwana,
 (6) Yapahamillage Menickhany,
 (7) Yapahamillage Gonesekere,
 (8) Yapahamillage Martin Sinno,
 (9) Yapahamillage Anandahamy,
 (10) Yapahamillage Kanudahamy,
 (11) Yapahamillage Kanudahamy,
 (12) Alahakonmudalige Ransohamy, her husband (43) Samarasinghe Mudalige Ransohamy, her husband (43) Samarasinghe Mudalige Jales Sinno of Sandanangama, (1) Ratnayakemudalige Kaluharny of Sandanangama,

lige Jales Sinno of Sandanangama, (14) Alahakonmudalige Menickhamy, her husband (15) Jayasundara Hitihamillage Juanis Appuhamy of Nedalagame in Katugampola korale hatpattuwa of the 

THIS matter coming on for disposal before N. M. Bharucha, Esq., District Judge of Chilaw, on March 2, 1923, in the presence of Messrs. Cooke & Pandittesekere, Proctors, on the part of the petitioner; the petition and affidavit of the said petitioner having been read:

It is ordered that the 11th respondent be and he is hereby appointed guardian ad litem of the 6th, 7th, 8th, 9th, and 10th-named minor respondents for the purpose of this

action, and that the petitioner be and he is hereby declared entitled, as one of the children, to-administer the estate of the said deceased, and that letters of administration do issue to him accordingly, unless the respondents above named or any other person or persons interested shall, on or before May 17, 1923, show sufficient cause to the satisfaction of this court to the contrary. 5

March 2, 1923.

N. M. BHARUCHA, District Judge.

Order Nisi extended to May 17, 1923.

In the District Court of Chilaw.

Order Nisi.

Testamentary In the Matter of the Intestate Late of the Jurisdiction. late Warnakulasuria Veronica Fernando of Marehena-agara in Mahawewa, deceased. No. 1.489.

Warnekulasuria Gregoris Fernando et Marchene gara Petitioner. And 3

(1) Warnekulasuria Francis Fernando, and (2) Warne-

THIS matter coming on for disposal before N. M. Bharucha, Esq., District Judge of Chilaw, on February 15, 1923, in the presence of Mesrs Cooke & Pandittesekere, Proctors, on the part of the petitioner above named ; the petition and affidavit of the said petitioner having been read: It is ordered that the petitioner, as the husband of the deceased, is entitled to letters of administration, unless the respondents above named shall, on or before April 16, 1923, show sufficient cause to the satisfaction of this court to the contrary. this court to the contrary.


February 15, 1923.

N. M. BHARUCHA, District Judge.

Order Nisi extended to May 16, 1923.

In the District Court of Chilaw. Order Nisi. In the Matter of the Intestate Estate of the Testamentary late Senanayake Mudiana Jurisdiction. Appuia ge No. 1,502. sinno Appuhamy Kilimertvana, of deceased. Senanayake Mudianselage Bartin Appulation Kirimetiyana ..... Petitioner. And Jayasekere Mudiyanselage Nonnohamy aliai Marihamy of Kirimetiana, (2) Senanayeka Mudianse-lage Jangohamy, her hushand (3) Subasinghe Assessino Appuhamy ditto, (4) ditto. Ranohamy Ser husband (5) Arthanayaki Mudelige Badiot, Sppu-hamy, both of Ettiyawele, (6) Senanayate Mudian-selage Charles Appuhamy, (7) ditto Thomas Appu-hamy, (8) ditto Allis Appuhamy, (9) ditto Raiohamy hamy, (8) ditto Allis Appihany, (9) ditto Rajohamy, her husband (10) ditto Villiam Appuhamy, (11) ditto Johan Nona, a minor, appearing by her guardian *ad litem* the 1st respondent, (12) Senanayake Mudian-selage Elis Nona, (13) ditto Nandawati, both are minory approximation in their morphics. minors, appearing by their guardian ad litem the <sup>3</sup>..... Respondents. lst respondent .....

THIS matter coming on for disposal before S. A. Martin, Esq., Acting District Judge of Chilaw, on April 7, 1923, in the presence of Messrs. Cooke & Pandittesekere, Proctors, on the part of the petitioner above named; the petition and affidavit of the said petitioner having been read: It is ordered that the 1st respondent be and she is hereby appointed guardian *ad litem* of the 11th, 12th, and 13th minor respondents for the purpose of this action, and that the petitioner be and he is hereby declared entitled, as one of the children, to administer the estate of the said deceased and that letters of administration do issue to him, unless the respondents above named or any other person or persons interested shall, on or before May 14, 1923, show sufficient cause to the satisfaction of this court to the contrary.



THIS matter coming on for disposal before S. A. Martin, Esq., Acting District Judge of Chilaw, on April 7, 1923, in the presence of Messrs. Cooke & Pandittesekere, Proctors, on the part of the petitioner above named; the petition and affidavit of the said petitioner having been read: It is ordered that the 9th respondent be and he is hereby appointed guardian *ad litem* of the 11th, 12th, 13th, 14th, and 15th minor respondents for the purqose of this testamentary case, and that the petitioner be and he is hereby declared entitled, as one of the children, to administer the estate of the said deceased, and that letters of administration do issue to him, unless the respondents above named or any other person or persons interested shall, on or before May 14, 1923, show sufficient cause to the satisfaction of this court to the contrary.

> N. M. BHARUCHA, District Judge.

In the District Court of Badulla. Order Nisi. In the Matter of the Intestate Estate of Ketakelewalawwe Jayasundar, Kumari-hamy of Hedillewalawward Parara Teta mentary Jurisdiction. B 682. gama, deceased. Between (1) Hedillewalawwe Rajapaksa Wahala Mudiyanselage Punchi Bandara of Paranagama ... .....Petitioner. And is ordered (1) that the petitioner, as husband of the deceased, be and he is hereby declared entitled to have letters of administration to the estate of the deceased issued to him; (2) that the 3rd respondent be and he is hereby appointed guardian ad litem of the 1st and 2nd minor respondents for all the purposes of this action, unless any person or persons interested shall, on or before May 16, 1923, show sufficient cause to the satisfaction of this court to the contrary. L. D. C. HUGHES, District Judge. April 18, 1923. In the District Court of Badulla Order Nisi. In the Matter of the Intest Testamentary Estate of Haron Imbram Mohamedoi in Badulla. deceased. Jurisdiction. ageder B 684. in Badulla, deceased Between Welagedera Alauddin Imbram Mohamed in Badulla ..... Petitioner. And (1) Nona Rahamma Mohamed, (2) Nona Sirjah Mohamed Imbram of Baguila..... Respondents THIS matter coming on for disposal before Leslie Donald Charleston Hughes, Esc., District Judge of Badulla, on April 23, 1923, in the presence of Mr. S. M. Jayesuriya, Proctor, on the part of the petitioner; and the affidavit of the petitioner dated April 19, 1923, having been read: It is ordered that the metitioner assoc of the demand.

It is ordered that the petitioner, as son of the deceased, be and he is hereby declared entitled to have letters of administration to the estate of the deceased issued to him, unless any person or persons interested shall, on or before May 16, 1923, show sufficient cause to the satisfaction of this court to the contrary.

April 23, 1923.

L. D. C. HUGHES, District Judge.

369

H. BOSS COTTLE. GOVERNMENT PRINTER, COLOMBO, CEYLON.