

# Cevlon Government Gazette

Published by Authority.

## No. 7,302 - FRIDAY, DECEMBER 22, 1922.

# Part II.—Legal.

Separate paging is given to each Part in order that it may be filed separately.

PAGE

.. 1211

1213

# NOTIFICATIONS OF CRIMINAL SESSIONS.

BY virtue of a Mandate to me directed by the Hon. the Supreme Court of the Island of Ceylon, I do hereby proclaim that a Criminal Session of the said Court for the Western Circuit will be holden at the Court-house at Colombo, on Wednesday, January 10, 1923, at 10 o'clock of the morning of the said day.

PAGE

And I do hereby require and inform all persons concerned therein to attend at the time and place above mentioned, and not to depart without leave asked and granted.

Fiscal's Office, Colombo, December 16, 1922. W. DE LIVERA, for Fiscal, W. P.

BY virtue of a Mandate to me cirected by the Hon. the Supreme Court of the Island of Ceylon, I do hereby proclaim that a Criminal Session of the said Court for the Districts of Chilaw and Puttalam will be holden at the Court-house at Colombo, on Wednesday, January 10, 1923, at 11 o'clock of the morning of the said day. And I do hereby require and inform all persons concerned therein to attend at the time and place above mentioned, and not to depart without leave asked and granted.

Fiscal's Office, S. D. SAMARASINHA, Kurunegala, December 13, 1922. for Fiscal.

BY virtue of a Mandate to me directed by the Hon. the Supreme Court of the Island of Ceylon, I do hereby proclaims that a Criminal Session of the said Court for the Districts of Avissawella and Ratnapura will be holden at the Courthouse at Colombo, on Wednesday, January 10, 1923, at 11 o'clock of the morning of the said day.

And I do hereby require and inform all persons concerned therein to attend at the time and place above mentioned, and not to depart without leave asked and granted.

Fiscal's Office, H. W. CODRINGTON, Ratnapura, December 14, 1922. Fiscal.

Servinotices of insolvency.

In the District Court of Colombo.

No. 3,022. In the matter of the insolvency of M. J. Amjah of Dawson street and Nona Halim of No. 6, Kew goad, Slave I.land, both carrying on business under the name, style, and firm of M. C. Careem & Co. at No. 12, Kayman's Gate, Colombo.

NOTICE is hereby given that a meeting of the creditors of the above-named insolvent will take place at the sitting of this court on January 23, 1923, for proof of claim of P. L. S. Annamalay Chetty.

By order of court, A. E. PERERA, Colombo, December 15, 1922. for Secretary.

### In the District Court of Colombo.

No. 3,164. In the matter of the insolvency of Moona Soona Moona Sudalaiandia Pillai of No. 15, Fourth Cross street, Colombo, carrying on business under the name, style, and firm or vilasam of Moona Soona Moona.

NOTICE is hereby given that a meeting of the creditors of the above-named insolvent will take place at the sitting of this court on January 16, 1923, to annul the adjudication in the above matter.

By order of court, P. DE KRETSER, Colombo, December 14, 1922. Secretary.

**B**1

1211

**121**2 In the District Court of Negombo. In the District Court of Colombo. In the matter of the insolvency of Kumara In the matter of the insolvency of S. L. M. No. 152 I. No. 3,147. singhe Hettiaratchige Manuel Dassanayaka Buhary of No. 91, Hulftsdorp street, Colombo. Appuhamy of 3rd division, Bolawalana, in NOTICE is hereby given that a meeting of the creditors Negombe. of the above-named insolvent will take place at the sitting of this court on January 23, 1923, for granting a certificate NOTICE is hereby given that the first sitting of this court in the above matter is adjourned to January 22, 1923. of conformity to the insolvent. By order of court, P. DE KRETSER, By order of court, C. EMMANUEL, Secretary. Colombo, December 14, 1922. Negombo, December 18, 1922. Secretary. In the District Court of Colombo. In the matter of the insolvency of Leanage Henry Perera of Florington, Welikada, In the District Court of Kalutara. No. 3,190. No. 173. In the matter of the insolvency of Thamby in Colombo. Lebbe Marikar Mohamado Salideen Marikar of Kalutara. WHEREAS L. H. Perera has filed a declaration of insolvency, and a petition for the sequestration of his estate NOTICE is hereby given that the certificate of insolvency has also been filed by Aliyadurage John Soysa of Welikada under the Ordinance No. 7 of 1853: Notice is hereby given that the said court has adjudged the said L. H. Perera applied for by the above-named insolvent has been refused. By ord >r of court, R. MALALGODA, insolvent accordingly; and that two public sittings of the December 19, 1922. Secretary. court, to wit, on January 23, 1923, and on February 6, 1923, In the District Court of Kalutara. will take place for the said insolvent to surrender and conform to, agreeably to the provisions of the said Ordinance, In the matter of the insolvency of Mestiage Don No. 174. and for the taking of the other steps set forth in the said Arnolis Goonetilleke Appuhamy of Wadduwa. Ordinance, of which creditors are hereby required to take NOTICE is hereby given that a meeting of the creditors notice. of the above-named insolvent will take place at the sitting By order of court, P. DE KRETSER, of this court on January 23, 1923, for consideration of the Colombo, December 14, 1922. Secretary. issue of a certificate of conformity to the insolvent. In the District Court of Colombo. By order of court, R. MALALGODA, In the matter of the insolvency of Ambrose No. 3,191. December 15, 1922. Secretary. Silva of Baillie street, Fort, Colombo. WHEREAS A. Silva has filed a declaration of insolvency, In the District Court of Kalutara. and a petition for the sequestration of his estate has also No. 175. In the matter of the insolvency of Robert Aron been filed by H. Don Andries Appu of Kalubowila under the Goonetilleke of Panadure. Ordinance No. 7 of 1853: Notice is hereby given that the said court has adjudged the said A. Silva insolvent accord-NOTICE is hereby given that a meeting of the creditors of the above-named insolvent will take place at the sitting ingly; and that two public sittings of the court, to wit, on January 23, 1923, and on February 6, 1923, will take place of this court on January 16, 1923, for the appointment of for the said insolvent to surrender and conform to, agreeably an assignee. to the provisions of the said Ordinance, and for the taking By order of court, R. MALALGODA, December 12, 1922. of the other steps set forth in the said Ordinance, of which Secretary. creditors are hereby required to take notice. By order of court, P. DE KRETSER, In the District Court of Kandy. Colombo, December 14, 1922 Secretary. No. 1,663. In the matter of the insolvency of Alfred Edward Wickremasinghe of Trincomalee In the District Court of Colombo. street, Kandy. In the matter of the insolvency of Joseph No. 3,192. NOTICE is hereby given that the order of adjudication Henry Ekanayaka of Mount Lavinia made in above case has this day been annulled.

> By order of court, P. MORTIMER, December 20, 1922. Secretary.

In the District Court of Kandy.

In the matter of the insolvency of John No. 1,666. Wilhelmus Samuel Attygalle.

WHEREAS J. W. S. Attygalle has filed a declaration of insolvency, and a petition for the sequestration of his estate has also been filed by Arthur Pate of Kandy under the Ordinance No. 7 of 1853: Notice is hereby given that the said court has adjudged the said J. W. Attygalle an insolvent accordingly; and that two public sittings of the court, to wit, on January 26, 1923, and February 16, 1923, will take place for the insolvent to surrender and conform to, agreeably to the provisions of the said Ordinance, and for the taking of the other steps set forth in the said Ordinance, of which creditors are hereby required to take notice.

By order of court, P. MORTIMER, December 18, 1922. Secretary.

In the District Court of Galle.

In the matter of the insolvency of Hector Lionel No: 478. de Silva of Ambalangoda.

NOTICE is hereby given that the second sitting of this court in the above matter has been adjourned for January 17, 1923.

By order of court, RICHARD L. PERERA, Galle, December 15, 1922. Secretary.

WHEREAS J. H. Ekanayaka has filed a declaration of insolvency, and a petition for the sequestration of his estate has also been filed by H. M. Samaraweera of Colombo under the Ordinance No. 7 of 1853: Notice is hereby given that the said court has adjudged the said J. H. Ekanayaka insolvent accordingly; and that two public sittings of the court, to wit, on January 23, 1923, and on February 6, 1923, will take place for the said insolvent to surrender and conform to, agreeably to the provisions of the said Ordinance, and for the taking of the other steps set forth in the said Ordinance, of which creditors are hereby required to take notice.

By order of court, P. DE KRETSER, Colombo, December 14, 1922. Secretary.

In the District Court of Colombo.

In the matter of the insolvency of Lionel No. 3,193. Weerappass of Colpetty, Colombo.

WHEREAS L. Weerappass has filed a declaration of insolvency, and a petition for the sequestration of his estate has also been filed by W. Fernando of Dean's road under the Ordinance No. 7 of 1853: Notice is hereby given that the said court has adjudged the said L. Weerappass insolvent accordingly ;. and that two public sittings of the court, to wit, on January 23, 1923, and on February 6, 1923, will take place for the said insolvent to surrender and conform to. agreeably to the provisions of the said Ordinance, and for the taking of the other steps set forth in the said Ordinance, of which creditors are hereby required to take notice.

By order of court, P. DE KRETSER. Colombo, December 15, 1922. Secretary.

# NOTICES OF FISCALS' SALES.

1.75

-31-1-

#### Western Province.

In the District Court of Colombo.

Semboagey Dona Rosaline Fonseka, widow of the late Dunuwillehewagey Don William of Colpetty ... Plaintiff.

No. 2.298 of 1921.

Kondagamage Ellen Grero of No. 71, Galle road, Bambalapitiya, Colombo ..... Defendant. 

Vg.

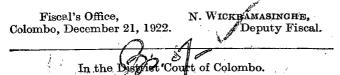
NOTICE is hereby given that on Thursday, January 18, 1923, will be sold by public auction the right, title, and interest of the said defendant in the following property for the recovery of the sum of Rs. 230, being damages up to August 7, 1921, and further damages at the rate Rs. 120 a year from August 8, 1921, till delivery of possession of the land to the plaintiff, and costs of suit Rs. 1,213.791, viz. :-

#### At 10.15 A.M.

1. All that allotment of land marked A being a divided. portion of prémises known as Elfindale and bearing assessment No. 71, situated at Bambalapitiya in Ward No. 9, within the Municipality and in the District of Colombo, within the municipality and in the District of Colombo, Western Province; and which said divided allotment marked A is bounded on the north by premises bearing assessment No. 70 called Ardgowan, on the east by lot C allotted to Jessie Grero, on the south by the road reserva-tion 10 feet wide and lot marked B allotted to Alice Grero, and on the west the high road to Galle; containing in extent 27 perches according to the figure of survey thereof dated December 17, 1907, made by C. A. O. Buyzer dated December 17, 1907, made by C. A. O. Buyzer, Registered Licensed Surveyor.

At 10.30 A.M.

All that allotment of land marked C, being a divided portion of premises known as Elfindale and bearing assessment No. 71, situated at Bambalapitiya aforesaid; and which said divided allotment marked C is bounded on the north by premises bearing assessment No. 70 called Ardgowan, on the east by the lot marked F allotted to Miss Charlotte Groro, on the south by a road reservation 10 feet wide, and on the west by lot marked letter A; containing in extent 27 perches according to the aforesaid figure of survey thereof made by the said Surveyor.



Vs. N8 4.683.

(1) Dionysius Bernard Gunasekara of Colombo, (2) Alfred Barnes Gunasekara of Hampstead, London, Alfred Barnes Gunasekara of Hampsteau, Longon, England, (3) Edwin Ivers Gunasekara of Colombo, (4), Victor Roland Gunasekara of Colombo, (5) Charles Hector Gunasekara of Colombo, (6) Lucy Gunasekara of Colombo, widow of the late Myadoris de Silva Guna-sekara, deceased, (7) Dionysius Bernard Gunasekara of Colombo trustee of the will of the late Myadoris de Silva Gunasekara and his widow the 6th defen-dent dant ...... Defendants.

NOTICE is hereby given that on Friday, January 26, 1923, at 10 A.M., will be fold by public auction at the premises the following property, mortgaged with the plaintiff by bond No. 476/51 dated January 15 and 25, 1921, attested by P. G. Cook, of Colombo, Notary Public, and D. F. Morterer, Network and decreased on Long and D. E. Martensz, Notary Public, and decreed and ordered to be sold by the order of court dated November 17, 1922, for the recovery of the sum of Rs. 128,244 · 29, with interest at the rate of 7 per cent. per annum on Rs. 125, 198 from April 26, 1922, till date of decree, October 11, 1922, and

thereafter further interest in the aggregate amount of the decree at the rate of 9 per cent. per annum till payment in full, and costs of suit and Rs. 371.25 paid as taxes, viz. :-

All that house and ground called Monsoon Villa, together with all the houses and promises whatsoever standing thereon, situated and lying at Colpetty, within the Muni-cipality and District of Colombo, Western Province, of the Island of Ceylon; bounded on the north by the Storm Lodge, the property of A. R. Ginger, on the south by the property of the heirs of Mrs. I. B. Paterson, on the east by the Colpetty road, and on the west by the sea; containing in extent 1 acre 2 roods and  $16\frac{1}{2}$  perches according to the figure of survey and discription thereof dated November 24, 1875, duly authenticated by Lieutenant-Colonel F. B. Fyers, R.E., Surveyor-General, excluding, however, therefrom the land taken over by Government for railway purposes, and all the right, title, interest, and claim whatsoever of the defendant in to, upon, or out of the said land, buildings, and premises.

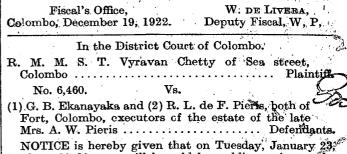
Fiscal's Office, W. DE LIVERA, Colombo, December 19, 1922. Deputy Fiscal, W. P.

#### In the District Court of Colombo. P. R. M. Periya Caruppen Chetty of 182, Sea street, Colombo..... Plaint Vs. No. 5,702.

(1) Esebiya Rodrigo and (2) B. F. Rodrigo, both of Wall street, Kotahena, Colombo ..... Defendants.

NOTICE is hereby given that on Saturday, Jaunary 27, 1923, at 1 P.M., will be sold by ublic auction at the premises the right, title, and interest of the said defendants in the following property for the recovery of the sum of Rs.  $602 \cdot 25$ , together with interest on Rs. 500 at 18 per cent. per annum from July 24, 1922, till date of last decree, November 3, 1922, and thereafter on the aggregate amount of such principal and interest at 9 per cent. per annum from the date of decree, November 3, 1922, till payment in full, and for costs of suit (bill of costs not yes texed), viz. :-

All that land and premises bearing assessment No. 25. situated at Brassfounder street, Colombo; and bounded on the east by Brassfounder street, on the south by the property of S. P. T. de Croos, on the west by the property of Nathalia Cunja Mandar, and on the north by the property of John Rodrigo; containing in extent about 38 perches.



1923, at 10.30 A.M., will be sold by public auction at the premises the right, title, and interest of the said defendants. as executors of the estate of the late Mrs. A. W. Pieris, in the following property, for the recovery of the sum of Rs. 1,785 25, with legal interest thereon from October 6, 1922, till payment in full, and costs, viz.

The allotment of land called and known as Richiewatta, situated at Bambalapitiya road, within the Municipality of Colombo, Western Province ; and bounded on the north by land belonging to Gabriel Silva, on the east by Bambalapitiya road, on the south by reservation for a road, and on the west by land belonging to Bambalapitiya Hindu temple (kovila); and containing in extent within these boundaries 24 acres more or less.

Fiscal's Office, Colombo, December 18, 1922.

W. DE LIVERA, Deputy Fiscal, W. P.

#### In the District Court of Colombo.

(1) Satarasinge Emis Appu	, (2) Tala	gallag	e Puncl	nappu, 🍐	
and (3) Talagallage Poo Palle pattu of Hewagan	liappu, a	ll of l	lomage	ıma in	¥.,
No. 40.461 of 1921.	Vs.	•••••		T 18111011	.18.

(1) Talagallage Elias Appu, (13) Talagallage Denis Appu,

(14) Vithanage Don Siman ..... Defendants. NOTICE is hereby given that on Friday, January 26, 1923, will be sold by public auction at the respective premises the following property for the recovery of the sum of Rs. 62.391 from the 1st defendant, and Rs. 175 jointly from the 13th and 14th defendants, viz. :---

At 2 P.M.

The right, title, and interest of the 1st defendant in and to the following property, to wit :-

(1) The lot marked E together with the house No. 1, mentioned in plan No. 1,733 dated April 23, 1918, January 11, 1921, made by James Rodrigo, Licensed Surveyor, of the allotment of land called Kongahawatta, situated at Oruwela in the Palle pattu of Hewagam korale; the said lot E is bounded on the north by the land of Talagalage Sillappu and others and property of Talagalage Siman alias Sinnappu and others, on the east by lot D allotted to the 13th defendant, on the south by road, and on the west by lot F allotted to the 3rd, 4th, 5th, 6th, 8th, and 10th defendants jointly; in extent 1 rood and 14.63 perches.

#### At 2.30 р.м.

The right, title, and interest of the 13th defendant in and to the following property, to wit :--

. .

(2) The lot marked D together with the house No. 4 appearing in plan No. 1,733 dated April 23, 1918/January 11, 1921, made by James Rodrigo, Licensed Surveyor, of the allotment of land called Kongahawatta, situated at Oruwela aforesaid; the said lot D being bounded on the north by land of Talagalage Sillappu and others, on the east by lot C allotted to the lst, 2nd, and 3rd plaintiffs jointly, on the south by road, and on the west by lot E allotted to on the south by road, and on the west by lot E allotted to the 1st defendant; containing in extent 1 acre and 3.90 perches.

#### At 3 р.м.

The right, title, and interest of the 14th defendant in and to the following property, to wit :---

(3) The lot marked B together with the house No. 2 appearing in plan No. 1,733 dated April 23, 1918/January 11, 1922, made by James Rodrigo, Licensed Surveyor, of the allotment of land called Kongahawatta, situated at Oruwela atornent of hand called Konganawatta, situated at Oruweia aforesaid; the said lot B being bounded on the north by the road, on the east by lot A allotted to the 11th defendant and property of Talagalage Girigoris, on the south by the properties of Talagalage Karonchi Appu and Talagalage Siman *alias* Sinnappu and others, on the west by the property of Talagalage Simon *alias* Sinnappu and others; containing in extent acre and 3.90 perches.

••
ff.
bs.
əd
s.
ər.
4,
es

the right, title, and interest of the said 1st added defendant in the following property for the recovery of the sum of Rs. 117.09, being pro rata costs due to the Commissioner, viz. :-

All that lot marked B in plan No. 1,793 dated December 21, 1920, made by James Rodrigo, Licensed Surveyor of the land called Hedawakagahalanda, situated at Pinnemada in the Adikari pattu of Siyane korale; the said lot being

bounded on the north by land claimed by villagers, on the east by lot C, on the south by road to Mabole, and on the west by lot A allotted to Kankanige Caroline Charlotte Perera Nanayakkara; containing in extent 8 acres 2 roods and 37 perches.

Fiscal's Office, Colombo, December 18, 1922.	W. DE LIVERA, Deputy Fiscal, W. F.
In the District Cour	t of Colombo.
S. M. Saheed of No. 2, Silversmith	a street, Colombo Plaintiff.
No. 53,081. Vs.	

L. B. Perera of Lanka Villa, Borella, Colombo, Defendant. NOTICE is hereby given that on Friday January 12, 1923, at 4 P.M., will be sold by public auction at Lanka Villa, Cotta road, Colombo, in the following movable property for the recovery of the sum of Rss 2,235, with legal interest thereon from May 23, 1919, still payment in full, and costs of suit taxed at Rs. 572.772, viz. :-

One round table, 6 ebony chairs, 1 gbony couch, 6 bent-wood chairs, 4 nadun arm chairs, 10 fattan chairs, 4 nadun lounges, 1 screen, 4 almirahs, 1 small almirah, 1 table, 16 pictures, 1 piano, 1 cabinet, 1 writing table, 16 nadun chairs, 1 small table, 2 small toilet tables, 3 rattan mattings, 2 coir mattings, 1 clock, 1 glass almirah, 6 gas lamps, 1 stand, 1 whatnot, 3 benches, 1 spittoon, 56 pots with flower plants.

Fiscal's Office, Colombo, December 20, 1922.	N. WICKRAMASINHA, Deputy Fiscal.
In the Court of Requ	ests of Negombo.
A. Velupillai of Negombo	Plaintiff.
No. 30,288. V	3.

NOTICE is hereby given that on January 137 1923, commencing at 10 o'clock in the forenoon, while sold by public auction at the premises the right, title, and interest of the said defendant in the following property, viz. :-

The land called Dehimalgahawatta, situate at 1st Division, Thammita, within the gravets of Negombo ; and bounded on the north by water-course, east by Thammita road, south by the land of Leisohamy and others, and west by water course ; containing in extent about 2 acres.

Amount to be levied Rs. 258.62, with interest thereon at 9 per cent. per annum from August 17, 1922, till payment.

Deputy Fiscal's Office, FRED G. HEPPONSTALL, Negembo, December 19, 1922. Deputy Fiscal.

	In	the Dis	triçt Court	of Color	nbo.	1. Total	
Muttu street	Kuna	Muna	Arumugan	n Che	tty of	, Šea Plaint	iff.
Unawat duwa		Kapuge	Robert			Wad- i colatina	ill.
No	. 6,386.		Vs.		. W	pro-	
Barnige	Carolis	s Abayas	ena of Pana	dure	<i>U</i> .I	)efenda	nt.

NOTICE is hereby given that on Saturday, January 20, 1923, commencing at 11 o'clock in the forenoon, will be sold 1923, commencing at 11 o'clock in the forenoon, will be sold by public auction at the boutique at Kiripellagahawatta in Panadure in the following property (mortgaged by the defendant with plaintiff and declared bound and execut-able for the decree entered in the said case) for the recovery of Rs. 4,551 .75, with interest thereon at the rate of 9 per cent. per annum from September 28, 1922, till payment in full, and costs, viz. :--

#### Upstairs.

1 jakwood glass almirah with hats of different shapes

. s

jakwood almirah jakwood almirah

1 1 jakwood almirah

1 jakwood almirah with mirror 1 jakwood counter

1 table (made of common wood) in two pieces 4 bentwood chairs

C

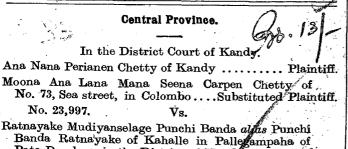
	·
5 black coloured common chairs	
1 jakwood whatnot	
I petrol lamp	· · · · · · ·
3 pictures	· · · · · · · · · · · · · · · · · · ·
1 desk made of common wood	
1 table made of common wood	
1 pair antlers	ſ
1 iron bed with jakwood tent	•
1 filter	and the second sec
Downstairs.	
1 jakwood glass almirah with sund	lmu goode
1 jakwood almirah with sundry go	
1 jakwood almirah with sundry go	
1 jakwood almirah with sundry go	
1 jakwood almirah with sundry go 5 jakwood show cases	Jous
	· .
2 jakwood counters	· · · · ·
3 pictures with frames	
2 petrol lamps	
7 bentwood chairs	State States
l common chair	A BARA
1 staircase	All .
Deputy Fiscal's Office, H	I. SAMERESINGHA,
Kalutara, December 19, 1922.	Deputy Fiscal.
In the District Coust of	Kalutara.
Uduma Lebbe Marikan Monamed Ca	
another, both of Colorabo	Plaintiffs
No. 9,631. Vs.	
Meegoda Kankanange Don Davith V now Vidane Aratchi of Kevitiaga north of Pasdum korale East in Kalutara	la in Maha pattu
NOTICE is hereby given that on	Saturday January 27
1923. commencing at 11 o'clock in the	e forenoon, will be sole

1923, commencing at 11 o'clock in the forenoon, will be sold by public auction at the respective premises the right, title, and interest of the said defendant in the following property (mortgaged by the defendant with plaintiff and declared bound and executable for the decree entered in the said case) for the recovery of Rs. 6,215, with further interest on Rs. 5,000 at the rate of 18 per cent. per annum from August 1, 1920, to September 23, 1921, and thereafter on the aggregate amount at 9 per cent. per annum till payment in full, and costs Rs. 219, viz. :--

1. Undivided  $\frac{3}{4}$  share of the soil, trees, plantations of the land called Galamunegodakattiya, situated at Bellana in Medapattu north of Pasdum korale east in the District of Kalutara, Western Province; and bounded on the north by Crown land and land described in plan No. 71,273, on the east by land claimed by natives, on the south and west by Crown land; containing in extent about 4 acres 1 rood and 4 perches.

2. The entire soil, trees, rubber plantations, buildings of the land called Horawitiyalgodella, situated at Bellana; and bounded on the north by Kanattewatta, on the east by Dodangahakumbura, south by Crown land, and on the west by Andadola-asweddumakumbura and Usgama-asweddumakumbura; containing in extent about 7 acres 3 roods and 29 perches, excluding therefrom an undivided extent of 1 acre towards the northern side of the read.

Deputy Fiscal's Office, H. SAMERESINGHA, Kalutara, December 19, 1922. Deputy Fiscal.



Pata Dumbara in the District of Kandy.... Defendant. NOTICE is hereby given that on Menday, February 5, 1923, and the following days, if found necessary, commencing each day at 12 noon, will be sold by public

auction at the respective premises the right, title, and interest of the said defendant in the following property, mortgaged with the plaintiff by bond No. 84 dated May 7, 1910, and attested by Mr. E. M. B. Seneviratne of Kandy, Notary Public, and decreed to be sold under the decree entered in the above case for the recovery of the sum of Rs. 9,778.56, with interest on Rs. 7,901 at 9 per cent. per annum from October 29, 1919, till payment in full, and poundage, less Rs. 1,250 paid, viz. :--

1. All that allotment of land called Gangahatennehena alias Pallegederawatta; containing in extent (exclusive of the road passing through the land) 3 pelas of paddy sowing, or 2 acres and 26 perches more or less, situate at Kahalla in Pallegampaha of Pata Dumbara in the District of Kandy, Central Province; and bounded on the east by the fence of John Perera's land and by the fence and wall of Gunatilleke's land, on the south by Mahaweli-ganga, on the west by the iron fence of the land acquired by the Ceylon Government Railway and by the live fence of the land claimed by Ukku Banda and others, and on the north by the live fence of John Perera's land; together with the plantations and all other things standing thereon.

2. All those contiguous allotments of land called Meegahakumburewatta (exclusive of the kamata standing thereon) of 15 lahas of paddy sowing extent, Polgollewatta of 2 pelas of paddy sowing extent, and Gamawelawanata of 12 lahas of paddy sowing extent, now forming one property; bounded on the east by the ela of Gamawelakumbura claimed by Appuhamy Korala and others, on the south by Galabawegederakumburawanata claimed by Dingiri Amma and by Kirihatana Panikkaya's garden, on the west by Kirihatana Panikkaya's garden and by garden claimed by Dingiri Amma, and on the north by Balitiyannalage Särana Panikkaya's garden; and situate at Kahalla aforesaid, together with the plantation standing thereon.

3. All that lower or middle portion of 8 lahas of paddy sowing extent or 1 rood and 26 perches in extent of the field called Kurukkohokumbura, situate at Kahalla aforesaid; which said lower or middle portion is bounded on the east by the fence of Kahawalayegederawattahena claimed by Arambegedera Kiri Banda, on the north, by the remaining portion of this field claimed by Appuhamy Korala, on the west by the fence of Ratmalagahakotuwa claimed by Arambegedera Kiri Banda, and on the south by the limitary dam of the field allotted to Menikrala.

4. All that field called Gederakumbura of  $2\frac{1}{2}$  lahas of paddy sowing extent, situate at Kahalla aforesaid; and bounded on the east by Wikrangederawatte-ella allotted to Ranhamy, on the south by the limitary dam of Kirimenika's field, on the west by the ella of Gohagodawatta claimed by Sarana Panikkaya, and on the north by a limit of a portion of this field owned by Appuhamy Korala.

5. The western portion of 2 pelas of paddy sowing extent of the garden called Kirigahamulahena and the eastern portion of 1 pela paddy sowing or 1 acre and 71 perches in extent of the garden called Anguruppehena lying contiguous to each other and forming one property, situate at Kahalla aforesaid; and bounded on the east by the portion of Kirigahamulahena allotted to Menikrala and by the limit of Kahawalayawatta claimed by Ratnapala Unnanse and others, on the south by Kahawalayawatta claimed by Ratnapala Unnanse and others and by the jorion of Anguruppehena allotted to Ukku Banda, and on the north by the Mala-ela of Pallegederahena and by the fence of Wickranagederahena; both owned by Appuhamy Korala.

6. The lower portion of 1 pela paddy sowing extent of the land called Kaiwadantenneaswedduma, Kaiwadantennedebabogahamula-asweddumakumbura of 15 lahas of paddy sowing extent, and Asweddumawatta alias Daulkarawatta of 8 lahas of paddy sowing extent lying contiguous to one another and forming one property, situate at Napana in Udagampaha korale of Lower Dumbara division, Kandy District, Central Province; and bounded on the east by the fience of Edirisinghegedera Ukkurala's garden and by the field owned by Appuhamy Korala, on the south by the fence of the land owned by Appuhamy Korala, on the south by the fence of Narayanagewatta and of Ehetugahamullahena claimed by Appuhamy Korala, and on the north by the remaining portion of Kaiwadantenneaswedduma claimed by the heirs of Dingiriya Berakaraya. 7. All that northern portion of 8 lahas of paddy sowingextent of the field called Asweddumekumbura of 1 pela of paddy sowing extent in the whole, situate at Napana aforesaid; which said northern portion is bounded on the east by Bomagewattepitale, on the south by the remaining portion of this land owned by Appuhamy Korala, on the west by the fence of Hewangollegederakumbura, and on the north by Medagederakumbura owned by Appuhamy Korala.

8. The western portion of 8 lahas of paddy sowing extent of the contiguous allotments of land called Polgollegederawatta and Atalahawatta, situate at Kahalla aforesaid; which said western portion is bounded on the east by the remaining portion of the said lands claimed by Appu, on the south by Gonawela-ella claimed by Ukku Banda, Arachchi, on the west by Gennagederawatta claimed by Appuhamy Korala, and on the north by Kahawalay gederawatta claimed by Appuhamy Korala and others; together with the large tiled building and all other plantations and trees standing thereon.

. •	Fiscal's Office,		1.1	 	Α.	RANESINGHE,
÷.,	Kandy, December 19,	1922.		·.		Deputy Fiscal.

In the Court of Requests of Kandy.

James William Illangantilleke of Kandy ...... Plaintiff. No. 26,851. Vs.

Funchi Banda Dissanayake of No. 10A, Malabar

street, Kandy

NOTICE is hereby given that on Tuesday, January 16, 1923, commencing at 12 noon, will be sold by public auction at the respective premises the right, title, and interest of the said defendant in the following property for the recovery of the sum of Rs. 99:70, together with a further sum of Re, 1.20 being fresh stamps affixed hereto, and further rent at Rs. 9 per mensem from August 1, 1919, till possession is yielded, and poundage, viz.

1. An undivided a part or share from and out of all those house and premises bearing assessment Nos. 8A to 8D, situate at Buwelikada *alvas* Malabar street, within the Municipality of Kandy; which said houses and premises are bounded on the east by Meera Umma's property, south by the road leading to Kundasale, west and north by the Crown land; containing in extent 31 perches.

by the road leading to Kundasale, west and north by the Crown land; containing in extent 31 perches. 2. An undivided 1 part or share from and out of all that house and ground bearing assessment No. 9, situate at Malabar street aforesaid; which said house and ground is bounded on the east by the remaining portion of this land presently bearing assessment No. 10, on the south by the high road, on the west by Galle Sattambigewatta galweta, and on the north by Jambola tree standing on the garden of Taleen vidane towards. Uduawattakelle, presently Lady Macariny's road; and containing in extent about 6 perches.

3. An undivided  $\frac{1}{2}$  part or share from and out of all that house and ground bearing assessment No. 10A, situate at Malabar street aforesaid; which said house and ground is bounded on the north-east by the land described in plan No. 82,965, on the east by land described in plan No. 82,910 and land reserved for Malabar street, on the west by the property said to belong to Biblie Kudamudiyanse, on the south by the house and ground; the said lands are subject to the lease for a term of 9 years created by indenture of lease No. 1,927 dated February 3, 1917.

Fiscal's Office, A. RANESINGHE, Kandy, December 12, 1922. Deputy Fiscal.

In the District Court of Kandy.

Kuna Pana Ana Runa Raman Chetty of Kandy .. Plaintiff. V.No. 29,430. Vs.

Sikiri Banda Rajapakse Bowale of Welata in Ganga-

 $\cdot \mathbf{x}$ 

and decreed to be sold under the decree entered in the above case for the recovery of the sum of Rs.  $4,685 \cdot 46\frac{1}{2}$ , with interest on Rs.  $4,548 \cdot 29$  at 9 per cent. per annum from September 30, 1921, till payment in full, and poundage, less Rs.  $420 \cdot 90$  realized by sale, viz.

(1) Undivided 4/6 parts or shares of and in all that land alled Hunukotuwewatta of 1 acre 3 roods and 8 perches and 50/100 of a square perch in extent, situated at Welata or Getambe in Gangawata of Yatinuwara, within the town, Munici ality, and District of Kandy, Central Province; which said entire land is bounded on the north by the land appearing in plan No. 43,518, on the north-east and east by land said to belong to Balapuwaduge David Mendis, on the south-east by road, on the south and south-west by the land said to belong to David Mendis; together with a like share of the buildings bearing present assessment Nos. 675, 675A, and 676 and everything standing thereon, according to plan No. 93,574 dated January 10, 1874, without-prejudice to Dingiri Banda, the claimant's rights, which are reserved as per court order No. 794 of September 29, 1922.

(2) Undivided 4/6 parts or shares out of an undivided 1 part or share being 2 pelas and 7 lahas paddy sowing extent out of all that field called Udagangulkumbura of 2 amunams paddy sowing extent in the whole, situated at Bowala in Getambe aforesaid ; and which said entire field is bounded on the east by an ela or stream, on the south by the garden, on the west by the land belonging to Huduhumpola vihare, and on the north by Nuwara-ela ; together with everything thereon, without prejudice to Dingini Banda, the claimant's rights, which are reserved as per court order No. 794 of September 29, 1922.

(3) All that western 1 pela paddy sowing extent out of all that field called Pallenul'ekumbura, situated at Getambe in Gangawata of Yatinuwara aforesaid; and which said western 1 pelais bounded on the north by the boundary dam of Ukku's field, on the east by the limit of Gangulkumbura, on the south by the boundary limit of officer's field, and west by below the ella of Ganoruwewatta; containing in extent 2 roods and 11 perches, without prejudice to Dingiri Banda, the claimant's rights, which are reserved as per court order No. 794 of September 29, 1922.

	Fis <b>ca</b> l's Office,	A. RANESINGHE,
.	Kandy, December 19, 1922.	Deputy Fiscal
•	· · · · ·	
	In the District Com	
	In the District Cou	
. 1	Rajakaruna Atapattu Wasala M	ludivanselsge Dingin
	Banda Korala of Molagoda	in Galasivapatter of
.	Harispattu	Plaintiff.
·	No. 29,785. Vs.	
	Heenkenda Mudiyanselage Kiri l	Banda Lekam of Wal-
	gampaya in Kandupalata of	Yatinuwara in the
1	District of Kandy	
Ŀ	NOTICE is hereby given that	t on Friday, February 2.
,	1923, and the following days, it is	ound necessary, commence-
3	ing each day at 12 noon, w	will be sold by public
1	auotion at the respective pr	emises the right title
)	and interest of the said defendant	t in the following property
Э	for the recovery of the sum of Rs.	718.50, with legal interest

for the recovery of the sum of Rs. 718 50, with legal interest on Rs. 617 75 from February 13, 1922, till payment in full, and poundage, viz.

(1) All that field called Imbulemadakumbura of 3 pelas in paddy sowing extent, situate at Walgampaya in Kandupalata of Yatinuwara in the District of Kandy, Central Province; and bounded on the east by the ella of the high road, on the south by the imaniyara of the field belonging to Diyakelinagedere Punchirala, on the west by the ella of Pansalewatta, and on the north by below the Imaniyara of Morekumbura.

(2) All that field called Kaluhatekumbura of 3 pelasin paddy sowing extent, situate at Walgampaya aforesaid; and bounded on the east by the ella of Ambalantenna, on the south ny the field belonging to Andirisa and by the field belonging to Punchi Banda, on the west by below the ella, and on the north by Muttupela and Polkolekumbura, presently of Depawella.

(3) All that field called Lindemvllekumbura of 12 lahas in paddy sowing extent, situate at Walgampaya aforesaid ; and bounded on the east by Palkumbura and above the field of Andirisa, on the south by below the ella of Pansalewatta, on the west by below the Attaheena, and on the north by ella.

(4) An undivided  $\frac{1}{2}$  share of all that land called Hitinagedarawatta and Attaheena, now adjoining each other and forming one property, of 13 lahas in paddy sowing extent, situate at Walagampaya aforesaid; and bounded on the east by the agala, on the south by the agala of Pansalewatta, on the west by the weta and agala, and on the north by the agala; with the buildings and everything thereon.

agala; with the buildings and everything thereon. (5) All that land called Ambalantenna of 3 pelas in paddy sowing extent, situate at Walgampaya aforesaid; and bounded on the east by the agala of gamima, on the south by the (ima) portion belonging to Pinchi Banda, on the west by above the field, and on the north by the land called Ruwandeniya belonging to Selenchirala.

(6) An undivided <sup>2</sup>/<sub>3</sub> parts or shares of and in all that field called Theriyapelakumbura of 12 lahas in paddy sowing extent, situate at Munwatugods in Mcdapalats of Yatinuwara, in the District of Kandy, Central Province; and bounded on the east by the field called Muswennékumbura, on the south by the field called Halmalupelakumbura, on the west by the land called Watepotewatts, and on the north by the land called Medabitterapela.

(7) An undivided  $\frac{2}{3}$  parts or shares of and in all that land called Munwatugoda atta alias Malagammanagederawatta, situate at Munwatugoda aforesaid, of 6 pelas in paddy sowing extent; and the entirety being bounded on the east by the field called Medabitterapela, on the south by the field called Angemullekumbura, on the west by the land belonging to Gallindegedara, and on the north by the land called Kuretiyawatta.

(8) All that field called Hapugaskumbura of 6 lahas in paddy sowing extent, situate at Dantura in Medapalata of Yatinuwara aforesaid; and bounded on the east by below the field belonging to Kiri Banda, on the south by below the kamata, on the west by above Hapugaskumbura, and on the north by Galkandakumbura, presently of Alakolakumbura.

(9) All that field called Yakedurekumbura of 1 pela in' paddy sowing extent, situate at Dantura aforesaid; and bounded on the east by above the field called Udumanniyarekumbura, on the south by the share belonging to Biya, on the west by below the watta, and on the north by the remaining portion of this same field.

(10) An undivided 3 parts or shares out of the field called Yakedurekumbura of 12 lahas in paddy sowing extent, situate at Danture aforesaid; and bounded on the east by above the Alakolakumbura, on the south by the imit of the remaining portion, on the west by the land belonging to Ukku, and on the north by land called Alakolawatta

A. RANESINGHE. Fiscal's Office, Kandy, December 19, 1922. Deputy Fiscal. In the District Court of Colombo. Walker, Sons and Company, Limited, of Colombo . Plaintiffs. No. 659/21. I. L. S. Sevado Ibrahim Saibo of 193 and 194, Trincomalee street, Matale Defendant. . . . . . . .

NOTICE is hereby given that on Friday, January 12, 1923, commencing at 1 p.v. will be sold by public auction at the spot the following novable property of the defendant lying in the defendant's garage bearing Nos. 171 and 172,s ituate at Trincomate street, Matale, viz:

One Buick car bearing No. E 118.

Amount of writ Rs. 434.65, with legal interest thereon from May 27, 1922, till payment in full, and costs and poundage.

Deputy Fiscal's Office; Matale, December 13, 1922.	C. SENABATNE, Deputy Fiscal.
In the District Court Colombo Stores, English, of Color	
No. 707/21. Vs. I. L. S. Seyado Ibrahim Saibo of I	Matale Defendant.
NOTICE is hereby given that 1923, commencing at 12 m	on Friday, January 12,

public auction at the spot the following movable property of the defendant lying in the defendant's garage bearing Nos. 171 and 172, situated at Trincomalee street, Matale, viz. :--

One Buick car bearing No. E 118.

Amount of writ, Rs. 384 86, with legal interest thereon from April 22, 1922, till payment in full, and costs and poundage.

Deputy Fiscal's Office, Matale, December 13, 1922: Deputy Fiscal.

In the District Court of Nuwara Eliya.

. *	111	(HO, 1718)	1100	Cours;		
1		Sec. Can			1.0	÷
÷	10 M 10 M 10 M	Sec. 3.6	A 1 317		1 M 1 M 10	

Rebecca Mackenzie of Aultgröt Lodge, Núwara Eliya, presently of Kaity Camp, Kaity, South India ... Plaintiff, No. 576

(I) P. B. Ratnayaka and (2) Dayaménika Kumari hamy, husband and wife, both presently of Nuwara Eliya ..... Défendants.

NOTICE is hereby given that on Saturday, January 13, 1923, at 2 o'clock in the afternoon, will be sold by public auction at the Fiscal's Office, Nuwara Eliya, the right, title, and interest of the said defendants in the following property, viz. :—

An allotment of land called Meddapitiyagama, situated in the village Medapitiya in the Maturata Korale, now called Udagampha korale, in the District of Kandy, Central Province; bounded on the south-east by Medapitiya-oye, on the south-west by land described in plan No<sup>3</sup>47,062, and on all other sides by land said to belong to the Crown; containing in extent, exclusive of the road and reservation, 30 links side passing through land 16 acres 3 roods and 24 perches, according to the survey and description thereof authenticated by Captain Charlos Sing Surveyor-General, bearing date March 14, 1893, No. 59,007.

To levy a sum of Rs. 3340, interest, poundage, and expenses.

Deputy Fiscal's Office, E. R. SUDBURY, Nuwara Eliya, December 18, 1922. Deputy Fiscal

#### Southern Province.

In the Court of Requests of Colombo: D. S. Dinguruhamy of King street, Kandy ..... Plaintiff No. 2,348

NOTICE is hereby given that on Saturday, January 20,-1923, at 2 o'clock in the atternoon, will be sold by public auction at the spot the right, title, and interest of the said defendant in the following property, viz

The defendant's residing house and garden called Mahawatte, situated at Magalla; bounded on the north, east, and west by the same sarden, and south by the high road.

west by the same garden, and south by the high road. Writ amount 48. 331 95, with interest on Rs 300 at 12 per cent. per annum from June 7, 1922, till July 3, 1922, and thereaster at 9 per cent. per annum.

12 Fiscal's Office, Galle, December 8, 1922. F. BARTLETT, Fiscal.

2	بالإبدينة ببلجيد المشجعية وتراديهم وواعته أأرار	اراي أيار والعلاء المرار المرارية أتشر	- 14
	In the District	Court of Galle,	- 20

(1) Kariyawasan Marthinna Gamage Charlis and others of Etkandura ...... Defendants

NOTICE is hereby given that on Saturday, January 13, 1923, commencing at 2 o'clock in the afternoon will be sold by public auction at the spot the right, title, and interest of the said defendants in the following property, viz. —

1. All that undivided 1/54, 1/36, and 1/18 parts of the land called Keenaketiyepahalaketella, in extent

t i star

7 bushels of paddy, situate at Etkandura; bounded on north by Keenaketiyewatta, east by Kompannakumbura, south by land belonging to Allis Appu, west by Keenaketiye Ihalakebella.

1218

2. All that undivided 1/54, 1/36, and 1/18 parts of the land called Banweltuduwekumbura, in extent about 15 bushels of paddy, situate at Etkandura; bounded on north by Sinnoappugekumbura, east by Maskumbura, south by the land sold by the Crown, west by Warapitiwalalangakumbura.

3. All that undivided 1/54, 1/36, and 1/18 parts of the land called Kosgahawilakumbura, in extent about 18 bushels of paddy, situate at Etkandura; bounded on north by land belonging to Andris de Silva, east by Peenathuwagekumbura, south by Dediwiladuwa, west by Angurumulla.

4. All that the land called Gorakagaslangakumbura, in extent about 14 bushels of paddy, situate at Etkandura; bounded on the north by coconut land of Andoris Silva, east by Warapitiyelangakumbura, south by the land of Arnolis Silva, west by Berawagodakanda.

5. All that undivided 1 part of the land called Polgaslangakumbura, in extent about 5 bushels of paddy, situate at Etkandura; bounded on north, east, and west by Diviture estate, south by Gansabhawa road.

Writ amount Rs. 478, together with damages at Rs. 100 per annum from October 13, 1919.

J. W. Carolis de Silva of Vilegoda in Ambalangoda ...... Defendant.

NOTICE is hereby given that on Saturday, January 27, 1923, commencing at 12 noon, will be sold by public auction at the respective premises the right, title, and interest of the said defendant in the following property, viz :-----

(1) An undivided  $\frac{1}{2}$  of lot No. 5 of Meegahawatta, situate at Vilegoda in Ambalangoda ; and bounded on the north by lot No. 6, east by road, south by road, and west by lot No. 4 ; containing in extent  $18\frac{1}{2}$  perches.

(2) An undivided 1 part of 1 portion of Wellewalawatta, situated at Patabendimulla; and bounded on the north by 1 portion of this land belonging to J. W. Regishamy, east by high road, south by 2 portion belonging to J. W. Carolis and west by setshore; containing in extent 10 perches, together with 2 part of the two houses standing thereon.

(3) An undivided 1/28 part of the soil and fruit trees of the portion of Degodawatta, situate at Vilegoda in Ambalangoda; and bounded on the north by a portion of the same land, on the east by Santhiappu Odris Padinchi Jambugahawatta, on the south by Koruwage Sadris Fernando Padinchi Jambugahawatta, and west by Godaudawatta alias Godellewatta; and containing in extent about 1 acre.

(4) An undivided 1/12 part of the soil and fruit trees of the land called Gallewatta, situated at Vilegoda aforesaid; and bounded on the north and east by wela, south by Jambugahawatta, and west by Degodawatta and Badalgewatta; containing in extent 1; acre.

watta ; containing in extent  $l_2$  acre. (5) An undivided  $\frac{1}{2}$  part of lot B of the land called Heegalduwewatta *alias* Pansalawatta, situated at Vilegoda aforesaid; and bounded on the north by lot A of the same land, east by Kankanitantiri Fransikkugewela, south by lot C of the same land, and west by Wickramasingheunnehetailiyatibuna Higalduwewattekebella; containing in extent  $13\frac{6}{5}$  perches.

(6) The field called Danketiyewela, situated at Vilegoda aforesaid; and bounded on the north by Kankanangewela, east by Porok-ela, south by Unapandurewatta-addarawela, and west by Gallewatta addarawela.

Writ amount Rs. 4,930.99, with legal interest on Rs. 4,530 from July 6, 1920, till payment in full.

Fiscal's Office,	F. BARTLETT,
Galle, December 19, 1922.	Fiscal,

In the District Court of Matara.

Polwatte Gallage Simon Samarawickrama ...... Plaintiff.

No. 8,807. · Vs.

Polwatte Gallage Don Andoris Appu alias Lewishami of Denepitiya......Defendant.

NOTICE is hereby given that on Saturday, January 27, 1923, commencing at 9 o'clock in the forenoon, will be sold by public auction at the respective premises the right, title, and interest of the said defendant in the following mortgaged property for the recovery of a sum of Rs. 2,323 80, with legal interest on Rs. 1,828 74 from November 3, 1922, till payment in full, viz.:—

(1) An undivided 12 kurunies extent of Managedivela, situate at Welandagoda in Weligam korale; and bounded on the north by Murutagahadiwela, east by Nindeokanda, south by Meedandupe, and west by Lunugodakumbura; and containing in extent 1 amunam of paddy sowing. Valuation Rs. 360.

(2) An undivided 24 kurunies of paddy sowing extent of Potuliadda *alias* Mahaleadda, in extent 3 bags of paddy sowing, situate at Welandagoda; and bounded on the north by Golugodawatta and Goluwakumbura, east by Midigahakumbura, south by Tanagamayakumbura, and west by Barawamulla. Valuation Rs. 480.

(3) The field called Meedandupe, in extent 2 bags of paddy, situate at Welandagoda; and bounded on the north by Managediwela, east by Vidanamuttettuwa, south by ela, and on the west by Lunugodawatta. Valuation Rs. 480.

(4) An undivided 1 part of Edirisingemulana, in extent 1 amunam of paddy sowing, situated at Walpita; and bounded on the north by ela, east by Mahaokanda, south by Delgodagederawatta, and on the west by ela. Valuation Rs. 480.

(5) Undivided 12 kurunies extent of Kahaduwakumbura, in extent 30 kurunies of paddy sowing, situate at Walpita; and bounded on the north by Kahaduwa-ela, east by Medde-kumbura, south by Patiranagewatta, and on the west by Kerawakmulla. Valuation Rs. 240.
(6) An undivided 20 kurunies extent of Kanuketiya, in the set of the

(6) An undivided 20 kurunies extent of Kanuketiya, in extent 2 pelas of paddy, situated at Walpita; and bounded on the north by ela, east by Kerawakmulla, south by Muttettuwa, and on the west by Pahalaliadda. Valuation Rs. 300.

(7) An undivided 20 kurunies extent of Edandekumbura, in extent 1 amunam of paddy, situate at Walpita; and bounded on the north by Ihalaliadda, south by jurgle, and on the west by Kanuketiyekumbura. Valuation Rs. 300.

Deputy Fiscal's Office, E. T. GOONEWARDENE, Matara, December 14, 1922. Deputy Fiscal.

n	· · · · · · · · · · · · · · · · · · ·
f	
i s	In the District Court of Tangalla.
<u>,</u>	Trevor Wyndham Elliótt, by his attorney Edward
t	Christian Elliott of Pedro estate, Nuwara Eliya
s ;	No. 1,538. Vs.
y -	(1) Wirasin Magampattuwe Aratchchige Migel /of
<b>7</b> **	Walawa and 10 othersAdded Defendants.

NOTICE is hereby given that on Saturday, January 13, 1923, at 2 o'clock in the afternoon, will be sold by public auction at the spot the right, title, and interest of the said added defendants in the following property, viz. :--

Divided lot A of lot 15 called Shand's land, in extent 346 acres 2 roods and 4 92 perches, situated at Koggalla in Magam pattu of Hambantota District, in the Southern Province ; and bounded on the north-east by lot No. 16 and Crown land, on the south-east by lot B allotted to Mr. B. T. A. Cassim, on the north-west by Walawa river, on the south-west by lot B and Walawa river. Writ amount Rs. 1,960 66.

	· • •	• •	• •	· -	
Deputy Fiscal's	Office,			F. L	EACH,
Hambantota, Decem	ber 4, 19	922.		Deput	v Fiscal,

In the Court of Requests of Pargand .	Eastern Province
ohottige Silinduhany of Pallaftara and others Plaintiffs.	
No. 10,277.	
	In the District Court of Colombo:
aladurage Simon of Walawela Defendant	M. Abusalam
NOTICE is hereby given that on Monday, January 15,	In Addisordant
923, at 12 noon, will be sold by public auction at the remises the right, title, and interest of the said defendant	No. 61. Vs.
the following property for the recovery of Rs. 55.80, with	D. Rajaretnam Defendant.
irther legal interest on Rs. 43.21 from October 12, 1922,	
ill realization, poundage, and Fiscal's charges, viz. :	NOTICE is hereby given that on Monday, January 22, 1923, at 4 o'clock in the afternoon, will be sold by public
	auction at the spot the right, title, and interest of the
At Walawela.	said defendant in the following property for the recovery
(1) An undivided 1/14 share of the soil and the planta-	of Rs. 1,323 10, with legal interest thereon from December 12, 1921, till payment in full, costs, and poundage :
ions of the land called Bentuwegehena, containing in xtent 3 kurunies of kurakkan ; and bounded on the north	
y Nugehena, east by Medahena, south by Mahahena, and	A piece of field land called Ilaipativial (இன்ப்பாற்றியவயல்) at Chempianar, in the District of Trincomalee, Eastern
rest by Ratmalgahamulana.	Province, with coconut and tamarind trees and all belong-
(2) All that $\frac{1}{2}$ share of the land called Dunwatta, con-	ings thereto, boundaries : north, river ; east, field belong- ing to P. K. Yokispara Kurukal ; south, land belonging
aining in extent 4 kurunies of kurakkan; and bounded n the north by Waherawattewewa, east by Waherawatta,	to Ponniah; and west channel; extent 3 agres 1 rood and
outh by high road, west by Mahawatta (under lease).	8 perches.
(3) All that 1/14 share of the land called Gedarawatta	and the second se
nd Mailagahahena, in extent about 8 kurunies of kurakkan;	Fiscal's Office, C. VELUPILLAI,
nd bounded on the north by Medahena and Lolugahahena, ast by Amuhena and Sinchadurahegewatta, south by the	Trincomalee, December 195 1922. Deputy Fiscal.
igh road, and west by Suriyagewatta (under lease).	
At 4 P.M. of the said day, at Pattiyewela.	North-Western Province.
(4) All those 18 kurunies extent of the field called	
Panwewa, in extent 2 amunams of pathy; and bounded n the north by Beliattegodayaya, east by Ambagaha-	In the District Court of Colombo.
umbura, south by Mudunela and west by Mahakumbura inder lease).	G. Robert de Zoysa of Colombo Plaireis.
(The first named lot is specially mortgaged.)	• No. 100/1921. Vs.
	S. L. A. Sameem of No. 137, Grandpass,
Deputy Fiscal's Office, J. E. SENANAYAKE,	Colombo Defendant.
Tangalla, December 19, 1922. Deputy Fiscal.	NOTICE is hereby given that on Friday, January 26,
	1923, commencing at 1 o'clock in the afternoon, will be sold
Northern Province.	by public auction at the respective premises the right, title, and interest of the said defendant in the following property,
Ser Contraction Province.	▼17.:
	1. (a) All that allotment of land called Kongahamula-
In the District Court of Jaffna.	watta, situated in the village Wennoruwa in Udukaha korale
aviriampillai Sebastian of Karaiur	east of Dambadeni hatpattu, in the District of Kurunegala, North-Western Province; bounded on the north by a
	water-course and lot 20A in P. P. 411, on the east by
No. 15,820. Vs.	Dewskkara-ela, on the south by Dewskkara-ela, lot 18 in P. P. 411, and a water-course, and on the west by lot 15A
1) Anthoni alias Jovan James Periatamby of Chundi-	in P. P. 411; containing in extent 3 acres 3 roods and 17
culy, (2) Vaitiampillai Ponniah of Nallur, (3) Pedro	perches, according to the title plan thereof No. 301,568
Chundiculy and others	dated May 15, 1914, authenticated by W. C. S. Ingles, Acting Surveyor-General.
NOTICE is hereby given that on Monday, January 22,	(b) All that allotment of land called Dalukgalamukalana,
923, at 10 o'clock in the forenoon, will be sold by public	situated at Wennoruwa aforesaid; bounded on the north
uction at the spot the right, title, and interest of the said	by D wakkara e'a and lot 20A in P. P. 411, on the east
th defendant in the following property for the recovery f Rs. 208 59 and poundage and charges viz. :	by lots 22 and 23B in P. P. 411, on the south by land described in Title Plan 299,637, and on the west by Dewak-
A piece of land situated in Chundiculy in Chundiculy	kara-ela; containing in extent 1 acre 3 roods and 14 perches,
arish, Jaffna division of the Jaffna District. Northern	according to the Title Plan thereof No. 301,561 dated May 15, 1914, authenticated by the said W. C. S. Indes
rovince, called Parukukadu Mathantarai and Aladytarai.	May 15, 1914, authenticated by the said W. C. S. Ingles. (c) All that allotment of land called Batapanduragawa.
ontaining or reputed to contain in extent 8 lachams varagu alture and 12 kulies, with house, cultivated and spontaneous	watta, situated at Wennoruwa aforesaid ; bounded on the
lantations, and share of well; bounded or reputed to be	north by lot 19 in P. P. 411, on the east by lots 23B and 68
ounded on the east by road, on the north by property of aitiampilllai Ponniah, on the west by property of Jovan	in P. P. 411, on the south by lot 68 in P. P. 411, and on the west by Dewakkara-ela; containing in extent 2 acres and
antampinal Foundar, on the west by property of Jovan nanappiragasam, and on the south by property of Anthony	27 perches, according to the Title Plan there if No. 299,637
lias Jovan James Periatamby.	dated January 23, 1914, authenticated by R. S. Templeton,
	Surveyor-General.
Fiscal's Office, A. VISVANADHAN,	(d) All that allotment of land called Bakmigahamulahena and Bakmigahamulawatta, situated at Wennoruwa afore-
	said; bounded on the north by lands described in Title
	Barrier and an overlation of the first of the second second second second second second second second second se

Plans Nos. 299,635 and 299,634, on the east by the land described in Title Plan No. 307,274, on the south by a watercourse and lots 15A, 12B, and 12A, and on the west by lot 12A and land described in Title Plan No. 135,727; containing in extent (exclusive of the road and reservation on either side of it passing through the land) 3 acres 2 roods and 22 perches according to the Title Plan No. 325,950 dated July 7, 1917, authenticated by the said W. C. S. Ingles.

(c) All that allotment of land called Nugawelagawahena, situated at Wennoruwa aforesaid; bounded on the north by land described in Title Plan No. 300,611, on the east by Dammunupola village boundary and land described in Title Plan No. 301,807, on the south by lots 420 and 42E, land described in Title Plan No. 301,808 and an ela, and on the west by an ela and lots 41, 40, 38, and 37; containing in extent 11 acres 1 rood and 34 perches, according to the Title Plan thereof No. 328,247 dated December 17, 1917, authenticated by the said W. C. S. Ingles.

(f) All that allotment of land called Ketagollehena and Welihenawatta, situated at Wennoruwa aforesaid; bounded on the north by water-course and lands described in Title Plans Nos. 307,551 and 306,498 and Welandapitiya village boundary, on the east by Welandapitiya village boundary, on the south by lands described in Title Plans Nos. 307,798, 307,274, and 299,634, Dewakkara-ela, and a water-course, and on the west by land described in Title Plan No. 301,565; containing in extent (exclusive of the water-course and Dewakkara-ela, passing through the land) 9 acres and 12 perches, according to the Title Plan thereof No. 327,802 dated November 10, 1917, authenticated by the said W. C. S. Ingles.

(g) All that allotment of land called Madugahamulawatta and Dikgalagawahena, situated at Wennoruwa aforesaid; bounded on the north by lot 72, on the east by lands described in Title Plans Nos. 301,683 and 301,682, on the south by lots 73, 74, 720, and 81A and land described in Title Plan No. 306,804, and on the west by land described in Title Plan No. 302,247 and an ela; containing in extent (exclusive of the water-course passing through the land) 6 acres 2 roods and 37 perches, according to the Title Plan thereof No. 327,812 dated November 10, 1917, authenticated by the said W. C. S. Ingles.

(h) All that allotment of land called Etikiriyagollewatta, situated at Wennoruwa aforesaid; bounded on the north by land described in Title Plan No. 300, 133 and an ela, on the east by lands described in Title Plans Nos. 300, 133 and 301,683, on the south by lot 72B, and on the west by Dewakkara-ela; containing in extent 6 acres 1 rood and 34 perches, according to the title plan thereof No. 327,805 dated November 10, 1917, authenticad by the said W. C. S. Ingles.

(i) All that allotment of land marked B in the plan thereof hereinafter referred to (being a defined and divided portion of the land called Rukgollehena described in the Government Title Plan No. 301,565), situated at Wennóruwa aforesaid; bounded on the north by a part or portion of the said land called Rukgollehena described in the said Title Plan No. 301,565, on the east by land described in Title Plan No. 327,802 (lots 10 and 20 in P. P. 411), on the south also by a part or portion of the said land called Rukgollehena described in the said Title Plan No. 301,565, and on the west by reservation along the road; containing in extent 1 rood, and 6 perches, according to the figure of survey or plan thereof dated July 21, 1919, made by S. T. Perera, Licensed Surveyor.

#### On Saturday, January 27, 1923, at 1 o'clock.

1. 4 0

2. Nine undivided twentieth parts or shares of and in all those two contiguous allotments of land called Pitawelawatta, in extent 2 pelas and 5 lahas of kurakkan sowing, and Iswetiyakumbura, in extent 6 pelas of paddy sowing, situated at Medagomuwa in Dambadeni Udukaha korale yvest of Dambadeni hatpattu, in the District of Kurunegala aforesaid; bounded on the north by the fence of the garden of Mohota and others, on the east by the fields of Tikiri and by the fence of the garden of Ukkuwa, on the south by oya; and on the west by the estate of Mr. Chapman Dias, containing in extent 35 acres more or less.

Amount to be levied Rs. 10,735 13 and interest thereon, at the legal rate of 9 per centum p r annumfrom January 15, 1921, till payment in full, and costs of suit Rs. 1,099 39.

Fiscal's Offi Kurunegala, Decem			carasinna, deputy Fiscal.
Kawanna Una Ena his attorney N.	Neina Moha	oo of Na mmadu	nu-oya by of Nanu-
oya No. 640. Jayasundera Mud	Vs.	х.	Singho of
			Defendant.

NOTICE is hereby given that on Saturday, January 27, 1923, at 1 o'clock in the afternoon, will be sold by public auction at the respective premises the right, title, and interest of the said defendant in the following mortgaged properties decreed to be sold under the decree entered in the above case, viz. :--

1. Siyambalagahakumbura and adjoining Aradiwala, both in extent 3 pelas of paddy sowing, situate at Kandagedara in Udukaha Neganaira korale of Dambadeni hatpattu, in the District of Kurunegala, North-Western Province; and bounded on the north by Pinkumbura, on the east by Hitta Vidana Henayagekumbura, on the south by field belonging to Ukkuwa and others, and on the west by Ukkuwa's field.

2. Kahatagahamulawatta of and adjoining Mailawatta, Kongahamulawatta, and Kindurugollehenyaya, the four lands in extent 2 pelas and 5 lahas kurakkan sowing and Paragahapitiyakumbura of 15 lahas of paddy sowing in extent, situate at the aforesaid village; and bounded on the north by the garden and the chena belonging to Tikiri, east by the limit of Puncha's chena, south by land belonging to Appuwa, and on the west by the limit of the garden belongng to Tikira and others.

3. Kandahena of about 6 lahas of kurakkan sowing in extent, situate at the aforesaid village; and bounded on the north by Dantu's chena, east by Grown forest, south by Grown forest, and on the west by Tikira's and Appuwa's chena.

4. Liniagollehena of 6 lakas of kurakkan sowing in extent, situate at the aforesafd village; and bounded on the north by Dantu's chena, fast by Crown forest, south by Puncha's chena, and on the west by Tikira's and Appuwa's chena.

5. Gangodawalipillewa of 2 lahas of kurakkan sowing in extent, situate at the aforesaid village; and bounded on the north by oya, east by Madapolahena, south by chena sold by Puncha, and on the west by Tikira's chena.

Amount to be levied Rs. 2,000, legal interest, costs, and poundage.

Fisc	al's Office,	• • . • •	• • • • •	s.	Ď.	SAMABASINHA.
Kurunegala,	December	12,	1922.	· ·	·	Deputy Fiscal.

In the l	District	Court	of	Kur	unégal	a
	1.1	. 1				

A. B

Meena Muna Abdul Hamido alias Mohammado Meedin, by next friend Sena Muna Mohammado Maula Abu- bukkar of Kurunegala
(1) Jainambu Natchia widow of the late Meena Muna Mohammado Bawa, (2) Thana Nana Kader Saiboa Police Officer, both of Potuhera in Udarate Medalasse korale
No. 5,968. And
(1) Nina Muna Abdul Majeedu, (2) Nina Muna Cader Bacha, both of Potuhera in Udapola, Meda- lasse korale
NOTICE is hereby given that on February 3, 1923; com- mencingat 1 o'clock in the afternoon, will be sold by public

auction at the respective premises the right, title, and interest of the said sureties in the following property, viz. :-

Undivided 2/5 shares of all the soil, plantations, build. ings, &c, thereon of all those contiguous allotments of land called (1) Innawatta alias Paluwutta of 1 kurunie kurakkan sowing extent, excluding the allotment of 3 seers kurakkan sowing extent on the southern part of the high road, the 1 seer kurakkan sowing extent on the northern part of the high road; (2) Kadurugahamulahena, now garden of about 8 lahas kurakkan sowing and thereto adjoining Udawewakumbura of 12 lahas paddy sowing; (3) Kadurugahamulahena, now garden of 8 lahas kurakkan and thereto adjoining Udawewakumbura of 1 pela paddy sowing; (4) Udawéwakumbura of 3 pelas paddy sowing and thereto adjoining pillewa of 1 seer kurakkan; (5) Nagaha-landehena of about 3 lahas kurakkan sowing; (6)  $\frac{2}{3}$  share towards the east of 4 lahas kurakkan sowing out of Nagahalande Labuhenepitiyahena of about 6 lahas kurakkan sowing in extent; (7) Nagahalande Dangahamulahena, now garden of about 4 lahas kurakkan; (8) Nagahalande Wayagollehena, now garden of 5 lahas kurakkan sowing; (9)  $\frac{1}{3}$  share towards the east of 2 lahas kurakkan sowing out of Bulugahamula Udawe we hena, now garden of about 6 lahas kurakkan sowing in extent; (10)  $\frac{1}{2}$  share towards the east and south-east of 1 pela kurakkan sowing extent out of Labuhenpitiyehena, now garden of 1 amunam of kurakkan sowing in extent; (11) Nagahalande Labuhenvitipehena, now garden of about 8 lahas kurakkan sowing; (12) the land called Udawepitiya of about 1 thimba kurakkan sowing; (13) Nagalalandehena, now garden of 8 lahas of kurakkan sowing; (14) Nagahalande Bulugahamulahena, now garden of about 5 lahas kurakkan sowing; (15) Naga-halande Dangahamulahena, now garden of 4 lahas of kurakkan sowing; (16) Udawepitiya of about 1 thimba kurakkan sowing in extent; (17) Kadurugahamulahena of 8 lahas of kurakkan sowing in extent and thereto adjoining Udawewekumbura of 1 pela paddy sowing in extent; (18) Bulugahamulandawewehena, now garden of about 6 lahas kurakkan sowing extent; and (19) Labugollehena, now garden of 3 lahas kurakkan sowing; and bounded on the north by gardens of Ukku Banda Udumulle Mudiyanse and others, east by gardens of Ukkurala and others, south by Wadakada minor road, west by garden of UdumulleMudiyanse, situate at Ahugoda in Recopattu korale of Dambadeni hatpattu, containing in extent about 45 acres, excluding the chena of about 2 seers kurakkan so wing extent belonging to Ahamadu Umma and the field about 3 pelas belonging to others.

An undivided 28/72 shares of all that Indigollehena, now garden in extent 2 acres and 32 perches; and bounded on the north by minor road, east by high road to Polgahawela, south by Galpillewa and the field of Laisa Perera, Magudu Mohammadu, and Mohammadu Bawa, west by pillewa of Ukkumenika and Ukkurala, and the garden of Mudalihamy Korala.

An undivided 28/72 shares of all that Galalanda and 3. Pahalakotuwekumbura, in extent 2 acres and 24 perches; and bounded on the north bygarden of Magudu Mohammadu, now of the heirs of Mohammadu Bawa, east by high road, south and west by Pahalapankotuwa.

An undivided 28/72 shares of all that Pitiyekumbura pillewa, in extent 1 rood and 18 perches; and bounded on the north by garden of Magudu Mohammadu, now to the heirs of Mohammadu Bawa, east by high road, south, and west by Pitivekumbura.

An undivided 28/72 shares of all that Bulugaha-5. mulawatta alias Kadewatta, in extent 2 acres 2 roods and 22 perches; and bounded on the east by high road to Colombo. south by road leading to Linigiriya and Wadakada, west by rail road, north by garden of Charles Baas and Illukkumbura; all situate at Potuhera in Udapola Medalasse korale.

6. An undivided 28/72 shares of Egollehena alias Ehelegollehena, Bogahamulahena, now garden, and Gal-kotuwehena in extent 17 acres and 28 perches; bounded on the east by garden of Pinhami, south by Eriya Penda. kumbura of Hetuwa and others, west by chena of Mudali-hamy and others, north by wela and garden of Peduru, situated at Kuripotta in the said korale.

Amount to be levid Rs. 3,891, 871, and further damages at Rs. 600 per year from August 1, 1922, till plaintiffs are

restored to possessions of the land, and Supreme Court costs. 15

Fiscal's Office, W S. D. SAMARASINHA, Kurunegala, December 19, 1922. Deputy Fiscal.

. .

#### In the District Court of Kurunegala.

P. B. Tilakaratna, trustee of Humbuluwa Vihare of Boyawalana ..... Plaintiff. No. 7.892. Vs. r

(1) Punchi Mudiyanselage Ungurala, ex Arachchi, (2) HitihamillageBanda,(3)dittoSiyatuhami,(4)Madurusingha Mudiyanselage Punchi Banda, (5) ditto Mudiyanse, (6) ditto Kiri Banda, ex Arachchi, all of Mabopitiya, (7) Weerasuriya Arachchillage Ranhami, Vidane, (8) Acharige Sinna, (9) ditto Ukku Naide all of Humbuluwa, (10) Alawwegalahralage Ran Menika of Mabopitiya in Dambadeni Udukaha korale west ..... ..... Defendants.

NOTICE is hereby given that on Tuesday, January 16, 1923, commencing at I o'clock in the afternoon, will be sold by public auction at the respective premises the right, title, and interest of the said defendants in the following property, viz. :--

1. An undivided  $\frac{1}{4}$  share of Delwattewatta of about 6 lahas kurakkan sowing in extent, situate at Mabopitiya in Dambadeni Udukaha korale south ; and bounded on the east by Galgodehena belonging to the defendant Punchi-banda, on the south by ditch of Appuhany's garden, on the west by field, and on the north by garden and the field of Appuhamy.

2. Galgodehena of a bout 8 acres in extent, situate at the aforesaid village; and bounded on the east by Crown forest, on the south by fence of the garden of Ungurala and others, on the west by boundary of Delwattewatta, and on the north by land of Kirimenika.

3. An undivided 1 share of Delwattekumbura of about 2 pelas paddy sowing extent, situate at the aforesaid village; and bounded on the east by ela and Delwattewatta, on the south by field belonging to Kirimenika, on the west by field of Appuhamy and Hetuhamy, and on the north by ela.

4. Panwattehitinawatta of about 5 acres in extent, with the buildings standing thereon, situate at the aforesaid village; and bounded on the east by Galandemukalana, belonging to the Crown, on the south by fence of the garden of Kachchimohammado, on the west by field, and on the north by live fence of Kalatuwawewatta.

5. Kadewatta of about a laha kurakkan sowing in extent, situate at the aforesaid village; and bounded on the east by garden of Siyatuhamy and others, on the south by Parana. watta, on the west by field, and on the north by Wannkona. watta.

6. An undivided 1 share of Galamullekumbura of about pela paddy sowing in extent, situate at the aforesaid village; and bounded on the east by limitary ridge of the field of Dingiri Amma, on the south by Galandawatta, on the west by Kongahamula kumbura, and on the north by Gammasankumbura.

7. An undivided 1 share of Lindamullekumbura of about 8 lahas' paddy sowing in extent; situal at Humbaluwa in the aforesaid village; and bounded on the east by tank, on the south by field of Rannaide, on the west by garden, and on the north by Wekanda.

8.8 An undivided 1 share of Wekandehitinawatta of about 2 lahas kurakkan sowing in extent, situate at the aforesaid village; and bounded on the east by Lindamulle, kumbura, on the south and west by the garden of Rennaide, and on the north by land of Babanaide and Wekanda. belonging to the Vihare. A. S. march

Amount to be levied Rs. 1,276. 15, and poundage. it is the last of the concerning of the ۰. Fiscal's Office, S. D. SAMARASINHA; 5:00 Kurunegala, December 12, 1922.

Deputy Fiscal.

In the District Court of Colombo.

Vs.

(1) William Dias Bandaranayake of Pamankada road Wellawatta, in Colombo, (2) Evangeline Maud Dias Bandaranayë ke of Yakkala estate, Henaratgoda, (3) Frederick Hugh Dias Bandaranayake of Theobroma estate, Mirigama, (4) Reginald Edward Dias Bandaranayake of Yakkala estate, Henaratgoda, (5) Henry Ernest Dias Bandaranayake of Galle ..... Plaintiffs.

No. 1,38071921.

goda .....

1222

John Edmund Dias Abeyasinghe of Henarat-.....Defendant.

given that on Thursday, February 8, NOTICE is hereby 1923, commencing it 8 o'clock in the forenoon, will be sold by public auction at the respective premises the right, title, and interest of the said defendant in the following porperty, viz. :

All those several allotments of land and premises called and known as Kongoda group, situated in the District of Kurunegala, North-Western Province.

An undivided 1/14 share of all that portion of land called Kolatuna-agarehenyaya, situated in Kongoda in the Medapattu korale of Katugampola hatpattu, in the District of Kurunegala aforesaid; and bounded on the north by a part of Kolatuma agarehenyaya, on the east by the part of Kongoda estate, on the south by part of Kongoda estate and the property of K. Karohamy, and on the west by the property of Kiri Banda ; containing in extent 39 acres and 20 perches according to the survey thereof No. 465 dated February 27, 1908, made by H. G. Dias, Licensed Surveyor

An undivided 1/14 share of all that allotment of land called Makullagahamulahena, situated in the village Kongoda aforesaid; bounded on the north by a ketakala tree, and ow by the property belonging to the estate of the late William Dias Bandaranayake, on the east by the village boundary, on the south by a kon tree, now by the property belonging to the estate of the late William Dias Bandaranayeke, and on the west by a water-course; containing in extent 8 lahas of kurakkan sowing or 10 acres more or less.

3. An undivided 1/14 share of an allotment of land called Gotatuwewatta, situate in the village Kongoda aforesaid ; and bounded on the north by T. Ps 101,304 and 213,872, on the east by T. P. 213,872 and lot 52 in P. P. 310, on the south and west by T. P. 101,304; containing in extent 10 acres 1 rood and 9.50 perches, according to the title plan Nc. 269,683 dated May 11, 1910, authenticated by P. D. Warren, Esq., Surveyor-General, and which said allctment of land called Gothatuwewatta is a divided and defined portion of the land described in deed No. 5,918 dated July 27, 1879, attested by D. F. Jayatilaka of Pannala in the District of Kurunegala, Notary Public, and registered at the Kurunegala Land Registry Office in Volume C 127, foli 240.

An undivided 1/14 share of all that portion of land 4. in extent 5 acres towards the north of and from all that land situated called Simichchiyalande clic: Kahatagahahena, in the village Kongoda aforesaid; and bounded on the north by m numpara, on the east by the land of Tennekoon Mudiyanselage Kiri Banda and others, on the south by Dinga's chema, and on the west by Meegahamulahena, containing in extent about 8 acres; and which said northern portion in extent 5 acres is bounded or reputed to be bounded on the north by menumpara, on the east by the land of Tennakoon Mudiyanselage Kiri Banda and others, on the south by southern portion of land called Simichchiyalande aline Kahatagahahena, and on the west by Meegahamulahena.

An undivided 1/14 share of an alltoment of land called 5. Kolatunga-agarehenyaya, situated in the village Kongoda afcresaid; and bounded on the north by Dr. Dias s Kongoda estate, on the east by Dr. Dias's Kongoda estate, on the south by property of T. M. Singhappu and others, and on the west by A. M. Kiri Banda's land and Kolatunga-agarekumbura; containing in extent 42 acres 3 roods and 28 48/100 perches according to the plan No. 83 dated February 12, 1906, made by R. H. Canagasaby, Fiscal's Surveyor, and Specially Licensed Surveyor and Leveller.

• •

6. An undivided 1/14 share of all that field called Hawahekumbura, situate in the village Kongoda aforesaid ; bounded on the north by Mahe-ela, on the east by the field belonging to Pelis and others, on the south by the field of Menduhamy and others, and on the west by Gal-ella; containing in extent 1 amunam of paddy sowing.

An undivided 1/14 share of all that divided half part or 7 share of and in all that allotment of land called Dangaha. mulakumbura, situate at Kongoda aforesaid ; and bounded on the north by the innivara of the field belonging to Kiri Banda, on the east by the pillewa belonging to Sinhappu and others, on the south by the innivara of the field of Davitha Appu, and on the west by the elaniyara (bank of ela); containing in extent about 2 pelas of paddy sowing.

An undivided 1/14 share of all that undivided 1/16 8. part or share of and in all that allotment of land called Kolatunagara, situated at Kongoda aforesaid; and bounded on the north by menumpara of agara, on the east by the agala (ditch of the land of Lawarenti Naide), on the south by the boutique limit of the village called Danpadiya, and on the west by the innivara of the field belonging to Kiri Banda; and containing in extent about 96 perches.

All that undivided 1/14 share of undivided 8 acres from and out of all that allotment of land called Kolatunagara, situate at Kongoda aforesaid; bounded on the north by 11 enumpara of agara, on the east by the agala (ditch) of the garden of Lawarenti Naide, on the south by the boutique limit of the village called Dampadiya, and on the west by the innivara of the field belonging to Kiri Banda; and containing in extent about 96 acres.

An undivided 1/14 share of the portion of land in extent 18 acres from the tal tree to the western boundary, which said portion adjoins the property of Dr. William Dias situated towards the north of this land, which is a part of the entire land called Kalaluna-agarahenyaya, situated at Kongoda aforesaid; bounded on the north by the survey line which separates the land belonging to Dr. William Dias, on the east by the survy line which separates the land of Dr. William Dias, on the south by the survey line which separates the land belonging to Tennekoon Mudiyanselage Sin appu and others, and on the west by the survey line which separates the land belonging to Atapattu Mudiyanselage Kiri Banda ; containing in extent about 91 acres, which said portion of land in extent 18 acres is according to a recent survey and plan thereof described as follows :--A portion of land called Kolatunagarahenyaya, situate at Kongoda aforesaid; bounded on the north by Kolatunagarahenyaya, on the east by part of Kongoda estate, on the south by Kolatunagarahenyaya, on the west by the property of Kiri Banda; containing in extent. 18 acres according to the plan thereof of No. 464 dated February 27, 1908, made by Mr. H. G. Dias, Licensed Surveyor and Leveller.

All that undivided 1/14 share of all that allotment of land called Meegahamulahena, situated at Kongoda aforesaid; and bounded on the north by the water canal, on the east by the hedge of Kongahamulahena, on the south by village limit Dampadiya, on the west by the hedge of Ambagahamulahena; containing in extent 1 timba ŏf kurakkan sowing.

An undivided 1/14 share of all that middle portion 12. in extent 34 acres 3 roods and 13 perches out of the land called Gothatuwa or Kolatunagarekiyanahenyaya in Kongoda aforesaid; bounded on the north by the village limit of the village called Nedalagomuwa, on the east by Crown land and the village limit of the land called Werahena, south by the remaining portion of the land belonging to Kiri Banda, and on the west by the land belonging to Sinno Naide and others; containing in extent 98 acres and 2 roods; and which said middle portion is according to a recent survey thereof bounded as follows, to wit :--on the north, ast and south by the remaining portions of Kongoda estate, and on the west by part of Kongoda estate and chena land belonging to Sinno Naide; and containing in extent 34 acres 3 roods and 13 square perches.

.13. (39) An undivided 1/14 share of all that land called and known as Ambagahawatta, situate in the village Yakwila in Katugampola Medapattu korale of Katugampola hatpattu, in the District of Kurunegala aforesaid ;

and bounded on the north by a stream, on the east by wela, on the south by the property of Sinno Naide, and on the west by the high road; containing in extent 2 lahas of paddy sowing.

On Friday, Febru ry 9, 1923, commencing at 8 o'clock in the forenoon.

14. (13) An u divided 1/14 share of the allotment of land called Berawakumbura Parangiya-amuna, &c., in Manawala village of Medapattu korale of Katugampola hatpattu, in the District of Kurunegala; bounded on the north by Crown land reservation for a road, T. P. 238,511, lot 14,311 in P. P. 3166 and lot 8004 in P. P. 1532, on the east by lots 8004 and 8003 in P. P. 1,532 and an ela, on the south by lot 8003 in P. P. 1,532 and claimed by natives, and lots 14316 and 14317 in P. P. 3,166, and or the west by lot 10635 in P. P. 3,166, reservation along the stream, a Crowr land; containing in extent exclusive of the stream and ela passing through the land 68 acres 1 rood and 39 perches according to T. P. No. 246,011 dated October 23, 1907, aut-enticated by P. D. Warren, Esq., Surveyor-General.

15. (14) An undivided 1/14 share of allotment of land called Kelegedaradeniya and Kosgahamulahena in Manawela; bounded on the north and east by T. P. No. 246,011, on the south by land claimed by natives, and on the west by land claimed by natives and lct 10,635 in P. P. 2,172; containing in extent 26 acres 2 roods and 26 perches according to T. P. No. 259,465 dated December 16, 1908, authenticated by R. S. Templeton, Acting Surveyor-General.

16. (15) An undivided 1/14 share of allotment of land called Meegahamulahena, situate at Manawela aforesaid village; and bounded on the north by lot L 811 in P. P. 1,864 and land claimed by natives, on the east by reservation along the path and T. P. 238,325, on the south by T. P. 238,326 and lot 9407 in P. P. 1,864; and on the west by lots 9,407 and K 811 in P. P. 1,964; containing in extent 2 acres 3 roods and 38 perches according to T. P. No. 248,022 dated December 16, 1907, authenticated by P. D. Warren, Esq., Surveyor-General.

17. (16) An undivided 1/14 share of allotment of land called Puranakumbura *alias* Neligahakumbura, situate at Monarawila, Medapattu korale west of Katugampola hatpattu, in the District of Kurunegala aforesaid; bounded on the north by lot 24 in P. P. 302 and T. Ps. 248,022, on the east by T. P. 238,326, on the south by T. P. 185,246, and lot 3 B in P. P. 324, and on the west by Iot 3D in P. P. 324; containing in extent 4 acres and 2 perches according to T. P. No. 29,020 dated April 2, 1913, authenticated by R. S. Templeton, Esq., Surveyor-General.

18. (17) An undivided 1/14 share of allotment of land called Meegahakumbura, situate in the village Monarawila aforesaid: bounded on the north by lots 23 and 24 in P. P. 302, on the east by T. P. 290,201, on the south by lot 3 D in P. P. 324 and T. P. 185,246, and on the west by lots 2 and 3 in P. P. 324; containing in extent 2 acres and 25 perches according to T. P. No. 297,387 dated October 11, 1913, authenticated by R. S. Templeton, Esq., Surveyor-General.

19. (18) An undivided 1/14 share of allotment of land called Neliganwattewela, situate in the village Monarawila, Medapattu korale of Katugampola hatpattu, in the District of Kurunegala aforesaid; bounded on the north by lot 9,405 in P. P. 1,864 and T. Ps. 238,327 and 238,325, on the east by land claimed by natives, on the south by a watercourse and T. P. 185,246, and on the west by lot No. 9,407 in P. P. 1,864; containing in extent 6 acres 2 roods and 2 perches according to T. P. 238,326 dated October 15, 1906, authenticated by P. D. Warren, Esq., Surveyor-General.

20. (34) An undivided 1/14 share of all that allotment of land called Kosgahakele, situate at Werahera, Medapattu korale of Katugampola hatpattu, in the District of Kurunegala aforesaid; and bounded on the north by land claimed by natives and T. P. 214,187, on the east by T. P. 226,278, on the south by reservation along the road, and on the west by reservation along the footpath; containing in extent 2 acres according to T. P. No. 226,277 dated June 28, 1905, authenticated by P. D. Warren, Esq., Surveyor-General.

21. (35) An undivided 1/14 share of all that allotment of land called Kosgahakele, situate at Werahera; and bounded on the north by reservation along the road, on the east by T. P. 226,275, south and west by lands claimed by

natives: containing in extent 3 roods and 8 perches according to T. P. No. 226,274 dated June 28, 1905, authenticated by P. D. Warren, Esq., Surveyor-General.

22. (36) An undivided 1/14 share of all that allotment of land called Kosgahakele, situate at Werahera; and bounded on the north by T. Ps. 214,187 and 213,873, on the east by lot 7,629 in P. P. 1,482, reservation along the road, and land claimed by natives, on the south by the land claimed by natives, and on the west by T. Ps 226,274 and 226,227 and reservation along the road; containing in extent, exclusive of the road and reservation on either side of it passing through the land, 19 acres according to T. P. No. 226,275 dated June 28, 1905, authenticated by P. D. Warren, Esq., Surveyor-General.

23. (37) An undivided 1/14 share of all that allotment of land called Yakwilamukalana, situated in the village Werahera aforesaid; and bounded on the north and east by T. P. 227,166, on the south by lot 45 A in P. P. 310 and a road, and on the west by a road and T. P. 226,275; containing in extent 24 acres 3 roods and 7 perches according to T. P. No. 285,956 dated December 4, 1912, authenticated by R. S. Templeton, Esq., Surveyor-General.

24. (38) An undivided 1/14 share of all that allotment of land called Habekele, situate in the village Werahera aforesaid; and bounded on the north by lot 44 A in P. P. 310; on the east by lot 1 in P. P. 321 and T. P. 142,250, on the south by lot 42 in P. P. 310, and on the west by lots 427, 437, and 74 in P. P. 310; containing in extent 30 acres 2 roods and 29 perches according to T. P. No. 285,957 dated December 4, 1912, authenticated by R. S. Templeton, Esq., Surveyor-General.

25. (40) Undivided 1/14 share of all that allotment of land called Makulhenewatta, situated in the village Werehera aforesaid; and bounded on the north by T. Ps. 101,304 and 269,683, east by T. P. 214,187 and lots 51, 53, and 54 in P. P. 310, and on the west by T. P. 101,304, and on the south by lands of Makewita Arachchi and others; containing in extent 2 acres 2 roods and 3 perches according to T. P. No. 285,305 dated November 21, 1912, authenticated by R. S. Templeton, Esq., Surveyor-General.

26. (41) An undivided 1/14 share of an allotment of land called Godellahena, situated in the village Werahera aforesaid; and bounded on the north by lot 54 in P. P. 310, on the east by lots 54 and 55 v in P. P. 310, south by lot 55 z in P. P. 310, and on the west by T. P. 101,304; containing in extent 3 roods and 19 perches. according to T. P. No. 285,306 dated December 21, 1912, authenticated by R. S. Templeton, Esq., Surveyor-General.

27. (42) An undivided 1/14 share of all that allotments of land called Makulhenewatta, Goththatuwewatta, situated in the village Werahera aforesaid; and bounded on the north by T. P. 214,187, on the east by T. Ps. 214,187, 226,277, 226,275, 226,274, and 278,001, a road, and lots 58 and 58A in P. P. 310, south by lots 58E, 55v, 56B, 555, and 552 in P. P. 310 and T. P. 279,080, and on the west by lots 55A and 52 in P. P. 310 and T. P. 101,304; containing in extent 57 acres 3 roods and 4 perches according to T. P. No. 286,344 dated December 16, 1912, authenticated by R. S. Templeton, Esq., Surveyor-General.

28. (43) An undivided 1/14 share of all that allotment of land called Yakwilamukalana, situated in the village Werahera aforesaid; and bounded on the north by a road, on the east by lot 60 in P. P. 310, south by lots 60D and 58 in P. P. 310; and on the west by T. P. 226,275 and lot 48 in P. P. 310; containing in extent 36 perches according to T. P. No. 278,089 dated September 5, 1911, authenticated by R. S. Templeton, Esq., Surveyor-General.

On Saturday, February 10, 1923, commencing at 8 o'clock

29. (23) All that undivided 1/14 share of the allotment of land called Galagawahena, situate at Nedalagomuwa; and bounded on the west and north by T. P. 101,303, on the east by T. P. 213,871, and on the south by T. Ps. Nos. 213,871 and 101,303; containing in extent 3 roods and 30 perches according to T. P. No. 213,874 dated April 30, 1904, authenticated by P. D. Warren, Esq., Acting Surveyor-General.

30. (24) All that undivided 1/14 share of the allotment of land called Wewa-agareambagahamulawatta, situate at Nedalagomuwa; and bounded on the west and north by T. P. 101,303, on the east by lot 1162 in P. P. 2,335, and on the south by T. P. 213,873; containing in extent 1 rood and -33 perches according to T. P. No. 214,099 dated May 3, 1904, authenticated by P. D. Warran, Esq., Surveyor-General.

31. (25) An undivided 1/14 share of the allotment of land called Wewa-agareambagahamulawatta, situate at Nedalagomuwa; and bounded on the north and east by T. P. 101,303, and on the south and west by T. P. 213,872; containing in extent 7 perches according to T. P. 214,130 dated May 10, 1904, authenticated by P. D. Warren, Esq., Surveyor-General.

32. (26) An undivided 1/14 share of the allotment of land called Wewa-agareambagahamulawatta, situate at Nedalagomuwa; and bounded on the north and east by T. P. 101,303, and on the soi th and west by T. P. 213,872; containing in extent 5 perches according to T. P. No. 214,131 dated May 10, 1904, authenticated by P. D. Warran, Esq., Acting Aurveyor-General.

33. (27) An undivided 1/14 share of the allotment of land called Millagahawatta, situate at Nedalagomuwa; and bounded on the north by T. P. 213,872, lots 12954 and 12950 in P. P. 2,888, and land calimed by natives, on the east by Gansabhawa road separating the village Yakwila, and on the south by land claimed by natives, and on the west by land claimed by natives, and on the west by land claimed by natives, and on the west by land claimed by natives, and on the west by land claimed by natives and T. P. 21,387; containing in extent 13 acres and 28 perches according to T. P. No. 214,187 dated May 10, 1904, authenticated by P. D. Warren, Esq., Acting Surveyor-General.

34. (28) An undivided 1/14 share of the allotment of land called Kinagasyayakelewewa-agareambagahamulawatta, situate in the village Nedalagomuwa ; and bounded on the north by T. Ps. 189,802, 146,751, and 189,801, on the east by T. Ps. 189,801 and 146,751, on the south by lot W 1162 in P. P. 2,335 and T. P. 101,303, and on the west by T. Ps. 101,303 and 213,871 ; containing in extent 41 acres 2 roods and 12 perches according to T. P. No. 216,186 dated May 10, 1904, authenticated by P. D. Warren, Esq., Acting Surveyor-General.

35. (29) An undivided 1/14 share of the allotment of land called Wewagavawatta, situate in the village Nedalagomuwa; and bounded on the north-east by Crown land according to sale report lands belonging to Kiri Banda, east by mukalana belonging to Crown, south by village limit of Koralegama, and on the west and south-west by Crown land (according to sale report property of Nedalagomuwa pansalä ?); containing in extent 47 acres and 14 perches according to figure cf survey No. 9 dated July 3, 1903, made by P. A. Daniels, Fiscal's Licensed Surveyor.

36. (30) An undivided 1/14 share of an undivided extent of 12 acres of all that allotment of high land appertaining to the land called Ambagahamulawatta, sometimes described as Miriswalawattehenyaya, situate at Nedalagomuwa; and bounded on the north by Elawella, on the east by the village limit of Dewalegama, on the south by menumpara of the village Dewalegama, and on the west by the land of Sellahenaya and others, the entire allotments called Miriswattehenyaya; containing in extent about 8 amunams of kurakkan sowing more or less, which said block of 12 acres appears in the figure of survey No. 3,264 dated October 28, 1915, surveyed by V. S. A. Dias, Special Licensed Surveyor and Leveller of the Ceylon Survey Agency.

37. (31) An individed 1/14 share of an undivided extent of 12 acres of all that allotment of high land appertaining to the land called Ambagahamulawatta sometimes described as Miriswalawattehenyaya, situate at Nedalagomuwa; and bounded on the north by Elawella, on the east by the village limit of Dewalegama, on the south by menumpara of the village Dewalegama, and on the west by the land of Sellahena and others, the entire allotment of land called Miriswalawattehenyaya; containing in extent 8 amunams kurakkan sowing more or less, which said block of 12 acres appears in the figure of survey No. 3,264 dated October 28, 1915, surveyed by V. S. A. Dias, Special Licensed Surveyor and Leveller of the Ceylon Survey Agency.

38. (32) An undivided 1/14 share of all that land called Modellagahakumbura at Yayamulla in Katugampola Medapattu korale of Katugampola hatpattu, in the District of Kurunegala aforesaid; and bounded on the north by Goththatuwewatta, on the east by Embagahamulawatta, on the south by Godakumbura of Allis Naide, on the west by the ditch; containing about 6 pelas of paddy sowing extent. 39. (33) An undivided 1/14 share of all that allotment of land called Ambagahamulahena, situate at Yayamulla; and bounded on the north by the lands belonging to Manan Naide and Salonchi Naide, on the east by the lands belonging to Dingiri Naide and Seerala. kajuwetiye and dawata tree, on the south by the land of Korala Mahatmaya, and on the west by the road; containing in extent 3 lahas of kurakkan sowing.

On Saturday, February 17, 1923, commencing at 9 P.M.

40. (19) (a) All that land called Agarahenyaya of about 2 pelas of kurakkan sowing in extent, situate at Hammalawa, in Katugampola korale of Katugampola hatpattu, in the District of Kurunegala; bounded or reputed to be bounded on the east by lands belonging to Guruhamy and others, on the south by Crown forest, on the west by land belonging to Ranhamy and others, and on the north by Kahatagahahena belonging to Kapuruhamy and others.

(b) All that land called Kongahamulahena of about 1 pela of kurakkan sowing in extent, situate at Hammalawa, in Katugampola korale of the Katugampola hatpattu in the District of Kurunegala aforesaid ; bounded or reputed to be bounded on the east by Agarehenyaya, on the south by Crown forest, on the west by the chena of Ungurala Aratchi and others, and on the north by Ketakalagahamulahena of Ranhami and others ; which said two allotments of land called Agarehenyaya and Kongahamulahena adjoin one another and form one property, and according to a recent figure of survey thereof dated October 16, 1899, made by J. A. Daniel, Fiscal's Surveyor, is described as follows, to wit :---

All that allotment of land called Agarehenyaya and Kongahamulahenyaya, situate in the village Hammalawa of Katugampola korale in the District of Kurunegala aforesaid; bounded on the north by chena lands belonging to Punchappu Guruhamy and others, on the east by Agarehenyaya of Guruhamy and others and by Crown land, on the south by Crown land, and on the west by Galagawahena and Crown land; containing in extent 21 acres 3 roods and 35 perches according to the said plan, for which said land and undivided 1/14 share.

41. (20) An undivided 1/14 share of all that allotment of land called Galagawahena, situate at Hammalawa; and bounded or reputed to be bounded on the east by limit of Agarehenyaya and Kongahamulahena, on the south by village limit of Kalugomuwa, on the west by the chena of Mudalihami, and on the north by Dematagaha and Makullagaha; containing in extent 14 acres 1 rood and 22 perches according to the figure of survey thereof dated October 16, 1899, made by P. A. Daniels, Fiscal's Surveyor.

42. (21) All that allotment of land called Delgahamukalana, situate in the village Dandagamuwa, Katugampola korale of Katugampola hatpattu ; and bounded on the northi by lot 30 x in P. P. 64, on the east. by lots 30s, 30w, and 30v in P. P. 64, on the south by lot 2 in P. P. 984, and on the west by lot 16 in P. P. 989; containing in extent 10 acres 1 rood and 18 perches according to T. P. 268,640 dated April 11, 1910, authenticated by P. D. Warren, Esq., Surveyor, General, excluding, however, therefrom the southerny most portion in extent 2 acres; and which remaining northern portion is bounded on the north by lot 30x in P. P. 64, on the east by lots 30s, 30w, and 30v in P. P. 64, on the south by the remaining portion of this same land belonging to Ranatunga Mudalige Baronchi Appu, and on the west by lot 16 in P. P. 989; containing in extent 8 acres 1 rood and 18 perches more or less, from which said land an undivided 1/14 share.

43. (22) An undivided 1/14 share of all that allotment of land called Kahalagahamulawatta, situated in the village Dandagamuwa aforesaid; and bounded on the north by lots 37B, 37A, and 37c in P. P. 64, and on all the other sides by roads; containing in extent 9 acres 3 roods and 9 perches according to T. P. No. 269,035 dated April 15; 1910, authenticated by P. D. Warren, Esq., Surveyor-General.

Amount to be levied Rs. 393.05, and poundage.

Fiscal's Office, S. Kurunegala, December 12, 1922.

S. D. SAMABASINHA, Deputy Fiscal.

Province of Uva.

In the District Court of Colombo. **R.** M. A. R. A. Ramanather Chetty, Sea street, .. Plaintiff. - Colombo .... **?**?.` No. 49,197.

L. B. Caspersz, Official Administrator of the Estate of

B. D. Charles Appuhamy.....Substituted Defendant. NOTICE is hereby given that on Saturday, January 20, 1923, at 3 o'clock in the afternoon, will be sold by public auction at the premises the right, title, and interest of the said defendant in the following property, for the recovery of the sum of Rs. 398.79, with interest on Rs. 377.60 at 15 per cent. per annum from November 30, 1917, to September 3, 1918, and thereafter on the aggregate amount at 9 per cent. per annum till payment in full:-

wardhane, Proctor, on the part of the petitioner above named and the affidavit of the said petitioner dated November 22, 1922, having been read. It is ordered, that the petitioner be and he is hereby declared entitled, as widower of the above-named deceased, here better of administration that

to have letters of administration to her estate issued to him, unless the respondents above named or any other person or

Three korales, in the District of Kegalla of the Province of Sabaragamuwa, in extent 4 amunams of paddy ; bounded on the east by Wewagolla estate, south by Bulugahahena, west by Kekirihena, north by Nagahena claimed by Kadirappuliradage Simatunga.

Undivided 1/6 of the land called Kekirihena, situate in Indurana aforesaid, in extent 4 amunams of paddy sowing ; bounded on the east by Kumbaldeniyahena, south by Maladola in Kekirihena claimed by Jayaweera Hetti Mudianse, west by Udage Arachchigehena and Harankaha Arachchillage Annakkagalahena, and north by Borahenagalahena.

To levy Rs. 9,334 72, with interest on Rs. 8,806 36 at 12 per cent. per annum from February 16, 1920, to July 19, 1920, and thereafter on the aggregate amount of the decree at the rate of 9 per cent. per annumtill payment in full, and costs of action.

Deputy Fiscal's Office, Kegalla, December 15, 1922. In the District Court of Kegalla.
Mudiyanselage Mudianse of Deliwala, is a minor by his next friend his father Mudiyanselage Punchirala of Deliwala
Deputy Fiscal's Office, Kegalla, December 15, 1922. L. GOONAWARDANA, Deputy Fiscal
IENTARY ACTIONS, persons interested shall, on or before January 25, 1923, show sufficient cause to the satisfaction of this court to the contrary. December 1, 1922. K. BALASINGHAM, Acting District Judge.
In the District Court of Colombo. Order Nisi declaring Will proved, Testamentary In the Matter of the Last Will and Testa- Jurisdiction. No. 1,095. In the Matter of the Last Will and Testa- ment of Alexander Thomson, at one time of Colombo in the Island of Ceylon, and late of Burgie House, Forres, in Scotland, deceased. THIS matter coming on for Hispesal before WAR do

1922, in the presence of Messrs. F, J. & G. de Saram, Proctors, on the part of the petitioner, Clifford Henry Figg of Colombo; and (1) the affidavit of the said petitioner dated December 1, 1922, (2) the power of attorney dated August 28, 1922, and (3) the order of the Supreme Court dated November 24, 1922, having teen read : It is ordered that the will of the said Alexander Thomson, deceased, dated June 22, 1888, a certified copy of which under the

seal of the books of Council and Session has been produced, and is now deposited in this court, be and the same is hereby declared proved; and it is further declared that the said Clifford Henry Figg is the attorney in Ceylon of the sole surviving executrix named in the said will, and that he is entitled to have letters of administration (with will annexed) issued to him accordingly, unless any person or persons interested shall, on or before January 18, 1923, show sufficient cause to the satisfaction of this court to the contrary.

W. S. DE SARAM,

December 8, 1922.

District Judge.

In the District Court of Colombo.

Order Nisi.

Testamentary Jurisdiction. No. 1,098.

In the Matter of the Last Will and Testament of Charlotte Smithett Peake of Rose Lea, West Hill, Sydenham, in the County of Kent, Spinster, deceased.

THIS matter coming on for disposal before W. S. de samm, Esq., District Judge of Colombo, on December 14, 1922, in the presence of Mr. William Kevitt Smyth Hughes, Proctor, on the part of the petitioner, Mr. Sydney George Alexander Julius of Colombo; and the affidavit of the said petitioner dated December 11, 1922, exemplification of probate of the will of the above-named deceased, power of attorney in favour of the petitioner, and Supreme Court's order dated December 4, 1922, having been read : It is ordered that the will of the said decessed dated July 6, 1921, of which an exemplification of probate has been produced and is now deposited in this court, be and the same is hereby declared proved; and it is further declared that the said petitioner is the attorney of one of the executor named in the said will, and that he is entitled to have letters of administration, with copy of the said will annexed, issued to him accordingly, unless any person or persons interested shall, on or before January 18, 1923, show sufficient cause to the satisfaction of this court to the contrary.

December 14, 1922.

W. S. DE SARAM, District Judge.

In the District Court of Colombo.

Order Nisi.

Testamentary Jurisdiction. In the Matter of the Intestate Estate of Alawattage Selenchi Appu of Arapana-No. 7189. gama, deceased.

wattage Carolis Appu of Arapanagama.....Petitioner. And

And Adaptation of the provided and the p

THIS matter coming on for disposal before W. S. de Saram, Esq, District Judge of Colombo, on December 4, 1922, in the presence of Mr. J. W. Wijeyesinghe, Proctor, on the part of the petitioner above named; and the affidavit of the said petitioner dated November 10, 1922, having been read:

It is ordered that the petitioner be and he is hereby declared entitled, as son of the above-named deceased, to have letters of administration to his estate issued to him, unless the respondents above named or any other person or persons interested shall, on or before January 18, 1923, show sufficient cause to the satisfaction of this court to the contrary.

W. S. DE SARAM, 4 1922 ecentra District Judge. In the histrict Court of Negombo. Order Nisi declaring Will proved, &c. Testamentary in the Matter of the Last Will and Testa-Jurisdiction.

ment of Ranabahu Athukorallage Sardiel Appu Hamy of Mabodala, deceased. No. 2,070.

THIS matter coming on/for Aisposal before F. D. Peries, Esq., District Judge of Negombo, on December 6, 1922, in the presence of Mr. D. L. E. Amarasinghe, Proctor, on the

part of the petitioner Samarakon Mudiyanselage Punchi Mahatmaya of Mabodala; and the affidavit of (1) the petitioner and (2) of the attesting notary dated November and 23, 1922, having been read :

It is ordered that the 7th respondent be and he is hereby appointed guardian ad litem of the 1st to 6th minor respond-

appointed guardian *da titem* of the 1st to oth minor respond-ents for the purpose of this testamentary action, unless sufficient cause be shown to the contrary on or before January 19, 195. It is further offered that the last will and testament of Banabahu Athukor llage Sardiel Appu Hamy of Mabodala, deceased, of which the original is produced and is now deposited in this court be and the same is hereby declared proved.

And it is further declared that the said Samarakon Mudiyanselage Purchi<sup>2</sup> Mahatmaya of Mabodala is the executrix named in the said will, and that she is entitled to have probate of the same issued to her accordingly, unless the respondents-(1) Ranabahu Athukorallage Podi Nilame, (2) ditto Ran Menika, (3) ditto Caralina Hamy, (4) ditto Reso Nona, (5) ditto Jinadasa, (6) ditto Podiralahamy, all of Mabodala, (7) Dissanayaka Mudiyanselage Podiralahamy cf Mabodala-or any other person or persons interested shall, on or before January 19, 1923, show sufficient cause to the satisfaction of this court to the contrary.

F. D. PERIES. December 6, 1922. District Judge.

#### In the District Court of Kalutara. Order Nisi

Testamentary In the Matter of the Estate of the late Galataragey Simon alias Amaris Appu, Jurisdiction. No. 1,495. deceased, of Halwala.

THIS matter coming on for disposal/before WVH. B. THIS matter coming on for disposal before WVH. B. Carbery, Esq., District Judge of Kalutara an October 11, 1922, in the presence of Mr. D. J. K. Goomstilleke, Broctor, on the part of the petitioner, Bentaragurunnselage Pedi-nona of Halwala; and the affidavit of the said petroher dated October 11, 1922, having been read: It is ordered that the said petitioner, be and she is hereby declared entitled, as the widow of the above taken deceased, to have letters of administration to his estate issued to her unless the respondents Calatarage Laura Nona of Batu-

unless the respondents Galatarage Laura Nona of Batuwanhena and husband Ponnamperuma Wijeratne Thepanis Appuhamy, Galatarage Hendy Sinno of Halwala, ditto Cheelin Sinno of ditto, ditto Rosaling Nona of ditto, Elo Sinno of ditto, 5th and 6th respondents by their guardian ad litem the 3rd respondent, or any other person or persons shall, on or before December 1, 1922, show sufficient cause to the satisfaction of this court to the contrary. It is further declared that the said 3rd respondent be and

he is hereby appointed guardian ad litem over the 5th and 6th respondents, minors, for all the purposes of this action, unless the respondents or any other person or persons interested show cause to the contrary.

W. H. B. CARBERY,

• 🚬 District Judge.

The date for showing cause against this Order Nisi is extended to January 17, 1923.

W. H. B. CARBERY, n District Judge.

#### In the District Court of Kalutara. Order Nisi.

In the Matter of the Estate of the late Sellapperumage Ceciliana Fernando, Testamentary Jurisdiction. No. 1.504. deceased, of Horetuduwa

THIS matter coming on for disposal before W/H. B. Carbery, Esq., District Judge of Kalutara, in the presence of Mr. J. G. Fernando, Proctor, on the part of the petitioner, Sellapperumage Joseph Fernando of Horetyduwa; and the affidavit of the said petitioner having been read;

It is ordered that the said petitioner having been read; declared entitled, as the husband of the above hand decaesed, to have letters of administration to the estate issued to him, unless respondents—(1) Omie Osaline Fernando, (2) Samie Charlotte Fernando, (3) Celie Seelot Fernando, and (4) Darry Hactor Fernando, all of Horetuduwa—or any other Darry Hactor Fernando, all of Horetuduwa-or any other

person or persons interested shall, on or before January 18, 1923, show sufficient cause to the satisfaction of this court to the contrary.

It is further ordered that Sellapperumage Salman Fer-nando be appointed guardian ad litem over the said respondents for all the purposes of this action, unless the respondents or any other person or persons interested shall, on or before January 18, 1923, show sufficient cause to the satisfaction of this court to the contrary.

W. H. B. CARBERY, November 6, 1922.

District Judge.

In the District Court of Kalutara. Orden Nist.1

Testamentary In the Mether of the Estate of the late Jurisdiction. Ilimbevidanelage Done Savaris Appu-No. 1,505. hamy of Ilimbe deceased. THIS matter coming on for disposal before W. H. B. Carbery, Esq., District Judge of Kalutara, on November 9, 1922, in the presence of Messrs. Fernando & de Silva, Prostore on the part of the petitioner, and the officient of Proctors, on the part of the petitioner; and the affidavit of the petitioner Gamalajjage Podi Nona Hamine dated November 8, 1922, having been read :

It is ordered that the petitioner above-named be and she is hereby declared entitled, as the widow of the said deceased, to be appointed administratrix over the estate of the said deceased Ilimbevidanelage Don Suwaris Appuhamy, and that the letters of administration be issued to her accordingly, unless the respondents-(1) Ilimbevidanelage Alice Nona Hamine, husband (2) Petikiriaratchige Don Baby Nona Hamine, husband (2) Petikiriaratchige Don Baby Appuhamy, (3) Ilimbevidanelage Don George Appuhamy, (4) ditto Dona Sopy Nona Hamine, husband (5) Palle-wattakankanange Noris Appuhamy, (6) Ilimbevidanelage Dona Alpi Nona, (7) ditto Don Sarandis Appuhamy, (8) ditto Dona Dedo Nona Hamy, (9) ditto Don Julis Appuhamy, (10) ditto Dona Agida Nona, all of Ilimba—or any other person or persons interested shall, on or before January 17, 1923; show sufficient cause to the satisfaction of this court to the contrary.

bevidanelage Don George Appuhamy be and he is hereby appointed guardian ad litem over the minors the 6th, 7th, 8th, 9th, and 10th respondents, unless the respondents above mentioned or any other person or persons interested shall, on or before January 17, 1923, show sufficient cause to the satisfaction of this court to the contrary.

W. H. B. CARBERY, faction of this court to the contrary. · November 9, 1922 District Judge. P. E. PIERIS, In the District Court of Kalutara. November 24, 1922. In the District of the Retain of the late District Judge. 1 .... Testamentary In the Matter of the Eatab of the late Jurisdiction. Ranasinghagey Hendrick Perera, de-No. 1,507. ceased, of Tellinger THIS matter coming on for disposal before W. H. B. Carbery, Esq., District Judge of Kalutara, on November 16, 1922, in the presence of Air. D. J. K. Goonetilleke, Proctor, on the part of the peritioner Ranasinghagey Peeris Perera of Talpitiva : and the affidavit of the said petitioner In the District Court of Kandy. Testamentary' In the Matter of the Estate of the late Wedagedera Meera Saibo, deceased, of Jurisdiction. Namadagahawatta of Matalé North. No. 3,959. THIS matter coming on for disposal before Paulus Edward Pieris, Doctor of Letters, District Judge, Kandy, on November 28, 1922, in the presence of Messie, Wijaya tilake & Wijayatilake, on the part of the petitioner Wedagedera Marian Umma of Namadagahawatta; and Proctor, on the part of the petitioner Kanasinghagey Peeris Perera of Talpitiya; and the affidavit of the said petitioner dated November 15, 1922, having been read: It is ordered that the said petitioner be and he is hereby declared entitled, as the only surviving child of the above-named deceased, to have letters of administration to his estate issued to him, inless the respondent, Kalpage Dona Lokuhamy of Talpitiya, or any other person or persons interested shall, on or before January 17, 1923, show sufficient cause to the satisfaction of this court to the contrary. the affidavit of the said petitioner dated November 1922, and his petition having been read: It is ordered that the said petitioner Wedagedera Marian Umma, as the mother of the deceased, be and she is hereby declared entitled to have letters of administration to the deceased's estate issued to her accordingly, unless any person or persons interested shall, on or before January 18, 1923, show sufficient carse to the satisfaction of this court to the contrary. contrary# W. H. B. CARBERY, to the contrary. November 16, 1922 P. E. PIERIS, District Judge. November 28, 1922. District Judge. District Court of Kalutara. In the District Court of Galle. Order Misi declaring Will proved, &c. In the Matter the Estate of the late Kum-balatara-aratchigey Podinonahamine Testamentery Order Nisi. Jurisdiction. In the Matter of the Intestate Estate Testamentary' Ismail Lebbe Marikkar Pathumma Seniha, No. 1,508. deceased, of Potuwila. Jurisdiction. THIS matter coming on for disposal before W. H. B. Carbery, Esq., District Judge of Kalutara, on November 21, 1922, in the presence of Mr. D. J. K. Goonetilleke, Proctor, No. 5,562. deceased, of Galle, Fort. THIS matter coming on for disposal before T. B. Russel Esq., District Judge, Galle, on June 15, 1922, in the present

on the part of the petitioner Wellabala-aratchigey Don Carolis Appuhamy of Potuwila; and the affidavit of the said petitioner dated November 20, 1922, having been read:  $\mathbf{It}$ is ordered that the said petitioner be and he is hereby declared entitled, as the eldest son of the above-named deceased, to have letters of administration to his estate issued to him, unless the respondents, Wellabala-aratchigey Albi Nona-hamine and husband Don Thomas Kotalawala, both of Dodangoda, Simon Kotalawala, Harman Kotalawala, Esselin Kotalawala, all of Dodangoda, 3rd to 5th minors by their guardian ad litem the 2nd respondent, Wellabalaaratchigey Don Baron Appuhamy of Potuwila, ditto Peter Appuhamy of ditto, ditto Missi Nonahamine of ditto, shall, on or before January 17, 1923, show sufficient cause to the satisfaction of this court to the contrary.

It is further declared that the said 2nd respondent be and he is hereby appointed guardian ad litem over the 3rd to 5th respondents, minors, for all the purposes of this action.

W. H. B. CARBERY, District Judge. November 21, 1922.

The date for showing cause against this Order Nisi is extended to January 17, 1923.

W. H. B. CARBERY, District Judge.

Ċ

1227

In the District Court of Kandy. Order Nisi.

Testamentary In the Matter of the Estate of the late Jurisdiction. Doolwela Kandegedere alias Kindewe gollegedere Howwa of Doolwela, deceased, No. 3.957. of Kulugammanasiya pattu of Sarasiya pattu.

THIS matter coming on for disposal before Batting Edward Pieris, Doctor of Letters, District Judge, Kinly, on November 24, 1922, in the presenge of Mr. Albert Godamune, Proctor, on the part of the petitioner Doolwela Kandegedere alias Kindewelgollegedere Bodia of Doolwela; and the affidavit of the said petitioner dated November 18, 1922, and his petition having been read :

It is ordered that the said petitioner, as so at the deceased above named, be and he is hereby declared entitled to have letters of administration to the deceased's estate issued to him, unless the respondents-(1) Dool we la Kandegedere alias Kindewelgollegedere Dingiri, (2) ditto Pusumba, (3) ditto Hawadiya—or any person or persons interested shall, on or before January 11, 1923, show sufficient cause to the satisof Mr. G. E. Abeyewardene (junior), Proctor, on the part of the petitioner Mohamed Salie Ismail of Fort, Galle; and the affidavit of the said petitioner dated June 10, 1922, having been read:

It is ordered that the said petitioner, as brother of the deceased above named, is entitled to have letters of administration issued to him accordingly, unless the respondents—(1) Mohamed Abdul Cader Magdon Ismail, (2) Mahamadu Lebbe Marikar Mama Ismail, (3) Ismail Lebbe Marikar Pathumma, (4) Alavi Magdon Ismail, (5) Fateela Magdon Ismail, (6) Mahamadu Salie Magdon Ismail, (7) Thaha Magdon Ismail, (8) Mashoor Magdon Ismail, (9) Abdul Wahab Magdon Ismail, (10) Hamim Magdon Ismail, (9) Abdul Wahab Magdon Ismail, (10) Hamim Magdon Ismailshall, on or before July 20, 1922, show sufficient cause to the satisfaction of this court to the contrary: It is further ordered that the said 2nd respondent be appointed guardian *id Viem* over the 4th, 5th, 6th, 7th, 8th, 9th, and 10th respondents, unless the said respondents—(1) Mohamed Abdul Cader Magdon Ismail, (2) Mahamadu Lebbe Marikar Mama Ismail, (3) Ismail Lebbe Marikar Pathumma, (4) Alavi Magdon Ismail, (5) Fateela Magdon Ismail, (6) Mahamadu Salie Magdon Ismail, (7) Thaha Magdon Ismail, (8) Mashoor Magdon Ismail, (9) Abdul Wahab Magdon Ismail, (10)[Hamim Magdon[Ismail—shall, on or before July 20, 1922, show sufficient cause to the satisfaction of this court to the contrary.

 June 15, 1922.
 T. B. RUSSELL, District Judge.

 Date for showing cause is extended for January 11, 1923.

 T. B. RUSSELL, District Judge.

Testamentary In the Matter of the Estate of the late Jurisdiction. Nainabaduge Dinakahamy Goonawar-No. 5,636. danehaminey, deceased, of Ahangama.

Order Nisi.

First Court of Galle.

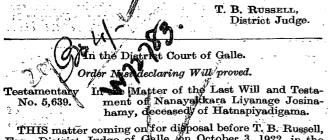
THIS matter coming on for disposal before T. B. Russell, Esq., District Judge, Galle, on September 29, 1922, in the presence of Mr. G. E. Abeyewardane, Proctor, on the part of the petitioner Don Andiris Gonawardane of Ahangama; and the affidavit of the said petitioner dated September 29, 1922, having been read: It is ordered that the said petitioner, as son of the deceased above named, is entitled to have letters of administration issued to him accordingly, unless the pespondents, viz., (1) Naikaluge Sophia Goonawardane, (2) ditto Niko Nona Goonawardane, (3) Manawaduge Andiris de Silva, both of Katalawa, (4) Naikaluge Don Pediris Goonawardane of Ahangama, (6) Naikaluge Funchinona Goonawardane, wife of (7) Hettihewage Alexander de Silva, both of Dehiwala, shall, on or before November 9, 1922, show sufficient cause to the satisfaction of this court to the contrary.

This Order Nisi has been extended to January 18, 1923.

September 29, 1922.

T. B. RUSSELL.

District Judge.



THIS matter coming on for disposal before T. B. Russell, Esg., District Judge of Galle, on October 3, 1922, in the presence of Mr. G. E. Abeyewardene, Proctor, on the part of the petitioner Nanayakkara Liyanage Carolis de Silva

of Hatnapiyadigama ; and the affidavit of the said petitioner dated July 20, 1922, and the affidavit of the attesting witnesses to the last will dated June 16, 1922, having been read :

It is ordered that the will of Nanayakkara Liyanage Josinahamy, deceased, dated November 22, 1920, be and the same is hereby declared proved, unless the respondents— (1) Dikkumburege Jawonis Appu, (2) Dikkumburege Charles Appu, both of Hatnapiyadigama, (3) Dikkumburege *alias* Nanayakkara Liyanage Dardis of Hatton—shall, on or before January 11, 1923, show sufficient cause to the satisfaction of this court to the contrary.

It is further ordered that the said petitioner is the executor named in the said will, and that he is entitled to have probate of the said will issued to him accordingly, unless the said respondents shall, on or before January 11, 1923, show sufficient cause to the satisfaction of this court to the contrary.

October 3, 1921.

T. B. RUSSELL, District Judge.

10

 $c_{
m c}$ 

In the District Court of Galle.


#### Order Nisi.

Testamentary In the Matter of the Estate of the late Jurisdiction. Ismail Lebbe Marikar Zonambu Nat-No. 5,684. chiya, deceased, of Gintota

THIS matter coming on for disposal before (B. Russell, Esq., District Judge, Galle, on December 14, 1922, in the presence of Mr. G. E. Abeyewardene, Proctor, on the part of the petitioner Bawa Saibo Ibrahim of Gintota ; and the affidavit of the said petitioner dated December: 14, 1922, having been read : It is ordered that the said petitioner, as a stand of the

It is ordered that the said petitioner, as his shall of the deceased above named, is entitled to that letters of administration issued to him accordingly unless the respondents, viz., (1) Sahidiya Umma, (2) Hohammadu Sadin, (3) Sapudeen, (4) Pathumma, (5) Safa Umma, (6) Thiya, (7) Mohammadu Abdeen, all of Giatota, shall, on or before February 1, 1923, show sufficient cause to the satisfaction of this court to the contrary.

It is further ordered that the said 2nd respondent be appointed guardian *ad litem* over 4th, 5th, and 7th respondents, unless the said respondents shall, on or before February 1, 1923, show sufficient cause to the satisfaction of this court to the contrary.



Esq, District Judge of Matara, on October 2, 1922, in the presence of Mr. C. A. Solomons, Proctor, on the part of the petitioner Nanayakkara. Abegunawardana Don Cornelis Appuhamy above named; and the petition and affidavit dated September 28, 1922, of the said petitioner having been read: It is ordered that the said petitioner, as son of the deceased above named, be and he is hereby declared entitled to letters of administration to the estate of the said intestate be issued to him accordingly, unless the respondents Nos. 2 to 13 shall show sufficient cause to the satisfaction of this court to the contrary.

It is also ordered that the 1st respondent Dona Maria Separat Yapahamine be appointed guardian *ad litem* over the 2nd to 13th respondents, unless the respondents, namely, Nos. 1, 2, 3, 4, 5, 647, 8, 9, 10, 11, 12, 13, shall, on or before January 19, 1923, show sufficient cause to the satisfaction of this court to the contrary.

of this court to the contrary. $A^{\prime}$	t
E. RODRIGO,	e
October 2, 1922. District Judge.	
In the District Court of Jaffna.	
The first of the late	1
Testamentary in the latter of the Estate of the late	
Jurisdiction. Makamipillai, wife of Selvadurai of No. 4,899. Mannarponnai East, for seased.	t
	I
ponnai East	
Vs.	C
(1) Veeravaku Selvadurai of Vannarponnai East, and	
(2) Maruthanayagam, daughter of Selvadurai	
of ditto Respondents.	-
THIS matter of the petition of Thangam, widow of	
Ponnampalam of Vannarponnaj East, praying for letters of	
administration to the estate of the above-named deceased	1
Sivakaminillal, wife of Selvadural of Vannarponnal East,	
coming on for disposal before G. W. Woodhouse, Esq., District Judge, on December 8, 1922, in the presence of	
Mr. K. Sivapirakasam, Proctor, on the part of the petitioner;	S
and the affidavit of the petitioner dated July 23, 1922,	
having been read : It is declared that the petitioner is the	6
mother of the said intestate and is entitled to have letters of	[`
administration to the estate of the said intestate issued to	
her, unless the respondents or any other person shall, on or	l l
before January 11, 1923, show sufficient cause to the satis- faction of this court to the contrary.	
G. W. WOODHOUSE,	
December 18, 1922.	
December 16, 1522.	
In the District Court of Jaffna.	
Orden-Nisi.	
Testamentary The be Matter of the Estate of the late	
Jurisdiction. Kandian Saravanamuttu Kandian of	
110. 5,010.	
Class I.	
Class I. Nagamuttu alias Sinnattangan, widow of Handiah of Vannarponnai East, now of Colourbo J Petitioner.	
Vannarpointal East, nouson considered a formation	
(1) Kandiah Somasundaran of Colombo, (2) Kandiah Kanagasundaram of Arto, (3) Kandiah Rajasun-	
daram of ditto, (4) Gnanasundaram, daughter of	E
Kandiah of ditto, (1) Kandiah Surendaranather of	t
ditto (6) Kandiah Mahadewa of ditto, and (7)	t t
Kandiah Vamadewa of ditte (3rd to 7th	0
minors)Respondents.	lie
THIS matter of the petition of the above-named peti-	a
tioner, praying that the above-named 1st respondent be	t
appointed guardian ad litem over the minor 3rd, 4th, 5th,	J
6th, and 7th respondents, and that letters of administration	0
to the estate of the above-named deceased be issued to the	
petitioner, coming on for disposal before G. W. Woodhouse, Esq., District Judge, on December 8, 1922, in the presence	g   fe
of Mr. R. R. Nalliah, Proctor, on the part of the petitioner;	u
and the affidavit of the petitioner dated December 4, 1922,	s
having been read: It is ordered that the above-named 1st	c
respondent be appointed guardian ad litem over the minor	
3rd, 4th. 5th, 6th, and 7th respondents for the purpose of	
representing them int his case, and that the petitioner be	-
declared entitled to have letters of administration to the estate of the above-named deceased issued to her, as his	
estate of the above-hamed deceased issued to her, as his lawful widow, unless the above-named respondents or any	-
other person shall, on or before January 16, 1923, state	Т
objections or show sufficient cause to the satisfaction of this	
court to the contrary.	

In the District Court of Jaffna, Order Nisi. Testamentary In the Matter of the Estate and Effects Jurisdiction. Mootatamby Wairamuttu Chellappa, la No. 5,009. of Navaly, deceased. widow of Wairamuttu Chellappa Annapillai, of Navaly الولاية والمحاج والمتحاج والمحاج والمحا Petiting Va. Chellappa Nagaratnam of Navaly ..... Respondent THIS matter of the petition of the above-named peti ioner, praying for grant of letters of administration to the estate of the above-named deceased, coming on for disposal

1229

estate of the above-named deceased, coming on for dispetal before G. W. Woodhouse, Esq. District Judge, on November 28, 1922, in the presence of Messrs. Casippillai & Cathiravelu, Proctors, on the part of the petitioner; and the affidavit of the petitioner dated November 16, 1922, leaving been read: It is declared that the petitioner is the widow of the deceased and is entitled to have letters of administration to the estate of the deceased issued to ber, unless the respondent or any other person or persons shall, on or before January 11, 1923, appear before this court and show sufficient cause to the satisfaction of this court to the contrary.

G. W. WOODHOUSE, December 8, 1922. District Judge.

In the District Court of Mannar.

Order Nisi.

TestamentaryIn the Matter of the Estate of Joseph LewisJurisdiction.aliasNo. 282.of Colombo, deceased.

imon Santiagupillai Selvanayagam of Mannar . . Petition

• **Vs.** 

1) Angelina, widow of Ropes of Mannar; (2) Eugina, widow of Vincent of No. 58, Wall street, Kotahena, Colombo; (3) Pedrupillai Vastiampillai of Naranthanai, Jaffna; (4) Pedrupillai Sosaipillai of Naranthanai, Jaffna; (5) Pedrupillai Manavelpillai of Naranthanai, Jaffna; (6) Rev. Father P. William, O. M. 1. of Jaffna; (7) Pedrupillai Vincent of Naranthanai, Jaffna; (8) Paul Rajah of Naranthanai, Jaffna; (9) Paul Thevanayagam of Naranthanai, Jaffna; (10) Paul Arumainayagam of Naranthanai, Jaffna; (11) Paul Seevaratnam of Naranthanai, Jaffna; (12) Soosaipillai Thomesupillai and wife (13) Annama, both of Naranthanai, Jaffna; (14) Gnamma, widow of Thambiraja of Naranthanai, Jaffna; (15) Pedrupillai Joseph Constantine of the Excise Office, Fandy, and wife (16) Pakkiam of Jaffna town; (17) Puspam, daughter of Paul Sinniapillai of Naranthanai, Jaffna; (18) Elizabeth, widow of Philippupilai of Naranthanai, Jaffna ...... Respondents.

THIS matter coming on for disposal before F. C. Gimson, Esq., District Judge of Mannar, on December 5, 1922; in the presence of Mr. S. Mudaliyar Anantham, Proctor, on the part of the petitioner; and the affidavit of the petitioner dated October 18, 1922, having been read: It is ordered that the petitioner be declared entitled to have letters of administration to the estate of the deceased above named and that the same be issued to him, unless the respondents or any other person shall, on or before January 5, 1923, show sufficient cause to the satisfaction of this court to the contrary.

It is further ordered that the 3rd respondent be appointed guardian *ad litem* of the 10th, 11th, and 17th respondents for the purpose of representing them in these proceedings, unless the respondents above named shall, on or before the said date show sufficient cause to the satisfaction of this court to the contrary.

F. C. GIMSON, December 5, 1922... District Judge. In the District Court of Batticaloa. Order Nisi declaring Will proved.

Testamentary In the Matter of the Last Will and Testa Jurisdiction, ment of T. K. Sapapathipillai Udayar, No. 81. deceased, of Kallady Uppodaj THIS matter coming onfor disposal before N. E. Ernest,

December 15, 1922.

G. W. WOODHOUSE, District Judge.

Esq., District Judge of Batticaloa, on November 16, 1922,

PART II. --- CEYLON GOVERNMENT GAZETTE --- DEC. 22, 1922

in the presence of Mr. Rasiah, Proctor, on the part of the petitioner; and the affidavit of the petitioner Sapapathi pillai Udayar Kumaraiyah of Kallady dated November 6, 1922, having been read:

1230

It is ordered that the will of T. K. Sapapathipillai Udayar of Kellady Uppodai, deceased, dated July 10, 1914, and now deposited in this court, be and the same is hereby declared

Control of the respondent, Sinnatamby Thangamma of Kallady Uppodai shall, on or before January 9, 1923, show sufficient cause to the satisfaction of this court to the contrary; It is further declared that the said petitioner is the executor named in the said will, and that he is entitled to have probate of the same issued to him accordingly, unless the respondent shall, on or before January 9, 1923, show sufficient cause to the satisfaction of this court to the

contrary. November 16, 1922. November 16, 1922.
In the District Court of Chilaw.
Order Nisi.
Testamentary In the Matter of the Intestate Estate of the Jurisdiction late Ilevvai Thamby Kader Thamby of Wo. 1,468. Pudukudiruppu, deceased.
Kader Thamby Mohammadu Sadakku of Pudu- kadiruppu Peitioner. And
() Kader Thamby Varusa Umma and husband (2) Wavenna Rasa Marikar, (3) Kader Thamby Ponni Umma and husband (4) Ana Mohammadu Ussan, (5),
Koler Thamby Mohideen Meera Natchia and hus- tang (6) Nena Ahamadu Thamby,(7) Kader Thamby Revvai Thamby, a minor by his guardian <i>ad latem</i> Pana Mohammadu Meera Lebbe, all of Fudu-
Pana Mohammadu Meera Lebbe, all of Fudu- kudiruppu
THIS matter coming on for disposal before N. M. Bharu- cha, Esq, District Judge of Chilaw, on November 9, 1922,
in the presence of Mr. E. C. S. Storer, Proceer, on the part
of the petitioner; and the affidavit of the said petitioner dated November 4, 1922, having been read : It is ordered
that the petitioner, as the eldest son of the deceased above-
named, be and he is hereby declared entitled to have letters
of administration issued to him of the deceased's estate, unless the respondents above named of any other person or
persons interested shall, on or before December 15, 1922,
show sufficient cause to the satisfaction of this court to the contrary.
It is further ordered that Pana Mahammadu Meera Lebbe
of Pudukudiruppu be and he is hereby appointed guardian ad litem over the minor 7th respondent above named unless

ad litem over the minor 7th respondent above named unless any person or persons interested shall, on or before December 15, 1922, show sufficient cause to the satisfaction of this court to the contrary.

November 9, 1922.

1. . . . . .

N. M. BHARUCHA • District Judge.

The date of showing cause is extended for January 19, 1923.

N. M. BHARUCHA, District Judge.

F/G. TYRRELL,

Fiscal.

I, FRANCIS GRAEME TYRRELL, Fiscal for the North-Western Province, do hereby appoint Mr. M. E. de Silva to be Marshal for the divisions of Dambadeni Udukaha north and west and Mairawati korales of Dambadeni north' and west and Mairawati korales of Dambadeni hatpattu, Giratalana, Baladora, and Angomu korales of Dewamedi hatpattu, Karanda pattu, Meddeketiya, Katu-gampola Medapattu east and west, Yatikaha, Yagam pattu, Kiniyama, Katugampola north and south and Pitigal korales of Katugampola hatpattu, in the Kurunegala Dis-trict, under the Fiscals' Ordinance, No. 4 of 1867, from December 23, 1922, to January 3, 1923, and authorize him to perform the duties and exercise the authority of Marshal, for which this shall be his warrant. for which this shall be his warrant.

Given under my hand at Kurunegala, this 15th day of December, 1922. 1.4.15

1

15

In the District Court of Ratnapura. Order Nisi. In the Matter of the Estate of late Alut-dorage Sinno Appu of Appanawa. Testamentary Jurisdiction. No. 775. deceased. Godakumburage Nonnohamy of Teppanawa .. Petitioner.

And

this court to the contrary.

J. VANDENBERG, December 11, 1922. Additional District Judge. In the District Court of Kegalla. Order Nisi. In the Matter of the Intestate Estate of estamentary Jurisdiction. Pallegerallage Kiri Banda of Bamuna-No. 838. gammana, deceased. a. ( Petitioner godarallage Dingiri Banda of Kaluwana. Vs. ) Iddawala Mudiyanselage Punchi Mahatmaya : (2)

Pallegerallage Dingiri Amma, (3) ditto Pcdi Mahatmaya, minors, all of Bamunugammana....Respondents.

THIS matter coming on for disposal before. W. J. L. Rogerson, Esq., District Judge, Kegalla, on November 25, 1922, in the presence of Mr. R. J. Perera, Proton, on the part of the petitioner; and his affidavia and petition dated November 16 and 23, 1922, respectively, praying for letters of administration of the said state and for the appointment of 1st respondent as guardian *ad litem* over the 2nd and 3rd espondents having been fead : It is ordered and declared that the petitioner, as a cousin

It is ordered and declared that the petitioner, as a cousin of the deceased, is entitled to letters of administration of the said estate, and that such letters will be issued to him accord-ingly, and that the list respondent is a fit and proper person to be appointed guardian *(ad kiem over the said minor re-spondents, and that such appointment will be accordingly made, unless the respondents of any person or persons interested shall, on or before January 3, 1923, show sufficient cause to the satisfaction of the court to the contrary.* 

W. J. L. ROGERSON, November 25, 1922. District Judge.

I, HUMPHREY WILLIAM CODRINGTON, Fiscal for the Province of Sabaragamuwa, do hereby appoint for the Frounce of Sabaragamuwa, do hereby appoint Mr. A. K. Alvapillai of Avissawella, to be Marshal from December 24, 1922, to January 3, 1923, for the divisions of Palle and Meda pattu of the Kuruwiti korale of the Ratnapura District, and of Three Korales and Lower Bulatgama of the Kegalla District, under the provisions of the Fiscals' Ordinance, No. 4 of 1867, and authorize him to perform the duties and explanation of Mended to perform the duties and exercise the authority of Marshal, for which this shall be his sufficient warrant.

This 20th day of December, 1922.

H. W. CODRINGTON, Fiscal.

H. R. COTTLE, GOVERNMENT PRINTER, COLOMBO, CEYLON.