

Ceylon Government Gazette

Published by Authority.

No. 7,370 — FRIDAY, JANUARY 18, 1924.

Part III.—Lands.

Separate paging is given to each Part in order that it may be filed separately.

	PAGE		PAGE		PAGE
Land Settlement Notices :—		Land Sales by the Government Agents :—		Land Sales by the Settlement Officer :—	
Final Orders ..	29	North-Western Province ..	—	Northern Province ..	—
Preliminary Notices ..	40	North-Central Province ..	46	Eastern Province ..	—
Land Sales by the Government Agents :—		Province of Uva ..	—	North-Western Province ..	—
Western Province ..	—	Province of Sabaragamuwa ..	—	North-Central Province ..	—
Central Province ..	42	Land Sales by the Settlement Officer :—		Province of Uva ..	—
Southern Province ..	42	Western Province ..	—	Province of Sabaragamuwa ..	—
Northern Province ..	43	Central Province ..	—	Land Acquisition Notices ..	48
Eastern Province ..	—	Southern Province ..	—	Land Resumption Notices ..	48

FINAL ORDERS.

Colombo S. O. No. 39.

Order under Section 4, Sub-section (1), of "The Waste Lands Ordinances of 1897, 1899, 1900, and 1903."

In the matter of the lands commonly called or known as Eratnadeniyemukulana, Wewekeleyaya, and Ambalanowita, situate in the village of Labugama (part of), in the Meda pattu of the Hewagam korale of the Colombo District, in the Western Province, and of "The Waste Lands Ordinances of 1897, 1899, 1900, and 1903."

WHEREAS in pursuance of section 1 of the said Ordinances it was duly declared and notified on the 20th day of January, 1922, that if no claim to the lands commonly called or known as Eratnadeniyemukulana, Wewekeleyaya, and Ambalanowita, situate in the village of Labugama (part of), in the Meda pattu of the Hewagam korale of the Colombo District, in the Western Province, containing in extent 28 acres and 16 perches, and shown as lots 39A and 47 in block survey preliminary plan 98 and in the annexed diagram, was made to Maxwell MacLagan Wedderburn, Special Officer appointed under section 28 of the said Ordinances, within the period of three months from the date specified in the said notice, such lands would be declared the property of the Crown, and dealt with on account of the Crown (*vide* Notice No. 8,022) :

And whereas Alawattege Don Pabilis Appuhamy made claim thereto, and I, Maxwell MacLagan Wedderburn the aforesaid Special Officer, made due inquiry into such claim; and whereas the said claimant and I came to an agreement in writing dated the 31st day of May, 1922, concerning the said lands, under section 4, sub-section (1), of the said Ordinances, whereby it was agreed that the said claimant should be declared the purchaser of the said lands upon payment, on or before the 31st day of July, 1922, to the Government Agent at Colombo or to the Settlement Officer, of a sum of Rupees Seven hundred and Two only (Rs. 702), as the purchase amount of the said lands; and whereas the date for payment was extended to the 15th day of September, 1922; and whereas the said amount has been paid by the said claimant within the extended time, he is hereby, in pursuance of the agreement aforesaid, declared to be the purchaser of the said lands, as more fully described herein below.

Description of the Lands referred to.

The following lots situate in the village of Labugama (part of), in the Meda pattu of the Hewagam korale of the Colombo District, in the Western Province, as described in the annexed diagram :—

Block survey preliminary plan 98.

Lot.	Name of Land.	Extent, A. R. P.
39A ..	Eratnadeniyemukulana and Wewekeleyaya ..	20 0 5
47 ..	Ambalanowita ..	8 0 11
		28 0 16

and bounded as follows : on the north by part of the Kalatuwawe-ela (the village limit of Kalatuwawa of the Province of Sabaragamuwa) ; on the east by T. P. 313,577, Ambalanowitawatta (T. P. 350,673), T. P. 313,577, Kelagahawatta (T. P. 350,674), Kelagahawatta claimed by Mallika Vidanelage Ausadhamy, Kelagahawatta (T. P. 350,675), Eratnadeniyemukalanyaya sold to Weerasinghe Mudiyansele Mudalihamy under the Waste Lands Ordinances ; on the south by Bambarahorewatta sold to Weerasinghe Mudiyansele Herat Sinno under the Waste Lands Ordinances, Eratnadeniyemukalanyaya to be declared the property of the Crown under the Waste Lands Ordinances ; on the west by Eratnadeniyemukalanyaya to be declared the property of the Crown under the Waste Lands Ordinances, part of the Kalatuwawe-ela (the village limit of Kalatuwawa of the Province of Sabaragamuwa).

[For Diagram see page 31.]

Colombo S. O. No. 40.

Order under Section 4, Sub-section (1), of "The Waste Lands Ordinances of 1897, 1899, 1900, and 1903,"
declaring Land to be Crown Property.

In the matter of the lands commonly called or known as Wawulalaginarodehenyaya, Tuttiripitiyehenyaya, Dambore-ela, &c., situate in the village of Labugama (part of), in the Meda pattu of the Hewagam korale of the Colombo District, in the Western Province, and of "The Waste Lands Ordinances of 1897, 1899, 1900, and 1903."

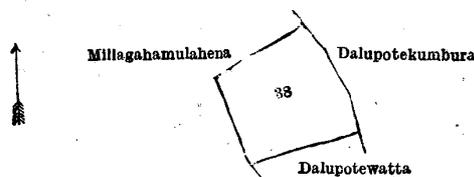
WHEREAS in pursuance of section 1 of the said Ordinances it was duly notified on the 20th day of January, 1922, that if no claim to the lands commonly called or known as Wawulalaginarodehenyaya, Tuttiripitiyehenyaya, Dambore-ela, &c., situate in the village of Labugama (part of), in the Meda pattu of the Hewagam korale of the Colombo District, in the Western Province, containing in extent 669 acres 2 roods and 5 perches, and shown as lots 2, 3, 4, 6, 7½, 8½, 10, 11, 12, 12½, 13, 13½, 14, 15, 16, 17, 18, 19, 20, 21, 22, 23, 24, 25½, 26½, 27, 28, 29, 30, 33, 36, 37, 39, 39c, 39d, 40, 41, 44, 45, 46, 60, 60A, 60B, 60C, 60D, 60E, 60F, 60G, 60H, 60I, 60J, 60K, 60L, 60M, 61, 63, 65, 67, 68, 69, 70, 71, and 72 in block survey preliminary plan 98 and in the annexed diagram, was made to Maxwell MacLagan Wedderburn, Special Officer appointed under section 28 of the said Ordinances, within the period of three months from the date specified in such notice, such lands would be declared the property of the Crown, and dealt with on account of the Crown (*vide* Notice No. 8,022) :

And whereas (1) Alawattege Don Pabilis Appuhamy and (2) Weerasinghe Mudiyansele Mudalihamy made claim thereto ; and whereas the said 1st claimant entered into an agreement in writing dated the 31st day of May, 1922, whereby in consideration of his being declared the purchaser of (i.) lot 47 of the notice and of the block survey preliminary plan 98, and (ii.) 20 acres more or less of lot 39 of the notice and of the block survey preliminary plan 98, now shown as lot 39A on the same plan, upon payment to the Government Agent at Colombo, or to the Settlement Officer, on or before the 31st day of July, 1922, later extended to the 15th day of September, 1922, of a sum of Rupees Seven hundred and Two only (Rs. 702), he withdrew his claim to the above-mentioned lots 2, 3, 4, 6, 7½, 8½, 10, 11, 12, 12½, 13, 13½, 14, 15, 16, 17, 18, 19, 20, 21, 22, 23, 24, 25½, 26½, 27, 28, 29, 30, 33, 36, 37, 39, 39c, 39d, 40, 41, 44, 45, 46, 60, 60A, 60B, 60C, 60D, 60E, 60F, 60G, 60H, 60I, 60J, 60K, 60L, 60M, 61, 63, 65, 67, 68, 69, 70, 71, and 72 of this order ; and whereas the said 2nd claimant entered into an agreement in writing dated the 31st day of May, 1922, whereby in consideration of his being declared the purchaser of 2 acres more or less of lot 39 of the notice and of the block survey preliminary plan 98, now shown as lot 39B on the same plan, upon payment to the Government Agent at Colombo, on or before the 31st day of July, 1922, of a sum of Rupees Fifty only (Rs. 50), he withdrew his claim to the above-mentioned lots 2, 3, 4, 6, 7½, 8½, 10, 11, 12, 12½, 13, 13½, 14, 15, 16, 17, 18, 19, 20, 21, 22, 23, 24, 25½, 26½, 27, 28, 29, 30, 33, 36, 37, 39, 39c, 39d, 40, 41, 44, 45, 46, 60, 60A, 60B, 60C, 60D, 60E, 60F, 60G, 60H, 60I, 60J, 60K, 60L, 60M, 61, 63, 65, 67, 68, 69, 70, 71, and 72 of this order ; I, Maxwell MacLagan Wedderburn, the aforesaid Special Officer, under and by virtue of the powers vested in me in that behalf by section 4 of the said Ordinances, do hereby on this 26th day of October, 1923, order and declare under section 4, sub-section (1), of the said Ordinances, that the said lands, as more fully described herein below, are the property of the Crown.

Description of the Lands referred to.

The following lots situate in the village of Labugama (part of), in the Meda pattu of the Hewagam korale of the Colombo District, in the Western Province, as described in the annexed diagram :

Block survey preliminary plan 98.					
Lot.	Name of Land.	Extent, A. R. P.	Lot.	Name of Land.	Extent, A. R. P.
2	Wawulalaginarodehenyaya and Tut-tiripitiyehenyaya ..	12 3 32	25½	Wewekele (waterworks bungalow compound) ..	0 0 2
3	Dambore-ela ..	0 0 37	26½	Tuttiripitiyewatta (bungalow and compound) ..	0 0 30
4	Tuttiripitiyehena ..	23 1 23	27	Tuttiripitiyewatta (waterworks bungalow and compound) ..	0 1 7
6	Dambore-ela ..	0 0 21	28	Wewekele ..	2 1 30
7½	Tuttiripitiyekele ..	0 1 38	29	Road to waterworks bungalow ..	0 1 7
8½	Do. (reservation for road) ..	0 0 2	30	Road to Superintendent's quarters ..	0 0 16
10	Path ..	0 1 5	33	Wewekele (filtration house and premises and waterworks garden) ..	2 0 1
11	Wewekele and Aliyabalayakapumukalanyaya ..	63 0 36	36	Road to Superintendent's bungalow ..	0 0 6
12	Wak-oya ..	4 0 7	37	Wewewatta ..	1 1 1
12½	Do. (part) ..	0 0 25	39	Eratnadeniyemukalana, Wewekeleyaya ..	334 3 37
18	Yakadapalamalangahenyaya ..	9 3 33	39c	Do. ..	2 0 4
13½	Yakadapalamalangahena (burial ground) ..	0 3 35	39d	Do. (reservation for Puwak-dola) ..	0 0 36
14	Kalatuwawe-ela (part) ..	5 3 38	40	Eratnadeniya-dola ..	1 2 13
15	Yakadapalamalangahenyaya ..	1 1 13	41	Ela ..	0 0 16
16	Path ..	0 0 20	44	Adipara ..	0 0 25
17	Yakadapalamalangahenyaya ..	2 3 32	45	Ulugahagawahenyaye-dola ..	0 1 9
18	Path ..	0 2 20	46	Eratnadeniye-dola ..	0 0 33
19	Road ..	1 3 13	60	Halwattemukalana ..	6 1 6
20	Yakadapalamalangahenyaya and Eratnadeniyahena ..	78 3 10	60A	Do. (reservation for Bellan-dola) ..	0 2 22
21	Yakadapalamalangahena ..	0 1 24	60B	Do. (do. do.) ..	0 1 24
22	Wewekele ..	2 1 19	60C	Do. (do. do.) ..	0 0 39
23	Path ..	0 1 8	60D	Do. (do. do.) ..	0 1 1
24	Wewekele alias Yakadapalamalangahena ..	1 0 8	60E	Do. (do. do.) ..	0 0 3
			60F	Do. ..	1 0 29



Surveyor-General's Office,
Colombo, March 27, 1923.

Scale of 4 Chains to an Inch.

C. H. VINCE,
for Surveyor-General.

July 24, 1923.

M. M. WEDDERBURN,
Special Officer.

The consent of His Excellency the Governor has been obtained to the publication of the above order under section 4 (2) of the said Ordinances.

Dated at Colombo, this 24th day of November, 1923.

B. BELLETH,
for Colonial Secretary.

Hambantota S. O. No. 1,712.

Order under Section 4, Sub-section (1), of "The Waste Lands Ordinances of 1897, 1899, 1900, and 1903."

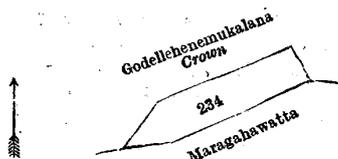
In the matter of the land commonly called or known as Udawattehena, situate in the village of Kanumuldeniya, in the West Giruwa pattu of the Hambantota District, in the Southern Province, and of "The Waste Lands Ordinances of 1897, 1899, 1900, and 1903."

WHEREAS in pursuance of section 1 of the said Ordinances it was duly declared and notified on the 28th day of January, 1921, that if no claim to the land commonly called or known as Udawattehena, situate in the village of Kanumuldeniya, in the West Giruwa pattu of the Hambantota District, in the Southern Province, containing in extent 1 rood and 19 perches, and shown as lot 234 in block survey preliminary plan 171 and in the annexed diagram, was made to Frederick Lewis, Special Officer appointed under section 28 of the said Ordinances, within the period of three months from the date specified in the said notice, such land would be declared the property of the Crown, and dealt with on account of the Crown (*vide* Notice No. 7,728):

And whereas Wijemunige Babuni made claim thereto, and Frederick Lewis the aforesaid Special Officer, made due inquiry into such claim; and whereas the said claimant and the aforesaid Frederick Lewis, came to an agreement in writing dated the 19th day of July, 1921, concerning the said land, under section 4, sub-section (1), of the said Ordinances, whereby it was agreed that the said claimant should be declared the purchaser of the said land, upon payment on the 19th day of July, 1921, to the Settlement Officer, of a sum of Rupees Five only (Rs. 5), as the purchase amount of the said land; and whereas the said amount has been duly paid, the said claimant is hereby, in pursuance of the agreement aforementioned, declared to be the purchaser of the said land, as more fully described herein below.

Description of the Land referred to.

The land commonly called or known as Udawattehena, situate in the village of Kanumuldeniya, in the West Giruwa pattu of the Hambantota District, in the Southern Province, containing in extent 1 rood and 19 perches, and shown as lot 234 in block survey preliminary plan 171 and in the annexed diagram; and bounded as follows: on the north by Godellehenemukalana to be declared the property of the Crown under the Waste Lands Ordinances; on the east by Godellehenemukalana to be declared the property of the Crown under the Waste Lands Ordinances, Maragahawatta claimed by Geeganage Pina and others; on the south by Maragahawatta claimed by Geeganage Pina and others; on the west by Godellehenemukalana to be declared the property of the Crown under the Waste Lands Ordinances.



Surveyor-General's Office,
Colombo, March 25, 1922.

Scale of 4 Chains to an Inch.

C. H. VINCE,
for Surveyor-General.

November 13, 1923.

P. J. HUDSON,
Special Officer.

Hambantota S. O. No. 1,713.

Order under Section 4, Sub-section (1), of "The Waste Lands Ordinances of 1897, 1899, 1900, and 1903."

In the matter of the land commonly called or known as Meegahaowita, situate in the village of Kanumuldeniya, in the West Giruwa pattu of the Hambantota District, in the Southern Province, and of "The Waste Lands Ordinances of 1897, 1899, 1900, and 1903."

WHEREAS in pursuance of section 1 of the said Ordinances it was duly declared and notified on the 28th day of January, 1921, that if no claim to the land commonly called or known as Meegahaowita, situate in the village of Kanumuldeniya, in the West Giruwa pattu of the Hambantota District, in the Southern Province, containing in extent 1 acre and 13 perches, and shown as lot 123 in block survey preliminary plan 171 and in the annexed diagram, was made to Frederick Lewis, Special Officer appointed under section 28 of the said Ordinances, within the period of three months from the date specified in the said notice, such land would be declared the property of the Crown, and dealt with on account of the Crown (*vide* Notice No. 7,728):

And whereas Kattadige Dinguruwa made claim thereto, and Frederick Lewis, the aforesaid Special Officer, made due inquiry into such claim; and whereas the said claimant and the aforesaid Frederick Lewis came to an agreement in writing dated the 27th day of July, 1921, concerning the said land, under section 4, sub-section (1), of the said Ordinances, whereby it was agreed that the said claimant should be declared the purchaser of the said land, upon payment on or before the 31st day of August, 1921, to the Treasury Officer at Tangalla, of a sum of Rupees Fifty only (Rs. 50), as the purchase amount of the said land; and whereas the said amount has been duly paid by the said claimant, he is hereby, in pursuance of the agreement aforementioned, declared to be the purchaser of the said land, as more fully described herein below.

Description of the Land referred to.

The land commonly called or known as Meegahaowita, situate in the village of Kanumuldeniya, in the West Giruwa pattu of the Hambantota District, in the Southern Province, containing in extent 1 acre and 13 perches, shown as lot 123 in block survey preliminary plan 171 and in the annexed diagram, and bounded as follows: on the north by Illukketiyehena to be declared the property of the Crown under the Waste Lands Ordinances; on the east by Meegahaowita to be declared the property of the Crown under the Waste Lands Ordinances, the Gansabhawa path from Walasmulla; on the south by the Gansabhawa path from Walasmulla, Mahahena claimed by Denegamage Sugatiya, Mahahena (T. P. 340,495); on the west by Mahahena (T. P. 340,495), Mahahenawatta (T. P. 342,578).



Surveyor-General's Office,
Colombo, March 25, 1922.

Scale of 4 Chains to an Inch.

C. H. VINCE,
for Surveyor-General.

November 13, 1923.

P. J. HUDSON,
Special Officer.

Hambantota S. O. No. 1,714.**Order under Section 4, Sub-section (1), of "The Waste Lands Ordinances of 1897, 1899, 1900, and 1903."**

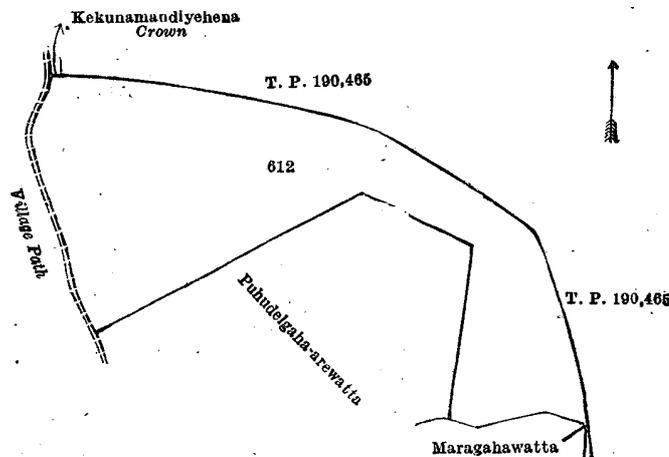
In the matter of the land commonly called or known as Puhudelgaha-arehena, situate in the village of Kanumuldeniya, in the West Giruwa pattu of the Hambantota District, in the Southern Province, and of "The Waste Lands Ordinances of 1897, 1899, 1900, and 1903."

WHEREAS in pursuance of section 1 of the said Ordinances it was duly declared and notified on the 28th day of January, 1921, that if no claim to the land commonly called or known as Puhudelgaha-arehena, situate in the village of Kanumuldeniya, in the West Giruwa pattu of the Hambantota District, in the Southern Province, containing in extent 4 acres and 11 perches, and shown as lot 612 in block survey preliminary plan 171 and in the annexed diagram, was made to Frederick Lewis, Special Officer appointed under section 28 of the said Ordinances, within the period of three months from the date specified in the said notice, such land would be declared the property of the Crown, and dealt with on account of the Crown (*vide* Notice No. 7,728):

And whereas Beragama Arachchige Dingi Appu made claim thereto, and Frederick Lewis, the aforesaid Special Officer, made due inquiry into such claim; and whereas the said claimant and the aforesaid Frederick Lewis came to an agreement in writing dated the 20th day of July, 1921, concerning the said land, under section 4, sub-section (1), of the said Ordinances, whereby it was agreed that the said claimant should be declared the purchaser of the said land upon payment, on or before the 20th day of September, 1921, to the Treasury Officer at Tangalla or to the Settlement Officer, of a sum of Rupees Sixty-six only (Rs. 66), as the purchase amount of the said land; and whereas the said amount has been duly paid by the said claimant, he is hereby, in pursuance of the agreement afore-mentioned, declared to be the purchaser of the said land, as more fully described herein below.

Description of the Land referred to.

The land commonly called or known as Puhudelgaha-arehena, situate in the village of Kanumuldeniya, in the West Giruwa pattu of the Hambantota District, in the Southern Province, containing in extent 4 acres and 11 perches, shown as lot 612 in block survey preliminary plan 171 and in the annexed diagram, and bounded as follows: on the north by Kekunamandiyehena belonging to the Crown, T. P. 190,465; on the east by T. P. 190,465; on the south by Maragahawatta claimed by B. Sinno Appu, Puhudelgaha-arewatta claimed by B. A. Dingi Appu and others; on the west by a village path



Surveyor-General's Office,
Colombo, March 25, 1922.

Scale of 4 Chains to an Inch.

C. H. VINCE,
for Surveyor-General.

November 13, 1923.

P. J. HUDSON,
Special Officer.

Anuradhapura S. O. No. 1,144.

Order under Section 2 of "The Waste Lands Ordinances of 1897, 1899, 1900, and 1903,"
declaring Land to be Crown Property.

In the matter of the lands commonly called or known as Kohombagaswalayaya, Kamalayaya, &c., situate in the village of Diyabetiyagama, in the Medalassa tulana of the Negampaha korale of the Kalagam palata, in the North-Central Province, and of "The Waste Lands Ordinances of 1897, 1899, 1900, and 1903."

THE notice required by section 1 of "The Waste Lands Ordinances of 1897, 1899, 1900, and 1903," having been duly published in manner prescribed by that section in respect of the above-named lands (*vide* Notice No. 8,374), and no claim having been made to the said lands or to any interest therein within the period of three months from the date specified in the said notice, I, Louis Lucien Hunter, Special Officer appointed under section 28 of the said Ordinances, under and by virtue of the powers vested in me in that behalf by section 2 of the said Ordinances, do hereby on this 15th day of November, 1923, order and declare that the said lands, as more fully described herein below, situate in the village of Diyabetiyagama, in the Medalassa tulana of the Negampaha korale of the Kalagam palata, in the North-Central Province, and shown as lots 1, 12, 15, 16, 17, 19, 20, and 21 in block survey preliminary plan 856 and in the annexed diagram, and containing in extent 190 acres 2 roods and 24·5 perches, are the property of the Crown.

Description of the Lands referred to.

The following lots situate in the village of Diyabetiyagama, in the Medalassa tulana of the Negampaha korale of the Kalagam palata, in the North-Central Province, as described in the annexed diagram:—

Block survey preliminary plan 856.

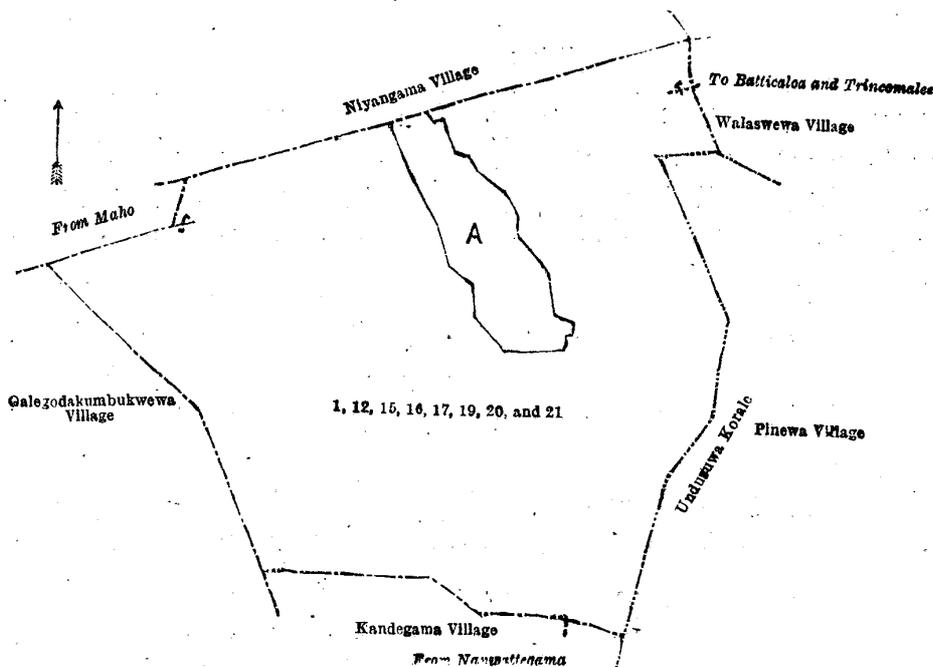
Lot.	Name of Land.	Extent, A. R. P.	Lot.	Name of Land.	Extent, A. R. P.
1	Kohombagaswalayaya	8 1 14	19	Galpitiyaya, Kadurugahayaya, and Kohombagaswalayaya	96 3 17
12	Kamalayaya and Athawetunayaya	9 1 23·5	20	Diyabetiyagamawewa (tank and bund)	22 0 22
15	Kamalayaya, Warayaya, Galpitiyaya	52 3 27	21	Footpath	0 0 18
16	Wekandepitiya (reservation for bund)	0 3 13			
17	Horrow-ela (channel)	0 0 10			
					190 2 24·5

and bounded as follows: on the north by the village limit of Niyangama; on the east by the village limit of Walaswewa, the village limit of Pinewa (the boundary of the Unduruwa korale); on the south by the village limit of Kandegama; and on the west by the village limit of Galegoda-Kumbukwewa.

NOTE.—The following lots lying within the above-mentioned boundaries are excluded from this order, and their aggregate acreage of 14 acres 2 roods and 19 perches is not included in the acreage of 190 acres 2 roods and 24·5 perches given above:—

Block survey preliminary plan 856.

Lot.	Name of Land.	Extent, A. R. P.	Lot.	Name of Land.	Extent, A. R. P.
A 2	Diyabetiyagamawela	0 0 28·7	A 9	Diyabetiyagamawela	0 0 14·3
A 3	Do.	0 0 12·5	A 10	Do.	0 0 7·1
A 4	Do.	0 0 6·1	A 11	Do.	0 0 20·5
A 5	Do.	0 0 8·5	A 13	Do.	0 1 19
A 6	Do.	0 0 14·3	A 14	Do.	13 1 21
A 7	Do.	0 0 11			
A 8	Do.	0 0 16			14 2 19



Surveyor-General's Office,
Colombo, April 12, 1923.

Scale of 16 Chains to an Inch.

C. H. VINCE,
for Surveyor-General.

November 15, 1923.

L. L. HUNTER,
Special Officer.

PRELIMINARY NOTICES.

Puttalam Notice No. 8,501.

Notice under "The Waste Lands Ordinances of 1897, 1899, 1900, and 1903."

TAKE notice that unless within three months from January 18, 1924, the persons, if any, who claim any interest in the land hereinafter mentioned appear before the Assistant Government Agent of the Puttalam and Chilaw Districts of the North-Western Province, at his office at Puttalam, and make claim in person or in writing to the said land or to some interest therein :

Such Assistant Government Agent, in pursuance of the powers in him vested by Ordinance No. 1 of 1897, will declare by writing under his hand that the said land to which no claim has been made, is the property of the Crown.

W. K. H. CAMPBELL,
Assistant Government Agent.

Note.—A claim to a right of way over the said land is a claim to an interest in the land.

Description of the Land referred to.

The land commonly called or known as Kahatagahawatta, situate in the village of Baira Irippuwa in the Yatakalam pattuwa of the Pitigal korale south of the Chilaw District, in the North-Western Province, containing in extent 6 perches and shown as lot 23 in preliminary plan 5,259 and in the annexed diagram ; and bounded as follows : on the north by T. P. 157,758, the village limit of Yatakalan ; on the east by the village limit of Yatakalan ; on the south by the Gansabhawa road from Nattandiya to Gangoda ; on the west by T. P. 157,758.



Surveyor-General's Office,
Colombo, September 29, 1923.

Scale of 4 Chains to an Inch.

G. K. THORNHILL,
for Surveyor-General.

Puttalam Notice No. 8,502.

Notice under "The Waste Lands Ordinances of 1897, 1899, 1900, and 1903."

TAKE notice that unless within three months from January 18, 1924, the persons, if any who claim any interest in the land hereinafter mentioned or in any one or more of such lands appear before the Assistant Government Agent of the Puttalam and Chilaw Districts of the North-Western Province, at his office at Puttalam, and make claim in person or in writing to the said lands or any one of them or to some interest therein :

Such Assistant Government Agent, in pursuance of the powers in him vested by Ordinance No. 1 of 1897, will declare by writing under his hand that the said lands or such of them to which no claim has been made, are the property of the Crown.

W. K. H. CAMPBELL,
Assistant Government Agent.

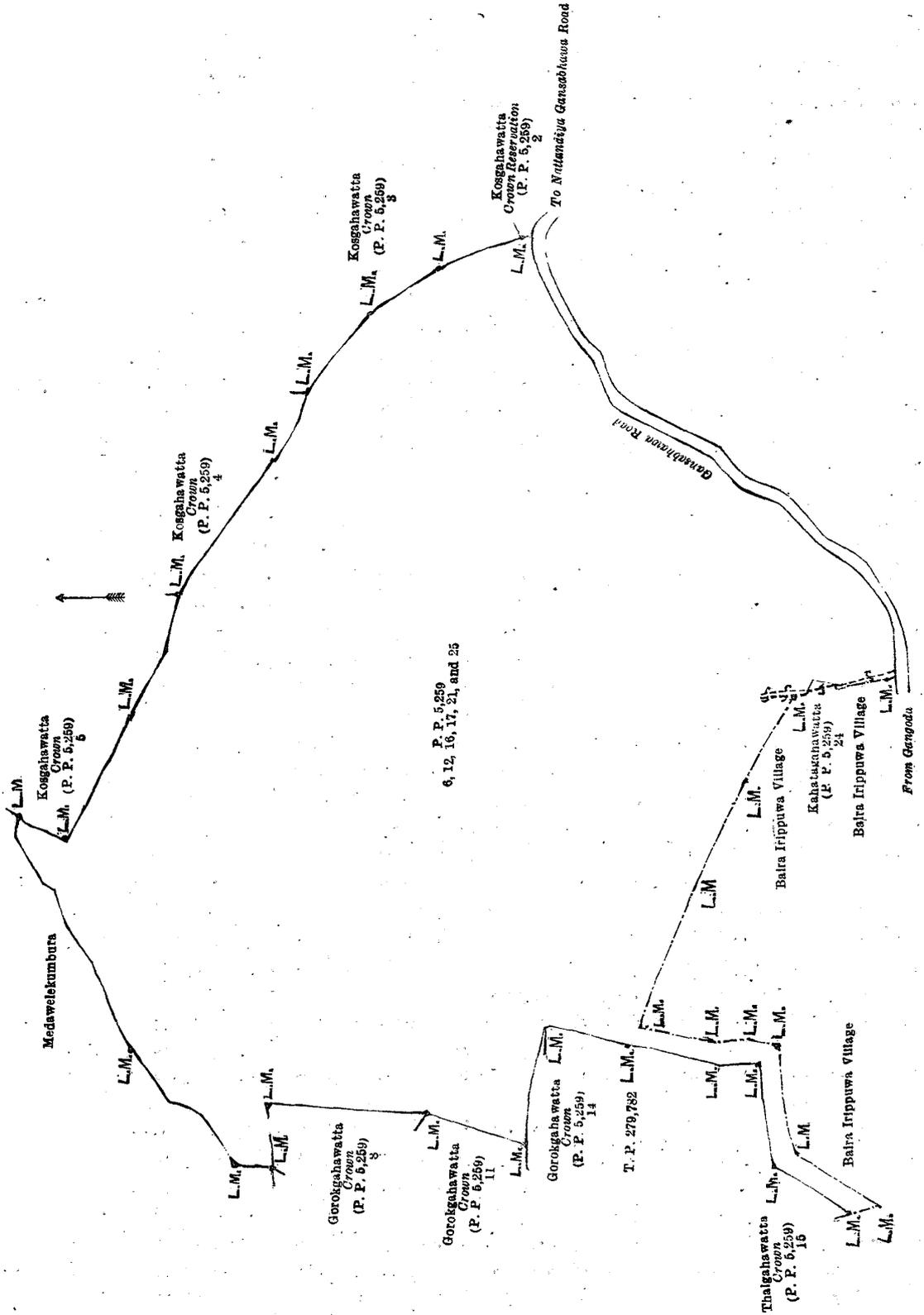
NOTE.—A claim to a right of way over the said lands or any of them is a claim to an interest in the land or lands.

Description of the Lands referred to.

The following lots situated in the village of Yatakalan, in Yatakalam pattuwa of Pitigal korale south of the Chilaw District, in the North-Western Province, as described in the annexed diagram :—

Preliminary plan 5,259.			
Lot.	Name of Land.	Extent, A. R. P.	Lot. Name of Land. Extent, A. R. P.
6 ..	Gorokgahakotuwa 31 1 30	21 .. Reservation for road .. 0 3 9
12 ..	Gorokgahawatta 1 0 8	25 .. Reservation along Gansabhawa road.. 0 1 21
16 ..	Reservation for road..	.. 0 1 24	
17 ..	Do. 0 0 19	
			34 0 31

and bounded as follows : on the north by Medawelekumbura claimed by D. B. Guruwayakdasa and others, Kosgahawatta claimed by the Crown ; on the east by Kosgahawatta claimed by the Crown, Kosgahawatta (a reservation) belonging to the Crown, the Gansabhawa road from Nattandiya to Gangoda ; on the south by the Gansabhawa road from Nattandiya to Gangoda, the village limit of Baira Irippuwa, Kahatagahawatta claimed by D. Buriyayakdasa, the village limit of Baira Irippuwa ; on the west by the village limit of Baira Irippuwa, Thalagahawatta claimed by the Crown, T. P. 279,782, Gorokgahawatta claimed by the Crown, Gorokgahakotuwa claimed by the Crown, Medawelekumbura claimed by D. B. Guruwayakdasa and others.



Surveyor-General's Office,
Colombo, September 29, 1923.

Scale of 4 Chains to an Inch

G. K. THORNHILL,
for Acting Surveyor-General.

LAND SALES IN THE CENTRAL PROVINCE.

No. 2,707, C. P.—The Government Agent, Central Province, will on Monday, March 3, 1924, at 11 A.M., at his office in Kandy Kachcheri, put up to auction, for sale or settlement, or will otherwise dispose of, the under-mentioned portions of Crown land, in accordance with the regulations of Government regarding land sales. Ten allotments of land situated in the Yatinuwara division of the Kandy District of the Central Province.

Preliminary plan 6,840. Village—Bowala in Gangawata korale of Yatinuwara division.

Lot.	Name of Land.	Name of Applicant.	Description.	Extent.		Upset price per acre, Rs.
				A.	R. P.	
1	Dangolla estate	..	Contains rubber trees (tapping) 10 years old	1	0 29·4	706*
2	Do.	..	do.	0	1 38·4	606*
4	Do.	..	Contains rubber trees 10 years old	0	0 25·1	706*
15	Dangollehena	..	Chena (contains threshing-floor)	1	0 4·4	56*
16	Do.	..	Chena	0	3 37·3	56*
17	Do.	..	do.	0	3 16·4	56*
18	Do.	..	do.	0	0 35·5	56*
19	Dissanakegedarahena	..	do.	0	2 5·8	56*
20	Andiyakotuwa	..	do.	1	1 32·4	56*
21	Do.	..	do.	0	1 22·3	56*

* Re-advertised.

Further particulars regarding these lands can be obtained from the Government Agent, Central Province, and their plans from the Surveyor-General.

Colonial Secretary's Office,
Colombo, January 16, 1924.

CECIL CLEMENTI,
Colonial Secretary.

LAND SALES IN THE SOUTHERN PROVINCE.

No. 4,091, S. P.—The Government Agent, Southern Province, will on Tuesday, March 4, 1924, at 1 P.M., at his office in Galle Kachcheri, put up to auction, for sale or settlement, or will otherwise dispose of, the under-mentioned portions of Crown land, in accordance with the regulations of Government regarding land sales. Eight allotments of land situated in the Gangaboda pattu division of the Galle District of the Southern Province.

Lot.	Name of Land.	Name of Applicant.	Description.	Extent.		Upset price per acre, Rs.
				A.	R. P.	
Preliminary plan 12,305. Village—Urala. Claimant—Crown.						
1	Kotegodakanda	.. Mr. Charles E. Dias, Wicklow Hills, Wanduramba	High jungle	15	0 10	66
2	Hakuraketukanda	.. Semmy Samson Sahabandu of Wanduramba	do.	5	1 26	66
3	Do.	.. do.	do. (not for sale)	0	0 35	—*
4	Do.	.. do.	do. (do.)	0	0 10	—*
5	Do.	.. do.	Chena	1	0 24	66
6	Do.	.. do.	Chena (not for sale)	0	0 11	—*
Claimant—Indikadullakankanange Edoris of Urala.						
7	Galkandawatta	.. Semmy Samson Sahabandu of Wanduramba	Garden Plantation	0	2 9	66
				..	—	1·65
8	Kotegodakanda and Hakuraketukanda	.. Semmy Samson Sahabandu of Wanduramba	High jungle (not for sale)	0	0 38	—*
Preliminary plan 12,335. Village—Pataweliwitiya. Claimant—Crown.						
1	Alaottennehena	.. Mr. H. B. Goonewardene, Licensed Surveyor, Galle	High jungle	3	0 1	65
2	Do.	.. W. D. de Silva of Fort, Galle	do.	3	0 23	65
3	Do.	.. do.	do.	0	0 9	—*
4	Do.	.. do.	do.	10	2 23	65
Claimant—W. K. Abraham.						
5	Alaottennewatta	.. W. D. de Silva of Fort, Galle	Contains rubber Plantation	0	0 25	50
				..	—	1·80

* Reservation.

Further information regarding these lands can be obtained from the Government Agent, Southern Province, and their plans from the Surveyor-General.

Colonial Secretary's Office,
Colombo, January 16, 1924.

CECIL CLEMENTI,
Colonial Secretary.

LAND SALES IN THE NORTHERN PROVINCE.

No. 983, N. P.—The Government Agent, Northern Province, will on Tuesday, March 18, 1924, commencing at 11 A.M., at the sale bungalow attached to the Jaffna Kachcheri, put up to auction, for sale or settlement, or will otherwise dispose of, the under-mentioned portions of Crown land, in accordance with the regulations of Government regarding land sales. Sixty-eight allotments of land situated in the Divisions of Islands, Jaffna, Vadammaradchi East, Punakari, Karachchi, and Pachchilaippali of the Jaffna District, Northern Province.

Lot.	Name of Land.	Preliminary plan 5,427. Village—Mandaitivu. Name of Applicant.	Description.	Extent.		Upset price per acre, Rs.
				A.	R. P.	
1	Urivayal	K. Muttukkumaru of Mandaitivu	Open land ridged for paddy cultivation	4	0 6	24
3	Vellaikkadal	Veluppillai Suntharam of Mandaitivu	Open land fit for paddy	2	3 13	20
7	Urivayal	Suppiah Nadaraja of Mandaitivu and S. Sivasampu of Vannarpennai West	Partly tilled land	4	3 31	24
8	Do.	Vaitilingam Selladurai of Allaippiddi	Open land ridged for paddy cultivation	3	3 17	20
9	Arasadiveli	S. Nadaraja and V. Santiappillai of Mandaitivu	Partly improved paddy field	20	1 0	24
10	Do.	V. Kulantaivelu of Mandaitivu	Open land fit for paddy	3	0 7	22
12	Vidattalodai	P. Coomaraswamy of Vaddukkodai	Partly improved paddy field	9	0 13	24
13	Do.	T. Sinnatambi and K. Nadaraja of Mandaitivu	Open land ridged for paddy cultivation	5	2 10	24
28	Panaiadimukkan	S. Vettivelu of Mandaitivu	do.	0	2 29	20
29	Uppukkali	P. Sithamparanatar and N. Kanagasabai of Mandaitivu	Paddy field	4	0 39	40*
30	Choolaippiddi	S. Rayappu of Mandaitivu	Roughly ridged for paddy cultivation	2	2 15	20
32	Uppukkali	S. Kanapathippillai of Mandaitivu	Partly cultivated paddy field	1	0 11	20
36	Velladaiuvari	V. Kulantaivelu of Mandaitivu	Open land fit for paddy	8	0 30	20
1	Kokkilachchi	Preliminary plan 5,409. Village—Allaippiddi. R. Kanapathippillai of Chundikuli	Partly improved paddy land	13	2 20	20
1	Santhamunaikulathuk-kumetku	Preliminary plan 5,444. Village—Velanai East. M. Sathasivam of Velanai East	Paddy field	2	2 24	18*
1	Periyapulam	Preliminary plan 5,865. Village—Mankumpan. M. Thambiyah of Mankumpan	Ridged for paddy cultivation	9	3 36	20
1	Veladai	Preliminary plan 5,870. Village—Narantanai. V. Thambiah of Narantanai	Ridged for paddy cultivation	0	1 31	20
2	Do.	—	Open land (to be reserved for road)	0	0 7	—†
2	Varagukadu <i>alias</i> Cheenanputhukaladdu	Preliminary plan 5,420. Village—Karampan. V. Sithamparappillai of Karampan	Cultivated with varaku	4	2 15	18
2179A	Thanuvil	Preliminary plan 4,325. Village—Karampan. S. Appakuddi and A. Thampipillai of Chundikuli	Cultivated with varaku	10	2 15	18
1	Avaranthula	Preliminary plan 5,843. Village—Mandaitivu. S. Sithamparappillai of Mandaitivu	Open land fit for paddy	5	2 24	20
1	Arasadiveli	Preliminary plan 5,844. Village—Mandaitivu. V. Chellathurai of Allaippiddi	Open land fit for paddy	1	3 35	20
2	Do.	A. Thampu of Mandaitivu	do.	1	3 22	24
2	Kampampulam	Preliminary plan 5,850. Village—Mandaitivu. S. Vettivelu of Mandaitivu	Paddy field	5	0 36	20*
3	Do.	M. Sinnatambi of Mandaitivu	do.	9	3 25	16*
4	Do.	—	Open land (to be reserved for road)	0	1 7	—†
7	Arukuodai	K. Arambu of Mandaitivu	Open land fit for paddy	5	0 0	20
1	Poomavadi	Preliminary plan 5,851. Village—Mandaitivu. S. Nadaraja of Mandaitivu	Open land fit for paddy	5	3 25	20
2	Do.	—	Open land (to be reserved for sea)	2	3 8	—†
1	Kalativalavu	Preliminary plan 5,918. Village—Vannarpennai North-east. S. V. Navaratnam of Anaipanthy	A well built disused latrine and a narrow strip of bare land round it extending to the drip from the eaves	0	0 1-20	68†

Vadamaradchi East Division.

Preliminary plan 5,069. Village—Alaivalai.

Lot.	Name of Land.	Name of Applicant.	Description.	Extent.		Upset price per acre, Rs.
				A.	R. P.	
205	Oerppanai	Karuval Suppiah of Alaivalai	Palmyra garden	5	2 12	20

Punakari Division.

17	Kombaikulappiddi	Preliminary plan 5,884. Claimed by N. Suppiramaniam and 2 others	Village—Madduvilnadu. Scrub jungle with palmyras	0	1 33	31
83	Matarpallam	Preliminary plan 5,634. Sinnatambi Suntaram and Muttukumar, both of Chundikuli	Village—Madduvilnadu. Paddy field	13	2 19	16*
1	Aladi <i>alias</i> Singhavanam	Preliminary plan 6,023. —	Village—Madduvilnadu. High jungle (to be reserved for path)	2	0 11	—†
2	Do.	Emily A. Chinniah, widow of W. A. Chinniah, Main street, Jaffna	High jungle fit for coconuts	49	1 0	43
2	Uppalavanvaddapidditarisu	Preliminary plan 5,872. Visuvar Marimuttu of Jaffna	Village—Maravakurichchi. Open waste fit for paddy	3	1 33	20

Karachchi Division.

Advance extract No. 6 of block survey preliminary plan 42. Village—Navatkokkaddian.						
1	Palayadikadu	K. Chellappah	Open land fit for paddy	2	3 9	20.50
2	Do.	—	Open land (to be reserved for right of way)	0	0 28	—†
3	Do.	—	Open land (to be reserved for lagoon)	1	1 16	—†

Advance extract No. 6 of block survey preliminary plan 41. Village—Tadduvankoddai.						
1	Tadduvankoddikadu	Sinnavan Mulaikudi and three others	Jungle fit for paddy	30	2 7	21
1	Parantankadu	Preliminary plan 5,461. —	Village—Periyaparantan. Scrub jungle (to be reserved for footpath)	0	1 1	—†
2	Do.	S. Arumugam	Scrub jungle fit for paddy	12	2 26	21
3	Do.	—	Scrub jungle (to be reserved for cart track)	0	1 16	—†

Pachchilaippali Division.

10	Mayilaivayal	Preliminary plan 5,437. S. Kanagasabai	Village—Chankattarvayal. Scrub jungle fit for paddy	10	0 10	20
7	Kiranchikkulaveli	Preliminary plan 5,426. G. Sandrasekaram	Village—Uravanikanpattu. Open land fit for paddy	4	0 31	20
6	Karukkaiaruku	Preliminary plan 5,443. Ponnal Alfred	Uravanikanpattu. Open land fit for paddy	5	3 10	20
7	Karukkaiaravai	V. Chellappah and others	do.	22	1 31	20
8	Do.	do.	do.	10	3 10	20
9	Do.	—	Ditto (to be reserved for path)	0	3 11	—†
10	Do.	S. N. Ponniah	Open land fit for paddy	10	1 35	20
11	Karukkaiaruku	A. Philuppupillai	do.	5	2 4	20
12	Do.	S. Velichorpillai and another	do.	10	1 29	20
13	Kunchanveli <i>alias</i> Karukkaiaruku	S. Sinnathurai	do.	10	1 21	20
14	Karukkaiaruku	P. Vaithy	do.	5	0 6	20
1	Karukkaikadu	Preliminary plan 5,827. A. Yakko	Village—Urvanikanpattu. Scrub jungle fit for paddy	5	0 25	23
2	Chippididi	Preliminary plan 5,424. V. Nadaraja	Village—Chankattarvayal. Scrub jungle fit for paddy	10	1 38	23
3	Do.	M. Kanagasabai	do.	10	2 14	25
4	Do.	—	Jungle (to be reserved for right of way)	1	0 4	—†
5	Do.	K. Sinnaiya	Scrub jungle fit for paddy	10	0 4	25
8	Do.	S. K. Veerasingham	do.	9	3 17	26
9	Do.	—	Jungle (to be reserved for right of way)	0	2 25	—†
10	Do.	A. Kumarasamy	Scrub jungle fit for paddy	9	1 24	25
11	Do.	P. Sinnadurai	do.	10	0 38	25
13	Koduvappalai	S. Mohamadu Abdul Cader	do.	9	3 3	25
1	Manalkadu	Preliminary plan 5,820. M. Vallipuram	Village—Chankattarvayal. Scrub jungle fit for paddy	4	3 32	23
1	Eraikeni	Preliminary plan 5,393. V. Murugesu	Village—Tanmakkeni. Open land fit for paddy	2	2 34	20
3	Do.	do.	do.	1	3 20	20

Preliminary plan 5,838. Village—Tanmakkeni.

Lot.	Name of Land.	Name of Applicant.	Description.	Extent.		Upset price A. R. P. per acre, Rs.
				A.	R. P.	
2	Manalkulamkarai	S. Thampiah	Open land fit for paddy	4	1 35	20
* To be settled on applicants at the appraised value under the scheme for increased production of rice.						
† Not for sale.						
‡ Value for the lot.						

Further information regarding these lands can be had from the Government Agent, Northern Province, and plans of them from the Surveyor-General.

Colonial Secretary's Office,
Colombo, January 15, 1924.

CECIL CLEMENTI,
Colonial Secretary.

No. 984, N. P.—The Assistant Government Agent, Mullaittivu, will on Monday, March 3, 1924, at 11 A.M. at his office in Mullaittivu, put up to auction, for sale or settlement, or will otherwise dispose of, the under-mentioned portions of Crown land, in accordance with the regulations of Government regarding land sales. Seventy allotments of land situated in the Maritime pattus and Vavuniya North divisions of the Mullaittivu District of the Northern Province.

Lot.	Name of Land.	Name of Applicant.	Description.	Extent.		Upset price A. R. P. per acre, Rs.
				A.	R. P.	
Preliminary plan 5,633. Village—Mulliyavalai. Claimant—Crown.						
2	Navalkadu	Mr. C. Velupillai	Jungle	5	1 33	20
4	Do.	—	do.	4	1 28	20
5	Do.	K. Vetti	do.	2	0 14	20
6	Do.	S. Kanapathy	do.	0	3 33	20
7	Navalkadu alias paddukkadu	Sem-N. Sinnatamby	do.	1	1 38	20
8	Navalkadu	—	do.	2	2 31	20
10	Kayaddaiadiyilkadu	K. Sithamparappillai	do.	2	1 15	22
11	Kayaddaiadivalavu	S. Sinnatamby	Scrub jungle	0	3 31	20
12	Navalkadu alias paddukkadu	Sem-N. Ramalingam	Jungle	0	3 38	20
13	Navalkadu	C. Ponniah	do.	2	1 0	20
14	Navalkadu alias paddukkadu	Chem-S. Velan	Scrub jungle	0	3 20	20
15	Chenapila alias Navalkadu	R. Sinnatamby	Jungle	2	0 22	20
16	Kandaswamykoviladikadu	S. Vallipuram	do.	3	2 2	26*
Claimant—S. Vallipuram.						
17	Pilavadiyalavu	—	Palmyra garden	0	0 36	40*
Preliminary plan 5,641. Village Oddusuddan. Claimant—Crown.						
2	Putuvayalkariyal	K. Nallatamby and others	Scrub jungle	6	3 4	16
Preliminary plan 5,661. Village—Kanukkeni. Claimant—Crown.						
7	Palaiadiyilkani	M. Sinnatamby	Jungle	1	0 29	20†
Preliminary plan 5,677. Village—Periyakulam. Claimant—Crown.						
1	Iyavakaiyadiyilkani	T. Ponnampalam	Low jungle	2	0 0	16†
2	Muralippula	S. Sinnatamby and another	do.	2	0 0	16†
Preliminary plan 5,696. Village—Mulliyavalai. Claimant—Crown.						
4	Yarkadu	V. Sinniah	Scrub jungle and open land	0	3 27	51.50*
Preliminary plan 5,739. Village—Putukkudiiruppu. Claimant—Crown.						
1	Mulaippiddy	K. Christo and 2 others	Open land and scrub jungle	6	1 29	16†
2	Vidattalkadu	A. Augustin and 2 others	do.	5	0 8	16†
3	Eruvalivayal	Encroacher, D. Santiya	Paddy field	4	0 34	30§
4	Velluvar	M. Mathiyasu	Open land	2	1 25	16†
5	Puliyamoddaivayal	Encroacher, M. Yako	Paddy field	0	2 38	30§
6	Karavalkadu	—	Scrub jungle	3	1 28	20
7	Do.	S. Thamiyan	Scrub jungle partly cultivated with paddy	4	0 22	16†
8	Do.	—	Reservation along the path	0	0 25	—
9	Do.	—	Reservation along the Kundupalam-aru	1	0 26	—
10	Valluvarkadu	—	do.	1	0 3	—
11	Do.	S. Jacob	Open land	1	3 0	20
12	Karavalkadu	—	do.	0	3 13	20
13	Do.	—	do.	1	0 38	20
14	Puduvayal	Encroacher, S. Nikilan	Paddy field	0	2 6	30§
15	Karavalkadu	S. Nikilan	do.	3	3 13	16†
16	Do.	—	Reservation for path	0	0 22	—
17	Vidattalkadu	S. Augustin and V. Sepamalai	Paddy field	1	3 21	16†
18	Marutadiyilvayal	Encroacher, V. Sepamalai	do.	1	1 26	30§
19	Tillaimodai	A. Davidu	Open land and scrub jungle	2	1 3	20
20	Do.	—	Reservation for path	0	1 13	—
1	Karavalkadu	A. Vaity	Open land and scrub jungle	2	3 27	20
2	Marutadiyilvayal	Encroacher, A. Vaity	Paddy field	0	2 6	30§
Preliminary plan 5,780. Village—Sinnadampan. Claimant—Crown.						
3	Othiyadiyilkadu	K. Naganathi	Low jungle	0	1 32	16
Preliminary plan 5,789. Village—Putumattalam. Claimant—Crown.						
Peelikaariyadiyilkadu	V. Kavuriel	—	Open land	2	0 11	27.50*
Preliminary plan 5,809. Village—Kokkuttoduvai. Claimant—Crown.						
Nanalveli	K. Sithamparam and M. Subramaniam	—	Paddy field	4	1 16	16†

Lot.	Name of Land.	Name of Applicant.	Description.	Extent.			Upset price per acre, Rs.
				A.	R.	P.	
Preliminary plan 5,813. Village—Alampil. Claimant—Crown.							
1	Melkaraiyilkadu	P. Chellaturai	Jungle	20	2	39	21*
Preliminary plan 5,814. Village—Kokkilai. Claimant—Crown.							
1	Panichchiyadilkadu	P. Suppiramaniam	Low jungle suitable for coconut plantation	1	3	7	20
2	Panichiyadivalavu	V. Arumugam	Jungle	1	0	6	20
3	Panichiyadiyilkadu	Lazaru Soosai	Open land with a hut	0	3	35	20
4	Do.	—	Reservation for a path	0	0	12	—
5	Puliyadiyilkadu	—	Jungle	0	3	2	20
6	Do.	K. Sivasampu	do.	0	3	39	20
7	Do.	do.	do.	0	3	39	20
8	Do.	K. Konamalai	do.	1	2	26	20
9	Puliyadivalavu	S. Sivasampu	do.	1	0	9	20
10	Puliyadiyilkadu	A. Soosai and S. Velu	do.	0	3	24	20
11	Do.	Rasamma, daughter of Aviran	do.	0	3	21	20
12	Olunkai	—	Reservation for road	0	0	12	—
13	Do.	—	do	0	1	34	—
14	Savakkalai	—	Cemetery	1	1	12	—
Preliminary plan 5,942. Village—Kachehilamadu. Claimant—Crown.							
2	Puliyadiyiltundu	A. Thampiah	Jungle	1	0	7	16
3	Do.	K. Chinnar	do.	1	0	3	36*
5	Kanchuraiyadiyiltundu	C. Konan	do.	1	0	12	19*
8	Salampaiadiyiltundu	P. Vettivelu	do.	1	0	0	20*
Preliminary plan 5,947. Village—Kanukkeni. Claimant—Crown.							
1	Kaddaikkaraadiyiltundu	—	Reservation for road	0	2	26	—
2	Do.	—	Reservation for path	0	0	33	—
3	Do.	P. Nakamany and another	Jungle	5	3	12	20†
4	Othiyadiyilvalavu	—	do.	1	1	17	20†
5	Do.	—	Reservation for path	0	0	35	—
6	Do.	S. Nalliah	Jungle	5	0	9	20†
7	Do.	—	Reservation along the road	0	1	4	—

* Includes value of timber.

† These lots are sold as unirrigable.

‡ To be settled on applicants at the appraised value under the scheme for increased production of rice.

§ These are encroachments.

|| Not for sale.

Further information regarding these lots may be obtained from the Assistant Government Agent, Mullaittivu, and plans of them from the Surveyor-General.

Colonial Secretary's Office,
Colombo, January 16, 1924.

CECIL CLEMENTI,
Colonial Secretary.

LAND SALES IN THE NORTH-CENTRAL PROVINCE.

No. 2,325, N.C. P.—The Government Agent, North-Central Province, will on Tuesday, March 4, 1924, at 1 P.M., at his office in Anuradhapura Kacheheri, put up to auction, for sale or settlement, or will otherwise dispose of, the under-mentioned portions of Crown land, in accordance with the regulations of Government regarding land sales. Thirty-seven allotments of land situated in Kadawat korale of Nuwaragam palata of the Nuwarakalawiya district of the North-Central Province.

Lot.	Name of Land.	Name of Applicant.	Description.	Extent.			Upset price per acre, Rs.
				A.	R.	P.	
Final village plan 566. Village—Helambagaswewa.							
4C	Kudahelambagaswewakele	K. G. Punchirala	New clearing	1	0	11	23
6E	Katukele	—	Low jungle	0	1	15	22
6G	Helambagaswewakele	K. Kawrala	Low jungle fit for paddy.	1	0	21	22
6F	Mahawella	—	Paddy field (encroachment by K. Kawrala)	0	0	20	20
Final village plan 568. Village—Sippewa.							
2AK	Nelugollekada alias gollekadakele	Nelu- W. Velate Anumetirala	Chena	1	0	10	22
2AL	Nelugollekadakele	S. Kandate	do.	1	2	1	22
2AM	Do.	K. B. Seerala, Vel-Vidane	Paddy field (encroachment by the applicant)	0	3	34	21
2AN	Sippewakele	W. Kapurhamy and another	Low jungle	2	0	9	23.50
2U2	Mailagahayaya alias gollekadakele	Nelu- T. B. Ekanayake of Kida-galegama	Low jungle	4	1	32	21
2AO	Nelugollekadakele	S. Velate and 3 others	Low jungle fit for paddy	5	2	1	22
2AP	Sippewakele	K. G. Seerala, Vel-Vidane	do.	1	3	30	22
2U5	Nelugollekadakele	S. Kapurhamy and another	do.	1	3	39	22
2U6	Do.	K. G. Seerala, Vel-Vidane	do.	1	2	7	22
Final village plan 571. Village—Mayilagaswewa.							
21 J	Mailagaswewakele	M. Pina, Vel-Panikkaya	Chena fit for paddy	3	0	22	23

Lot.	Name of Land.	Name of Applicant.	Description.	Extent.			Upset price per acre, Rs.
				A.	R.	P.	
Final village plan 569. Village—Kidagalegama.							
18A	Kubukgahawela	K. Punchirala and another	Paddy field	0	0	4	18.50
18B	Do.	do.	do.	0	0	4	18.50
2S	Ehetugahahena <i>alias</i> Kidagalegamakele	do.	do.	3	3	7	18.50
1E	Ehatugahamukalana <i>alias</i> Kadurugahamukalana <i>alias</i> Semewukele	K. Ukkurala and another	New clearing	2	3	18	18.50
2T	Ehatugahahena <i>alias</i> Kidagalegamakele	L. Gammanchirala	Chena and new clearing in paddy	1	3	21	18.50
2U	Pahalawelakumbura	—	Paddy field (encroachment by L. Gammanchirala)	0	0	8	21
19A	Kohombagahahena	—	Chena	1	0	16	20
19A1	Kohombagahahena <i>alias</i> Pahalawelakumbura	—	Paddy field (encroachment by L. Gammanchirala)	0	0	7	21
15A	Kadurumukalana <i>alias</i> Mee-gahaidama	K. Ukku Banda	New clearing	0	3	29	20
17A	Kohombagahahena	—	Chena	0	0	38	20
15B	Kadurumukalana <i>alias</i> Mee-gahaidama	M. Tikiri Banda and another	High jungle	2	3	28	21
15C	Do.	S. Kapuruhamy, Vel-Vidane, and another	do.	0	3	30	21
2V	Kidagalegamakele	S. Velate	Chena	3	0	0	22
2Q1	Do.	B. Punchirala and another	do.	2	3	35	22
1F	Semewakele	W. Kadira Velate and 2 others	Forest	3	3	38	25
2W	Wihinlanda <i>alias</i> Wachinlanda	M. Kapuruhamy	Low jungle	3	0	32	23
2Q2	Ehetugahakumbura <i>alias</i> Kidagalegamakele	K. Punchirala	Paddy field (encroachment by the applicant)	1	0	33	21
2X	Kidagalegamakele	L. Gammanchirala	Chena fit for paddy	1	0	1	20
2Y	Do.	K. Jangurula, Vel-Vidane	Low jungle fit for paddy	2	1	5	22
2Z	Do.	do.	do.	2	3	13	22
2AA	Ihalawewakele	K. Wannihamy	do.	2	3	16	22
2AB	Do.	do.	do.	0	0	32	22
1G	Semewakele	W. Punchirala of Duminnegama	Chena fit for paddy	1	3	37	20

Further particulars regarding these lands can be had from the Government Agent, North-Central Province, and the plans of them from the Surveyor-General.

Colonial Secretary's Office,
Colombo, January 15, 1924.

CECIL CLEMENTI,
Colonial Secretary.

No. 2,326, N.C. P.—The Government Agent, North-Central Province, will, on Monday, March 3, 1924, at 1 P.M., at his office in Anuradhapura Kachcheri, put up to auction, for sale or settlement, or will otherwise dispose of, the under-mentioned portions of Crown land, in accordance with the regulations of Government regarding land sales. Twenty-three allotments of land situated in the Nuwaragam palata of the Nuwarakalawiya district of the North-Central Province.

Lot.	Name of Land.	Name of Applicant.	Description.	Extent.			Upset price per acre, Rs.
				A.	R.	P.	
Final village plan 42. Village—Kidawarankulama in Kadawat korale.							
3BP	Puliyankulamakele	K. G. Velate of Mahakumbukgollewa	Low jungle	3	0	29	20
3BR	Mankendiyakele	K. Gammanchirala Gamarala and 5 others	Low jungle and chena	6	3	8	20
Final village plan 53. Village—Puhudiula in Kadawat korale.							
1F	Puhudiulakele	P. Tikirala	Low jungle	0	2	37	22
Final village plan 67. Village—Kudakongaskada in Kadawat korale.							
1B.2	Kudakongaskadakele	N. K. Jangurula, Vel-Vidane, and 8 others	Jungle fit for garden	1	3	10	22
1X	Do.	U. G. Seerala	Chena	3	0	4	21
1Y	Do.	—	Low jungle	1	1	8	21
Final village plan 91. Village—Maha Hapmalgollewa in Kadawat korale.							
2N	Maha Hapmalgollewakele	U. G. Seerala of Kudakongaskada	Low jungle fit for paddy	1	1	22	22
Final village plan 95. Village—Kadawatgama in Kadawat korale.							
1AO	Kadawatgamakele <i>alias</i> Kumbukgahawatta	B. Suddahamy	Jungle	1	0	8	21
1AR	Kadawatgamakele <i>alias</i> Boradamanagahaidama	K. Appuhamy	do.	2	0	0	21
Final village plan 103. Village—Kongollewa in Kadawat korale.							
3E	Kongollewakele	K. Pinhamy of Wiralmurippuwa and another	Jungle	3	0	1	23
3J	Do.	S. G. Kapuruhamy, Vel-Vidane, of Wiralmurippuwa, and 6 others	Low jungle fit for paddy	4	2	38	25
Final village plan 105. Village—Walpola in Kadawat korale.							
13G	Mahawalpolawella	—	Paddy field (encroachment by K. Kirihamy)	0	1	35	21
13H	Welawanata <i>alias</i> Walpolakele	B. Banda	Chena fit for paddy	2	0	4	21
13K	Do.	P. Sinni Etani	do.	2	0	6	21
13M	Walpolakele	—	Chena	0	1	34	21

Lot.	Name of Land.	Name of Applicant.	Description.	Extent.			Upset price per acre, Rs.
				A.	R.	P.	
Final village plan 108. Village—Pansalagawa in Kadawat korale.							
1c	Ilipattawewakele	W. Mudalihamy of Wiralmurippuwa	Low jungle fit for paddy	0	0	24	21
2c	Do.	do.	do.	1	3	21	21
Final village plan 280. Village—Ulukkulama in Nuwaragam korale.							
9A 14	Ulukkulamakele	U. V. Banda of Nochchiyagama	Jungle	9	0	0	26
9A 15	Pahalawela	—	Paddy field (encroachment by W. A. Mohotihamy)	0	1	6	22
9A 16	Do.	—	do.	0	1	28	22
9A 3J	Ulukkulamakele	P. Mudiyanse, <i>ex</i> Vidane	Jungle	2	0	28	24
12c	Do.	R. Malhamy	do.	2	0	17	23
12d	Do.	R. Punchirala	do.	4	0	1	24

Further particulars regarding these lands can be had from the Government Agent, North-Central Province, and the plans of them from the Surveyor-General.

Colonial Secretary's Office,
Colombo, January 15, 1924.

CECIL CLEMENTI,
Colonial Secretary.

LAND ACQUISITION NOTICES.

HAVING been duly directed by the Governor, with the advice of the Executive Council, acting under the provision of "The Land Acquisition Ordinance of 1876," section 6, to take order for the acquisition of the following land, required for a public purpose, namely, for a public latrine for the town of Ulapane and an approach road thereto, to wit:—

Lot.	Name of Land.	Description.	Name of Claimant.	Extent.		
				A.	R.	P.
Preliminary plan 7,536. Village—Within the Sanitary Board limits of Ulapane.						
1	Pasbagayakumburewatta	Native garden, contains 6 arecanut and 1 mango tree	M. O. Pedrick Appuhamy, P. Carolis Appuhamy, both of Ulapane and George Christi of Scotland (in dispute, C. R. case pending)	0	0	5

I hereby give public notice, as required by section 7, that the Government proposes to take possession of the land. All persons interested in the aforesaid land are hereby required to appear personally or by agent before me at the Kandy Kachcheri, on February 25, 1924, at 2 p.m., and to state the nature of their respective interests in the land, and the amount and particulars of their claims to compensation for such interests.

Kandy Kachcheri,
January 18, 1924.

W. L. KINDERSLEY,
Government Agent.

LAND RESUMPTION NOTICE.

WHEREAS the allotment of Crown land called Talwattemukalana, situated in the village Pallewatta in Kandapahala korale of Uda Dumbara division, in the District of Kandy, Central Province; bounded on the north by Crown land; south by land described in title plan No. 99,867, Crown land and a road; east by reservation along the Mahaweli-ganga; west by Crown land and a path; containing in extent exclusive of the road, Hasalaka-oya, and reservation on either side of it passing through the land, four hundred and fifty-two acres and ten perches (452 acres and 10 perches), and more particularly delineated in lease plan No. 713 dated the 24th day of October, 1906, authenticated by P. D. Warren, Esq., Surveyor-General, was by an indenture of lease dated and signed on the 14th and 18th days of October, 1907, leased to Cleather Fraser of Glenugie, Maskeliya, and Charles Alfred Grant of Pussella, Pussellawa:

And whereas the leasehold interest of the said Cleather Fraser and Charles Alfred Grant, the lessees under the said indenture of lease, was by deed No. 9,578, dated the 12th day of May, 1908, attested by F. J. de Saram, and by a Fiscal's conveyance No. 18,395, dated the 12th day of February, 1914, assigned to and in favour of Hew Kennedy of Fairlawn Group, Maskeliya:

And whereas the said Hew Kennedy, the assignee under the said indenture of lease, has made default in the payment of the rent stipulated in the said lease for the years 1920, 1921, 1922, and 1923:

And whereas the said land appears to have been abandoned by the said assignee since March, 1920:

And whereas the whereabouts of the said Hew Kennedy, the assignee above named, cannot be ascertained, nor any attorney or agent in Ceylon on his behalf found:

And whereas by notification dated the 5th day of October, 1923, published in *Government Gazette* No. 7,353 of October 5, 1923, it was notified to all whom it might concern that the Government Agent of the Central Province, in virtue of the powers in him vested by the said indenture of lease, and in consideration of the premises, would at the expiration of three months from the date thereof, declare the said lease forfeited to the Crown, and resume possession of the said land on behalf of the Crown, and the said assignee and all persons claiming any interest in the said lease were thereby informed that if they or any of them desired to show any reason to the contrary they should address themselves to the said Government Agent at the Kandy Kachcheri:

And whereas no such reason has been shown by any person; it is hereby finally declared that the said lease is forfeited to the Crown.

Kandy Kachcheri,
January 18, 1924.

W. L. KINDERSLEY,
Government Agent.