





٠

•

.



7,961 – THURSDAY, JANUARY 12,1933. \mathbb{N} o.

Published by Authority.

PART III.-LANDS.

Ξ,

-

•

•

.

(Separate paying is given to each Part in order that it may be filed separately.)

			PAGE	P.	AGE
Land Settlement Notices :			Ì	Land Sales by the Settlement Officer :—	
				Western Province	·
Preliminary Notices	••	• •		Central Province	
Final Orders	••	• •	10	Southern Province	
Land Sales by the Government	Agents :		~	Northern Province	
	0		-	Eastern Province	
Western Province	•	••		North-Western Province	14
Central Province	• •	••		North-Central Province	-
Southern Province	••	• •	11	Province of Uva	<u> </u>
Northern Province	••	• •	12	Province of Sabaragamuwa	15
Eastern Province	· ·			Land Acquisition Notices	18
North-Western Province				Notifications under Land Sale and Lease Regulations	
		••		Land Reservation Notices	
North-Central Province	••	• •		Land Development Notices	
Province of Uva	• • • •	••	·	Lands under Peasant Proprietor Scheme	.
Province of Sabaragamuwa	• •	••		Miscellaneous	

AT THE CEYLON GOVERNMENT PRESS, COLOMBO. PRINTED 9 - J. N. 26330-313 (12/32) • • C 1

FINAL **ORDERS.**

ORDINANCE, 1931. LAND SETTLEMENT

Settlement Order.

WHEREAS a notice under section 1 of the Waste Lands Ordinances of 1897 to 1903 was duly published in the Gazette No. 7,730 of August 30, 1929; and as otherwise required by the said section, in respect of the lands situated in Dodankumbura village, in the Divatilaka korale of the Uda Hewaheta division of the Nuwara Eliya District, in the Contral Province, and described as lots 1, 2, 3, 4, 5, 20, 21, and 24 in preliminary plan No. 8,288 (vide Notice No. 10,192):

And whereas all claims received in pursuance of the said notice have been duly dealt with in accordance with the provisions of the said Ordinance :

I, the undersigned, in pursuance of the powers conferred on me by section 32 (1) of the Land Settlement Ordinance, No. 20 of 1931, do hereby make order that the said lands be settled as specified in the schedule to this order.

Given at the Kachcheri, Nuwara Eliya, this 10th day of December, 1932.

W. J. L. ROGERSON, Assistant Government Agent.

SCHEDULE.

Sub-section of the Waste Lands

Remarks (shares, interests,

Land Register

10

<u>х '</u>х

Lot No.	div	Sub- visior ot N	nal		xtent. R. P	' T i	No. of tle Plan.	01 1	vaste La rdinance 897 to 1 nder wh settled.	es of 903 ich	On whom Settled.		enc F	res, intere umbrance Nos. of leference ises, &c.).	s,	Register Office at which registered.	T	Volum No.	e .	Folio No.
7				_						Ø)]	C1									
L	• •	·	••	0		6		• •	4(1)	ra . The	Grown		• •		••		• •		• •	
2	• •	<u> </u>	••	0	0 2	2	<u> </u>	••	4 (l⁄)		í do.		• •		• •		• •		••	_
3				23	$2 \ 3$	4			4(1)	•	$/do_{\odot}$	1.0	• •		• •		• •		••	<u> </u>
4	• •	<u> </u>	• •	1		8		••	4(1)	•	do.	11 F	• •	-		<u></u>	••		• •	<u> </u>
ຸ 5	••	_	••	0		2		• •	4(1)		/ do. 🖉 👘	`	• •	•	• •		• •		• •	
20	••	_	÷ -	0	$3 \ 3$	0		• •	4 (1)	••• *1	do. 1	, S P	•••	-			• •	<u> </u>	••	
21	• •		• •	0	0 ·	8		• •	4(1)	• •	do.	S.	S.	<u> </u>	• •		• •		• •	
24	••			0	0	3	L. P. 44 - 444	• •	4(1)	÷ •	√ do.⊖		••	— h	12	~>	• •	<u> </u>		
							L	ANJ	D SET	de la companya de la	NT ÖRDI ment Orde		193	31.	- Si	9				•

WHEREAS a settlement notice under section 4 of the Land Settlement Ordinance, 1931, was duly published in the Gazette No. 7,938 of August 5, 1932, and as otherwise required by the said section, in respect of the lands situated in Galwadukumbura village, in the Gampahasiya pattuwa of the Matale South division of the Matale District, in the Central Province, and described as lots 1, 2, 3, and 4 in preliminary plan No. 9,064 :

And whereas no claims have been received in pursuance of the said notice :

I, the undersigned, in pursuance of the powers conferred on me by section 5 (5) of the said Ordinance, do hereby make order that the said lands be settled as specified in the schedule to this order.

Given at the Kachcheri, Matale, this 21st day of November, 1932.

C. E. JONES, Assistant Government Agent.

SCHEBULE.

LotSub- divisional No.Waste Lands(shares, interests, encumbrances,Land RegisterNo.divisional Lot No.No. of Title Plan.Ordinance, No. 20 of 1931, under which settled.On whom settled.encumbrances, Nos. of at which registered.Register No. Nos. of registered.Volume For No. Nos. of registered.	No.
$1 \dots - \dots 0 0 4 \dots - \dots 5(1) \dots The Crown $	
$2 \dots - \dots 0 0 3 \dots - \dots 5 (1) \dots d0.$ $1 \dots - \dots - \dots - \dots - \dots - \dots$	·
$3 \dots - \dots 0 0 16 \dots - \dots 5(1) \dots do.$	
4 0 0 4 5(1) do. $(1 $	-

LAND SETTLEMENT ORDINANCE, 1931.

Settlement Order.

WHEREAS a settlement notice under section 4 of the Land Settlement Ordinance, 1931, was duly published in the Gazette No. 7,932 of June 24, 1932, and as otherwise required by the said section, in respect of the lands situated in Bamunussa, in the Kudagalboda korale of the Weudawili hatpattu of the Kurunegala District, in the North-Western Province, and described as lot 1 in preliminary plan No. 6,782 (vide Notice No. 120):

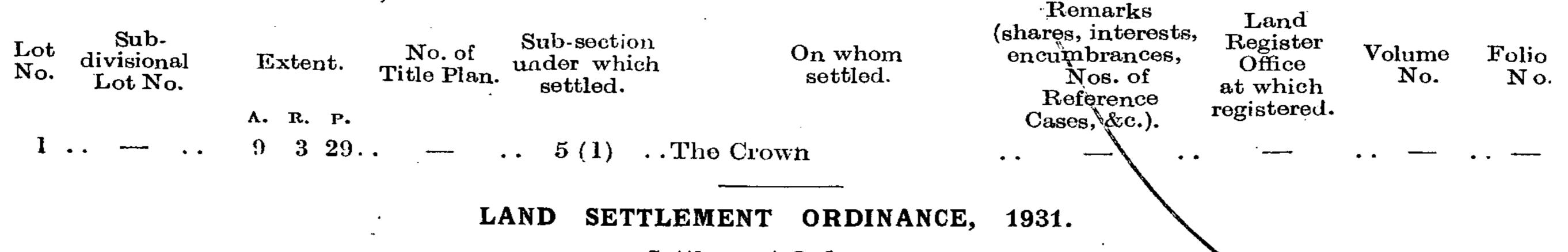
And whereas all claims received in pursuance of the said notice have been duly dealt with in accordance with the provisions of the said Ordinance :

I, the undersigned, in pursuance of the powers conferred on me by section 5 (5) of the said Ordinance, do hereby make order that the said lands be settled as specified in the schedule to this order.

Given at the Kachcheri, Kurunogala, this 4th day of November, 1932.

J. R. WALTERS, Government Agent.

SCHEDULE.



Settlement Order.

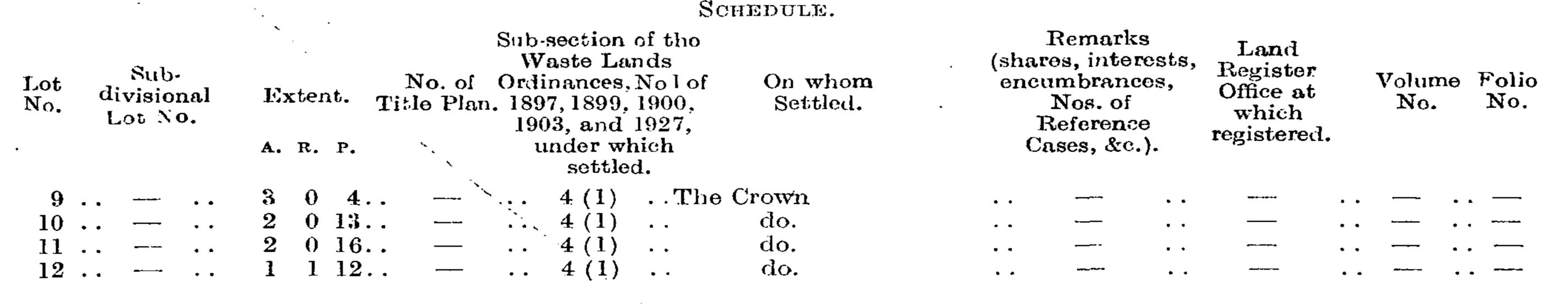
WHEREAS a notice under section 1 (1) of Waste Lands Ordinances, No. 1 of 1897, 1899, 1900, 1903, and 1927 was duly published in the Gazette No. 7,845 of April 17, 1931, and as otherwise required by the said section, in respect of the lands situated in the village Navatkadu, in Mel Akkaraipattu tetku of the Puttalam pattu division of the Puttalam District, in the North-Western Province, and described as lots 9, 10, 11, and 12 in preliminary plan No. 6,708 (vide Puttalam Notice No. 10,873):

And whereas all claims received in pursuance of the said notice have been duly dealt with in accordance with the provisions of the said Ordinance :

I, the undersigned, in pursuance of the powers conferred on me by section 32 (1) of the Land Settlement Ordinance, 1931, do hereby make order that the said lands be settled as specified in the schedule to this order.

Given at the Kachcheri, Puttalam, this 30th day of November, 1932.

E. RODRIGO, Acting Assistant Government Agent.



LAND SETTLÈMENT ORDINANCE, 1931.

Settlement Order.

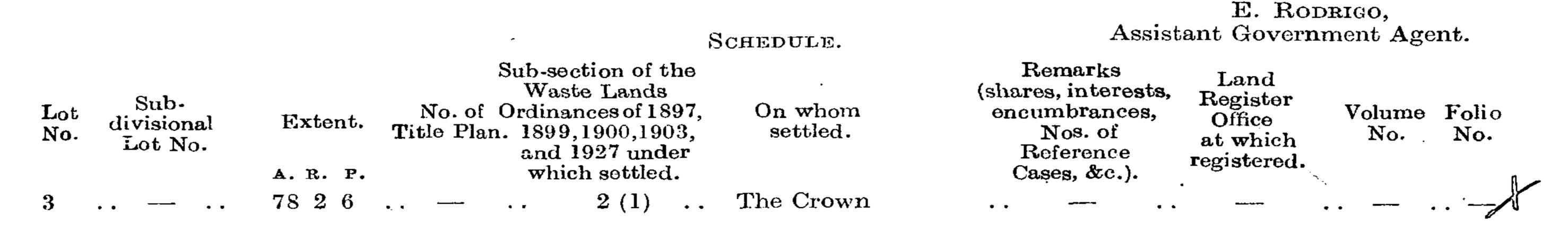
WHEREAS a settlement notice under section 1 of the Waste Lands Ordinances, 1897, 1899, 1900, 1903, and 1927 was duly published in the *Gazette* No. 7,799 of August 22, 1930, and as otherwise required by the said section, in respect of the land situated in the village of Kirimetiyana West, in Otara palata north of Pitigal korale south of the Chilaw District, in the North-Western Province, and described as lot 3 in preliminary plan No. 6,025 (vide W. L. O. Notice No. 10,667):

And whereas no claims have been received in pursuance of the said notice :

I, the undersigned, in pursuance of the powers conferred on me by section 32 (1) of the Land Settlement Ordinance, No. 20 of 1931, do hereby make order that the said land be settled as specified in the schedule to this order.

Given at the Kachcheri, Puttalam, this 14th day of November, 1932.

<u>्</u>रे



LAND SALES IN THE SOUTHERN PROVINCE.

THE Assistant Government Agent, Matara District, will on March 3, 1933, at 10 A.M., at his office in the Akuressa Resthouse, put up to auction, for sale, settlement, lease, allotment under the Peasant Proprietor System, or will otherwise dispose of, the under-mentioned portions of Crown land, in accordance with the regulations of Covernment regarding land sales. Forty allotments of land situated in the Weligam korale of the Matara District of the Southern Province.

			Final village plan No. 553. Village—Neraluwa.	E	\mathbf{xte}	mt.	Upset price
Lot.	Name of Land.		Name of Claimant. Description.	\mathbf{A}	. R	. P.J	per acre, Rs
119ĸ	Dolamullawatta	• •	Heirs of the late Mr. H. O. Rodrigo Rubber	0	0	31	26 0
120м	Dolamullewatta	• •	ob ob	0	0	24	260
119L	Dolamullemukalana		Mr. C. A. Ariyatangeloof Matara . do	ŏ	_	$\overline{29}$	260
	Muddakkarahenyaya Palleaudapanahena		D. D. Abeygunaratna of Malimboda Low jungle	, ŏ		26	160
2aj	Denipeelahena	• •	do. 200 . Cinnamon V.	0	1	8	310
15	Palleaudapanahena	• •	do. $do. do. do. do. do. do. do. do. do. do. $	0	0	11	310
15A	· Ďo.	• •	do. Kels a dd. dd. dd	0	0	10	310
12013	Pitathumbehena	• •	Heirs of the late Mr. H.O. Rodrigo Rubber	0	0	3	260
	•		of Panadure				- • •
120 N	Do.	• •	do do	0	0	7	260
120r	Do.	• •	do do	0	. 0.	• 3	260
			Final village plan No. 530. [Village-Maliduwa. A. A.				
lAG	Pallewatta	• •	H. D. A. Dahanayaka of Maliduwa Bare land 18 02	0	0	34	60
			Final village plan No. 532. Village-Ehalape.				
89в	Niyangamalehena	• •	Paragahadurago Hinniya of Ehalape Bare land	0	0	37	60
60J	Ihalawatta	• •	Ditto Odisa and others of ditto Garden containing	0	0	12	60
			jak, arecanut, and		_	•	

				in the second		breadfruit				•	
		Fi	nal village plar	1 No. 533. / Yi	ÍlageEı	ramudugoda.					
73 D	Kuruwimulleowita	••	Ranasin Hew mudugoda	vage Emanis	of Era-	Garden conta cinnamon	ining	0	0	13	110
140ав	Kendagahawatta	• •	Dolamullekan	kanange Odiris	s of ditto			0	0	15	110
			Final village p	olan No. 535.	Village-	-Lenama.		-	, Ĭ	10	- + V
210	Iahalamadangahadeniy	a	Hewakottage			-	• •	0	0	7	70
247	Ritiketiyehəna or Udawa	tta	Dolamullekan his wife, We	kanange Caro eramunige Set	lis and hina	Garden cont jak and mar	aining 190	1	0	18	60
			Final village	plan No. 542.	Village-		0				
17c	Galabodahena o	••	Don Pedrick Gunesekera	Dias Wickrer	naratno	Chena, new cle	aring	0	2	16	110
17D	_	- • .	do. do.	••	• •	do.		0	0	30	110
17вв	Do	•	do.	••	• •	do.	• •	Ō	0	30 -3	110
					e de						
					° J A						

		·		Final village plan No. 543.	Village-	Ganhela.				
	Lot.	Name of Land.		Name of Claims	<i>L</i>	Decemination		xte		Upset price per acre, Rs.
				Name of Claima		Description.				
	42 G	Wilapaulawatta	••	Dalawelle Hewage Uparis.c	of Ganhela	Garden containing coconuts	; 0	2	11	70
	42 н	Wilapallehakumbura		Kankanige John of ditto		Paddy field	0	0	27	70
	4 2j	Do.		do		do	. 0	0	14	70
	151J	Hiriwetagawadeniyeoka	nela	Kankanige Hendirisa of di	itto	Owita .	. 0	0	8	70
	142G	Raanadoleatmaga		Ditto Jayan of ditto		Paddy field	0	0	9	70
	105 J	Yahalemulledeniyewatta	9	Final village plan No. 546. Hikgqda Ranawaka Achchi		-Kilittuwa. Garden containing	r ()	Ο	10	110
	10.00	Lanalon unouoni yowatta	tt • •	Appulof Kilittuwa	ige naoun	jak, breadfruit	•	U	10	110
				Approve Kinteres		coconut, and areca	,			
						nut				
);	109a	Jambugahadeniyahena		Hewa Kottage Nandoris of	Tramudu.		0	Ţ	39	110
/	100M	ounouganationiyanona	••	goda		uo	v	-		
					TT '11				•	
	1-1			Final village plan No. 551.		-Bopitiya.	. 0	, v	זצ	70
	1E1	Egodawatta	••	Wewala Hewage Andris of	i Bopitiya	-	g 0	U	15	.70
						coconut				
				Final village plan No. 181.	∖ V illage	-Iluppella.				
	123в	Kaluwagahahena	••	Mr. D. Wanigasekera of He	negama	Citronella .	. 1	' 0	13	13 0 .
				Final village plan No. 556	. Village-	-Balanota.				
	10a	Koratuwehenedeniya		S. M. P. D. D. de Silva and	A. G.W.	Rubber .	· • 0	0	6	90
	•			Godavitane, both of Ih	41		_		_	
				duwa		•				
			CT.	reliminary plan No. 11,515.	Villago-	-Akurugoda.				
	4	Mawideniyawattehena			v mage	Reservation for car	5 0	0	11	*
	Ŧ	mawiuemyawauuunda	••		• •		<i>.</i> 0	U	1.4	
	5	Paranawattehena				Reservation for road	0	0	וו	*
	6	Do.	• •		• •	. "		Ŏ		*
	Q Q	Mawideniyawatta	••		• .•	do	0	0		*
	10	Do.	• •		••	do	0	0 2		*
	11	Walakulugewatta	• •		••	do	0 0	0		*
	12	Paranawattehena	••	<u> </u>	••	do	Ŏ	0 2		*
	14	. an anna w anna marta	•••		••		. 0	0 2	4.9 -	
	0	ግ ብ የ	1:	'inal village plan No. 537.	Village—P	eddapitiya.	<u> </u>		~ =	.1.
	_	Minuwanwila	• •	• • • • • • • • • • • • • • • • • • •	••	Paddy field	0,		27	T
	3AX	Do.	••		••	do	0	0	7	—_Ţ
	3AY	Do.			• •	do	\mathcal{N}	1	U	Ť
		* Not for sale.			†To b	e admitted private.				
		Further particulars rega	rding	these lots can be obtained	ed from th	ie Assistant Governn	ient 4	1 ores	ht.	Matara, and
	their \mathbf{p}	lans from the Surveyor-G	enera	al.				~0~1		
	P'	,		-						
		Land Commissioner's Offi	ce.				\mathbf{C}	\mathbf{V}_{-}	BRA	YNE,
		Colombo, January 5, 19	,	•						nissioner. X
	A									
	2									

Hambantota No. 78.—The Assistant Government Agent, Hambantota, will on Tuesday, March 7, 1933, at 10 A.M. at his office in the Hambantota Kachcheri, put up to auction, for sale or settlement, or will otherwise dispose of, the under-mentioned portions of Crown land, in accordance with the regulations of Government regarding land sales. Two allotments of land situated in the East Giruwa pattu of the Hambantota District of the Southern Province.

Lot.Name of Land.Final village plan No. 460.Willage --Minietiliya.Extent.Upset priceLot.Name of Land.Name of Claimant.Description.A. R. P. per acre, Rs.13u AccaradolaheyayekiulkellaEncroachment by Mi. C. A. Wickrama- Paddy field0028100Suriya Hooter, TangaliaSuriya Hooter, TangaliaDifference100100

sold to the encroacher on November 29, 1980. It was, however, found later that the actual encroachment was only on a portion of the lots and that the alienation of the remaining portions would adversely affect dealings with adjoining blocks of Crown land. The sale was therefore cancelled and the two lots which have since been resurveyed are now advertised for sale to the encroacher.

2. These two lots are under the Walawe Right Bank Inrigation Scheme. The whole or any irrigable portion of them will be liable to payment of an irrigation rate in perpetuity of Rs. 4 per acre per annum revisable by Covernment at any time.

3. Further information regarding these lots can be obtained from the Assistant Government Agent, Hambantota and plans of them from the Surveyor-General.

Land Commissioner's Office, Colombo, January 11, 1933.

C. V. BRAYNE, A

LAND SALES IN THE NORTHERN PROVINCE.

Jaffna No. 48.—The Government Agent, Northern Province, will on Saturday, March 4, 1933, at 9 A.M., at the Village Tribunal in Delft, put up to auction, for sale or settlement, or will otherwise dispose of, the under-mentioned portions of Crown land, in accordance with the regulations of Government regarding land sales. Thirty-four allotments of land situated in the Delft division of the Jaffna District of the Northern Province.

Preliminary plan No. 3,180. Village-Delft West. Claimant—Nil. Extent. Upset price Name of Applicant 0 Description. Lot. Name of Land. A. R. P. per acre, Rs. A. Velupillai and A. Supra-Low jungle 3 37 3 Ayiraveli 4 $\mathbf{20}$ • • maniam Village—Delft West. Claimant—Nil. Preliminary plan No. 8,182. Waste land (reservation along sea coast) **2** 19 Pallam • • R. Aiyathurai and 2 others Waste land 1 22 $\mathbf{25}$ 2 Do. . . • • . . Claimants-Crown and S. Vayravan. Waste land contains a well 0 26 0 25Kerinaddy 3 . . $\sim V^{\otimes}$

_	· · · · · · · · · · · · · · · · · · ·			······································						
			Claimants	s—Crown,	R. Subramaniam and M. Sadaya	ur.				Upset price
Lo	t. Name of Lar	d	Name of A	pplicant.	Description.	•				per acre, Rs.
4	Kolle	• •	. 	••	Waste land with 1 old palmyra	tree	0	1	10	25
5	Kolle	• •	Claim 		wn and Kandan Murugan. Waste land contains 1 old palm 10 years old	yra tree	0	0	14	25
6	Kolle		Claimants-		nd Velasipillai, wife of N. Karthi Waste land contains 2 wells, 1 myra tree and 1 palmyra years old	old pal-	0	1	15	25 h
7				• •	laimant—Nil. Wasteland (reservation along ca		0	0	25	<u> </u>
2		<i>N</i>	y plan No. 8	••	lage—Delft South-east. Claima Waste land (reservation for roa	d)	0	0	11	*
5	Kadduramansally	• •	Claimants-		nd R. Joseph of Delft South-east Waste land contains 2 palmy 20 years old		0	0	35	$\cdot 20$
1	Veddai		eliminary pl mpari Rama	-	75. Village—Delft West. Clair Waste land contains 5 palmy 3 to 10 years old		1. 3.	0	1	20
2	Do.	••		• •	Waste land (reservation along Committee road)	Village	0	1	1	*
1	Kadalitomba	. Vaitia	nather Aiy Ramalinga	ampillai	Village—Delft West. Claimant- Waste land contains a wéll	Nil. 	0	0	7	3 0†
	Do.	•	do.		Tobacco garden		0	0	16	30†
	Preliminary plan No.	-		2 11	ast. Claimants—Crown and K.		am	and	lV.	Sanmugam,
1	Therianvalvu	both		uth-eàșt, a	nd S. Saverimuttu of Delft North Waste land contains 4 palmy over 30 years, 1 palmyra p years, and 3 margosa trees 1 and 2 huts	1-east. ra trees lant 10	0	3	1	20
2	Clai Neykulam .		n Sinnavan		Swaminathan and others of Del Waste land contains 1 palmyra t 40 years and 2 huts		ast. 0	i	39	2 0
` 3			n Sinnavan	•	of K. Sinnathamby of Delft Sou Waste land contains 4 palmy over 40 years, 1 margosa years old and 1 hut	a trees -	0	1	3	2 0
	Preliminary plan	No. A 11.	Village]	Delft West			Ka	dira	vel	
1	Kattalampiddi .	•		۴ ج	Coconut garden 3 years old con palmyra trees 20 years old, 6 palmyra trees 5 to 10 years old and 2 cadjan huts Claimant Nil.	young	0	2	33	20†
2	Kattalampiddi .	. P. Ka	diravelu	* *	Waste land contains 1 palmy over 20 years old	ra tree	0	3 3	31	2 0
6	17 - 1 - 1	\mathbf{Cla}	imant-Cro	wn (encroa	chment by Sinnan Kandiah).	•	0	0	6	, 00
3 4	Do	•		 Clair	Tobacco garden Waste land being prepared for t cultivation nantNil.	obacco	0 0	0 0		20 20
$5 \\ 6$	Kattalampiddi . Pulavu .	· · A. Vel	upillai	• •	Waste land (reservation for pat Waste land contains 1 palmy over 30 years old and 3 you myra trees 6 years old	ra tree		0 2 2		* 30
	-	Pre	eliminary pla	an No. A	0. Village-Delft West. Clain	nant—Nil.			-	• •
1	Vembodivelli .	•		• •	Waste land (reservation for patl		0	0 2	-	*
2	Do	Prelir			Waste land VillageDelft West. Claimar	`	_	3 3		20
1	–		-		Waste land					20
1	Sampuvankudal .	. Vaithy	v Aiyen and	others	Delft Centre. Claimants—The V Palmyra garden and huts		1	Ô 2	21	300
1	Preliminary plan N Siluvililmanal	o. A 14. . Mariai	v mage—D€ , widow of T	hommai	Claimants—Salomai, widow of Waste land	Antho Va	~ '	–		
$\overset{\scriptscriptstyle 1}{2}$	Do.		do.	. . .	Ditto with 3 coconut plants 1 ye	ear old	Ò	03 0	8	40 40
3	Do	•	do.	• •	Palmyra garden 25 years old		0 0	сi	8	4 0 ′
4	Thangalvalavu <i>ali</i> a	\$	C		Savunam, wife of Manuel. Waste land, 1 palmyra 30 years	old.	0	12	21	20

4 Thangalvalavu *alias* — . Waste land, I palmyra 30 years old. 0 1 21 20Vendavalavu

Preliminary plan No. 8,178. Village-Deeft West. Name of Purchaser-N. Kuddippillai and others. Waste land containing palmyras 5-40 Pulam 1 • .• • • 3 2420‡ 0years old Preliminary plan No. 8,185. Village—Delft West. Claimants—S. Ambalavar and another. .. Owita Neluvinai 1 . . 0 720‡ Preliminary plan No. 8,225. Village-Delft Centre. Claimant-K. S. Kumaraswamy. * • Waste land Kilakkakalaiady 1 0 2 20 50‡a. • • • • <. · * These lots are not for sale. † These lots will be settled on the claimants.

These lots are readvertised for sale as the previous purchasers have failed to complete the purchase.

Further particulars regarding these lands may be obtained from the Government Agent, Northern Province. and plans of them from the Surveyor-Geneaal.

60 0

Land Commissioner's Office, Colombo, January 6, 1933.

C. V. BRAYNE, Land Commissioner.

Jun

Mannar No. 52.—The Assistant Government Agent, Mannar, will on Tuesday, February 28, 1933, at 10 A.M., at his office in his tent at Panankamam, put up to auction, for sale or settlement, or will otherwise dispose of, the undermentioned portions of Crown land, in accordance with the regulations of Government regarding land sales. Two allotments of land situated in the Mantai division of the Mannar District of the Northern Province.

Preliminary plan No. 6,897. Village—Panankamam. Claimant—Crown.

\mathbf{Lot}	. Name of La	ınd.	Name of Applicar	nt.		Description	.•	A. R. P. pe	· · ·
$2 \\ 3$	Pulakadu Do.	••	S. M. Gnanasekarampillai do.	••	••	Low jungle do.		$\begin{array}{cccccccccccccccccccccccccccccccccccc$	20 20

Further particulars regarding these lands can be had from the Assistant Government Agent, Mannar, and the plans of them from the Surveyor-General.

Land Commissioner's Office, Colombo, January 6, 1933.

C. V. BRAYNE, Land Commissioner.

Mannar No. 53.—The Assistant Government Agent, Mannar, will on Monday, March 6, 1933, at 10 A. M., at his Iffice in the Murungan Resthouse, put up to auction, for sale or settlement, or will otherwise dispose of, the undermentioned portions of Crown land, in accordance with the regulations of Government regarding land sales. Four allotments of land situated in Nanaddan East in the Musali division of the Mannar District of the Northern Province. 30

Preliminary plan No. 8,267. Village—Tampanaikkulam in Nanaddan East. Claimant—Crown.

Upset price Extent. Name of Land. A. R. P. per acre, Rs. Name of Applicant. Description. Lot. 3.38 Panadaikkadu High jungle (reservation along 0 • • Yodi-ela bund), Jungle partly cleared on permit ... Do. $\mathbf{20}$ Seerangkam Perumal 3 27 $\mathbf{2}$ • • 3 Jungle partly curtivated in paddy 20Do. Thirimoorthy Ponniah ... 0 38 $\mathbf{5}$ 50† : Tampanaikkula thukamam Paddy field (encroachment by 1 15 **4** Anthony Savarimuttu and others) + For settlement at half improved value. * Not for sale. Further particulars regarding these fonds can be had from the Assistant Government Agent, Mannar, and their plans from the Surveyor-General. ÷\$ Land Commissioner's Office, C. V. BRAYNE, Colombo, January 6, 1933. Land Commissioner Mannar No. 54—The Assistant Government Agent Mannar, will on Tuesday, March 7, 1933, at 10 A.M., at his officei n Uyilankulam Circuit Bungalow, put up to zauction, for sale or settlement, or will otherwise dispose of, the undermentioned portions of Crown land, in accordance with the regulations of Government regarding land sales. Eight allotments of land situated in the Mantai North division of the Mannar District of the Northern Province. Advance extract 3 of block survey preliminary plan No. 5. Village-Palaikkuli. Claimant—Crown. Extent. Upset price Name of Land. Name of Applicant. Lot. Description. A. R. P. per acre, Rs. Kaddaikadu Garden 7 years old (encroachment by 410* 0 0 12 4 . .

				P. Soosalpillai	Ū	v	*			
5	Palaikkulikani <i>alias</i> Kaddaikadu	<u>-</u>		-Low jungle (held on temporary permit by V. Vinasitamby	0	0	23	41 0		
5а	Do		تري المريح	Low jungle (held on temporary permit by the Catholic Mission at Adampan	0	0	37⊅	41 0		
5в	Do	•		Low jungle suitable for a boutique site	0	0	20	410		
5c	Do		• •	ູ່ ໄອ້	0	0		4]0		
5D	. Д э	-	• •	Low jungle (held on temporary permit by Mariai, widow of Manaval	0	0	20	410		
1	Venkani <i>alias</i> Ala- wakkaiadipiddi		±	313. Village—Karunkandal. Waste land and low jungle	0	3	22	35		
	wareautheren	Preliminary	plan No. 8.	310. VillageKarunkandal.						
1	Venkani		L	Waste land contains a temporary school (encroachment by the Lord Bishop of Jaffna)	0	1	33	35		
		* T o	be settled at	t half improved value.						
plan	Further particulars regarding these lands can be had from the Assistant Government Agent, Mannar, and their plans from the Surveyor-General. \checkmark									

Land Commissioner's Office, Colombo, January 6, 1933,

C. V. BRAYNE, Land Commissioner.

SETTLEMENT BY THE SALES OFFICER. LAND

NORTH-WESTERN PROVINCE.

No. 10,432, S. O. The Land Settlement Officer will on Thursday, March 2, 1933, at 9 A.M., at Kanogama Circuit Bungalow, put up to auchion, for sale or settlement, or will otherwise dispose of, the under-mentioned portions of Crown land, in accordance with the regulations of Government regarding land sales. Two allotments of land situated in the Angomu korale of Dewameli latpattu division of the Kurnhegala District of the North-Western Province.

Brock/survey preliminary plan No. 2,425—Weliwehora. Extent Name of Applicant or Claimant. Name of Land. Description. A. R. P. Lot. Frowk and Ranmotta Durayalage Dinga Nagulwalagawahena Garden 0 14 35... Crown and Kiriyalage Horatala do. 0 . . Do. -7 35AUpset price up to Rs. 100 per acre. Further information regarding these lands can be obtained from the Land Settlement Officer, and plans of them from the Surveyor-General.

Land Commissioner's Office, Colombo, December 22, 1932.

19

C. V. BRAYNE, Land Commissioner.

No. 10,437, S. O.—The Land Settlement Officer will on Thursday, March 2, 1933, at 9 A.M., at Kanogama Circuit Bungalow, put up to auction, for sale or settlement, or will otherwise dispose of, the under-mentioned portions of Crown land, in accordance with the regulations of Government regarding land sales. Five allotments of land situated in the Angomu korale of Dewamedi hatpattu division of the Kurunegala District of the North-Western Province.

Block survey preliminary plan No. 2,329.—Ihala Dematawa.										
Lot. Name of Land.	Name of Applicant or Claimant. Description.	A. R. P.								
1 Pokunehenawatta	Crown and (1) Hitihamy Mudiyanselage Punchi Banda, (2) Garden ditto Anagihamy	0 2 30								
26 Tunmaimehena, Welan- gollewattehena	do Chena .	4 0 25								
330 Wilandagahahaulahena, Dumbuluwakadahena	Crown and (1) Edirisinghe Mudiyanselage Mudalihami of Co Kirindawa in Yatikaha korale south, (2) ditto Randohamy of Ihala Dematawa	2 3 22								
520 Pitiyehena, Kudalugaha- mulahena	Crown and (1) Jayasinghe Mudiyanselage Banda, (2) ditto do Appuhamy, (3) ditto Kiri Menika	2 3 34								
52s Welangollewewapaula watta	Crown and Hitihamy Mudiyanselage Ranhamy Garden	0 3 33								
Upset price up to Rs. W ment Officer, and plans of ther	0 per acre. Further information regarding these lands can be obtained from the La	nd Settle-								

ment Officer, and plans of them, from the Surveyor-General.

Land Commissioner's Office, Colombo, December 22, 1932,

C. V. BRAYNE, ' Land Commissioner.

No. 10,438, S. O.—The Land Settlement Officer will on Thursday, March 2, 1933, at 9 A.M., at Kanogama Circuit Bungalow, put up to auction, for sale of settlement, or will otherwise dispose of, the under-mentioned portions of Crown land, in accordance with the regulations of Government regarding land sales. An allotment of land situated in the Angomu korale of Dewamedi hatpattu division of the Kurunegala District of the North-Western Province..

Elock survey preliminary plan No. 2,434.—Kirimetiyawa. Lot. Name of Land. Name of Applicant or Claimant. Description. A. R. P 30 Godawewawatta ... Heirs of Ratnavake Mudiyanselage Guruhamy of Nakkawatta... Garden ... 034

30 Godawewawatta ... Heirs of Ratnàyake Mudiyanselage Guruhamy of Nakkawatta... Garden ... 0 3 4 Upset price up to Rs. 100 per acre. Further information regarding this land can be obtained from the Land Settlement Officer, and plan of it from the Surveyor-General.

Land Commissioner's Office, Colombo, December 22, 1932. C. V. BRAYNE, Land Commissioner.

No. 10,447, S. O.—The Land Settlement Officer will on Thursday, March 2, 1933, at 9 A.M., at Kanogama Circuit Bungalow, put up to auction, for sale or settlement, or will otherwise dispose of, the under-mentioned portions of Crown land, in accordance with the regulations of Government regarding land sales. An allotment of land situated in the Angomu korale of Dewamedi hatpattu division of the Kurunegala District of the North-Western Province.

Lot.Name of Land.Block survey preliminary plan No. 2,440.—Kanoyaya.Extent.25ADangahamulahena...Crown and Jayasundera Mudiyanselage Manelhami...Description.A. R. P.25ADangahamulahena...Crown and Jayasundera Mudiyanselage Manelhami...Chena...103Upset price up to Rs. 100 per acreFurther information regarding this land can be obtained from the LandSettlement Officer, and plan of it from the Surveyor-General.............

Land Commissioner's Office, Colombo, January 5, 1933.

C. V. BRAYNE, Land Commissioner.

PROVINCE OF SABARAGAMUWA.

No. 10,433, S. O.—The Land Settlement Officer will on Friday, February 24, 1933, at 9 A.M., at Olugantota Circuit Bungalow, put up to auction, for sale or settlement, or will otherwise dispose of, the under-mentioned portions of Crown land, in accordance with the regulations of Governmentregarding land sales. An allotment of land situated in the Uduwaggam pattu of Kadawata korale division of the Ratnapura District of the Province of Sabaragamuwa.

· · · · · · · ·	Block survey preliminary plan No. 462.—Amuwatugo	N N
Lot. Name of Land.	Name of Applicant or Claimant.	Description. A. R. P.
22 Koswatta	Suduhakuruge Baba	\Tea 0 1 15
	100 per acre. Further information regarding this la it from the Surveyor-General.	nd can be obtained from the Land
Land Commissioner's Offic	3 e .	C. V. BRANNE
Colombo, December 22,	•	C. V. BRAYNE, Land Commissioner.
· · · · · · · · · · · · · · · · · · ·		Pana Commissioner.
No. 10.434. S. OThe I	Land Settlement Officer will on Friday, February 24, 19	933. at 9 AM at Olugantata Circuit
Bungalow, put up to auction, f	for sale or settlement, or will otherwise dispose of, the	under-mentioned portices of Crown
land, in accordance with the r	egulations of Government regarding land sales. Sever	allotments of land situated in the
Uduwaggam nattu of Kadawat	ta korale division of the Ratnapura District of the Prov	vince of Sabaragemetric
e aan gewood of Lindon of	a morale division of the morapula District of the 1100	vince of Dabatagementa.
•	Block survey preliminary plan No. 442.—Amupitiya	a. Extent.
Lot. Name of Land.	Name of Applicant or Claimant.	Description A. R. P.
2 Galpadihinna .	. Rye Estate Co.	
		\cdots Tea $\cdots 0 0 12$

0					•• //	U	U J	12	
ð	Nawalahinnewatta	Crown, encroachment by (1) Ch	ielliah Pulle, (2) Kalimuttu,	`do.	N N	х О —	11	7	
	•	(3) Villawanam Awalda Taia	amma	Ň	- •	Ň	L T		
12	Huniyanwalahena, Nawala-	(1) Chelliah Pulle of Amupitiy	9 (9) Tonnalsoon Mardina	m \	-				
.1. 🚄	e e e e e e e e e e e e e e e e e e e	(1) Onoman I une or Annuprury	a, (2) remakuon muniyan.	Teasand rub	ter		13	31	
	hinnewatta	selage Kan Banda of Katma	lawinna .	N		X -	. – –		
22	Nawalahinnewatta	Crown, encroachment by (1) Ch	elliah Pulle (2) Kalimuttu	man \		γ _γ	K.		
		(3) Villawanam Awalda Tai	$a_{n} = a_{n} + a_{n$	теа	• •	0	Ŕ	7	
40		Deles I in The Marcia 181					N/		
4 0	Hettiralagewatta Hettiya-	Ratmalawinna Estates Co.	•••	do.		Δ		0	
	wattehena			uo.	••	v	y v	L U	
42	Colombagearawegodawatta	(1) The Superintendent of Ra	atmolosimo The C	_			,	\mathbb{N}	
T4	Oolombugeara	$(1) \square \square$	aunaiawinna Estates Co.,	do.	• •	2	0	X	
		(2) Chellaiya Pulle, (3) heirs	s of the late Mr. A. H. E.						
		Molamure							
4 4	Do.	(1) Chelliah Pulle, (2) heirs of the	alata Mar A SE TA BE I	_					
тт		(1) 020110112 and, (2) 110113 01 0110	ale Mr. A. H. E. Molamure	do		1	2	3 \	
	Upset price up to Rs. 100	per acre. Further information	recarding thous lands	1	с Т	·	J ፈ⊾	~	
Sott	lomont Officer and plans of th	nem from the Surveyor-General.	r rogarang mese lanas can	be obtained	rom 1	™ 811C	i m	e	
0000	lemento Onicor, una prano or o	ion no suiveyor-General.	· •						
2	Land Commissioner's Office,		0_0						
	Land Commissioner's Onice,		6	\mathbf{C} . \mathbf{V}	BRAY	NE,			
	Colombo, December 22, 193	32.	*	Land Co	mmiss	sione	er.		
			۲·						

No. 10,435, S. O.—The Land Settlement Officer will on Friday, March 3, 1933, at 9 A.M., at Olugantota Circuit Bungalow, put up to auction, for sale or settlement, or will otherwise dispose of, the under-mentioned portions of Crown land, in accordance with the regulations of Government regarding land sales. Three allotments of land situated in the Uduwaggam pattu of Kadawata korale division of the Ratnapura District of the Province of Sabaragamuwa.

	\mathbf{X}	В	Block survey prelimina	ary plar	n No. 522Kirapatdeniya	L.			\mathbf{E}	xtent	t.
$\mathbf{Lot.}$	Name of Land.		Name of A	pplicar	nt or Claimant.		Description	•	А.	R.]	Р.
11 H	lirikumbureowitawatta		Manuel Perera		• •		Garden	• •	0	0 2	; 0
12 H	lirikumburewatta		D. Peter Andiradi		•, •	••	do.	• •	0	1	7
13	Do.	••`	D. Peter Andiradi o	f Koche	ehikade, Negombo	• •	Tea	• •	0	2 2	8
	Upset price up to Rs. 100) per	acre. Further inform	nation r	egarding these lands can be	obta	ined from t	he La	and S	§ettl€	э-

ment Officer, and plans of them from the Surveyor General.

Land Commissioner's Office, Colombo, December 22, 1932.

16

•

C. V. BRAYNE, Land Commissioner.

No. 10,436, S. O. The Land Settlement Officer will on Friday, March 3, 1933, at 9 A.M., af Olugantota Circuit Bungalow, put up to auction, for sale or settlement, or will otherwise dispose of, the under-mentioned portion of Crown land, in accordance with the regulations of Government regarding land sales. An allotment of land situated in the Uduwaggam pattu of Kadawata korale division of the Ratnapura District of the Province of Sabaragamuwa.

	В	ock survey preliminary plan No. 555.—Welikumburewela.	Extent.
Lot	Name of Land.	Name of Applicant or Claimant.	tion. A. R. P.
8	Welikumburewelewatta	M. Kiriappuhami, Arachchi of Dangaswala " Garde	n024
	Upset price up to Rs. 100	penacre. Further information regarding this land can be obtained from	n the I and Settle-
mer	nt Officer, and plan of it fro	n the Surveyor-General.	
	Land Commissioner's Offic	o, C	. V. BRAYNE,

Colombo, December 22, 1932.

Land Commissioner.

No. 10,439, S. O.-The Land Settlement Officer will on Friday, March 3, 1933, at 9 A.M., at Lassakanda Camp' put up to auction, for sale or settlement, or will otherwise dispose of, the under-mentioned portions of Crown land, in accordance with the regulations of Government regarding land sales. Twenty-one allotments of land situated in the Uda pattu north of Kuruwiti korale division of the Ratnapura District of the Province of Sabaragamuwa.

	• •	Bloc	k survey preliminar						$\mathbf{E}_{\mathbf{Z}}$	xten	t.
Lot.	Name of Land.		• Name o	f Applicant or	Claimant.		Descript	ion.	$\mathbf{A}^{\mathbf{A}}$.	R. J	P.
4	Mahawatta		(1) Balangoda Moh Siriwardane and	andirama'lage J others	Tayawardane, (2)	ditto	Garden		0	12	25
7	Nalelagawawatta	• •	Patirannahelage M			gaboda	do.	••	0	2 3	38
			Vidana age Moho								
11	Mahawatta		(1) Balangoda Moh	andiramalage	Jayawardane, (2) Din-	do.	••	1	$1 \ 2$	25
			giri Mahatmaya,	(3) Siriwardan	ehami						
12	Do.		do.	••		•	. do.	• •	0	0 1	1
13	Nugegawawatta		do.	••			. do.	• •	1	13	30 -
28	Eladurawatta	••	Tambayalaga Peter lage Mudalihami			Vidane	- do.	••	1 .	0 2	2 0
31	Galaudakosgahagawawatta		Tambayalage Peta lage Mudalihami	raya, disputed		Vidane	e- do.	• •	0	2 3	}3
54	Madatizzagazzahonozzatta		(1) Detiremetal		(0) Commelsed	Widene	do		A	1 9) <i>G</i>

54	Madatiyagawahenewatta	••	(1) Patirannahélage Mudiyanse, (2) Gangaboda Vidane-	do.	••	4	1	26
			lage Mudalihami, (3) P. Serahami disputed by Bulu-				·	
			gahapitiya Vidanelage Siddappu and others			_		
57	Dehiambewatta	••	(1) Patirannahelage Sarahami, (2) ditto Siriwardanahami,	do.	• • •	0	0	35_{\cdot}
	-		(3) Gangaboda Vidanalage Mohottihami, (4) ditto Appu-					
			hami, (5) ditto Mudiyanse, (6) ditto Mudalihami, (7)					
			Dingiri Mahatmaya, (8) H. A. V. Ukku Banda, (9) Tala-					
			gaha-arachchilaye Dingiri Mahatmaya, disputed by Bulu-	·				
			gahapitiya Vidanalage\Siddappu and others	_				
58	Kusalhamigewatta	• •	(1) Patirannehalage Siriwardanehami, (2) ditto Serahami	do.	• •	0		8
66	Dehiambewatta	• •	Wedaralalage Punchi Mahatmaya and others, disputed by	do.	••	2	1	35
			Gangaboda Vidanalage Kiri Menike and others	_				_
72	Galgodewatta	••	Patirannehelage Appuhami	do.	••	0	1	24
8 3	Koramillegawawatta	••	(1) Naketkiyanalage Aunerisa, (2) Adonisa, (3) Davitha	do,	••	0	3	13
			and others, disputed by Gangaboda Vidanalage Mohotti-					
•			hami and others	_				_
95	Weddadolagawawatta		(1) Hapuarachchi Vidanelaye Dingiri Mahatmaya, (2)	do.	• •	0	1	23
_			Gangaboda Vidanelaye Mudiyanse	_		_	_	
96		alias	Neketkiyanalage Adonisa, disputed by Gangaboda Vidane-	do.	••	0	1	13
	Koramillegawawatta		lage Mudiyanse and others			_	-	
105	Galaudadelgahagawawatta		Talagaha-arachchilage Punchi Mahatmaya	do.	• •	0		14
110	Galaudadelgahagawahenew	vatta		Rubb	\mathbf{er}	3	1	7
	3		Dingiri Mahatmaya, (3) Appuhami, (4) Mudiyanse, (5)					
	A		Mudalihami, (6) Mohottihami \	~ -		-	_	
111	Do.	••	Talagaha arachchilage Serahami	Garde		2		0
120	Kiriwanakatiyewatta	· • •	Gangaboda Vidanelage Punchi Mahatmaya	do	• • •	1		0
122	Kiriwanaketiyehenewatta	• •	Ditto Wastuhami and others	do	• • •	1		14
135	Peramandiyewatta	• •	Gangaboda Vidanelage Rattaranhami	do	• • •	0	1	22

Upset price up to Rs. 100 per acre. Further information regarding \these lands can be obtained from the Land8 Settlement Officer, and plans of them from the Surveyor-General.

Land Commissioner's Office, Colombo, December 22, 1932.

•

C. V. BRAYNE, Land Commissioner.

No. 10,440 S. O.-The Land Settlement Officer will on Saturday, March 4, 1933, at 9 A.M., at Lassakanda Camp, put up to auction, for sale or settlement, or will otherwise dispose of the under-mentioned portions of Crown land, in accordance with the regulations of Government regarding land sales. Ten allotments of land situated in the Uda pattu north of Kuruwiti korale division of the Ratnapura District of the Province of Sabaragamuwa.

Lot.	Name of Land.	Bloc	k survey preliminary Name of Ap	plan <mark>No. 39</mark> plicant or C	2.—Gangaboda. Iaimant.		Ι	Description.		xten R.	
$\frac{140}{151}$	Kosgahagawawatta Galapallewatta Bililenagawawatta Pahalagedaragawaowitewatt	•••	Gangaboda Vidanelag (1) Ditto Mudaliham Ditto Mudalihami Ditto Appuhami	ge Punchi M i, (2) ditto . 	ahatmaya Appuhami 	•	• •	Garden do do do .	_	$2 \\ 2 \\ 2 \\ 1$	_

Lot.	Name of Land.		Name of Applicant or Claimant.	, De	scription.		xte	
100.	TAULIO OL LIGHTU.		round of approand of Orannand.		scription.	A.	Iv.	Ρ.
174	Bomaluweowitewatta	••	Patirannehalage Mangilihami	• •	Garden	0]	11
175	Do.	••	Vedaralalage Appuhami, disputed by Patirannel Mangilihami and others	ıalage	do	1	1	39
183	Udahawattealutwatta	• •	Gangaboda Vidanalage Mudiyanse	• •	do	0	3	6
185	Udahawattealutwatta	• -	Ditto Mudiyanse and others	• •	do	θ	0	29
187	Dematagahahenealutwatta		Ditto Mudiyanse	• •	do	0	0	29
206	Indola-elamodarahenawatta		(1) Ditto Mohottihami, (2) ditto Appuhami, (3)	ditto	do	2	2	1
			Mudiyanse, (4) Mudalihami, (5) Udakadaradage henaya and others	Jaya-	-			r

Upset price up to Rs. 100 per acre. Further information regarding these lands can be obtained from the Land Settlement Officer, and plans of them from the Surveyor-General.

Land Commissioner's Office, Colombo, December 22, 1932.

C. V. BRAYNE, Land Commissioner.

No. 10,441, S. O. The Land Settlement Officer will on Tuesday, March 14, 1933, at 9 A.M., at Olugantota Circuit Bungalow, put up to auction, for sale or settlement, or will otherwise dispose of, the under-mentioned portions of Crown land, in accordance with the regulations of Government regarding land sales. Three alotments of land situated in the

Uduwaggam pattu of Kadawata korale division of the Ratnapura District of the Province of Sabaragamuwa.

Block survey preliminary plan No. 441.—Kirillawala. Extent. Name of Applicant or Claimant. Name of Land. Lot. Description. A. R. P. Wilehewannehelage Ratranhamy, (2) ditto Åppuhamy, Tea Lokuhamygewatta, Kirilla-0 23 both of Halwinna walawatta Lokuhamygewatta do. 0 28 do. 0 57 • • Crown and C. A. P. W. Jayasuriya, Kalamulla, Kalutara. New clearing 70 Diggomuwekele 3 16*

* For lease only.

Upset price up to Rs. 100 per acre. Further information regarding these lands can be obtained from the Land Settlement Officer, and plans of them from the Surveyor-General.

Land Commissioner's Office, Colombo, January 7, 1933.

C. V. BRAYNE, Land Commissioner.

No. 10,442, S. O.-The Land Settlement Officer will on Friday, March 10, 1933, at 9 A.M., at Olugantota Circuit Bungalow, put up to auction, for sale or settlemnet, or will otherwise dispose of, the under-mentioned portions of Crown land, in accordance with the regulations of Government regarding land sales. Two allotments of land situated in the Uduwaggam pattu of Kadawata korale division of the Ratnapura District of the Province of Sabaragamuwa.

	•	Block survey prelim	inary plan No. 556	Dangaswa]	a.			\mathbf{E}	xtent	,
\mathbf{Lot}	. Name of Land.		i Applicant or Clai			Description.		A. 1	R. P.	,
4	Dangaswalahena and	(1) Mukalawekumburage	Ran Menike, (2) d	itto Siriwarda	nahamy,	Chena	•••	1	2 17	
	Kandagearawa	(3) ditto Saummahamy	r, (4) ditto Heen M	enika				_		
5	Dangaswalagedara-	do.	· · · · · /		• •	Tea	••	0	1 18	

watta

Upset price up to Rs. 100 per acre. Further information regarding these lands can be obtained from the Land Settlement Officer, and plans of them from the Surveyor-General.

Land Commissioner's Office, Colombo, January 7, 1933.

C. V. BRAYNE, Land Commissioner.

No. 10,443, S. O.—The Land Settlement Officer will on Tuesday, March 14, 1933, at 9 A.M., at Olugantota Circuit Bungalow, put up to auction, for sale or settlement, or will otherwise dispose of, the under-mentioned portions of Crown land, in accordance with the regulations of Government regarding land sales. Three allotments of land situated in the Uduwaggam pattu of Kadawata korale division of the Ratnapura District of the Province of Sabaragamuwa.

Lot.	Name of Land.	Block survey preliminary plan No. 466.—Naluwlea. Name of Applicant or Claimant. Description.	Extent. A. R. P.
18	Tikiriarawewatta, Katu-	(1) Hapugahawatte Muhandiramalae Samaranayake. (2) ditto Tea	1 2 19
22	kendehena Bambaragaha - arawe-	Jayasundara, (3) ditto Jinadasa (1) Ditto Samaranayake, (2) ditto Jayasunda do	0 2 20
24	watta 🚬 💦 😽	Crown and Hapugahawatte Muhandiramalage Samaranayake Old road	0 0 25
Sett!	Unset price up to Rs.	100 per acre. Further information regarding these lands can be obtained from of them from the Surveyor-General.	
	Land Commissioner's Offic		YNE,

Land Commissioner's Office, Colombo, January 7, 1933.

UN V. BRAYNE, Land Commissioner.

No. 10,444, S. O.—The Land Settlement Officer will on Tuesday, March 14, 1933, at 9 A.M., at Olugantota Circuit Bungalow, put up to auction, for sale or settlement, or will otherwise dispose of, the under-mentioned portion of Crown land, in accordance with the regulations of Government regarding land sales. An allotment of and situated in the Uduwaggam pattu of Kadawata korale division of the Ratnapura District of the Province of Sabaragamuwa.

EN T

Block survey preliminary plan No. 448.—Kongolla. Extent. Name of Applicant of Claimant. Name of Land. Lot. Description. R. P. (1) Badaturalai Kirihatta of Kongolla, (2) Udagamadurayalage Garden Imbulahitiyegodawatta 26 1 22Samuddari of Hatarabage Upset price up to Rs. 100 per acre. Further information regarding this land can be obtained from the Land Settlement Officer, and plan of it from the Surveyor-General.

e 15 202 1 Land Commissioner's Office, Colombo, January 7, 1933. **C**_**2**

C. V. BRAYNE, Land Commissioner. No. 10,445, S. O.—The Land Settlement Officer will on Friday, March 3, 1933, at 9 A.M., at Olugantota Circuit Bungalow, put up to auction, for sale or settlement, or will otherwise dispose of, the under-mentioned portions of Crown land, in accordance with the regulations of Government regarding land sales. Two allotments of land situated in the Uduwaggam pattu of Kadawata korale division of the Ratnapura District of the Province of Sabaragamuwa.

	•	Block survey preliminary plan No. 467.—Nawala.			\mathbf{E}	ster	at.
Lot.	Name of Land.	Name of Applicant or Claimant.	$\mathbf{Descript}$	ion.	А.	R.	Р.
6	Kirimetigodahena, Dehigasmu godawatta, Nawalagedarawa udapellekella, Ensalmullehe Dehigasmullegodahena	tte- of Ratmalawinna, (2) R. Muttiahpulle of Ellearawa	Tea	••	6	0	7
16		ias (1) Patabendige Gabriel Coorey, (2) Mahipala Mudi- yanselage Ran Menika	do.		1	3	28
Sett	Upset price up to Rs. 100 plans of the	er acre. Further information regarding these lands can b em from the Surveyor-General.	e obtained	from	\mathbf{the}	La	nd
	Land Commissoner's Office.	· ·	С. Т	V. Br.	AYNI	ē,	

Colombo, January 7, 1933.

Land Commissioner.

No. 10,446, S. O.—The Land Settlement Officer will on Friday, March 10, 1933, at 9 A.M., at Olugantota Circuit Bungalow, put up to auction, for sale or settlement, or will otherwise dispose of, the under-mentioned portions of Crown land, in accordance with the regulations of Government regarding land sales. Two allotments of land situated in the Uduwaggam pattu of Kadawata korale division of the Ratnapura District of the Province of Sabaragamuwa.

Lot	. Name of Land.	Block survey preliminary plan No. 558.—Walaweaddara. Name of Applicant or Claimant.	Description.			ten R. 1	•
		Mando of supplicatio of Otalitatio.	meson pulon.				⁺.
8	Batakatiearamba, Palle-	(1) Sithamparam Kathiravel Kanakapillai of Rassagala, (2)	Tea	ŝ	2	2^{2}	23
17	welatottam	Kandegamaralalage Punchi Mahatmaya of Pallewela	do	2	•	<u>م</u>	96
1 (Udahawatta	(1) Wagapitiye Haramanisa of Morahela, (2) Jayasinhage	do	4		V e)2
		Pediris Singho	· ·				

Upset price up to Rs. 100 per acre. Further information regarding these lands can be obtained from the Land Settlement Officer, and plans of them from the Surveyor-General.

Land Commissioner's Office, Colombo, January 7, 1983.

5

C. V. BRAYNE, Land Commissioner.

LAND ACQUISITION NOTICES.

HAVING been duly directed by the Governor, acting under the provisions of "The Land Acquisition Ordinance of 1876," section 6, to take order for the acquisition of the following lands, required for a public purpose, namely, for a trenching ground at Talawakele and an approach road there ϕ , "to wit :—

		Pi	eliminary _]	plan No. A10.	Willage	-Talawakele.			\mathbf{E}_{2}	xte	nt.
Lot	. Name of Land.		Descripti	on. et al		Jame of Claim	ant.		А.	R.	Р.
4	West Holyrood Estate		Tea 🔰	1 . The	Ceylon Te	a Plantation C	ompany, Limited	• •	0	0	2.50
5	Do.		Estate 10	ad	"Ado.	• •		• •	0	0	5.37
6	Do.		Tea	QU. Cost	do.	• •			0	0	$5 \cdot 10$
7	Do.	• •	do.	0.3	do.		• •		0	0	0.90
8	Do.	••	do.		do. ·	• •	• •		0	0	25.72

Estate road t^r Do. **4**·10 do. 10. $\mathbf{Do.}$ Tea ∕ d**ø**. 10 5.07I hereby give public notice, as required by section 7, that the Government proposes to take possession of the lands. All persons interested in the aforesaid lands are hereby required to appear personally or by agent before me at Talawakele Resthouse on February 6, 1933, at 9 A.M., and to state the nature of their respective interests in the lands, and the amount and particulars of their claims to componsation for such interests. W. J. L. ROGERSON, The Kachcheri. Nuwara Eliya, January 7, 1933. Assistant Government Agent. A > HAVING been duly directed by the Governor, acting under the provisions of "The Land Acquisition Ordinance" of 1876," section 6, to take order for the acquisition of the following land, required for a public purpose, namely, for a public well at Radaliyadda, to wit :---Preliminary plan No. 2,982. Village-Radaliyadda. Extent. Name of Claimant. Lot. Name of Land. Description. A. R. P. Open land (part of old garden) Medahinnegedera Tissahamy, ditto Weligama Medahinnewatta... $0 \ 0 \ 1.41$ Rala, ditto Ukku Banda, ditto Kiri Banda contains a well \mathcal{A} I hereby give public notice, as required by section 7, that the Government proposes to take possession of the land. All persons interested in the aforesaid land are hereby required to appear personally or by agent before me at Badulla Kachcheri on March 1, 1933, at 2.15 p.M., and to state the nature of their respective interests in the land, and the amount and particulars of their claims to compensation for such interestse E. T. MILLINGTON, The Kachcheri, Government Agent. Badulla, January 6, 1933. HAVING been duly directed by the Governor, acting under the provisions of "The Land Acquisition Ordinance of 1876," section 6, to take order for the acquisition of the following lands, required for a public purpose, namely, for a

public well at Ambagolla and an approach road thereto, to wit = /Ð Preliminary plan No. 2,981. Village-Radaliyadda. Extent. Name of Claimant. Description. Lot. Name of Land. A. R. P. Paddy field contains a well "K, W. Appuhamy, Korala of Wegampattu 0 1.40Andiyamullewatta Open land (part of coconut do. 0 10.44 2 0 . . Do. . . garden)

I hereby give public notice, as required by section /1, that the Government proposes to take possession of the lands. All persons interested in the aforesaid lands are hereby required to appear personally or by agent before me at Badulla Kachcheri on March 1, 1933, at 2 P.M., and to state the nature of their respective interests in the lands, and the amount and particulars of their claims to compensation for such interests.

The Kachcheri, Badulla, January 6, 1933. E. T. MILLINGTON, Government Agent.

PRINTED AT THE CEYLON GOVERNMENT PRESS, COLOMBO.