

THE

CEYLON GOVERNMENT GAZETTE

No. 7,997 – FRIDAY, AUGUST 11, 1933.

Published by Authority.

PART I.-GENERAL.

(Separate paging is given to each Part in order that it may be filed separately.)

			PAGE		PAGE
Minutes by the Governor	••	••		"Excise Ordinance" Notices	
Proclamations by the Governor	•••	••	1214	Sales of Toll and Other Rents	
Appointments by the Governor	••	••	1214	Patents Notifications	
Appointments, &c., of Registrars	••	• •	1216	Miscellaneous Departmental Notices	1249
Government Notifications	••		1217	Local Government Notices	1251
Revenue and Expenditure Returns	••	• •		Proceedings of Municipal Councils	1252
Currency Commissioners' Notices		••		Road Committee Notices	1262
Notices calling for Tenders	••		1241	Trade Mark Notifications	1263
Sales of Unserviceable Articles, &c.		••		Notices to Mariners	<u> </u>
Vital Statistics	••.	••	1243	Meteorological Returns .	
Unofficial Announcements	••	•• •	1244	Books registered under Ordinance No. 1 of 1885	

COLOMBO.

PRINTED AT THE CEYLON GOVERNMENT PRESS, J. N. 29651-755 (5/33)

1213-A 1 1214

PROCLAMATIONS BY THE GOVERNOR. A. L. 100/31

BY HIS EXCELLENCY THE GOVERNOR.

A PROCLAMATION.

GRAEME THOMSON.

KNOW Ye that We, the Governor of Ceylon, do by this Proclamation under section 5 of the Forest Ordinance, 1907, declare the land bounded by the limits set forth in the schedule hereto which was declared the property of the Crown by an order No. 1,038 passed under the Waste Lands Ordinances of 1897 to 1903 dated October 4, 1907, and published in *Gazette* No. 6,209 of October 4, 1907, to be a reserved forest from and after the 20th day of September, 1933.

By His Excellency's command,

C. C. WOOLLEY,

Colombo, August 4, 1933. Secretary to the Governor.

SCHEDULE (Namandiya Forest Reserve).

The land called or known as Namandiyemukalana, Batkullemukalana *alias* Nittahelamukalana, Miminnaheletalawa, Serugasarawemukalana, &c., situated in the village of Migahawela in Buttala palata of Buttala korale in Buttala division of Badulla District, in the Province of Uva, comprising of lote IBR, IBS, IBT, IBU, IF, and 2 in final village plan 171; containing in extent 2,128 acres 2 roods and 9 perches, exclusive of roads, paths, and streams retained for the use of the public ; and bounded as follows :--

North : By Serugas-ara, the boundary limits of Kandukara korale, Mala-ara, lot 2A in final village plan 171 and Madugaha-ara.

East : By Batkulle-ara and the road from Wellawaya to Muppane.

South : By lots l_L , l_K , l, $l7_I$, $l7_H$, $l7_G$, l_B , and lFl in final village plan 171, stream, Kinapattane-ara, Karametiara, Buttala-ela, and lots lBG, lBD, and lBC in final village plan 171.

West : By Parapa-oya and Serugas-ara.

A. L. 100/31

BY HIS EXCELLENCY THE GOVERNOR. A Proclamation.

GRAEME THOMSON.

KNOW Ye that We, the Governor of Ceylon, do by this Proclamation under section 6 of "The Forest Ordinance, 1907," direct that the tract of land specified in the schedule hereto which was constituted a reserved forest by Proclamation of April 19, 1921, published in *Gazette* No. 7,170 of April 22, 1921, shall cease to be a reserved forest from and after the date hereof.

By His Excellency's command,

C. C. WOOLLEY, Colombo, August 4, 1933. Secretary to the Governor. GOD SAVE THE KING.

SCHEDULE.

The land called or known as Namandiya Forest Reserve situated in the village of Migahawela of the Buttala palata of the Buttala korale, in the Province of Uva, comprising lot 1r in final village plan 171, containing in extent 1,931 acres.

APPOINTMENTS, &c., BY THE GOVERNOR.

No. 358 1933.

IT is hereby notified for general information that Mr. W. E. WAST, C.M.G., returned to the Island and resumed duties as Deputy Chief Secretary on August 7, 1933, relieving Mr. M. M. WEDDERBURN who was acting in the post.

By His Excellency's command,

Chief Secretary's Office, Colombo, August 9, 1933.

F. G. TYRRELL, Chief Secretary. No. 359 of 1933.

Mr. M. M. WEDDERBURN, with effect from August 7, 1933, to investigate and report on the question of poor relief in Ceylon.

Mr. E. J. COORAY to act, in addition to his own duties, as Office Assistant to the Government Agent, Western Province, from August 17, 1933, during the absence on leave of Mr. J. M. DE SILVA.

Mr. P. AMBALAWANER, Chief Clerk, Trincomalee Kachcheri, to act, in addition to his own duties, T Office Assistant to the Assistant Government Agent Trincomalee, from August 16 to 22, 1933.

J 20/33

J 20/33

J 20/33

Mr. H. DIAS DESINGHE, Chief Clerk, Kegalla Kacl cheri, to be, in addition to his own duties, Extra Office Assistant to the Assistant Government Agent, Kegalla, from August 15 to 19, 1933.

Mr. K. T. S. GURUSINHA to be attached to the Kurunegala Kachcheri from August 3, 1933, until further orders.

I 334/33

Mr. T. V. SARAVANAMUTTU, Assistant Commissioner of Excise, Southern Division, Colombo, to act in the office of Deputy Commissioner of Excise, with effect from July 20, 1933.

The Notification appearing in *Gazette* No. 7,994 of July 28, 1933, is hereby cancelled.

I 338/33

F. G. TYRRELL.

Chief Secretary.

H 1032/33

Messrs. L. N. PERIES and M. ISMAIL, Inspectors, to act as Assistant Superintendents of Police, with effect from August 1, 1933, and August 9, 1933, respectively.

By His Excellency's command,

Chief Secretary's Office, Colombo, August 9, 1933.

No. 360 of 1933.

HIS EXCELLENCY THE GOVERNOR has been pleased to appoint Mr. J. LAMBERT, 2nd Superintendent of Prisons, to act, in addition to his duties as Superintendent of Prisons, Colombo, as Inspector-General of Prisons, during the absence of Mr. C. C. SCHOKMAN, from July 28, 1933, till August 8, 1933, or until the resumption of duties by that officer.

By His Excellency's command,

Chief Secretary's Office, Colombo, August 8, 1933. F. G. TYRRELL, Chief Secretary.

· N 9/33 /

No. 361 of 1933.

HIS EXCELLENCY THE GOVERNOR has been pleased to accept the resignation tendered by Lieutenant FRANCIS REGINALD ALLEYNE BROWNE of his Commission in the Ceylon Planters' Rifle Corps Reserve; with effect from July 29, 1933.

By His Excellency's command,

Chief Secretary's Office,
Colombo, August 3, 1933.F. G. TYRRELL,
Chief Secretary.

No. 362 of 1933.

HIS EXCELLENCY THE GOVERNOR has been pleased to make the following appointments :---

88/29

Mr. V. C. MODDER to act as District Judge, Nuwara Eliya, and Commissioner of Requests and Police Magistrate, Nuwara Eliya-Hatton, during the absence of Mr. R. ALUWIHABE, on August 9 and 10, 1933, or until the resumption of duties by that officer.

J 39/32

CF 91/29

Mr. H. D. RATNATUNGA to act as District Judge, Commissioner of Requests, and Police Magistrate, Tangalla, during the absence of Mr. S. P. WICKRAMA-SINHA, on August 5, 1933.

CF 91/29

Mr. L. G. POULIER to act as District Judge, Commissioner of Requests, and Police Magistrate, Tangalla, during the absence of Mr. S. P. WICKRAMASINHA, from August 6 to 11, 1933, or until the resumption of duties by that officer.

CF 47/29

Mr. K. KANAGASABAI to act as Additional District Judge, Additional Commissioner of Requests, and Additional Police Magistrate, Jaffna, during the absence of Mr. S. RODRIGO, from August 3 to 8, 1933, or until the resumption of duties by that officer.

CF 98/29

Mr. E. C. RATNAIKE to be Additional Commissioner of Requests and Additional Police Magistrate, Gampaha; Additional District Judge, Negombo; and Additional Police Magistrate, Colombo, on August 7, 1933.

CF 28/29

Mr. M. H. JAYATILAKA to be Additional Commissioner of Requests and Additional Police Magistrate, Panadure, and Additional District Judge, Colombo and Kalutara, on August 16, 1933.

CF 63/29

Mr. N. MOONESINGHE to be, in addition to his own duties, Additional Commissioner of Requests, Point Pedro, on August 19, 1933, to hear C. R., Point Pedro, cases Nos. 24,747 and 25,590.

CF 84/29

Mr. K. ALVAPILLAI to act, in addition to his own duties, as Commissioner of Requests, Police Magistrate, and Additional District Judge, Puttalam, during the absence of Mr. A. R. HALLOCK, from August 5 to 8, 1933, or until the resumption of duties by that officer.

CF 28/29

Mr. JACOB G. FERNANDO to be Additional Police Magistrate, Panadure, on August 9, 1933, to record the evidence of Mr. P. VYTHIALINGAM, Police Magistrate, in P. C., Panadure, case No. 21,256.

Mr. D. S. JAYAWICKRAME to act as an Additional Crown Counsel for the Island from July 24, 1933, until further orders.

K 147/31

Mr. R. J. TYLER to be a Justice of the Peace and Unofficial Police Magistrate for the judicial districts of Kandy, Nuwara Eliya, and Kegalla, while holding the office of Superintendent of Police, Central Province, with effect from July 11, 1933. Notification No. 124 of 1931 published in the *Gazette*

Notification No. 124 of 1931 published in the *Gazette* of March 27, 1931, is hereby cancelled in so far as it relates to the appointment of Mr. R. J. TYLER as Justice of the Peace and Unofficial Police Magistrate for the judicial districts of Kandy and Nuwara Eliya.

By His Excellency's command,

Attorney-General's Chambers, Colombo, August 7, 1933. E. St. J. JACKSON, Attorney-General.

No. 363 of 1933.

HIS EXCELLENCY THE GOVERNOR has been pleased under section 44 (1) of the Criminal Procedure Code 1898, to appoint Mr. Le DON LEWIS, Clerk, Municipa Council, Kandy, to sign summonses issued from the Municipal Court, Kandy, with effect from July 30, 1933.

By His Excellency's command,

Attorney-General's Chambers, Colombo, August 4, 1933. E. St. J. JACKSON, Attorney-General.

No. 364 of 1933.

HIS EXCELLENCY THE GOVERNOR has been pleased, under section 120 of the Criminal Procedure Code, 1898, to appoint Mr. M. N. DE LANEROLLE, Acting Mudaliyar, Hinidum pattu, in the Southern Province, to act, in addition to his duties, as an Inquirer for the said pattu during the absence of Mr. J. P. N. DE LANEROLLE, from July 31 to September 10, 1933, or until the resumption of duties by that officer.

2. His Excellency has also been pleased, under section 365 (1) of the Criminal Procedure Code, to grant him authority to order post-mortem examination when necessary.

By His Excellency's command,

Attorney-General's Chambers, Colombo, July 31, 1933. E. ST. J. JACKSON, Attorney-General.

No- 365 of 1933.

HIS EXCELLENCY THE GOVERNOR has, been pleased, under section 120 of the Criminal Procedure Code, 1898, to appoint Mr. J. P. GUNEWARDENA, Inquirer for Hikkaduwa, to act, in addition to his own duties, as an Inquirer for the Vidane Arachchies' divisions of Ratgama and Hegoda and the villages of Dodanduwa, Modarapatuwata, Patuwata, and Katukeliha in the Vidane Arachchi's division of Hikkaduwa South during the absence of Mr. W. WIJESEKERA, from August 5 to 7, 1933.

By His Excellency's command,

Attorney-General's Chambers, Colombo, August 5, 1933. E. ST. J. JACKSON, Attorney-General.

K 45/32

No. 366 of 1933.

HIS EXCELLENCY THE GOVERNOR has been pleased, under section 120 of the Criminal Procedure Code, 1898, to appoint Mr. VELAUTHER PONNAMPALAVANAR, Udaiyar of Pallavarayakaddu, to be, in addition to his own duties, an Inquirer for the Udaiyar's division of Pallavarayakaddu in the District of Jaffna, Northern Province, vice Mr. SINNATAMBY KUMARASWAMY, retired.

By His Excellency's command,

Attorney-General's Chambers, E. ST. J. JACKSON, Colombo, August 1, 1933. Attorney-General.

No. 367 of 1933.

I 103

HIS EXCELLENCY THE GOVERNOR has been pleased, under section 5 (1) (c) of "The Small Towns Sanitary Ordinance, 1892," to nominate Rev. Fr. P. BASTIAM-PILLAI, O.M.I., to be a member of the Sanitary Board of the Mullaittivu District, in place of Rev. Fr. H. MOREAU, O.M.I.

> CHAS. BATUWANTUDAWE, Minister for Local Administration.

The Ministry of Local Administration, Colombo, August 7, 1933.

No. 368 of 1933.

IT is hereby notified that Mr. E. L. SPENCER SCHRADER of Delwita Group, Rambodagalla, has been nominated by the Planters' Association of Ceylon under section 3 (1) (b) of Ordinance No. 29 of 1928, to act for Mr. J. FERGUSSON on the Board of Management of the Coconut Research Scheme during the latter's absence from Ceylon.

D. S. SENANAYAKE

Minister for Agriculture and Lands. Ministry of Agriculture and Lands, Colombo, July 25, 1933.

No. 369 of 1933.

HIS EXCELLENCY THE GOVERNOR has been pleased to appoint Mr. AGAMPODI ALLADIN DE ZOYSA to be a Notary Public throughout Giruwa pattu west of Hambantota District, with residence and office at Walasmulla and an additional office at Wiraketiya, and to practise as such in the Sinhalese language.

PERI SUNDARAM,

Minister for Labour, Industry and Commerce. Colombo, August 2, 1933.

APPOINTMENTS, &c., OF **REGISTRARS.**

THE following appointments made under the Ordinances No. 23 of 1927, No. 3 of 1870, No. 8 of 1886, No. 1 of 1895, and No. 19 of 1907, are hereby notified :---

By the Registrar-General.

DAVID ROBERT WIRASEKERA as Registrar of Marriages (Kandyan and General) of Matale South division, in the Matale District of the Central Province, with effect from August 3, 1933, vice WALTER DANIEL MIGEL PERERA, transferred. His office will be at the Land Registry, Matale:

SARANARACHCHI PREMATILAKE WIJEYASIRI WICKREMA-SINGHE as Additional Deputy Medical Registrar of Births and Deaths of Kurunegala town division, in the Kurunegala District of the North-Western Province, with effect from August 7, 1933, vice D. A. JAYASEKERA, transferred. His office will be at the Civil Hospital, Kurunegala.

NUGAWELA DAHANEKA ARACHELLAGE LAMANIS APPUHAMI to act as Registrar of Births and Deaths of Walgam pattu division, and of Marriages (Kandyan and General) of Galboda and Kinigoda korales division, in the Kegalla District of the Province of Sabaragamuwa, for thirty days from August 15, 1933, during the absence of the Registrar, MEDDUMA BANDA, on leave. His office will be at Nagahagodawatta in Miduma.

JOHN MARTIN SENARATH DASSANAIKE has been confirmed in his appointment as Registrar of Births and Deaths of Otara palata east division and of Marriages (General) of Dunagaha pattu of Alutkuru korale north division, in the Colombo District of the Western Province.

DON THOMAS TIRIMANNA, Registrar of Births and Deaths of Dodangoda division, and of Marriages (General) of Iddagoda pattu division, in the Kalutara District of the Western Province, will, with effect from August 15, 1933, hold his additional office at Liyangahakurunduwatta in Dodangoda East instead of at Miriswatta in Dodangoda West as notified in Government Gazette No. 7,892 of November 13, 1931.

By Provincial Registrars and Assistant Provincial Registrars under Section 7 of Ordinance No. 1 of 1895 and Section 7 of Ordinance No. 19 of 1907.

ASURAMUNI ASANERIS PERERA to act as Registrar of Births and Deaths of Waskadubadda division, and of Marriages (General) of Panadure totamune division, in the Kalutara District of the Western Province, for three days from August 1, 1933, during the absence of the Registrar, MUNISINHA SIRINERIS DE SILVA, on leave. Place of office: Kiripellagahawatta alias Bulugahawatta in Pohad-Place of daramulla.

DON HENRY WIJEMANNA to act as Registrar of Births and Deaths of Bellapitiya division, and of Marriages (General) of Munwattabage pattu division, in the Kalutara District of the Western Province, on August 2, 1933, during the absence of the Registrar, Don DAVID KARUNA-TILLEKE, on leave. Place of office : Kottunnewatta in Dombagoda.

DISANAYAKA BANDARALAGE UBHAYAKOON EHELE OLA to act as Registrar of Births and Deaths of Kandapalla korale division, and of Marriages (General) of Matale North division, in the Matale District of the Central Province, for three days from August 4, 1933, during the absence of the Registrar, E. U. D. B. HIN BANDA, on leave. Place of office: Mohottallayewalawwa in Tolambugolla.

ANDRAYAS EDWARD WICKRAMASOORIYA SENEVIRATINA to act as Registrar of Births and Deaths of Baddegama division, and of Marriages (General) of Gangaboda pattu

division, in the Galle District of the Southern Province, on August 7, 1933, during the absence of the Registrar, W LLIAM WICKRAMASOORIYA SENEV RATNA, on leave. Place of office : Mudiyansegewatta in Baddegama.

DON DAVIT SURIYA ARACHCHI AMARASEKERA to act as Registrar of Births and Deaths of Hikkaduwa division, in the Galle District of the Southern Province, on August 10, 1933, during the absence of the Registrar, HETTIACHCHI BAPTIST WICKRAMARATNA, on leave. Places of office : Hettiachchidewelwatta in Hikkaduwa and Vitanagewattaaddaraowita in Gonapinuwala.

RANCHAGODA ARATCHIGE DON ROLUPIE KARUNARATNA to act as Registrar of Births and Deaths of Induruwa division, and of Marriages (General) of Bentota-Walallawiti korale division, in the Galle District of the Southern Province, on August 11, 12, and 26, 1933, during the absence of the Registrar, Ranchagoda AratchigeDon John Karuna-BATNA, on leave. Place of office : Wellawatta at Yalegama...

SARDIAS KAVIRATNA to act as Registrar of Marriages (General) of Wellaboda pattu division, in the Matara District of the Southern Province, for thirty days from July 31, 1933, during the absence of the Registrar, TALFAWILA VIDANA KANKANANGE DAWULIS KUMARAPPERUMA, trans-Place of office : Denimullewatta in Dikwella North. fered.

LIONEL GEORGE SEDARA SENARAT to act as Registrar of Births and Deaths of Kebaliyapola division, and of Marriages (General) of Kandaboda pattu division, in the Matara District of the Southern Province, for six days from August 7, 1933, during the absence of the Registrar, DON SAMEL SEDARA SENARAT, on leave. Place of office : Gorakawatta in Kebaliyapola.

DON JAYAN ABEYWICKRAMA WIJESUNDARA to act as Registrar of Births and Deaths of Kanuketiya Lower division, and of Marriages (General) of East Giruwa pattu division, in the Hambantota District of the Southern Province, for two days from August 4, 1933, during the absence of the Registrar, MALLAWARAJA DON ANDRIS Place of office : SAMARAWICKRAMA ABEYSEKERA, on leave. Walawwewatta in Lunama.

SIRISENA SAMARAKOON SINGAPPULY to act as Registrar of Births and Deaths of Kahawatta Upper division, and of Marriages (General) of West Giruwa pattu division, in the Hambantota District of the Southern Province, for six days from August 7, 1933, during the absence of the Registrar, GIRIGORIS DIAS RATNATUNCA, on leave. Place of office : Udumulla-addarawatta in Aranwela ; additional office : Ambagahahena in Kudahilla.

DON NIKULAS KODIKARA to act as Registrar of Births and Deaths of Julampitiya division, and of Marriages (General) of West Giruwa pattu division, in the Hambantota District of the Southern Province, for five days from August 8, 1933, during the absence of the Registrar, KODIKARAGE DON PENERIS, on leave. Place of office : Masmorugahawatta in Hillegeaina.

DON NIKULAS VIDANA TUFPAHI to act as Registrar of Births and Deaths of Walasmulla Upper division; and of Marriages (General) of West Giruwa pattu division, in the Hambantota District of the Southern Province, on August 11, 1933, during the absence of the Registrar, JAMES-DAHANAYAKA, on court duty. Place of office: Magin-pahalawatta in Paddapitiya. Камаратнірріццаї Акимисам Nagalingam to act as

Registrar of Births and Deaths of Mantai South division, and of Marriages (General) of Mantai division, in the Mannar District of the Northern Province, for seven days from August 12, 1933, during the absence of the Registrar, MANNERS ANTHONIPILLAT PONNIAH, on leave. Place of Place of office : Sub-Post Office in Uyilankulam.

RASNAYAKA MUDIYANSELAGE TIKIRI BANDA to act as Registrar of Births and Deaths of Magul Medagandahe West korale division, and of Marriages (General) of Wanni hatpattu division, in the Kurunegala District of the North-Western Province, on August 7, 1933, during the absence of the Registrar, RASNAVAKA MUDIYANSELAGE APPUHAMY, on leave Place of office: Siyambalagahamulawatta in Likolapitiva.

SUBASINHA MUDI ANSELAGE APPUHAMY to act as Registrar of Births and Deaths of Dambadeni Udukaha East korale division, and of Marriages (General) of Dambadeni hatpattu division, in the Kurunegala District of the North-Western Province, on August 10, 1933, during the absence of the Registrar, HERATH MUDIYANSELAGE SIYATU BANDA, on leave. Place of office: Gallindagawahena office : Gallindagawahena in Wennoruwa.

JOHN EARDLY NEWTON AMERESEKERE to act as Registrar of Marriages (General) of Pitigal korale north division, in the Chilaw District of the North-Western Province, for fourteen days from August 5, 1933, during the absence of the Registrar, PALLEWALA ARACHCHIGE DON ARTHUR HERAT PERERA, ON leave. Place of office : Madampe. DASSANAYAKA MUDIYANSELAYE ARIYADASA to act as

Registrar of Births and Deaths of Uda pattu division; and of Marriages (General) of Kukulu korale division,

in the Ratnapura District of the Province of Sabaragamuwa, for twenty-five days from August 7, 1933, during the absence of the Registrar, D. M. ABEYWARDANA, on leave. Place of office : Muttettuwewatta in Gangalagamuwa.

VITHARANAGE CHANDANAHAMY to act as Registrar of Births and Deaths of Niwitigala division, and of Marriages (General) of Nawadun korale division, in the Ratnapura District of the Province of Sabaragamuwa, for four days from August 7, 1933, during the absence of the Registrar, H. K. APPUHAMY, on leave. Place of office: Hidurupitiyewatta in Niwitigala.

LOKU BANDA WIJERATNA to act as Registrar of Births and Deaths of Deyaladahamuna pattu division, and of Marriages (General) of Galboda and Kinigoda korales division, in the Kegalla District of the Province of Sabaragamuwa, for fifteen days from August 1, 1933, vice Registrar, P. W. M. UKKU BANDA, deceased. Place of office : Ambalammullewatta in Puwakdeniya.

HINGURE ARACHCHILLAGE RANASINHA to act as Registrar of Births and Deaths of Atulugam korale east division, and of Marriages (General) of Three Korales and Lower Bulatgama division, in the Kegalla District of the Province of Sabaragamuwa, on August 7, 1933, during the absence of the Registrar, H. A. SIRIWARDANAHAMI, on leave. Place of office : Warakawehenewatta in Anhettigama.

J. C. W. Rock, **Registrar-General's Office** Colombo, August 8, 1933. **Registrar-General.**

GOVERNMENT NOTIFICATIONS.

A 115/32

IT is hereby notified for general information that by virtue of the notice duly given in that behalf to the Portugese Government, the Convention between the United Kingdom and Portugal regarding Legal Proceedings in Civil and Commercial Matters signed at London on July 9, 1931, has been extended to Ceylon with effect from April 30, 1933.

By His Excellency's command,

Chief Secretary's Office. F. G. TYRRELL, Colombo, August 8, 1933. Chief Secretary.

Convention between His Majesty, in respect of the United Kingdom, and the President of the Portuguese Republic regarding Legal Proceedings in Civil and Commercial Matters.

London, July 9, 1931.

[Ratifications exchanged at Lisbon, April 13, 1932.]

HIS Majesty the King of Great Britain, Ireland and the British Dominions beyond the Seas, Emperor of India, and the President of the Portuguese Republic,

Being desirous to render mutual assistance in the conduct of legal proceedings, in their respective territories, in civil commercial matters which are being dealt with or and which it is anticipated may be dealt with by their respective judicial authorities;

Have resolved to conclude a Convention for this purpose and have appointed as their Plenipotentiaries

His Majesty the King of Great Britian, Ireland and the British Dominions beyond the Seas, Emperor of India :

For Great Britain and Northern Ireland,

The Right Honourable Arthur Henderson, M.P., His Majesty's Principal Secretary of State for Foreign Affairs; and

The President of the Portuguese Republic :

His Excellency General Thomas Antonio Garcia Rosado, Ambassador Extraordinary and Plenipotentiary of the Portuguese Republic in London; Who, having communicated their full powers, found

in good and due form, have agreed as follows :---

I.-Preliminary.

ARTICLE 1.

(a) This Convention applies only to civil and commercial matters, including non-contentious matters.

(b) In this Convention the words-

(1) "Territory of one (or of the other) High Contracting Party " shall be interpreted as meaning at any time any of the territories of such High Contracting Party to which. the Convention at that time applies; (2) "Persons" shall be deemed to mean individuals

and moral persons; (3) "Moral Persons " shall be deemed to mean partner-

ships, companies, societies and other corporations; (4) "Subjects or citizens of a High Contracting Party" shall be deemed to include "moral persons" constituted and incorporated in accordance with the laws of the territory of such High Contracting Party;

(5) "A subject of one (or of the other) High Contracting Party " shall in relation to His Majesty the King of Great Britain, Ireland and the British Dominions beyond the Seas, Emperor of India be deemed to mean all subjects of His Majesty wherever domiciled.

II.—Service of Judicial and Extra-Judicial Documents.

ABTICLE 2.

When judicial or extra-judicial documents drawn up in the territory of one of the High Contracting Parties are required by a judicial authority situated therein to be served on persons in the territory of the other High Contracting Party, such documents may be served on the recipient, whatever his nationality, in the manner provided in Article 3.

ARTICLE 3.

(a) A request for service shall be addressed by a Consular Officer of the High Contracting Party from whose territory the document to be served emanates to the competent authority of the country where the document is to be served, requesting such authority to cause the document to be served. The request shall be sent by such Consular Officer to such authority.

(b) The request for service shall be drawn up in the language of the country where service is to be effected. The request for service shall state the names and descriptions of the parties, the name, description and address of the recipient, and the nature of the document to be served, and shall enclose the document to be served in duplicate.

(c) The document to be served shall either be drawn up in the language of the country in which it is to be served, or be accompanied by a translation in such language. Such translation shall be certified as correct by a Consular Officer of the High Contracting Party from whose territory the document emanates.

(d) Requests for service shall be addressed and sent :

In Portugal to the President of the Court of Appeal in the district of which the document is to be served :

In England to the Senior Master of the Supreme Court of Judicature.

If the authority to whom a request for service has been sent is not competent to execute it, such authority shall of his own motion transmit the document to the competent authority of his own country. (e) Service shall be effected by the competent authority

of the country where the document is to be served, who shall serve the document in the manner prescribed by the Municipal law of such country for the service of similar documents, except that, if a wish for some special manner of service is expressed in the request for service, such manner of service shall be followed in so far as it is not incompatible with the law of that country.

(f) The execution of the request for service duly made in accordance with the preceding provisions of this Article shall not be refused unless :

(1) The authenticity of the request for service is not established; or

(2) The High Contracting Party in whose territory it is to be effected considers that his sovereignty or safety would be compromised thereby.

(g) The authority by whom the request for service is executed shall furnish a certificate proving the service or explaining the reason which has prevented such service, and setting forth the fact, the manner and the date of such service or attempted service, and shall send the said certificate to the Consular Officer by whom the request for service was made. The certificate of service or of for service was made. The certificate of service or of attempted service shall be placed on one of the duplicates or attached thereto.

ARTICLE 4.

(a) The provisions of Articles 2 and 3 in no way prejudice the right to use in the territory of either High Contracting. Party, without any request to or intervention of the authorities of the country where service is to be effected, any of the following methods of service in connexion with judicial or extra-judicial documents drawn up in the territory of the other High Contracting Party :

(1) Service by a Consular Officer of the High Contracting Party from whose territory the document emanates;

(2) Service by an agent appointed for the purpose either by the judicial authority by whom service of the document is required or by the party on whose application the document was issued ;

(3) Service by registered post, with notice of receipt;
(4) Service by any other method which is not illegal under the law existing at the time of service in the country where it is to be effected.

(b) The methods of service referred to in (1) and (2) of paragraph (a) of this Article may not be used for service on persons, who are subjects or citizens of the High Contracting Party, in whose territory the documents are to be served, unless such persons are willing to accept service ; and, when these methods of service are employed, the documents to be served shall, unless the recipient is a subject or citizen of the High Contracting Party from whose territory the document to be served emanates, either be drawn up in the language of the country in which service is to be effected or accompanied by a translation into such

Is to be enected or accompanied by a transition into set in language certified as correct as prescribed in Article 3 (c). (c) It is understood that the validity of any service effected by the use of any of the methods referred to in paragraph (a) of this Article will remain a matter for the determination of the respective Courts of the High Contract-ing Dartics in constitution to the respective to the termination of the respective courts of the High Contracting Parties in accordance with their law.

ABTICLE 5.

(a) In any case where documents have been served in accordance with the provisions of Article 3, the High Contracting Party, by whose Consular Officer the request for service was addressed, shall pay to the other High Contracting Party any charges and expenses which are payable under the law of the country where the service is effected to the persons employed to effect service, and any charges and expenses incurred in effecting service in a special manner. These charges and expenses shall not exceed such as are usually allowed in the Courts of that country.

(b) Repayment of these charges and expenses shall be claimed by the competent authority by whom the service has been effected from the Consular Officer by whom the request was addressed when sending to him the certificate provided for in Article 3(g).

(c) Except as provided above, no fees of any description shall be payable by one High Contracting Party to the other in respect of the service of any documents.

III.—Taking of Evidence.

ARTICLE 6.

(a) When a judicial authority in the territory of one of (a) when a judicial automity in the territory of one of the High Contracting Parties requires that evidence should be taken in the territory of the other High Contracting Party, such evidence may be taken in any of the ways prescribed in Articles 7 and 8.

(b) For the purposes of the present convention the words-

(1) "Taking of evidence" shall be deemed to include the taking of the statements of a Plaintiff or Defendant, on oath or otherwise, the submission to a Plaintiff, Defend-ant, expert or any other person of any oath with regard to any legal proceedings and the production, identification

and examination of documents, samples or other objects; (2) "Witness" includes any person (whether Plaintiff, Defendant, expert or other person) from whom any evidence as defined above is required to be taken.

ARTICLE 7.

(a) The judicial authority by whom the evidence is required may, in accordance with the provisions of his law, address himself by means of "Letters of Request" to the competent authority of the country where the evidence is

competent authority of the country where the evidence is to be taken, requesting such authority to take the evidence. (b) The "Letter of Request" shall be drawn up in the language of the country where the evidence is to be taken, or be accompanied by a translation in such language. Such translation shall be certified as correct by a Consular Officer of the High Contracting Party from whose judicial authority the request emanates. The "Letters of Request" shall state the nature of the proceedings for which the evidence is required; giving all processary information the evidence is required, giving all necessary information in regard thereto, the names and descriptions of the parties thereto, and the names, descriptions and addresses of the witnesses. They shall also either be accompanied by a list of interrogatories to be put to the witness or witnesses, or as the case may be, by a description of the documents, second or a state of the second sec samples or other objects to be produced, identified or examined, and a translation thereof certified as correct in the manner heretofore provided or shall request the competent authority to allow such questions to be asked viva voce as the parties or their representatives shall desire to ask

(c) The "Letters of Request " shall be transmitted-

In England by a Portuguese Consular Officer to the Senior Master of the Supreme Court of Judicature :

In Portugal by a British Consular Officer to the President of the Court of Appeal in the district in which the evidence is to be taken.

In case the authority to whom "Letters of Request" are transmitted is not competent to execute them, the "Letters of Request" shall be forwarded without any further request to the competent authority of his own country.

(d) The competent authority to whom the "Letters of Request " are transmitted or forwarded shall give effect thereto and obtain the evidence required by the use of the same compulsory measures and the same procedure as are employed in the execution of a commission or order emanating from the authorities of his own country, except that, if a wish that some special procedure should be followed is expressed in the "Letters of Request," such special procedure shall be followed in so far as it is not incompatible with the law of the country where the evidence is to be taken.

(e) The Consular Officer, by whom the "Letters of Request" are transmitted, shall, if he so desires, be informed of the date and place where the proceedings will take place, in order that he may inform the interested party or parties who shall be permitted to be present in person

(f) The execution of "Letters of Request" which comply with the preceding provisions of this Article can only be refused-

(1) If the authenticity of the "Letters of Request" is not established;

(2) If in the country where the evidence is to be taken e execution of the "Letters of Request" in question the execution of the does not fall within the functions of the judiciary

(3) If the High Contracting Party in whose territory the evidence is to be taken considers that his sovereignty or safety would be compromised thereby.

(g) In every instance where the "Letters of Request" are not executed by the authority to whom they are addressed, the latter will at once inform the Consular Officer by whom they were transmitted, stating the grounds on which the execution of the "Letters of Request" has been refused, or the judicial authority to whom they have been forwarded.

ARTICLE 8.

(a) The evidence may also be taken, without any request to or the intervention of the authorities of the country in which it is to be taken, by a person in that country directly appointed for the purpose by the court by whom the evidence is required. A Consular Officer of the High Contracting Party whose court requires the evidence or any other suitable person more he compared

(b) A person so appointed to take evidence may request the individuals named by the court appointing him to appear before him and give evidence. He may take all kinds of evidence which are not contrary to the law of the country where the evidence is being taken and shall have power to administer an oath.

(c) Requests to appear issued by such person shall, unless the recipient is a subject or citizen of the High Contracting Party for whose judicial authority the evidence is required, be drawn up in the language of the country where the evidence is to be taken, or be accompanied by a translation into such language.

(d) The evidence may be taken in accordance with the procedure recognized by the law of the country for whose judicial authority the evidence is required, and the parties will have the right to be present or to be represented by barristers or solicitors of that country or by any persons competent to appear before the courts of either of the countries concerned.

(e) It is understood that where the method of taking evidence referred to in this Article is employed, the procedure must be entirely voluntary and no measures of compulsion can be employed and the admissibility of evidence so taken remains a matter for the determination of the respective courts of the High Contracting Parties in accordance with their law.

ARTICLE 9.

The fact that an attempt to take evidence by the method laid down in Article 8 has failed owing to the refusal of any witness to appear or to give evidence, does not preclude a request being subsequently made in accordance with Article 7.

ARTICLE 10.

(a) Where evidence is taken in the manner provided in Article 7, the High Contracting Party, by whose judicial authority the "Letters of Request" are addressed, shall repay to the other High Contracting Party any expenses incurred by the competent authority of the latter in the execution of the request in respect of any charges and expenses payable to witnesses, experts, interpreters, or translators, the costs of obtaining the attendance of witnesses who have not appeared voluntarily, and the charges and expenses payable to any person whom such authority may have deputed to act in cases where the law of his own country permits this to be done, and any charges of his own country permits this to be done, and any charges and expenses incurred by reason of a special procedure

being requested and followed. These expenses shall be such as are usually allowed in similar cases in the courts of the country where the evidence has been taken.

(b) The repayment of these expenses shall be claimed by the competent authority by whom the "Letters of Request" have been executed from the Consular Officer by whom they were transmitted when sending to him the documents establishing their execution.

(c) Except as above provided, no fees of any description shall be payable by one High Contracting Party to the other in respect of the taking of evidence.

IV.—Judicial Assistance for Poor Persons, Imprisonment for Debt and Security for Costs.

ARTICLE 11.

The subjects or citizens of one High Contracting Party shall enjoy in the territory of the other High Contracting Party shall enjoy in the territory of the other High Contracting Party a perfect equality of treatment with subjects or citizens of that High Contracting Party as regards free judicial assistance for poor persons and imprisonment for debt; and, provided that they are resident in any such territory, shall not be compelled to give security for costs in any case where a subject or citizen of such other High Contracting Party would not be so compelled.

V.—General Provisions.

ARTICLE 12.

Any difficulties which may arise in connexion with the operation of this Convention shall be settled through the diplomatic channel.

ARTICLE 13.

The present Convention, of which the English and Portuguese texts are equally authentic, shall be subject to ratification. Ratifications shall be exchanged in Lisbon. The Convention shall come into force one month after

the date on which ratifications are exchanged and shall remain in force for three years after the date of its coming into force.

If neither of the High Contracting Parties shall have given notice through the diplomatic channel to the other not less than six months before the expiration of the said period of three years of his intention to terminate the Convention, it shall remain in force until the expiration of six months from the day on which either of the High Contracting Parties shall have given notice to terminate it.

ARTICLE 14.

(a) This Convention shall not apply ipso facto to Scotland or Northern Ireland, nor to any of the Colonies or Protect-orates of His Majesty the King of Great Britain, Ireland and the British Dominions beyond the Seas, Emperor of India, nor to any territories under his suzerainty, nor to any mandated territories administered by His Government in the United Kingdom, but His Majesty may at any time, while the Convention is in force, under Article 13, by a notification given through His Ambassador at Lisbon, extend the operation of this Convention to any of the abovementioned territories.

(b) Such notification shall state the authorities in the territory concerned to whom requests for service or for the taking of evidence are to be transmitted, and the communications language in which and translations

are to be made. The date of the coming into force of any such extension

shall be one month from the date of such notification. . (c) Either of the High Contracting Parties may, at any time after the expiry of three years from the coming into force of an extension of this Convention to any of the territories referred to in paragraph (a) of this Article, terminate such extension on giving six months' notice of termination through the diplomatic channel.

(d) The termination of the Convention under Article 13 shall, unless otherwise expressly agreed to by both High Contracting Parties, *ipso facto* terminate it in respect of any territories to which it has been extended under paragraph (a) of this Article.

ARTICLE 15.

(a) This Convention shall not apply ipso facto to any of the Colonies of the Portuguese Republic, but the President of the Portuguese Republic may at any time while the Convention is in force under Article 13 extend this Convention to any of such Colonies by a notification given through his Ambassador in London.

(b) The provisions of paragraph (b) of Article 14 shall

(c) The provisions of paragraph (c) of Article 12 shall apply to any such notifications. (c) The provisions of paragraph (c) and (d) of Article 14 shall apply to any Colonies of the Portuguese Republic to which this Convention has been extended.

(d) This Convention shall apply ipso facto to Madeira and the Azores and requests for service or for the taking of evidence in these territories shall be transmitted to the President of the Court of Appeal at Lisbon.

ARTICLE 16.

(a) The High Contracting Parties agree that His Majesty the King of Great Britain, Ireland and the British Dominions beyond the Seas, Emperor of India, may at any time, while the present Convention is in force, either under Article 13 or by virtue of any accession under this Article, by a notification given through the diplomatic channel, accede to the present Convention in respect of any Member of the British Commonwealth of Nations whose Government may desire that such accession should be effected, provided that no notification of accession may be given at any time when the President of the Portuguese Republic has given notice of termination in respect of all the territories of His Majesty to which the Convention applies.

The provisions of Article 14 (b) shall be applicable to such notification. Any such accession shall take effect one month after the date of its notification.

(b) After the expiry of three years from the date of the coming into force of any accession under paragraph (a) of this Article, either of the High Contracting Parties may, by giving a six months' notice of termination through the diplomatic channel, terminate the application of the Convention to any country in respect of which a notification of accession has been given. The termination of the Convention under Article 13 shall not affect its application to any such country.

(c) Any notification of accession under paragraph (a) of this Article may include any dependency or mandated territory administered by the Government of the country in respect of which such notification of accession is given ; and any notice of termination in respect of any such country under paragraph (b) shall apply to any dependency or mandated territory which was included in the notification of accession in respect of that country.

In witness whereof the undersigned have signed the present Convention, in English and Portuguese texts, and have affixed thereto their seals.

Done in duplicate at London this 9th day of July, 1931.

(L.S.) ARTHUR HENDERSON.

(L.S.) TH. A. GARCIA ROSADO. 1.

THE MEDICAL ORDINANCE, 1927.

REGULATION made by the Governor, with the advice of the Medical Council, in pursuance of the powers vested in him by section 45 of the Medical Ordinance, 1927, and by Article 93 of the Ceylon (State Council) Order in Council, 1931.

By His Excellency's command,

T. B. PANABOKKE, Minister for Health.

Colombo, August 7, 1933.

REGULATION.

The regulation made under section 12 (4) of the Dentists Registration Ordinance, No. 3 of 1915, and published in the *Gazette* of June 12, 1925, as amended by the several Notifications in the *Gazettes* of February 19, 1926, June 26, 1931, and March 10, 1933, and deemed to be a regu-lation under the Medical Ordinance, 1927, by virtue of the provisions of section 69 (2) thereof, is hereby further amended by the deletion of the items numbered No. 1, No. 2, and No. 4 in the list of diplomas and certificates sot out therein.

"THE EXCISE ORDINANCE, NO. 8 OF 1912."

HIS Excellency the Governor has been pleased, under section 7, sub-section (c), of "The Excise Ordinance, No. 8 of 1912," to appoint the under-mentioned gentlemen to perform throughout the Island, the acts and duties mentioned in sections 32, 34, and 45 (a) of the said Ordinance.

> D. B. JAYATILAKA, Minister for Home Affairs

The Ministry of Home Affairs, Colombo, July 31, 1933.

Mr. G. Weeratunga, Chairman, Urban District Council, Matara.

Mr. E. Jayasooriya, Vice-Chairman, Urban District Council, Matara.

Mr. Irving Goonewardene, Weragampita, Matara. Mr. D. Samaraweera, Chairman, Urban District Council,

Weligama.

Mr. P. Daluwatta, Proctor, Suprme Court, Weligama.

Mr. A. Weerakoon, Kotawila estate, Kamburugamuwa. Mr. Nelson Karunaratne, Proctor, Supreme Court, Kam-

burugamuwa. Mr. Sepala Samarasinghe, Proctor, Supreme Court, Mirissa

Mr. David Ratnasekera, Telijjawila. Mudaliyar J. H. P. Wijemanne, Chairman, Village Committee, Dikwella. Mr. P. D. Karunanayaka, Proctor, Supreme Court,

Talalla.

Mr. C. Bennet Perera, Kottegoda. Mr. D. Dissanayake, Hunnadeniya, Dikwella. Mr. E. G. Buultjens, Walasgalle, Dikwella. Mr. R. K. Jineris de Silva, Dondra.

Mr. Don Siyadoris Samarasinghe Gunasekera, We-Mr. Doli Byyatona Samanang potahira, Hakmana. Mr. G. E. W. Wijeratne, Ranchagoda, Kamburupitiya. Mr. R. C. Kannangara, Deniyaya estate, Deniyaya. Mr. E. C. Goonatilake, Deniyaya.

Muhandiram A. A. W. Ratnayake, Pallegama, Deniyaya.

Mr. D. M. Rajapakse, J.P., U.P.M., Deniyaya. Mr. G. V. Wijesekera, Kobomella estate, Beralapanatara. Mr. A. B. Viswasam, Dankoluwa estate, Pitabeddara. Mr. A. Birodie, Pitabeddara estate, Pitabeddara. Mr. A. Wijesekera, Wilpita estate, Wilpita.

Mr. J. R. Almeida, Godapitiya. Mr. W. P. A. Wickremasinghe, Proctor, Supreme Court, Aturaliya.

Mr. N. W. Palihawadana, Galagawa estate, Akuressa

Mr. H. B. D. Karunaratne, Tibbotuwawa, Akuressa.

Mr. C. Wijesinghe, Kamburupitiya.

B 935

"THE LOCAL GOVERNMENT ORDINANCE, No. 11 of 1920.3

BY-LAWS made by the Beruwala Urban District Council under sections 164 and 168 (4) (f), 173 and 175 of "The Local Government Ordinance, No. 11 of 1920," and approved by the Local Government Board and confirmed by the Governor by virtue of the powers vested in him by the said section 164 and by Article 93 of the Ceylon (State Council) Order in Council, 1931.

CHAS. BATUWANTUDAWE, Minister for Local Administration.

Colombo, August 2, 1933.

By-LAWS REGARDING THE TAX ON VEHICLES AND ANIMALS.

The returns required to be furnished under section 179 of the Ordinance by an owner or other person whether resident within the urban area or outside and liable or supposed to be liable to pay taxes in respect of animals or vehicles shall be made in a schedule which shall be supplied by the Council and shall be filled up and returned by the person to whom such schedule is addressed.

2. If any person, after having filled up and returned such schedule, shall acquire, keep, or use any vehicle or animal, not mentioned in such schedule, he shall, within one month of acquiring any such vehicle or animal, notify the Chairman in writing of the fact of such acquisition, and further furnish true and correct information in respect of

every such vehicle or animal so acquired, kept, or used. Whoever fails or neglects to notify the Chairman or to furnish such information as aforesaid shall be liable to a fine not exceeding Twenty-five Rupees.

3. Subject to the provisions of section 175 of the Ordi-nance any person who has furnished the schedule referred to in by-law 1 shall without further notice be liable in respect of vehicles or animals entered in such schedule, to pay the tax for the year for which such schedule is furnished and any person who has sent the written notice required by by-law 2 shall be liable to pay the tax on vehicles or animals referred to in such notice for the year in which such vehicles or animals were acquired by him or otherwise came into his possession.

4. Any person who, having furnished the schedule required by by-law 1 or the written notice required by bylaw 2, claims to be exempt from the liability to pay any tax n respect of a vehicle or an animal which has been in his possession for less than 30 days in any year and is entered in or referred to in such schedule or notice shall forthwith give notice in writing to the Chairman of his claim for such exemption specifying the grounds on which such claim is made.

5. The annual tax prescribed under the provisions of section 175 of the Ordinance shall be paid on or before the thirty-first day of March in every year in respect of all vehicles, other than those exempted by the Ordinance, and in respect of every horse, pony, or mule kept or used for the purpose of drawing vehicles within the limits of the Beruwala Urban District Council.

On payment of the annual tax the Chairman shall б. issue or cause to be issued in respect of every vehicle for which such tax is paid a metal plate with distinguishing letters for the several kinds of vehicles as specified in the schedule hereto and with figures denoting the year for which the plate is issued and the corresponding number in the register of vehicles. Such plate shall be fixed on a conspicuous part of the vehicle in respect of which the plate was issued. Provided that when any plate becomes indistinct or defaced by use or otherwise, the owner shall return it to the Chairman and shall be entitled, on making a payment of 25 cents to receive a fresh plate; and provided further that the Chairman may, on his being satisfied by affidavit or otherwise that any plate has been lost or stolen, issue a fresh plate on the application of the owner and on payment by him of 50 cents.

7. Where the plate prescribed by these by-laws has not been duly affixed to any vehicle kept or used within the limits of the Beruwala Urban District Council the owner or person in charge of any such vehicle in respect of which the prescribed plate should have been so affixed shall be guilty of an offence and shall be liable to a fine not exceeding Fifteen Rupees.

SCHEDULE.

For every carriage of whatev	er descripti	on other	
than a cart, hackery, or jin			B.C.
For every double-bullock cart		of what-	
ever description.	••	• ••	B.D.
For every single-bullock cart o	r hackery	• •	B.H.
For every jinrickshaw	•••	••	B.R.
For every bicycle or tricycle			B.B .

The colour and shape of the plates shall be determined by the Chairman.

B 939 "THE LOCAL GOVERNMENT ORDINANCE, No. 11 of 1920."

BY-LAW made by the Gampola Urban District Council, under section 164 (2) of "The Local Govern-ment Ordinance, No. 11 of 1920," and approved by the Local Government Board and confirmed by the Governor by virtue of the powers vested in him by section 164 (3) of the Ordinance and by Article 93 of the Ceylon (State Council) Order in Council, 1931.

CHAS. BATUWANTUDAWE,

Minister for Local Administration.

Colombo, August 8, 1933.

BY-LAW.

Any contravention of any by-law, enacted under the provisions of "The Local Boards' Ordinance, 1898," by the Local Board of Gampola, and deemed to be in force within this area by virtue of section 247 of "The Local Government Ordinance, No. 11 of 1920," shall be an offence punishable with a fine not exceeding Rs. 20 and in the case of a continuing offence with an additional fine not exceeding Rs. 5 for every day during which the offence is continued after conviction or after written notice from the Chairman of such contravention.

A.L. 152/31

THE CONTAGIOUS DISEASES (ANIMALS) ORDINANCE, 1909.

IT is hereby notified in terms of section 6 of the regulations under section 9 (19) of the Contagious Diseases (Animals) Ordinance, 1909, appearing in the Government Gazette of June 10, 1932, that—

- From and after September 1, 1933, the number of sheep and goats that may be landed during the period of a month shall be 4,000.
- This number will, if considered necessary, be revised at a period of 6 months beginning from the date hereof.
- Paragraph (1) of the Notification dated October 10, 1932, appearing in Gazette No. 7,949 of October 21, 1932, is hereby cancelled.

D. S. SENANAYAKE,

Minister for Agriculture and Lands. The Ministry of Agriculture and Lands,

Colombo, August 1, 1933.

List No. 2a.

HIGHWAYS SUITABLE FOR USE BY LORRIES OTHER THAN TRAILERS.

The Motor Car Ordinance, 1927.

Regulations for the respective areas enumerated in the schedules hereto made by the Governor by virtue of the powers vested in him by sections 6 and 58 of the Motor Car Ordinance, 1927, and by Article 93 of the Ceylon (State Council) Order in Council, 1931.

By His Excellency's command,

MOHD. MACAN MARKAR, Minister for Communications and Works.

Colombo, June 27, 1933.

€.

Regulations.

 (a) These regulations shall come into operation on August 11, 1933.
 (b) From and after the afore-mentioned date the regulations published in "Gazette" No. 7,934 of July 8, 1932, shall stand rescinded and all other by-laws, orders, rules, and regulations relating to the use of highways by lorries and kept in force by and deemed to be regulations under the Motor Car Ordinance, 1927, in so far as they are inconsistent with these regulations, shall cease to have effect.

The highways Outside Colombo specified in Schedule A are hereby declared to be suitable for use by Lorries other than Trailers, subject to the conditions or restrictions contained in the said schedule and hereby imposed in respect of the use of any particular highway or part thereof, and provided that :-

 (1) the maximum weight of the lorry when fully loaded and equipped shall not exceed six tons in the case of four-wheeled lorries and seven tons in the case of six-wheeled lorries; and
 (2) the maximum axle load shall not exceed four tons in the case of four-wheeled lorries and three tons in the case of six-wheeled lorries.

The highways Outside Colombo specified in Schedule B are hereby declared to be suitable for use by Lorries other than Trailers or six-wheeled Lorries, subject to the conditions or restrictions contained in the first column of the said schedule and hereby imposed in respect of the use of any particular highway or part thereof, and provided that :---

(1) the maximum weight of the Lorry when fully loaded and equipped shall not in any case exceed the weight

specified in the corresponding entry in the second column of the said schedule ; and

(2) the maximum axle load shall not exceed three tons.

4. The highways Outside Colombo specified in Schedule C are hereby declared to be suitable for use by Lorries other than Trailers or six-wheeled Lorries, subject to the conditions or restrictions contained in the first column of the said schedule and hereby imposed in respect of the use of any particular Highway or part thereof, and provided that the maximum weight of the lorry when fully loaded and equipped shall not in any case exceed the weight specified in the corresponding entry in the second column of the said schedule.

SCHEDULE A.

Western Province. No. Road Authority. Approach roads to Goods Sheds, Alutgama, Beruwala, Kalutara South, and 1 P. W. D. Padukka Do. 2 Approach road to Goods Shed and Passenger Station, Moratuwa Approach roads to Passenger Stations, Alutgama, Beruwala, Kalutara North, Kalutara South, Katukurunda, Lunawa from Galle road up to but not across bridge (2 tons allowed from Railway Station up to and across bridge), Padukka, 3 Do. Paiyagala North, Panadure, and Wadduwa Do. Chatham street extension . . 5 Do. Colombo-Avissawella road (viâ Urugodawatta) 6 Colombo-Kalutara-Bentota road (speed on Dehiwala bridge at Municipal boundary Do. . . not to exceed 4 miles per hour) with the exception of the Old Colombo-Galle road at Panadure between its Northern junction with the new Duplication road and its junction with Fifth Cross road Do. Colombo-Kandy road Dematagoda-Wellampitiya road Etanamada-Jawatta road 8 Do. 9 Do. Horana-Alutgama road (with the exception of the Anguruwatota ferry on which $2\frac{1}{2}$ tons only are allowed) 10 Do. 11 U. D. C., Panadure Main street (portion of old Colombo-Galle road within the Urban District Council limits, Panadure) 12 P. W. D. Minuwangoda-Gampaha road between Miriswatta junction and Gampaha . . 13 Do. Panadure-Ingiriya road (from Panadure up to the 4th milepost only) • • Do. 14 . . Road from Colombo to Hanwella viâ Homagama (High Level road) . . 15 Do. Urugodawatta road . . Central Province. 16 P. W. D. Annfield road . . 17 Approach road to Goods Shed, Matale Do. . . Approach road to Passenger Station, New Peradeniya 18 Do. . . Do. Approach roads to Goods Sheds and Passenger Stations, Nuwara Eliya, Pera-19 deniya Junction, Kandy, Gampola, Hatton, Kotagala, Nanu-oya, Nawalapitiya, Talawakele, Ulapane, and Watagoda 20 Do. Approach road to Maskeliya Fospital 21 Do. Bathford Valley road . . 22 Do. Colombo-Kadugannawa-Peradeniya-Kandy road • • 23 Do. Dikoya-Glentaffe road Duckwari-Cottaganga road Gampola-Lantern Hill road (up to Sinhapitiya estate factory road only) 24 Dó. • • · . $\mathbf{25}$ Do. Gampola-Nawalapitiya road (up to Simaphaya estate factory four only) Gampola-Nawalapitiya road (speed not to exceed 4 miles per hour over the arched bridge near 181 milepost at Ulapane and at 191 milepost) Hatton-Talawakele road 26 . . Do. 27 Do. . . 28 Do. Kandy-Gampola-Pussellawa road ۰. . . 29 Kandy-Rangalla road viâ Dumbara Valley, Rajawella, and Teldeniya Do. • • 30 U. D. C., Gampola Malabar street 31 Nawalapitiya-Hatton-Maskeliya road to the 331 milepost (with the exception of the bridge on the 5th mile on which the maximum weight allowed is 4 tons) P. W. D. 32 Nawalapitiya-Kotmale road (to Talawakele) \mathbf{Do} 33 U. D. C., Hatton-Dikoya Nursing Home road from District Judge's bungalow junction up to the point where it meets the Dimbulla-Dikoya main road (except lorries without pneumatic tyres whose tare weight must not exceed 1½ tons) . W. D. Peradeniya-Deltota road 35 U. D. C., Hatton-Dikoya Recreation ground road (except lorries without pneumatic tyres whose tare weight must not exceed 11 tons)

A 2

22	2
	22

١

.

No.			R	loa	d Aut	hority.		
36	• •	1	Р. W					Talawakele-Lindula-Agrapatana road
37					Do.		••	Talawakele-Watagoda road (up to the turn off to Watagoda estate factory)
38	• •				Do.		••	Tispane road
39	••	,			Do.	-	••	Wattegama-Elkaduwa road Wattegama Railway Station <i>viá</i> Madulkele to Bambara-ela
40	• •	•			Do.		••	Wattegama viá Teldeniya to Nugatenne Gap
41	• •	•			Do.		••	
								Southern Province.
42	•		\mathbf{P}_{i}	N.	7. D.		••	Approach roads to Goods Sheds, Ambalangoda, Hikkaduwa, Weligama, Matara,
								Dodanduwa, and Galle
43	•	•			Do.	-	••	Approach road to Goods Shed and Passenger Station, Gintota Approach roads to Passenger Stations, Induruwa, Ambalangoda, Hikkaduwa,
44 ·	•	•			Do.		••	Dodanduwa, Galle, Talpe, Ahangama, Weligama, Kamburugamuwa, Matara,
								Kosgoda, and Balapitiya
45					Do.		••	Broadway (new entrance road to Matara)
46		• 1			Do.		••	Colombo-Bentota-Matara road (gross weight of vehicles not to exceed 4 tons at
								4 miles per hour over Balapitiya bridge on the 51st mile, Hikkaduwa bridge on the 61st mile, Pol-oya bridge on the 83rd mile, and Mirissa bridge on the 94th
					-		÷.,	mile)
47					Do.			Customs road, Dodanduwa
48	:	:			Do.			Customs road, Galle
49	•		•		Do.		, [.]	Deniyaya-Hayes road
50	•	•			Do.		· • •	Galle-Akuressa road (except bridge No. 4/1 on which only 4 tons are allowed at
	÷				n.			4 miles per hour) Galle-Udugama road
$51 \\ 52$	•	•	-		Do. Do.		••	Lewaya road, Hambantota
53	•	•			Do.		••	Matara-Akuressa-Viharahena road
54	:	•			Do.			Matara-Tissa road viá Tangalla, Hambantota, and Andalla up to the 5th milepost
	-				-			of the Wirawila-Kirinda road (gross weight and speed of vehicles not to exceed
					-	-		4 tons and 4 miles per hour over Dikwella bridge on 113th mile)
55		•	3.5	a	Do.		••	Pallimulla deviation at Matara
55/	ι.	•	IVI. (U.,	Galle		••	Sea street (within M. C. limits, Galle)
								North-Western Province.
. 56		•	P . V	V.	D.	-		Approach roads to Goods Sheds, Madurankuli, Mundal, Palavi, and Puttalam
57		•			Do.		••	Approach roads to Passenger Stations, Madurankuli, Mundel, Palavi, and Puttalam
58	•	•			Do.		••	Road from the Petrol Service Station at Polgahawela to Kegalla
								Province of Uva.
59			Р. 1	N	D			Approach road to Arrack Warehouse, Bandarawela (speed not to exceed 4 mil
00	•	•		• •	<i>D</i> .		••	per hour)
60					Do.			Approach road to D. F. O's Office, Haputale
61	•	•			Do.		••	Approach roads to Goods Sheds, Ella, Badulla, and Haputale
62	•	•			Do.		• •	Approach road to Goods Shed and Passenger Station, Hali-ela
63		•			Do.		• •	Approach road to Hospital, Haputale
64 65	•			•	Do. Do.		••	Approach roads to Passenger Stations, Ella, Badulla, Haputale, and Demodera Approch road to oil installation, Haputale
66		-			Do.			Badulla-Bibile road
67					Do.		•••	Bandarawela-Badulla road
68		•			Do.		• •	Bandarawela-Haputale-Haldummulla road (speed not to exceed 4 miles per hour
				•				over culvert $22/16$ on Bandarawela-Haputale road temporarily restricted to
69			•		Da			2 tons) Bordorswele Leengebewele Peopegale road
70	•	•			Do. Do.		••	Bandarawela-Leangahawela-Poonagala road Bandarawela-Welimada road
71					Do.			Dikwella-Madulla road
72		•			Do.			Haldummulla-Koslanda-Wellawaya-Moneragala road (speed not to exceed 4 miles
								per hour across bridges between the 122nd and 123rd mileposts and across
79					D -			bridge No. 22/1 and 3 tons only maximum weight allowed)
73 74	•	•			Do. Do.		••	Koslanda-Poonagala road Kumbalwela-Passara road
75					Do.	1.1	•••	Naula-Spring Valley road
76		•			Do.		•••	Passara-Madulsima road
								Province of Sabaragamuwa.
	,							
77 78		••	Р.	vv	. D. Do.		••	Approach road to Goods Shed, Kahawatta Approach road to Goods Shed and Passenger Station, Opanake
79		•••			Do. Do.		••	Approach roads to Ratnapura Passenger Station, Opanake
_		-					••	exception of Church road)
- 80		••			Do.		• •	Colombo-Kegalla-Kandy road
.81		••			Do.	-	••	Dehiowita-Deraniyagala road up to the 8th milepost
- 82		••			Do.			Ellearawa-Pinnawela road (up to the 6th milepost only)
83 84		•••			Do. Do.		••	Ellearawa-Pinnawela branch road (from the 6th to the $9\frac{1}{2}$ milepost only) Karawanella-Glenella road
8					Do.	1 A		Pelmadulla-Rakwana road
8	3	••	•		Do.		••	Rakwana-Bulutota road vid bazaar up to the river bridge
87	7	••			Do.	•	• -•	Ratnapura-Pelmadulla-Balangoda road from the 55th milenost up to the Kerner
,								ganaoia junction at the 87+ milebost. (Note - Export between the hermony
								II I.M. and 4.00 A.M., 101110S MOVING towards Balangoda must measured with
								Lispidiado Toau and Cross street, hathanning and not through Main start and
								those travelling to a reverse direction must proceed via Cross street, Esplanade road, and on to Main road at the Clock Tower junction)
8	3	••			Do.	· .	•••	Road from Kegalla to the petrol service station at Polgahawela
								SCHEDULE B. Wastern Dury
					-			Western Province.
				· r				Column I. Column II.
	ю.		_			uthority.		Tons
8		••	Р.	W	7. D.		••	Agalawatta-Kalawellawa road
.9	U 0a	••			Do.		••	Agalawatta-Lathpandura road
9		•••		 - 4-	Do. Do.		••	Approach roads to Excise Buildings, Kalutara North
2			•		<i></i>		••	Approach roads to Goods Sheds, Gampaha and Veyangoda 4

• 1

0.	Road Authority.	Column I. Colu	umn I. Toj
)2	P. W. D.	. Approach roads to Goods Sheds and Passenger Stations, Ja-ela, Kandar	
	_	Katunayake, and Kochchikade	4
93	Do. Do	Approach road to Mount Lavinia Hotel (Hotel road)	4
)4	Do.	Approach roads to Passenger Stations, Egoda Uyana, Angulana from Ga road up to, but not across, bridge (only 2 tons allowed from Passeng	
		Station up to and across bridge), and Ambepussa	:
5 🔨	Do.	. Approach roads to Passenger Stations, Dehiwala, Gampaha, Hunupiti	ya,
		Kelaniya, Kosgama, Mirigama, Mt. Lavinia, Negombo, Seeduwa, Veya	
6	Do.	goda, Waga, and Homagama	4
7	Do.	Approach roads to public buildings, Negombo town	•••
8	Do.	. Approach road to Public Works Office and Yard, Panadure	:
9	U. D. C., Kalutara	Circular road south up to the Public Works Department Office (Kaluta	
0	P. W. D.	North) Colombo <i>viá</i> Negombo to Toppuwa (with the exception of the Toppu brid	••• i
• ••	1. W. D.	on which only $3\frac{1}{2}$ tons are allowed at 4 miles per hour).	·
1	Do.	Coprahandiya road	•• 4
2	Do.	Cotta-Padukka road (speed not to exceed 4 miles per hour over the timbe	er-
n	D-		••••
3 4	Do. Do.	Cotta road Dodangoda-Tebuwana road (from Dodangoda up to the 3rd milepost only)	:
5	Do.	Ekala-Gampaha road	
6	U. D. C., Kalutara	First Chase street (Kalutana North)	
7	P. W. D.	Galagedara-Horana road	:
8'	Do. Do	Hanwella-Labugama road	••• 4
9 0	Do. Do.	Hiripitiya Quarry road Horawela-Moragala road	4
, i	Do.	Hunupitiya-Hendala road (junction with Negombo road to Hunupitiy	va va
		Railway Station)	••• 4
2	Do.		5
3	Do.	Kalawellawa-Bellapitiya road	:
	Do. Do.	Katukurunda-Nagoda-Matugama-Agalawatta road Kelaniya-Mudungoda road to Biyagama at 12th milepost	••• •
· · ·	Do.	Kirimetiya-Yala road	••• •
·	Do.	Kochchikade-Halpe road	:
3	U. D. C., Moratuwa	Koralawella road (within the U. D. C. limits, Moratuwa)	:
	P. W. D.	Kosgama-Pugoda road (no bridge over the Kelani-ganga) Lathpandura-Baduraliya road (from Lathpandura to the 61 milepost at th	
)	Do.	turn off to Magura only)	ne :
•••	Do.	Madampella Quarry road	
	Do.	Mahahununitiya-Mugurugampola road	
• • •	$\mathbf{Do},$	Minuwangoda-Gampaha road (6 tons allowed between Miriswatta junctic	
	Da		:
· · ·	Do. Do.	Mipe-Bope road Mirigama (Railway Station) up to but not across the Giriulla bridge of	••• 4 010
•••	1 0.	which only $2\frac{1}{2}$ tons are allowed, one lorry to be on the bridge at one time.	
3	Do.	Moratuwa-Piliyandara road	
ξ	Do.	Nagoda-Tebuwana road	••••
3	Do.	Negombo-Giriulla road (not including Giriulla bridge on which only $2\frac{1}{2}$ tor are allowed and one lorry to be on the bridge at one time)	
	Do.	Negombo-Veyangoda road	•• •
	Do.	Nugegoda-Piliyandara road (31 tons allowed from Kohuwela junction	
		U. D. C. limits, Dehiwala-Mt. Lavinia).	:
••	U. D. C., Kalutara	Old Ferry road (Kalutara North)	:
	P. W. D.	Padukka-Bope-Ingiriya-Nambapana road (with the exception of the brid on the 22nd mile on which the maximum weight allowed is 3 tons)	
	Do.	Panadure-Ingiriya road (from Panadure to 4th milepost 6 tons) and fro	' m
	20.	the 4th milepost to Ingiriya (3 tons allowed at 4 miles per hour over t	he
		Bolgoda bridge on the 5th mile)	••
••	Do.	Pasyala-Attanagalla road	••
••	Do.	Pasyala-Mirigama road (only one 3-ton vehicle to run at a time over brid No. 3/7 on the 3rd mile)	
• • •	Do.	Piliyandara-Diggala ferry road	••
	Do.	Piliyandara-Pokkunuwita road	•••
А	Do.	Sayakkaramulla-Badalgama road	••
••	U. D. C., Kalutara	. Second Cross street (Kalutara North)	•••
••	U. D. C., Panadure	South Coast road from junction of Colombo-Galle road up to Main stre	
••	U. D. C., Moratuwa	(within the U. D. C. limits, Panadure)	•••
••	U. D. C., Panadure	Tantirimulla road (within the U. D. C. limits, Panadure)	••
••	P. W. D.	Tebuwana-Anguruwatota road	••
••	Do.	Tebuwana-Neboda road	••
•••	U. D. C., Kalutara U. D. C., Panadure	Temple road up to arrack warehouse No. 1 (Kalutara North) Third Cross street (within the U. D. C. limits, Panadure)	••
•••	P. W. D.	Urapola-Hanwella road (from Urapola to 8th milepost)	••
•••	Do.	Udugampola Divulupitiya road (from Udugampola to the 5th milepost on	ıly)
••	Do.	Veyangoda-Ruwanwella road	
	Do. Do	Walbotale Keenadeniya road Waliwariya Wala mad (from Waliwariya to Badamana)	••
) 	Do. Do.	Weliweriya-Weke road (from Weliweriya to Radawana) Yakwala-Radawana road	••
•••	Do.	Yogadamulla Quarry road	••
-		Central Province.	••
3	D. R. C., Matale		
ί	P. W. D.	Alwatta Watagoda minor road Approach roads to Passenger Stations, Matale and Mahaiyawa	••
	Do.	Approach roads to Goods Sheds and Passenger Stations, Rozelle, Katugasto	 ota.
		and Watawala	•••
5			••
5 5	Do.	Brookside High Forest road	••
• • •	Do. Do.	, . Carolina-Osborne road :	
•••		Canalina Onhama wood .	•••

PART I. (GENERAL) - CEYLON GOVERNMENT GAZETTE - AUG. 11, 1933

	•		Column I. Colu	umn
0.	Road Authority.			$\mathbf{T}_{\mathbf{C}}$
58	P. W. D.	••	Craighead-Somerset road	••
59	Do.		Dambulla-Habarana road	•••
30	Do. •		Deltora-Hewaneta-Turkingasgotta road	· •
31	Do.	••	Duckwall Dalaar to remain obtate	• •
62	Do.		Elkaduwa-Hunugalla road	••
63	Do.	• •	Daulagala road with the exception of the section between the 5th milestor	10
			and Embilimigama	•••
64	Do:	••	Galahenewatta-Yatawatta-Madurugoda road from the 22nd to 30 ³ / ₄ milepo	st
65	Do.	••	Glenlyon-Preston road (speed not to exceed 3 miles per hour over Torringto	m
1 - E	•		bridge)	••
66	Do.	••	Gorge Valley road :	
	-		(a) Up to but not across Henfold bridge	· •
			(b) From, but not across, Kowlahena bridge to end of road	••
0.M	Do.		High Forest-Bramley road	
87 · · ·	U. D. C., Gampola		Illawatura road	
38 69	P. W. D.		Iriyagama-Aladeniya road	
59 89A	Do.	••	Kadugannawa-Alagalla road	
	D. R. C., Matale	••	Kaikawella-Magallewa minor road (first section up to $1\frac{3}{4}$ milepost)	
70	P. W. D.		Kalalpitiya-Ukuwela road	
71		••	Kandy-Ampitiya road	
12	Do.	••	Kandy-Matale-Nalanda-Dambulla road :	••
73	Do.	• •		
			(a) Kandy to 31st milepost, Nalanda-oya bridge (with the exception of the	\mathbf{he}
	•		Katugastota bridge, on which the maximum weight allowed is 3 to	ns)
			(b) 31st milepost to Dambulla	••
				~ .
4	Do.	••	Kandy-Rikiligasgoda-Padiapelella-Mulhalkele road with the exception	of
•	• -		Mulhalkele bridge, Kurundu-oya	••
5	Do.	• •	Katugastota-Galagedara road	••
6	Do.		Katugastota-Madulkele road :	
	• •		(a) The te Medenall's investing 02 will use t	
	•		(a) Up to Madawella junction, $6\frac{3}{4}$ milepost	••
			(b) $6\frac{3}{4}$ milepost to $7\frac{1}{4}$ milepost	••
	•		(c) $7\frac{1}{4}$ milepost to $9\frac{1}{4}$ milepost \ldots	••
7 .	Do.		Lady McCallum's drive and St. Andrew's drive	
		••		••
8	Do. Do	• •	Lawson street (Nuwara Eliya)	•
9	Do. Do	• •	Lindula-Nanu-oya-Nuwara Eliya road	• •
30	Do.	••	Madulkele-Kabaragala road	•••
31	Do.	••	Maskeliya road comprising Norwood-Upcot and Upcot-Cruden-Maskeli	iya
	~		roads	
32	- Do.		Matale-Udupihilla road from Trincomalee street junction up to the brid	ige
	_ ·		near the District Engineer's bungalow	•••
33	Do.	• •	Lake road (from the War Memorial, Nuwara Eliya, to junction at 50th milepo	⊮st,
			Badulla road junction)	••
34	U. D. C., Gampola	••	Mount Temple, Quarry road	•••
35 .	P. W. D.	• •	Nawalapitiya-Dolosbage road	· ·
36	Do.	• •	New Bazaar street (Nuwara Eliya)	••
37	Do.	• • •	Norton-Luccombe road, miles 1 to $8\frac{1}{2}$	••
88	Do.	• •	Norwood bridge-Campion road	••
39	Do.	••	Nugatenna-Bintenna road from Nugatenna up to the 27th milepost only	••
90	Do.	• •	Nugatenne-Deanstone branch road	••
91	Do.	• •	Nuwara-Eliya-Uda Pussellawa road	••
92	Do.	• •	Nuwara Eliya-Welimada road	••
93	Do.	•••	Oonanagala-Madulkele road (Public Works Department)	••
94 ∴	Do.	• •	Padiyapelella-Ellamulla road	••
95	Do.	••	Palapatwela-Galawela road up to the $36\frac{1}{2}$ milepost	••
96	Do.	• •	Pupuressa road	••
97	Do.	• •	Pussellawa-Ramboda-Nuwara Eliya road (with the exception of brid	lge
· . ·	6 4		No. 34/8 on the 34th mile over which the gross weight and speed of vehic	les
			are restricted to $2\frac{1}{2}$ tons and 4 miles per hour respectively)	
98	Do.		Queen's Cottage to Hawa Eliya viá Kachcheri corner	
99	Do.	••	Rattota-Gammaduwa road	
. 00	Do.	••	Rattota road from junction with Kandy-Dambulla road to Rattota only	
91 ·	U. D. C., Matale	••	Rattota road within the administrative limits of the Urban District Counc	cil,
			Matale	••
02	U. D. C., Gampola	••	Recreation ground road (now known as Whitehorn road)	••
03	Do.	••	Rubbish Depôt road	••
04	Do.	••	Slaughter House road	
D5	P. R. C., C. P.	••	Talatu-oya-Kirimetiya estate road	
06	P. W. D.	••	Talawakele-Watagoda road from the turn off to Watagoda estate factory	to
			watagoda	•••
07	U. D. C., Matale	••	Trincomalee street, Matale	
08		• •	Uda Pussellawa road junction to Brewery, Nuwara Eliya	
09		••	Ulapana-Riverside road	
10	D. R. C., Kandy	••	Vellaioya-Shannon estate cart road (only pneumatic tyred lorries allowed)	
11	P. W. D.	••	wanana road	
12	Do.	••	Wanarajah branch road up to but not over Castlereagh bridge (across brid	100
			and up to Osborne factory 2± tons)	•8°
13	- Do.	••	Watagoda-Tawalantenna road :	• :
	-	• •	(a) Tawalantenna to Pundaluoya (with the exception of the Sangilipala	am
			bruge on which only z tons are allowed at 4 miles per hour-only c	one
			tony to be on the bridge at one time)	
			(b) Watagoda to Pundaluoya	••
14	. Do.			••
	, D0,	••	Wattegama to Ukuwela Railway Station, and thence to the 14th milepo	ost,
15	D. R. C., Matale			
15 .	e er er v. v. maraio	•.•	Yatawatta Selagama factory minor road (from junction with the Pub Works Department road at Vatarration	olic
	1	~	The side of the second se	
. •	/		- factory—Total length $1\frac{1}{2}$ miles—speed not to exceed 10 miles per hour)	.na ••

1224

k

Southern Province.

				Southern Province.	
				Column I.	Column II.
No.		Road Authority.			Tons.
216	••	D. R. C., Galle		Approach roads to Goods Sheds, Induruwa, Kosgoda, Balapitiya, Talp	e, and
		,		Ahangama	3
217	••	U. D. C., Matara	••	Approach road to Goods Shed, Kamburugamuwa	5
218	••	P. W. D.	••	Ambalangoda-Elpitiya road Beliatta-Tangalla road	$ 4\frac{1}{2}$
219 220	••	Do. Do.	••	Dikwella-Beliatta road (speed over Godakumbura bridge on the 7th mi	le not
440	••	D0.	••	to exceed 4 miles per hour)	4
221	••	Do.		Galle-Baddegama road (speed not to exceed 4 miles per hour over bridg	
				the 9th milestone)	3
222	••	M G G-II		China Garden Front road between Wackwella road and Havelock road	-
$\begin{array}{c} 223 \\ 224 \end{array}$	••	M. C., Galle Do.	••	Cripps road (from Hirimbura road to the metal quarry)	5
225	•••	Do.		Fort—Roads within the circle formed from the Old Gate comprising p	
	,			(i.) Hospital street from the Old Gate to the junction of Pedlar street	ət, (ii.)
				Pedlar street from Hospital street to junction of Church street, (iii.)	
000		7		street from Pedlar street to Queen street, (iv.) Queen street	5
$\begin{array}{c} 226 \\ 227 \end{array}$	••	Do. Do.	••	Leyn Baan street from the Old Gate to Leyn Baan Cross street Leyn Baan Cross street	5
228	•••	Do. Do.		Lighthouse street and Middle street from the New Gate to the Public	
				Department Yard	5
229		Do.		Rampart street from Hospital street to Messrs. Volkart Brothers' Yard	
230	••	Do.	• •	Fowl Market road	5
$\begin{array}{c} 231 \\ 232 \end{array}$	••	P. W. D.	•••	Hambantota-Wellawaya road from Andalla to Tanamalwila	$ \begin{array}{ccc} $
232	••	M. C., Galle Do.	•••	Havelock road Hirimbura road up to, but not across, bridge $(2\frac{1}{2}$ tons allowed over brid	
234	•••	Do.	••	Jail road	5
235	••	D. R. C., Galle	••	Madampe-Gonapinuwala District Road Committee road (the first 33	
		Moore	-	only commencing from the Madampe junction)	3
$\begin{array}{c} 236 \\ 237 \end{array}$:;	M. C., Galle Do,	••	Road from Customs road to New Gate Talbot Town road between Colombo-Galle road and Wackwella road	$ \ldots 5 $
237	• •	.Do. Do.	•••	Wackwella road from Havelock road to the Colombo-Galle road	5
239		Do.		Ward street	5
240	••	P. W. D.	••	Weligama-Tellijjawela road (up to the 2nd milepost only)	
241	•.•	Do.	••	Weligatta-Bundala road (speed not to exceed 4 miles per hour over	bridge
242		Do.		No. 1 on the 9th mile) Wirawila-Kirinda road (from the 10‡ milepost to Kirinda)	3
414	••	.	. • •	wirawna-isininda foad (ifoin the for innepost to isininda)	
		•			
		•		Northern Province.	
243	••	P. W. D.		Approach road to Goods Shed, Jaffna	3
244	••	Do.	••	Jaffna-Elephant Pass road (miles $166\frac{1}{2}$ to $199\frac{1}{2}$)	3
245	••	Do.	••	Jaffna-Kankesanturai road (miles 1 to $11\frac{1}{2}$), except the portion be Hospital road and Manipay road	etween
246		Do.		Jaffna-Karativu road (from the 9th milepost up to 14 ¹ / ₄ milepost only	
-10	••	20.	•••	including ferry)	3
247		Do.		Jaffna-Palali road (miles 1 to 10.75)	3
248	••	Do.	••.	Jaffna-Point Pedro road (miles 1 to 21)	3
$\begin{array}{c} 249 \\ 250 \end{array}$	••	Do. Do.	••	Jaffna-Punnalai road (miles 1 to 10½) Stanley road	·· 3 ·· 3
200	••	D0.	••	Stanley Ioau	··· · ·
				Eastern Province.	
251		DWD		Approach roads to Passenger Stations, Batticaloa (from Coast road nor	thand
201	••	P. W. D.	••	(2) from Kalmunai along Dhoby street and First Cross street), Eravu	ur. and
				Trincomalee	3
252	• •	Do.	••	Bar road, Batticaloa	3
253	••	Do.	••	Batticaloa-Kalkudah road Batticaloa-Bibile road (Eravur to boundary of Province of Uva)	. 3
$\begin{array}{c} 254 \\ 255 \end{array}$. .	Do. Do.	. 	Coast road north, Batticaloa to Trincomalee, miles 1 to 21 (Valaichcher	nai) 3
256	••	Do. Do.	••	Coast road south, Batticaloa to Arugam Bay, miles 1–24, Kalmunai (only 2
	-	,		tons allowed beyond the 24th milepost)	3
257	••	Do.	••	Gravets road, Trincomalee	3
258	••	Do.	••	Kalkudah road	3
259 260	••	Do. Do.	••	Kalkudan-valaichchenai road	3
261	•••	Do. Do.	••	Kalmunai Sea View road	3
262	•••	Do.		Pottuvil-Moneragala road	3
263		Do.	••	Trincomalee-Horowapotana road (up to the 25th milepost)	
264 265	••	Do.	••	Trincomalee-Kuchchaveli Yanoya road (up to the 4½ milepost)	3
265	••	Do.	••	Valaichchenai Loop road	3
				North-Western Province.	
		· · · · ·			1.0
266	••	P. W. D.	••	Alawwa-Dampelessa road	4
267	••	Do.	••	Approach roads to Goods Sheds, Battulu-oya, Bangadeniya, Chilaw, I palliya, and Nattandiya	Sakka- 3‡
268	• -	Do.		Approach roads to Goods Sheds, Bolawatta and Lunuwila	··· 3
269	•••	Do.		Approach road to Good Shed, Kurunegala	$ 4\frac{1}{2}$
270	••	Do.	٠	Approach road to Goods Shed, Madampe	4
271	••	Do.	••	Approach roads to Passenger Stations, Battulu-oya, Bangadeniya, (
272		Do.		Rakkapalliya, and Nattandiya Approach roads to Passenger Stations, Bolawatta and Lunuwila	$3\frac{1}{2}$
273	••	Do.	•••	Approach road to Passenger Station, Kurunegala	
274	•••	Do.		Approach road to Passenger Station, Madampe	4
275	••	Do.	••	Bazaar street (Kurunegala)	$ 4\frac{1}{2}$
$276 \\ 277$ -	••	Do. Do	••	Bo-tree road, Chilaw	$ 3\frac{1}{2}$
277 - 278	••	Do. Do.	••	Chilaw-Hettipola road	$3\frac{1}{2}$ $3\frac{1}{2}$
279	•••	Do.	•••	Circular road	

1226 ·

				Column I.	Ca	lumn .
0.		Road Authori	÷ .			To
30	•	D. R. C., Kurun	egala	Dambadeniya-Labuyaya road (a length of approxi from junction with P. W. D. road at Dambadeni	imately 24 miles only, v	71 Z.,
		- · ·		near the 4th milepost to $4\frac{1}{2}$ milepost)		4
81 .		P. W. D.		Edinburgh street	••	4
	•	U. D. C., Kurur	egala	Esplanade street ·· ··	••	4
	•••	P. W. D.		Galagedara-Kurunegala road	••	·· 4
		Do.	••	Getuwana Circular road	•• /	•••
		Do.		Kachcheri road (Puttalam)	••	
		Do.	••	Kammala-Dankotuwa road.	· · .	
7		Do.		Kandahapola-Rambawewa road (first 3 miles only)	:
8		V. C.	••	Kattipillagolla-Deduru-oya road (a length of appro-	ximately one mile only,	/1 Z .,
				from near the 12th mile on Mallowapitiya-Ran	nbodagalla Branch roac	
				Katipillagolla to Deduru-oya)	· · · · · · · · · · · · · · · · · · ·	•••
9	. 2	P. W. D.	••	Kuliyapitiya-Hettipola road (only $2\frac{1}{2}$ tons allow		
		D		bridges and speed not to exceed 4 miles per hou Kurunegala-Dambulla road (up to the 22nd mile)	r) 	
0	••	Do.	••		• •	
-	••	Do.	••	Kurunegala-Narammala road Kurunegala-Wariyapola road (with the exception	of the Maguru ova bri	dae .
2	••	Do.	••	on which the maximum weight allowed is 2 tons	s)	uge
2		Do.		Maharagama-Polgahawela road		
	••	D0. D0.	••	Maharagama-ruganawera road	•••	•••
~	••	D0. D0.	••	Manowaphiya-hambouagala Toaci	••	
~		Do.	· · · ·	Mawatagama-Barandara road (first 2 miles only)		
	••	Do.		Nikaweratiya-Nikawewa road	- ••	••
~	•••	Do.		Palavi-Kalpitiya road (from Palavi to Etalai)	• •	
-	••	Do.		Pannalai-Kuliyapitiya road.	••	
		Do.		Puttalam-Wariyapola road		••
) 1	••	· Do.		Puttalam-Kalaoya road (2 tons only allowed over	Kala-oya bridge)	••
2		U. D. C., Kuru	egala	Rajapehilla road		••
)3	••	P. W. D.	• • •	Road from Kurunegala to the Petrol Service Stat		
				allowed from the Petrol Service Station at Polga	ahawela to Kegalla)	••
)4	••	Do.	· · ·	Salt Store road (Puttalam)	••	••
)5	••	U. D. C., Kuru	0	Saunders street	- J Second Second	••
)6	••	Do.	••	Section of Morris street between Puttalam road an	a saunders street	•••
07	••	P. W. D.	••	Service road (Puttalam)	••	
08	••	Do. Do	••	Talgodapitiya-Yatawatta road (miles 0 to 7.70)	••	••
)9	••	Do.	• •	Thambagala road :		
				(a) First half mile only up to the junction	with Kakkapalliya Sta	
				approach road		
			-	(b) From the 2nd half mile to the 2nd milepost (with the exception of los	
		•	•	without pneumatic tyres)	••	••
10	••	Do.	••	Toppu viá Dankotuwa, Giriulla, Narammala, and		
10a		Do.	• •	Toppu-Madampe road (from Dankotuwa to Natta	• •	••
11	••	Do.	••	Toppu-Marawila-Chilaw road	••	••
12	••	Do.	••	Vilkatupota-Ganewatta	• •	••
13	••	Do.	••	Villu road	• •	•• *
14	••	Do. Do	••	Wariyapola-Hettipola road	••	••
15	••	Do.	••	womapuwa-ixirimetiyana road	••	••
				Mouth Class 1 D		
		*		North-Central Province.		
16	• •	P. W. D.		Approach road to Goods Shed, Anuradhapura		
17		Do.		Approach road to Passenger Station, Anuradhapu	 ra	••
18		Do.		Habarana-Topawewa road up to the 27th mile	••	••
19	••	Do.		Horowapotana to Eastern Province boundary nea	r the 87th milepost	
20		Do.		Maradankadawela-Habarana road	· · · ·	
21	• •	Do.		Kekirawa-Eppawela road (miles 0 to $14\frac{1}{4}$) .	••	••
22	• •	Do.	••	Kituluttu viá Habarana to boundary of Central P	rovince	
				•	•	
				Province of Uva.		
		D 117 D			· .	
23	•.•	P. W. D.	••	Ambawela road Approach road to Goods Shed and Passenger Stat	ion Director	••
$\begin{array}{c} 24 \\ 25 \end{array}$	••	Do. Do.	••	Bibile-Alutnuwara road up to the 5th milepost	non, Diyatalawa	••
25 26	••	Do.	••	Bible-Batticaloa road to Eastern Province bound		••
20 27	•••	Do. Do.	••	Bibile-Medagama-Moneragala road	ary only	••
28		Do. '	,	Dikwella-Welimada road (from the 79 ¹ / ₄ milepost	un to the Henriliala	 ideo
	- •	£ 0.		near the 68 ³ milepost)	•	•
29		Do.		Diyatalawa-Bandarawela (Boer) road from its jun	ction with the Banda	·· zole
		201	••	Haputale road to the Amplitigoda estate factor	V 7	
330		Do.		Haldummulla-Wellawaya road from the 122nd to	123rd milenosta	· ·
-		,	• •	to exceed 4 miles per hour over bridges	reord mineposts-speed	106
331	•••	Do.		Halpe 99 ¹ / ₂ milepost to Haldummulla	•• .	••
33 2	• •	Do.		Moneragala-Pottuvil road	••	••
333	••	Do.	• •	Roehampton-Divatalawa road from the junction	with the approach roa	d to
				the Kallway Station, Divatalawa to 3.80 miles	. with the approach roa	
334	••	Do.	• •	Welimada-Nuwara Eliya road	•••	•••
		Do.		Wollowtoxto Tomore alastila and	• •	• •
35	••	D 0.	• •	Wellawaya-Tanamalwila road	••	

Province of Sabaragamuwa.

3 36 337 338	P. W	Do	 Ambepussa-Alawwa road up to the 41 milepost only Approach road to Goods Shed, Dehiowita Approach roads to Goods Sheds and Passenger Stations, Eheliyagoda, Karawa- 	3 4 <u>1</u> 2
$\begin{array}{c} 339 \\ 340 \end{array}$	••	Do Do	Approach roads to Passenger Stations, Kuruwita, Parakaduwa, Tiriwana.	41
341	••	Do	ketiya, and Getahetta Avissawella-Kitulgala road (with the exception of the bridge on the 42nd mile, Yatiyantota, on which only 3 tons are allowed at 4 miles per hour)	9

`\

		. ·	Column I. Column	
٧o.		Road Authority.	T	Fons
42		P. W. D.	. Avissawella-Ratnapura road :	
			 (a) Up to, but not across, Kuruwita bridge (b) Over Kuruwita bridge up to and over Malankanda bridge on the 52nd mile (speed not to exceed 4 miles per hour over Kuruwita bridge on the 48th mile) (c) From but not across the Malankanda bridge on the 52nd mile to Ratnapura town, 55th milepost 	4½ 3 4½
843 844	••	Do. Do.	Balangoda-Chetnole road	$4\frac{1}{2}$
.:	••		 (a) From the 874 milepost to Belihul-oya (b) From the 96th milepost to Halpe (speed over the subsidence at the Halpe slip on the 100th mile not to exceed 4 miles per hour) 	4날 4날
				-
845	••	Do.	. Balangoda-Kaltota road (first 4 ¹ / ₂ miles only)	3
346	••		. Dehiowita-Algoda ferry road	41
847	••	-	. Hemingford road	41
48	••		. Karandupone-Rambukkana road	31
49	••	Do.	. Keenadeniya road	3
50	••		. Kegalla-Bulathkohupitiya	3
51	••	Do.	. Kendangamuwa-Dehiowita road	-4늘
52	••		. Kukul Korale road (miles I to $20\frac{1}{2}$)	4
53	• •		. Lavant Minor road	3
54	• •	P. W. D.	. Madampe-Hambantota road up to the 113 ¹ / ₄ milepost	3
55			. Malwala ferry road	41
56		P. R. C., Sabaragamuv	a Malwala ferry-Wewelwatta factory estate road (speed not to exceed 4 miles	
		· · ·	per hour across bridges on miles 69 to 72)	4
57	• •	P. W. D.	. Mawanella-Aranayake road	3
58		Do.	. Pindeniya road	4
59	••	P. R. C., Sabaragamuv	a Polatagama-Poonagala-Halgolla estate road (speed on this road is limited to	
	•	Ŭ	10 miles per hour and over bridges to 4 miles per hour)	3
60		P. W. D.	. Rakwana to Springwood estate bungalow (21 tons allowed from Springwood	
			estate bungalow to the 96th milepost)	43
61		Do.	. Rambukkana-Mawanella road	3
62		Do '	. Ratnapura-Nambapana road (not more than 2 lorries are allowed at the same	
•-	• •		time over the Kurugammodera bridge)	4
63		Do.	Determine Determine I (and to the All mellement only)	- 43
64	•••	D0.		+2 4
65	•••	Da	M-11 M	3
66	•••	Da	$W_{\text{reschere}} = \frac{1}{2} D_{\text{reschere}} = \frac{1}{2} (-\pi t + t + t + t + t + t + t + t + t + t $	3
67	••	Da	1 117 J . 1 . 1 . 1 . 1	3
68	••	De	N7-42	3
69	••	Do		
09	• •	D0	. Yatiyantota-Polatagama road	3

SCHEDULE C. Western Province.

			Column I.	•		Colum	n II.
	Road Authority.						Fons.
	P. W. D.		Approach road to Angoda Lunatic Asyl	um 🔨		-	2
•••	Do.		Approach roads to Passenger Stations,		m Passenger S	tation up	4
	200.	••	to and across bridge (3 tons allowed f	from Galle ro	ad up to but r	ot across	
			bridge) and Lunawa from Passenger S	tation up to a	and across brid	ze (6 tons	
			allowed from Galle road up to but not				2
• •	Do.	••	Beruwala Customs road	••	· .	••	2
ι	Do.	••	Biyanwila-Ganemulla road	• • •	••		11
••	D. R. C., Colombo	••	Bope-Dambore District Road Committee	road (first 2 r	niles from Bope	junction)	$2\frac{1}{2}$
••	P. W. D.		Henaratgoda-Yakkala road	• •	••	••	2
••	U.D.C., Dehiwala-M	loun					
	Lavinia	••	Karagampitiya road from Dehiwala june	ction to Nika	pe junction	••	11
••	Do.	••	Nikape road to Bellantara junction	••	••	••	12
••	P. W. D.	• •	Kelaniya-Wedamulla road	••	••	••	12
••	Do.		Kolonnawa-Angoda High Level road	••	••	••	2 2
••	Do.	• •	Mahara Prison road	••	••	••	2
••	Do.	••	Moratumulla road	••	••	• •	2
••	Do.	••	Mugurugampola-Kotadeniyawa road	••	• •		2
••	Do.	• • .	Neboda Hospital road	••	• •	••	21
••	Do.	• •	Paiyagala-Dodangoda road	••	• •	• •	11
••	S. B., Nugegoda	••	Kesbewa road	• • •	••	••	2
••	Do.	••	Kirillapone road'	••	••	••	2
••	Do.	••	Railway Avenue	••	••		2
••	\mathbf{P} . \mathbf{W} . \mathbf{D} .	••	Ragama Station road	••	••	· · ·	2
••	Do.	••	Ratmalana-Attidiya road up to 1.38 mi	les	••	• •	2
••	U. D. C., Moratuwa	••	Upper Indibedda road	• •	••		2
••	P. W. D.	••	Waskaduwa-Bandaragama road	` • •	••	••	2
••	Do.	••	Wattala-Hekitta approach road to Henda		lum (speed not	to exceed	
	_		4 miles per hour over timber-décked b	ridges)	••	••	11
••	Do.	••	Welisara-Ragama road	•••	••	••	2
	-						•
-			Central Province.			ر .	
	P. R. C., C. P.		Aluvihare-Dullewe Gap road		•	*	2불
	P. W. D.		Beligamuwa-Mirisgonioya road	•••	••	••	$\tilde{2}^2$
	Do.		Embilimegama-Alagalla road (from 0 to	the lst.milen	ost only)	•••	$\overline{2}$
••	P. R. C., C. P.		Galagedara-Heenabowe estate road, first			e (2 tons	- .
		••	only allowed over bridge on the 2nd m		Changouar		2]
••	Do.	• •	Galaha-Pupuressa estate road (from Gala		tta estate-11	mile and	- z
	· · · · ·		from Yarrow estate to Pupuressa61				21
••	D. R. C., Kandy		Gelioya-Embekka bridle road (first half r		••		2
		••	a minorina priato road (mbo nam r	into only j	•••		

D. R. C., Kandy ..

No.

372A 373

375

395 396

			Column 1.	Column II.
No.		Road Authority.		Tons.
399	•••	P. W. D.	Gorge Valley road (from and over Henfold bridge up to and over Ko	wlahena
400		D-	bridge)	$\begin{array}{ccc} \cdot \cdot & 2\frac{1}{4} \\ \cdot \cdot & 2\frac{1}{2} \end{array}$
400 401	••	Do. Do.	Kawataya Ammuna road	·. 2
402		Do.	Kitulgala-Ginigathena road (speed over Millegamuwa bridge not to	exceed
	* •		6 miles per hour)	$\begin{array}{ccc} & & 2\frac{1}{2} \\ & & 2 \end{array}$
403	••	Do. Do.	Lewella-Madawela road Maskeliya-Moray road (33½ to 36 mileposts)	$\begin{array}{ccc} \cdot \cdot & \mathbf{Z} \\ \cdot \cdot & 2 \\ 2 \end{array}$
404 405	•••	Do. Do.	Naula-Elehera road (up to the 3½ milepost only)	2
406	••	Do.	Battota-Nicholova road	$ 2\frac{1}{2}$
407	••	Do.	Wanarajah branch road over Castlereagh bridge and up to Osborne (41 tons allowed up to, but not across, Castlereagh bridge)	factory $\dots 2\frac{1}{2}$
· ·			(42 tons anowed up to, but not across, casticreagn bridgo)	2
		*		
		-	Southern Province.	
408		P. W. D.	Circular road, Tangalla	1 <u>1</u>
409	•••	P. R. C., S. P.	Deniyaya-Beverley estate road (3 ¹ / ₄ miles in length between 52nd mil	epost on
		-	the Denivaya-Viharahena road and the Mahadola)	., 21
410	••	D. R. C., Matara	Deniyaya-Pallegama District Road Committee road first mile (D junction to Factory on Ratnayaka Group)	eniyaya
411		P. W. D.	Dodanduwa-Baddegama road viâ Gonapinuwela and Halpatota	$1.2\frac{1}{2}$
412		Do.	Hikkaduwa-Gonapinuwela road ($2\frac{3}{4}$ miles)	$\dots 2$
413	••	Do.	Jail road, Tangalla	
414	•••	D. R. C., Matara	Kadawedduwa-Yatiyana road from the Kadawedduwa junction to the Central Wireless Station at Uggoda in the Matara District (1 ¹ / ₂ mile	
415	•	P. W. D.	Kahawe-Batapola road	$\ldots 2$
416		Do.	Tihagoda-Kamburupitiya-Mawarella road up to the 163 milepost only	
417	••	Do.	Matara-Hakmana-Beliatta road (speed not to exceed 4 miles per h	
418		Do.	Tudawa bridge on 2nd mile) Road from the 139th mile of the Tangalla-Hambantota road to Liyan	$2\frac{1}{2}$ gahatota $1\frac{1}{2}$
419	•••	Do.	Wirawila-Kirinda road from the 5th milepost to $10\frac{3}{4}$ milepost only	$1\frac{1}{2}$
420	••	D. R. C., Matara	Yatiyana-Aparekka District Road Committee road from Yatiyana	
			to the Kadawedduwa junction $(\frac{3}{4}$ mile only) \ldots	$ 2\frac{1}{2}$
		·		
			Northern Province.	
		DIND		
421 422	••	P. W. D. Do.	Approach roads to Goods Sheds, Navatkuli, Chunnakam, and Kanke Approach roads to Goods Sheds and Passenger Stations, Pesalai,	
722	••	D0.	Approach roads to Goods Sheds and Passenger Stations, Pesalai, Murungan, and Cheddikulam	$ 2\frac{1}{2}$
423	• •	Do.	Approach road to hospital, Mannar	$ 2\frac{1}{2}$
424	••	Do.	Approach roads to Passenger Stations, Vavuniya and Puliyankulam	
425 426	••	Do. Do.	Approach roads to Passenger Stations, Jaffna and Kankesanturai Averangal-Tondaimannar road	$ \begin{array}{ccc} $
427		Do.	Bazaar road (Mannar market to new road South Bar)	
428	••	Do.	Chankanai-Vallai road	2
429 430	•••	U. D. C., Jaffna Do.	Chemmah street between Hospital road and Manipay road	
430	••	S. B., Point Pedro	Chernia street between Hospital road and Tharakulam road Court House road	2
	· • •	Do.	Drainage Channel road	2
433	••	Do.	East Coast road	2
$\begin{array}{r} 434 \\ 435 \end{array}$	••	U. D. C., Jaffna S. B., Point Pedro	Esplanade road	2
436		U. D. C., Jaffna	Hospital road except the portion between Chernia street and Point Pe	
-437	••	P. W. D.	Jaffna-Karativu road, from the 1st up to the 9th milepost only (spec	
490		De	exceed 4 miles per hour over Valukkaiaru bridge on 5th mile)	2
438 439	•••	Do. S. B., Kayts	Kadduvan-Tellippalai-Vaddukkoddai road	$ \begin{array}{ccc} $
440		P. W. D.	Kokkuvil-Vaddukoddai road	2
441	••	Do.	Madawachchiya-Elephant Pass road (from 106th milepost to Elepha	nt Pass) $2\frac{1}{2}$
442 443	· • •	Do. Do.	Madawachchiya-Parayanalankulam road	$2\frac{1}{2}$
443	•••	Do.	Manipay-Kaitady road	2 2 $\frac{1}{2}$
445		Do.	Mannar-Pesalai road	$2\frac{1}{2}$
446	••	Do.	Olluvil road	2
447 448	•••	Do. Do.	Pannaiturai-Kayts road	2
449		Do.	Point Pedro-Punnalai road (speed not to exceed 4 miles per hour over	r Tondais
		-	mannar bridge)	2
450 451	•••	Do. Do.	Puliyadi-Irakkam-Madhu road Puttur-Kanterodai road	$ 2\frac{1}{2}$
451	•••	S. B., Kayts	Puttur-Kanterodai road Quarantine Camp road	$ \begin{array}{ccc} & 2 \\ & \ddots & 2 \end{array} $
453		P. W. D.	Road connecting Kayts and Punnalai roads	
454	• •	Do. S. P. Doint Bodno	. Road connecting Punnalai and Point Pedro roads	. 2
455 456	••		Road from Point Pedro 20th milepost to Alvai Road round the market excluding the Public Works Dopartment root	. 2
457	•••	D III D	Road to Railway Siding, Omantai	ា
458	• •	Do.	. Sandilipay-Senthankulam road	
. 459	•		Second Cross street between Main street and Beach road	2
460 461	•	0 D 77 .	South Bar road (road from Mannar Railway Station) St. James Church road	$ 2\frac{1}{2}$
462	•	. U. D. C., Jaffna	Tharakulam road between Esplanade road and First Cross street	2
463			Inavady-Suthumalai road	$ \begin{array}{ccc} $
464 465		T) TTT m	Inumpalai road	2
465		T	Thondaimannar-Tunnalai road Vallai-Valluvettiturai road	2
467		• :Do. `	Valukkai-aru-Velanai road	$\begin{array}{ccc} \cdot & 2 \\ \cdot & 2 \end{array}$
468		Do.	· · Vavuniya-Mannar road · ·	$\frac{1}{2}$
469	•	. S. B., Point Pedro	Venayagamudaliar road	$\frac{1}{2}$

 $2\frac{1}{2}$

			Norm-Central 1 rounce.	
			Column I. Col	umn II.
No.		Road Authority.		Tons.
470		P. W. D	Anuradhapura-Galkulam road	$ 2\frac{1}{2}$
471		Do.	Anuradhapura-Horowapotana road $vi\hat{a}$ Mihintale	21
472		Do	Anuradhapura-Kala-oya bridge (2 tons only allowed on Kala-oya bridge of	on -
			the 23rd mile)	$ 2\frac{1}{2}$
473		Do	Anuradhapura-Madawachchiya road viâ Rambewa (2 tons only allowed ov	
			the Manalaar (Weli-oya) bridge on the 89th mile)	$ 2\frac{1}{2}$
474	••	Do	Anuradhapura-Talawa road	$2^{\bar{1}}_{2}$
475		Do	Eppawela-Talawa road (from 15 ¹ / ₄ milepost to Talawa)	$ 2\frac{1}{2}$
476	••	Do	Madawachehiya-Elephant Pass road (from the 95th till the 106th milepost).	$2\frac{1}{2}$
477	••	Do	Mirisgonioya-Galkulam road (with the exception of the Malwatta-oya bridg	ge
			on the 74th mile over which the maximum weight allowed is 2 tons)	$ 2\frac{1}{2}$
478	••	U. D. C., Anuradhapura	Peacock street	$ 2\frac{1}{2}$
479	•.•	Do	Sittampalam road	$2\frac{1}{2}$
			Eastern Province.	÷
480	••	P. W. D	Approach road to Passenger Station, Valaichchenai	11
481	••	Do	Approach road to salt store, Nilaveli	
482	••	Do	Branch road to Toppu Coast road south, Batticaloa to Arugam Bay beyond the 24th milepost (3 to	$1\frac{1}{2}$
483	••	Do. · · ·	allowed up to the 24th milepost)	
484		Do	Coast road north, Valaichchenai ferry to Kandy road :	2
404	••	D0		
			(a) Kandy road junction to Kinniyai ferry (north side) 79 ¹ / ₄ to 74th milepos	
		· · · · ·	(b) Valaichchenai ferry (south side) to Kinniyai ferry (north side)	$1\frac{1}{2}$
485		Do	Muthur to Foul Point road	. 11
486		Do	North coast road beyond Kuchchaveli	$1\frac{1}{2}$
487		Do	Peratuveli-Kantalai road	$1\frac{1}{2}$
488	•••	Do	Road from Saveriturai Causeway to Mantivu crossing	2
489	••	Do	Trincomalee-Kituluttu road	. 2
490	· • •	Do	Trincomalee-Kuchchaveli Yan-oya road from the 4½ milepost to Kuchchave	li 11
		· · · · ·	North-Western Province.	
491		P. W. D	Approach road to Goods Shed, Kudawewa	2
491	••	Do	Approach road to Passenger Station, Kudawewa	. 2
493	••	Do	Kurunegala-Polgahawela road to Lowlands estate	2
494	•••	D. R. C., Kurunegala	Mawatagama-Muwankande District Road Committee road (a length of approx	
TOT	••	21 xii 01, 12 ii iii ogo i i i	mately one mile only, viz., from beyond the 7th mile on Kurunegal	
			Galagedara road at Mawatagama up to the Pitiakande Group factory)	$2\frac{1}{2}$
495		P. W. D	Madurankuli-Koddaiyamottai road	
496		Do	Mahawewa-Kudawewa road (last half mile up to junction with Kudawew	7a –
			Station approach road)	. 2
497	••	Do	Padeniya-Siyambalagama road from the Kurunegala road junction up to the	ne ·
			17th milepost at Werella	$2\frac{1}{2}$
498	••	Do	Palavi-Kalpitiya road :	1997 - 1997 - 1997 - 1997 - 1997 - 1997 - 1997 - 1997 - 1997 - 1997 - 1997 - 1997 - 1997 - 1997 - 1997 - 1997 -
			(a) from Palavi up to Etalai	. 3
			(b) from Etalai to Kalpitiya (except over the bridge No. 18/4 on the 18	h
			mile where lorries are to be taken empty	2
499		Do	Tambagalla road (from the 2nd milepost to 41 mile)	2
500		Do	Toppu-Madampe road from Nattandiya to Madampe speed not to exceed	5
	,		miles per hour over bridge No. 1 on 43rd mile	. 2
501		D. R. C., Kurunegala	Tuntota Mandakanda estate road (a length of approximately 41 miles, viz.	
		• • • •	from near the 33rd mile on Kuliyapitiya-Madampe road at Tuntota t	
			Mandakanda)	$2\frac{1}{2}$
502	••	P. W. D	Uraliagara-Panirendawa road (1st to 4th mile inclusive)	. 2
•		•		
			Province of Uva.	
503	••	P. W. D.	Approach road to Public Works Department Yard, Diyatalawa	
504	••	Do	Badulla-Taldena road up to bridge on $4\frac{1}{2}$ mile \ldots	$2\frac{1}{2}$
505	••	Do	Dikwella-Welimada road (from the Hangili-ela bridge near the 68 ³ / ₄ milepo	st
.		-	up to Welimada)	$2\frac{1}{2}$
506	••	Do	Diyatalawa road (Roehampton to Diyatalawa from the junction with the	
			Bandarawela-Haputale road to the junction with the approach road to the	1
507		Ď.	Passenger Station, Divatalawa)	$2\frac{1}{2}$
507 509	••	Do	Haputale-Dambatenne road	$ 2\frac{1}{2}$
$\begin{array}{c} 508 \\ 509 \end{array}$	••	Do Do	Ohiya to junction of Horton Plains road up to the 2 ¹ / ₄ milepost only Passara-Nakkala road up to the 8th milepost only	$2\frac{1}{2}$
509 510	••	Do	Road to night soil depôt, Diyatalawa	$2\frac{1}{2}$
511	••	Do	Road to Slaughter-house, Diyatalawa	$2\frac{1}{2}$
011	••	D0:	Note to Statighter notice, Dividuality	$ 2\frac{1}{2}$
			Denvines of Cabauman server	
			Province of Sabaragamuka.	
512	••	P. W. D.	Balangoda-Halpe-Haldummulla road from Belihuloya to 96th milepost	
513	••	$\mathbf{Do.}$	Balangoda-Kaltota road (from the $4\frac{1}{2}$ milepost to Kaltota) .	11
514	••	D. R. C., Ratnapura	Barra-Elchico minor road (first section from junction with the Public Worl	
515		PRC Sabara	Department road up to Palamootu factory)	$2\frac{1}{2}$
515 516	••	P. R. C., Sabaragamuwa Do.	Beville-Digowa estate road	2
517	•••	U. D. C., Ratnapura	Esplanade road from Cross street junction to Demuwatte ferry	$ 2\frac{1}{2}$
518,	•••	P. W. D	Gevilipitiya-Hettimulla road from Gevilipitiya junction to Debatgamá juncti	$\begin{array}{ccc} & 2\frac{1}{2} \\ \text{on} & 2\frac{1}{2} \end{array}$
519		Do	Hatgampola-Hettimulla road (last $\frac{1}{2}$ mile from Hettimulla to junction with	h 42
			Ettie estate road)	. 2
520		Village Committee	· Higgashena-Watuyaya Village Committee road (first section about half mi	le
		J	only, viz., from junction with the Public Works Department road up to bu	ut
			not including the 36 feet span bridge. Speed over the 8 feet span bridg	ze
No -		- · · · · · · · · · · · · · · · · · · ·	not to exceed 4 miles per hour)	
521	••	D. R. C., Ratnapura	Iddangoda-Ayagama road, 51 miles in length (lorries with solid tyres excepte	d
		· ·	on last 3 ¹ / ₄ miles)	. 21

A 3

PART 1. (GENERAL) - CEYLON GOVERNMENT GAZETTE - AUG. 11, 1933

•		Column I. Column	II.
No.	Road Authority.	То	ons.
522	P. R. C., Sabaragamuwa	per hour)	2½
523	U. D. C., Ratnapura		$2\frac{1}{2}$
524	D. R. C., Ratnapura		$2\frac{1}{2}$
525	D. R. C., Kegalla	Nelundeniya-Tuntota minor road (first section up to the $3\frac{1}{2}$ milepost)	2
526	D. R. C., Ratnapura	Rakwana-Depedena minor road $(1\frac{1}{2}$ tons only on bridges and speed not to exceed 4 miles per hour over bridges)	2불
527	P. W. D	Rambukkana-Katupitiya road up to the 6th milepost	$2\frac{1}{2}$
528	Do	Springwood estate bungalow to the 96th milepost (4½ tons allowed from Rakwana to Springwood estate bungalow)	21
529	D. R. C., Kegalla	Walpola-Habbalawake minor road (speed over bridges not to exceed 4 miles per hour)	2
530	U. D. C., Ratnapura	Weralupe Old road from junction with Public Works Department road) Avissa- wella to Ratnapura) up to Weralupe-Kospalawinne road junction	$2\frac{1}{2}$

List No. 2b.

HIGHWAYS SUITABLE FOR USE BY MOTOR CARS OTHER THAN LORRIES AND TRAILERS.

The Motor Car Ordinance, 1927.

Regulations for the respective areas enumerated in the schedules hereto made by the Governor by virtue of the powers vested in him by sections 6 and 58 of the Motor Car Ordinance, 1927, and by Article 93 of the Ceylon (State Council) Order in Council, 1931.

By His Excellency's command.

MOHD. MACAN MARKAR,

Minister for Communications and Works.

Colombo, June 27, 1933.

1230

Regulations.

1. (a) These regulations shall come into operation on August 11, 1933.

(b) From and after the afore-mentioned date the regulations published in "Gazette" No. 7,934 of July 8, 1932, shall stand rescinded and all other by-laws, orders, rules, and regulations relating to the use of highways by Motor Cars other than lorries and trailers, and kept in force by and deemed to be regulations under the Motor Car Ordinance, 1927, in so far as they are inconsistent with these regulations shall cease to have effect.
Nothing in these regulations shall be construed to apply to lorries or the use by them of highways.
The bighways Carteida Collowbo spacefield in Schodula 4, are hereby deelared to be suitable for use by all

3. The highways Outside Colombo specified in Schedule A are hereby declared to be suitable for use by all Motor Cars other than Lorries and Trailers, subject to the conditions or restrictions contained in the said schedule and hereby imposed in respect of the use of any particular highway or part thereof, and provided that :---

- (1) the maximum weight of the Motor Car when fully loaded and equipped shall not exceed six tons in the case of four-wheeled motor cars and seven tons in the case of six-wheeled motor cars ; and
- (2) the maximum axle load shall not exceed four tons in the case of four-wheeled motor cars and three tons in the case of six-wheeled motor cars.

The highways Outside Colombo specified in Schedule B are hereby declared to be suitable for use by all 4. Motor Cars other than Lorries, Trailers, and six-wheeled Motor Cars, subject to the conditions or restrictions: contained in the first column of the said schedule and hereby imposed in respect of the use of any particular highway or part thereof, and provided that :-

(1) the maximum weight of the motor car when fully loaded and equipped shall not in any case exceed the weight specified in the corresponding entry in the second column of the said schedule ; and

(2) the maximum axle load shall not exceed three tons.

5. The highways Outside Colombo specified in Schedule C are hereby declared to be suitable for use by all Motor Cars other than Lorries, Trailers, and six wheeled Motor Cars, subject to the conditions or restrictions Motor Cars other than Lorries, Traiters, and six-wneeted motor cars, subject to the conditions or restrictions contained in the first column of the said schedule and hereby imposed in respect of the use of any particular highway or part thereof, and provided that the maximum weight of the motor car when fully loaded and equipped shall not in any case exceed the weight specified in the corresponding entry in the second column of the said schedule. 6. No motor omnibus shall be used or driven on any of the highways Outside Colombo other than those mentioned in either Schedule A, B, or C provided that an onnibus not carrying passengers or goods may, for the purpose

of entering or leaving a garage, use any highway which affords the only means of access to such garage.

SCHEDULE A.

Western Province.

					•
	No.		Road Authority.		
	1		P. W. D.		Approach roads to Goods Sheds, Alutgama, Beruwala, and Padukka
	2		Do.	•	Approach road to Goods Shed and Passenger Station. Moratuwa
	3		Do.		Approach roads to Passenger Stations, Alutgama, Beruwala, Kalutara North
			• •		Katukurunda, Lunawa, from Galle road up to but not across bridge (2 tong
		•			allowed from passenger station up to and across bridge), Padukka, Paiyagala
					North, Panadure, and Wadduwa
	4	•••	Do.		Chatham street extension
	5		Do.		Colombo-Avissawella road (viá Urugodawatta)
	-6	• • •	Do.		Colombo-Kalutara-Bentota road (speed on Dehiwala bridge at Municipal boundary
					not to exceed 4 miles per hour)
	.7	••	Do.	••	Colombo-Kandy road
	8		Do.	••	Dematagoda-Wellampitiya road
*	· 9		Do.	•• •	Etanamada-Jawatta road
	10		Do.		Horana-Alutgama road (with the exception of the Anguruwatota ferry) on which
			· .		21 tons only are allowed)
	11	••	U. D. C., Panadure		Main street (portion of old Colombo-Galle road within the U. D. C. limits, Panadure)
	12		P. W. D.	••	Minuwangoda-Gampaha road between Miriswatta junction and Gampaha
	13		Do.		Panadure-Ingiriya road (from Panadure up to the 4th milepost only)
	14	• •	Do.		Road from Colombo to Hanwella viâ Homagama (High Level road)
	15	••	Do.		Urugodawatta road

	Central Province.
•	
	nnfield road
o Aj	pproach roads to Goods Sheds and Passenger Stations, Gampola, Hatto
	Kotagala, Nanu oya, Nawalapitiya, Talawakele, Ulapane, Watagoda, Nuwa
	Eliya, and Peradeniya Junction
	pproach road to Goods Shed, Matale
o Ba	athford Valley road
	blombo-Kadugannawa-Peradeniya-Kandy road
	ikoya-Glentaffe road
	uckwari-Cotaganga road ampola-Lantern Hill road (up to Sinhapitiya estate factory road only)
	ampola-Nawalapitiya road (speed not to exceed 4 miles per hour over the arch
	bridges near 18 ¹ / ₄ milepost at Ulapane and at 19 ¹ / ₄ milepost)
	ton-Dikoya— the following two roads within the administrative limits of t
	Urban District Council:
	ursing Home road from District Judge's bungalow junction up to the poi where it meets the Dimbulla-Dikoya main road (except buses without pneuma
n	tyres whose tare weight should not exceed $1\frac{1}{2}$ tons)
	ecreation Ground road (except buses without pneumatic tyres whose tare weig should not exceed $1\frac{1}{2}$ tons)
	atton-Talawakele road
	andy-Gampola-Pussellawa road
	andy-Gampola'I ussenawa rodu andy-Rangalla road viá Dumbara Valley, Rajawela, and Teldeniya
	andy-Rangana road via Dumbara valley, Rajaweia, and Teideniya awalapitiya-Hatton-Maskeliya road to the 33rd milepost (with the excepti
U IN	of the bridge on the 5th mile on which the maximum weight allowed is 4 tons
0 Na	awalapitiya-Kotmale road (to Talawakele)
	eradeniya-Deltota road
	alawakele-Lindulla-Agrapatana road
	alawakele-Watagoda road (up to the turn off to Watagoda estate factory)
	ispane road
	attegama-Elkaduwa road
	Vattegama Railway Station viá Madulkele to Bambara-ela
o W	attegama viá Teldeniya to Nugatenne Gap
·.	Southern Province.
. A	pproach roads to Goods Sheds, Ambalangoda, Hikkaduwa, Weligama, Mata
	Dodanduwa, and Galle
	pproach road to Goods Shed and Passenger Station, Gintota
	pproach roads to Passenger Stations, Induruwa, Ambalangoda, Hikkaduw Dodanduwa, Galle, Talpe, Ahangama, Weligama, Kamburugamuwa, Matar Kosgoda, and Balapitiya
	roadway (new entrance road to Matara)
•	blombo-Bentota-Matara road (gross weight of vehicles not to exceed 4 to at 4 miles per hour over Balapitiya bridge on the 51st mile, Hikkaduwa brid on the 61st mile, Pol-oya bridge on the 83rd mile, and Mirissa bridge on t
	94th mile)
	ustoms road, Dodanduwa
	ustoms road, Galle
	eniyaya-Hayes road
o G	alle-Akuressa road, except bridge No. $4/1$ on which only 4 tons are allow
~	at 4 miles per hour
o G	alle-Udugama road
o Le	ewaya road, Hambantota
o M	atara-Akuressa-Viharahena road
ю М	atara-Tissa road viá Tangalla, Hambantota, and Andalla up to the 5th milep
	of the Wirawila-Kirinda road (gross weight of vehicles not to exceed 4 to
	at 4 miles per hour over Dikwella bridge on 113th mile)
, Matara P	ortion of cemetery road from the junction of Hakmana road up to the Weste
	end of the general cemetery
· · · P	allimulla deviation at Matara
alle S	ea street (within M. C. limits, Galle)
	North-Western Province.
	pproach roads to Goods Sheds, Madurankuli, Mundel, Palavi, and Puttalam
0 K	oad from the petrol service station at Polgahawela to Kegalla
	Province of Uva.
	pproach road to arrack warehouse, Bandarawela (speed not to exceed 4 m per hour)
	pproach road to D. F. O's Office, Haputale
o A	pproach roads to Goods Sheds, Ella, Badulla, and Haputale
	pproach road to Goods Shed and Passenger Station, Haliela
	pproach road to Hospital, Haputale
	pproach roads to Passenger Stations, Ella, Badulla, Haputale, and Demodar
	pproach road to oil installation, Haputale
	adulla-Bibile road
	andarawela-Badulla road
	andarawela-Haputale-Haldummulla road (speed not to exceed 4 miles per h over culvert 22/16 on Bandarawela-Haputaleroad temporarily restricted to 2 to
DO D	
	andarawela-Leangahawela-Poonagala road
	andarawela-Welimada road
	ikwella-Madulla road
ю Н	aldummulla-Koslanda-Wellawaya-Moneragala road (speed not to exceed 4 m per hour across bridges between the 122nd and 123rd mileposts and acr
	bridge No. $22/1$ and 3 tons only maximum weight allowed)
	Ioslanda-Poonagala road
)o K	
)o K	Coslanda-Poonagala road Cumbalwela-Passara road
	Do. A Do. B Do. B Do. D Do. D Do. D Do. D Do. D Do. C Do. C Do. C Do. C Do. R Do. H Do. H Do. H Do. N Do. <t< td=""></t<>

		· · · · · · · · · · · · · · · · · · ·		
•			Province of Sabaragamuwa.	
Jo.		Road Authority.	I we lite Goods Shed Kohawatta	
$\frac{74}{75}$	••	P. W. D. Do.	Approach road to Goods Shed, Kahawatta Approach road to Goods Shed and Passenger Station, Opanake	
76		Do.	Approach roads to Ratnapura Railway Station and Goods Shed	(with the
77		Do.	exception of Church road) Colombo-Kegalla-Kandy road	
7.8		Do.	Dehiowita-Deranivagala road up to the 8th milepost	. •
79 80	• •	Do. Do.	Ellearawa-Pinnawela road (up to the 6th milepost only) Ellearawa-Pinnawela branch road (from the 6th to the $9\frac{1}{2}$ milepost of	nly) ·
81	•••	Do.	Karawanella-Glenella road	
82 83	• •	Do. Do.	Pelmadulla-Rakwana road Rakwana-Bulutota road <i>viá</i> Bazaar up to the river bridge	1.
84	•••	Do.	Ratnapura-Pelmadulla-Balangodaroad from the 55th milepost up to the ela junction at the 87‡ milepost. (<i>Note.</i> —Except between the hou	e Keenaga irs of 11 f
			and 4 30 A M	<i>ia</i> Espiana
	÷.,	,	road and Cross street, Ratnapura, and not through Main street and ling in a reverse direction must proceed viá Cross street, Esplanade	those trav
			to Main road at the Clock Tower junction)	1000,0110
85		Do.	Road from Kegalla to the petrol service station at Polgahawela	
	••			:
		·	SCHEDULE B.	· •
			Western Province.	
•				Column
* No		Road Authority.	Column I.	Ton
No. 86		P. W. D.	Agalawatta-Kalawellawa road	•••
87	•••	Do.	Agalawatta-Lathpandura road	•••
88 89	••	Do. Do.	Approach roads to Excise buildings, Kalutara North Approach roads to Goods Sheds, Gampaha and Veyangoda	· · · · ·
90	•••	Do.	Approach roads to Goods Sheds and Passenger Stations, Ja-ela, Kar	ndana,
91		Do.	Katunayake, and KochchikadeApproach road to Mt. Lavinia Hotel (Hotel road)	•••
92	••	Do.	Approach roads to Passenger Stations, Egoda Uyana, Angulana from	
			road up to but not across bridge (only two tons allowed from Pas Station up to and across bridge), and Ambepussa	senger
93	••	Do.	Approach roads to Passenger Stations, Dehiwala, Gampaha, Hunuy	
			Kelaniya, Kosgama, Mirigama, Mount Lavinia, Negombo, Seeduwa, V goda, Waga, and Homagama	eyan-
94	••	Do.	Approach road to Passenger Station, Nugegoda	•••
95 96	::•	Do. Do.	Approach roads to public buildings, Negombo Town Approach road to Public Works Department Office and Yard, Panadur	е
97	••	Do.	Biyagama 12th milepost to Mudungoda-Kandy road junction (Kelan	iya to
98		U. D. C., Kalutara	Biyagama 4 tons) Circular road south up to the Public Works Department Office (Ka	: lutara
99		P. W. D.	North) Colombo viá Negombo to Toppuwa (with the exception of the Toppu	1
·	• •		on which the maximum weight allowed is $3\frac{1}{2}$ tons at 4 miles per hour)	••• •
100 101	•••	Do. Do.	 Coprahendiya road Cotta-Padukka road (speed not to exceed 4 miles per hour over the ti 	imber-
			decked bridges on the 6th and 14th miles)	:
$\begin{array}{c} 102 \\ 103 \end{array}$	••	Do. Do.	Cotta road Dodangoda-Tebuwana road (from Dodangoda up to the 3rd milepost of	nly)
104	••	Do.	Ekala-Gampaha road	:
105 106	•••	U. D. C., Kalutara P. W. D.	First Cross street (Kalutara North) Galagedara-Horana road	•••
107	••	Do.	Hanwella-Labugama road	
108 109	•••	Do. Do.	Hiripitiya Quarry road Horawela-Morawela road	
110	••	Do.	Hunupitiya-Hendala road (junction with Negombo road to Hunu	pitiya
111 ·	•••		Railway Station) Jaela-Kotadeniya road	•••
112 113	• • •	Do. Do.	Kalawellawa-Bellapitiya road	•••
$\frac{113}{114}$	•••	Do.	Katukurunda-Nagoda-Mattugama-Agalawatta road Kelaniya-Biyagama road to 12th milepost (Biyagama to Kandy road ju	nction
115	2	Do.	at Mudungoda 3 tons)	••
116	•••	Do.	Kirimetiya-Yala road	••
117 118	•••	U. D. C., Moratuwa P. W. D.	Koralawella road (within the Urban District Council limits, Moratuwa)	••
119		Do.	 Kosgama-Pugoda road (no bridge over the Kelani-ganga) Lathpandura-Badureliya road (from Lathpandura up to the 6¹/₂ milepost 	at the
120		Do.	turn off to Magura)	••
121		Do.	Mahahunupitiya-Magurugampola road	•••
122	••	Do.	Minuwangoda-Gampaha road (6 tons allowed between Miriswatta ju	nction
123	•••	Do.	and Gampaha) Mipe-Bope road	••
124	••	Do.	Mirigama (Railway Station up to but not across the Giriulla bridge) on	which
125	••	Do.	21/2 tons only are allowed Moratuwa-Piliyandara road	••
$\frac{126}{127}$	•••	Do. Do.	 Nagoda-Tebuwana road Negombo-Giriulla road (not including Giriulla bridge on which only 2 	
	•••		are allowed)	∮ tons
$\frac{128}{129}$	• •	Do. Do.	•• Negombo-Veyangoda road	
	••	<i>ш</i> о.	Nugegoda-Piliyandara road (31 tons allowed from Kohuwela juncti U. D. C. limits, Dehiwala-Mt. Lavinia)	ion to
130	••	U. D. C., Kalutara P. W. D.	Old Ferry road (Kalutara North)	
131			··· Padukka-Bope-Ingiriva-Nambapana road (with the execution of the	

PART I. (GENERAL) - CEYLON GOVERNMENT GAZETTE - Aug. 11, 1933

No. 132				Column I. Col	lumn I
	••	Road Authority. P. W. D.		Panadure-Ingiriya road (from Panadure to 4th milepost 6 tons) and fro	Ton
102	••	1	••	the 4th milepost to Ingiriya (3 tons allowed at 4 miles per hour over t	he
199		D		Bolgoda bridge on the 5th mile)	4
$\frac{133}{134}$	••	Do. Do.	• •	Pasyala-Attanagalla road Pasyala-Mirigama road (only one 3-ton vehicle to run at a time over brid	3
194	••	Do.	• •	No. 3/7 on the 3rd mile)	· ·3
135		Do.		Piliyandara-Diggala ferry road	3
136	••	Do.	• •	Piliyandara-Pokunuwita road	3
137 138	••	U. D. C., Kalutara Do.		Riverside road, Kalutara	3
139	•••	U. D. C., Panadure	•••		
				(within the U. D. C. limits, Panadure)	
140	••	U. D. C., Moratuwa			3
141 142	- ;	U. D. C., Panadure P. W. D.		Tantirimulla road (within the U. D. C. limits, Panadure Tebuwana-Anguruwatota road	3
143	•••	r. w. D. Do.	••	Tebuwana-Neboda road	. 4
144		U. D. C., Kalutara		Temple road up to arrack warehouse No. 1 (Kalutara North)	31
145	• •	U. D. C., Panadure	• • •	Third Cross road (within the U. D. C. limits, Panadure)	3
146	••	P. W. D.	• •	Udugampola-Divulapitiya road (from Udugampola to the 5th milepost only Udupila-Dompe-Giridara road, as far as Dekatana-Namaluwa, 250 ft. beyon) 3
147	••	Do.	••	the $2\frac{1}{3}$ milepost ($1\frac{1}{3}$ tons allowed on remainder of road)	·· 3
148	••	Do.		Urapola-Weke-Pugoda road with extension to Hanwella (from Urapola	
		. ~		8th milepost)	
149	• •	Do.	• •	Veyangoda-Ruwanwella road	41
$\frac{150}{151}$	• •	Do. Do.	••	Walbotale-Keenadeniya road Weliweriya-Weke road (from Weliweriya to Radawana)	$ \begin{array}{ccc} 3 \\ $
151 152	•••	Do. Do.	•.•	Yakwala-Radawana road	3
153	•••	Do. 1		Yogadamulla Quarry road	
			-		
				Central Province.	
124	•				÷.
154 155	•••	D. R. C., Matale U. D. C., Matale	•••	Alwatte-Watagoda minor road	. 3 . 4 1
199 156	•••	P. W. D.	•••	Approach road to Passenger Railway Station, Matale	· 42 · 3
57	•••	Do.		Approach roads to Goods Sheds and Passenger Stations, Katugastota, Rozel	
-			1.1	and Watawala	. 4½
58 ·	••	Do.	••	Ampitiya-Kandy road	. 3
59	•••	Do.	••	Carolina-Osborne road :	
	-			(a) Carlina junction to Norton junction (b) Norton junction to Osborne factory	$4\frac{1}{2}$
	-	-			$. 3\frac{1}{2}$
60	••	Do.	• •	Craighead-Somerset road	. 3
61 62	••	Do. Do.	•••	Dambulla-Habarana road	• 3
62 63	••	Do. Do.	• •	Duckwari bazaar-Ferndale estate	• 4
64	•••	Do.		Elkadúwa-Hunugala road	$3\frac{1}{2}$
65	••	Do		Daulagala road	. 3
66	••	Do.	• • •	Galahenawatta-Yatawatta-Maduragoda road from the 22nd to 303 milepos Glenlyon-Preston road (speed not to exceed 3 miles per hour over Torringto	รบั` ก
		1 (1) (1) (1) (1) (1) (1) (1) (1) (1) (1		bridge)	4
67	••	Do.	· • •	Gorge Valley road :	_
				(a) up to but not across Henfold bridge	- 4
				(b) from but not across Kowlahena bridge to end of road	. 3
				(o) from but not deress recontinue offenge to offer of road of	
68	••	Do.		Habarana-Dambulla road	. 3
69	•••	U. D. C., Gampola	•••	Habarana-Dambulla road	. 3
69 70	•••	U. D. C., Gampola Do.	•••	Habarana-Dambulla road	· 3
69 70 71	••	U. D. C., Gampola Do. P. W. D.	` • •	Habarana-Dambulla road	· 3 · 4 · 3
69 70 71 71A	••	U. D. C., Gampola Do. P. W. D. Do.	`•• ••	Habarana-Dambulla road Hill street Illawatura road Iriyagama-Aladeniya road Kadugannawa-Alagalla road	$ \begin{array}{c} 3 \\ 4 \\ 3 \\ 3 \\ 3 \end{array} $
69 70 71 71 71 72 73	••	U. D. C., Gampola Do. P. W. D.	` • •	Habarana-Dambulla road	· 3 · 4 · 3
69 70 71 71A 72 73 74	••• ••• ••	U. D. C., Gampola Do. P. W. D. Do. D. R. C., Matale P. W. D. Do.	`•• •• ••	Habarana-Dambulla road	. 3 . 4 . 3 . 3 . 3
69 70 71 71A 72 73 74	••• ••• ••	U. D. C., Gampola Do. P. W. D. Do. D. R. C., Matale P. W. D.	`•• •• ••	Habarana-Dambulla road	· 3 · 4 · 3 · 3 · 3 · 5 · 3
69 70 71 71A 72 73 74	••• ••• ••	U. D. C., Gampola Do. P. W. D. Do. D. R. C., Matale P. W. D. Do.	` 	Habarana-Dambulla road	. 3 . 3 . 3 . 5 . 3 . 3
69 70 71 71A 72 73 74	••• ••• ••	U. D. C., Gampola Do. P. W. D. Do. D. R. C., Matale P. W. D. Do.	` 	Habarana-Dambulla road	• 3 • 4 • 3 • 3 • 5 • 5 • 3 • 5
69 70 71 71 <u>A</u> 72 73 74 75	••• ••• ••	U. D. C., Gampola Do. P. W. D. Do. D. R. C., Matale P. W. D. Do. Do.	` 	Habarana-Dambulla road Hill street Hill street Illawatura road Iriyagama-Aladeniya road Kaidugannawa-Alagalla road Kaikawela-Magallewa minor road (first section up to 1 ³ / ₄ milepost) Kalalpitiya-Ukuwela road Kandy-Ampitiya road Kandy-Matale-Nalanda-Dambulla road : (a) Kandy to 31st milepost, Nalanda-oya bridge (with the exception of the Katugastota bridge on which the maximum weight allowed is 3 tons (b) 31st milepost to Dambulla	• 3 • 44 • 3 • 3 • 3 • 5 • 3 • 5 • 5 • 5 • 3
69 70 71 71 <u>A</u> 72 73 74 75	••• ••• ••	U. D. C., Gampola Do. P. W. D. Do. D. R. C., Matale P. W. D. Do.	` 	Habarana-Dambulla road	• 3 • 4 • 3 • 3 • 3 • 5 • 5 • 3 • 5 • 5 • 3 • 5
69 70 71 71 72 73 74 75 76	••• ••• ••	U. D. C., Gampola Do. P. W. D. Do. D. R. C., Matale P. W. D. Do. Do. Do.	` 	Habarana-Dambulla road	• 3 • 4 • 3 • 5 • 5 • 5 • 5 • 5 • 5 • 5 • 5 • 5 • 5
69 70 71 71A 72 73 74 75 76 76	••• ••• ••	U. D. C., Gampola Do. P. W. D. Do. D. R. C., Matale P. W. D. Do. Do.	` 	Habarana-Dambulla road	• 3 • 4 • 3 • 3 • 3 • 5 • 5 • 3 • 5 • 5 • 3 • 5
69 70 71 71A 72 73 74 75 76 76	••• ••• ••	U. D. C., Gampola Do. P. W. D. Do. D. R. C., Matale P. W. D. Do. Do. Do.	` 	Habarana-Dambulla road	• 3 • 4 • 3 • 5 • 5 • 5 • 5 • 5 • 5 • 5 • 5 • 5 • 5
69 70 71 71A 72 73 74 75 76 76	••• ••• ••	U. D. C., Gampola Do. P. W. D. Do. D. R. C., Matale P. W. D. Do. Do. Do.	` 	Habarana-Dambulla road	• 3 • 4 • 3 • 5 • 5 • 5 • 5 • 5 • 5 • 5 • 5 • 5 • 5
69 70 71 72 73 74 75 76 76	••• ••• ••	U. D. C., Gampola Do. P. W. D. Do. D. R. C., Matale P. W. D. Do. Do. Do.	` 	Habarana-Dambulla road Hill street Illawatura road Iriyagama-Aladeniya road Kadugannawa-Alagalla road Kaikawela-Magallewa minor road (first section up to 1 ³ / ₄ milepost) Kalalpitiya-Ukuwela road Kandy-Ampitiya road Kandy-Ampitiya road Kandy-Ampitiya road Kandy-Ampitiya road Kandy-Ampitiya road Kandy-Matale-Nalanda-Dambulla road : (a) Kandy to 31st milepost, Nalanda-oya bridge (with the exception of the Katugastota bridge on which the maximum weight allowed is 3 tons (b) 31st milepost to Dambulla Kandy-Rikiligasgoda-Padiyapelella-Mulhalkele road with the exception o Mulhalkele bridge, Kurundu-oya Katugastota-Galagedara road (a) Up to Madawela junction, 6 ³ / ₄ milepost	$\begin{array}{c} 3 \\ 4 \\ 3 \\ 3 \\ 3 \\ 5 \\ 5 \\ 6 \\ 6 \\ 6 \\ 4 \\ 4 \\ 4 \\ 4 \\ 4 \\ 4 \\ 4$
69 70 71 71A 72 73 74 75 76 76	••• ••• ••	U. D. C., Gampola Do. P. W. D. Do. D. R. C., Matale P. W. D. Do. Do. Do.	· · · · · · · · · · · · · · · · · · ·	Habarana-Dambulla road Hill street Illawatura road Iriyagama-Aladeniya road Kadugannawa-Alagalla road Kaikawela-Magallewa minor road (first section up to 1 ³ / ₄ milepost) Kalalpitiya-Ukuwela road Kandy-Ampitiya road Kandy-Ampitiya road Kandy-Ampitiya road Kandy-Ampitiya road Kandy-Matale-Nalanda-Dambulla road : (a) Kandy to 31st milepost, Nalanda-oya bridge (with the exception of the Katugastota bridge on which the maximum weight allowed is 3 tons (b) 31st milepost to Dambulla (b) 31st milepost to Dambulla Kandy-Rikiligasgoda-Padiyapelella-Mulhalkele road with the exception o Mulhalkele bridge, Kurundu-oya (a) Up to Madawela junction, 6 ³ / ₄ milepost (a) Up to Madawela junction, 6 ³ / ₄ milepost (b) 6 ³ / ₄ milepost to 7 ¹ / ₄ milepost (c) 7 ¹ / ₄ milepost to 9 ¹ / ₄ milepost	$\begin{array}{c} 3 \\ 4 \\ 3 \\ 3 \\ 3 \\ 5 \\ 5 \\ 6 \\ 6 \\ 6 \\ 4 \\ 4 \\ 4 \\ 4 \\ 4 \\ 4 \\ 4$
69 70 71 71A 72 73 74 75 76 76 77 78	••• ••• ••	U. D. C., Gampola Do. P. W. D. Do. D. R. C., Matale P. W. D. Do. Do. Do.	· · · · · · · · · · · · · · · · · · ·	Habarana-Dambulla road Hill street Illawatura road Iriyagama-Aladeniya road Kadugannawa-Alagalla road Kaikawela-Magallewa minor road (first section up to 1 ³ / ₄ milepost) Kalalpitiya-Ukuwela road Kandy-Ampitiya road Kandy-Ampitiya road Kandy-Matale-Nalanda-Dambulla road : (a) Kandy to 31st milepost, Nalanda-oya bridge (with the exception of the Katugastota bridge on which the maximum weight allowed is 3 tons (b) 31st milepost to Dambulla Kandy-Rikiligasgoda-Padiyapelella-Mulhalkele road with the exception o Mulhalkele bridge, Kurundu-oya Katugastota-Galagedara road (a) Up to Madawela junction, 6 ³ / ₄ milepost (b) 6 ³ / ₄ milepost to 9 ¹ / ₄ milepost (c) 7 ¹ / ₄ milepost to 9 ¹ / ₄ milepost (c) 7 ¹ / ₄ milepost to 9 ¹ / ₄ milepost (c) 7 ¹ / ₄ milepost to 9 ¹ / ₄ milepost (c) 7 ¹ / ₄ milepost to 9 ¹ / ₄ milepost (c) 7 ¹ / ₄ milepost to 9 ¹ / ₄ milepost (c) 7 ¹ / ₄ milepost to 9 ¹ / ₄ milepost (c) 7 ¹ / ₄ milepost to 9 ¹ / ₄ milepost	$\begin{array}{c} 3 \\ 4 \\ 3 \\ 3 \\ 5 \\ 5 \\ 5 \\ 3 \\ 6 \\ 5 \\ 3 \\ 6 \\ 6 \\ 4 \\ 4 \\ 4 \\ 4 \\ 4 \\ 4 \\ 4 \\ 4$
69 70 71 71A 72 73 74 75 76 77 78 79 60	••• ••• ••	U. D. C., Gampola Do. P. W. D. Do. D. R. C., Matale P. W. D. Do. Do. Do. Do. Do.	· · · · · · · · · · · · · · · · · · ·	Habarana-Dambulla road	$\begin{array}{c} 3 \\ 4 \\ 3 \\ 3 \\ 5 \\ 5 \\ 5 \\ 3 \\ 6 \\ 5 \\ 3 \\ 6 \\ 6 \\ 4 \\ 4 \\ 4 \\ 4 \\ 4 \\ 4 \\ 4 \\ 4$
69 70 71 71A 72 73 74 75 76 77 78 78	••• ••• ••	U. D. C., Gampola Do. P. W. D. Do. D. R. C., Matale P. W. D. Do. Do. Do. Do. Do. Do. Do. Do.	· · · · · · · · · · · · · · · · · · ·	Habarana-Dambulla road Hill street Illawatura road Iriyagama-Aladeniya road Kadugannawa-Alagalla road Kaikawela-Magallewa minor road (first section up to 1 [‡] milepost) Kalalpitiya-Ukuwela road Kandy-Ampitiya road Kandy-Ampitiya road Kandy-Ampitiya road Kandy-Matale-Nalanda-Dambulla road : (a) Kandy to 31st milepost, Nalanda-oya bridge (with the exception of the Katugastota bridge on which the maximum weight allowed is 3 tons (b) 31st milepost to Dambulla Kandy-Rikiligasgoda-Padiyapelella-Mulhalkele road with the exception on Mulhalkele bridge, Kurundu-oya Katugastota-Galagedara road (a) Up to Madawela junction, 6 [‡] milepost (b) 6 [‡] milepost to 7 [‡] milepost (c) 7 [‡] milepost to 9 [‡] milepost (d) Up to Madawela junction, 6 [‡] milepost (c) 7 [‡] milepost to 9 [‡] milepost (d) Up to Madawela junction, 6 [‡] milepost (d) Up to Madawela junction, 6 [‡] milepost (d) Mulhalkele Kabaragala road. Madulkele-Kabaragala road. <td< td=""><td>$\begin{array}{c} 3 \\ 4 \\ 3 \\ 3 \\ 5 \\ 5 \\ 5 \\ 3 \\ 6 \\ 5 \\ 3 \\ 6 \\ 6 \\ 4 \\ 4 \\ 4 \\ 4 \\ 4 \\ 4 \\ 4 \\ 4$</td></td<>	$\begin{array}{c} 3 \\ 4 \\ 3 \\ 3 \\ 5 \\ 5 \\ 5 \\ 3 \\ 6 \\ 5 \\ 3 \\ 6 \\ 6 \\ 4 \\ 4 \\ 4 \\ 4 \\ 4 \\ 4 \\ 4 \\ 4$
69 70 71 71A 72 73 74 75 76 77 78 79 80 81	••• ••• ••	U. D. C., Gampola Do. P. W. D. Do. D. R. C., Matale P. W. D. Do. Do. Do. Do. Do. Do. Do. Do. Do.	· · · · · · · · · · · · · · · · · · ·	Habarana-Dambulla road	$\begin{array}{c} 3 \\ 4 \\ 3 \\ 3 \\ 5 \\ 5 \\ 5 \\ 3 \\ 6 \\ 5 \\ 3 \\ 6 \\ 6 \\ 4 \\ 4 \\ 4 \\ 4 \\ 4 \\ 4 \\ 4 \\ 4$
76 77 78 30 31 32 33	••• ••• ••	U. D. C., Gampola Do. P. W. D. Do. D. R. C., Matale P. W. D. Do. Do. Do. Do. Do. Do. Do. Do. Do. D	· · · · · · · · · · · · · · · · · · ·	 Habarana-Dambulla road	$\begin{array}{c} 3 \\ 4 \\ 3 \\ 3 \\ 3 \\ 5 \\ 5 \\ 3 \\ 5 \\ 5 \\ 3 \\ 6 \\ 4 \\ 4 \\ 4 \\ 4 \\ 4 \\ 4 \\ 4 \\ 4 \\ 4$
$\begin{array}{c} 69\\ 70\\ 70\\ 71\\ 72\\ 73\\ 74\\ 75\\ 76\\ 76\\ 77\\ 78\\ 79\\ 30\\ 31\\ 32\\ 33\\ 34\\ 34\\ 34\\ 34\\ 34\\ 35\\ 34\\ 35\\ 35\\ 35\\ 35\\ 35\\ 35\\ 35\\ 35\\ 35\\ 35$	••• ••• ••	U. D. C., Gampola Do. P. W. D. Do. D. R. C., Matale P. W. D. Do. Do. Do. Do. Do. Do. Do. Do. Do. D	· · · · · · · · · · · · · · · · · · ·	Habarana-Dambulla road	$\begin{array}{c} 3 \\ 4 \\ 3 \\ 3 \\ 5 \\ 5 \\ 5 \\ 3 \\ 6 \\ 5 \\ 3 \\ 6 \\ 6 \\ 4 \\ 4 \\ 4 \\ 4 \\ 4 \\ 4 \\ 4 \\ 4$
69 70 71 71a 72 73 74 75 76 77 78 79 80 81	••• ••• ••	U. D. C., Gampola Do. P. W. D. Do. D. R. C., Matale P. W. D. Do. Do. Do. Do. Do. Do. Do. Do. Do. D	· · · · · · · · · · · · · · · · · · ·	 Habarana-Dambulla road	$\begin{array}{c} 3 \\ 4 \\ 3 \\ 3 \\ 3 \\ 5 \\ 5 \\ 3 \\ 5 \\ 5 \\ 3 \\ 6 \\ 4 \\ 4 \\ 4 \\ 4 \\ 4 \\ 4 \\ 4 \\ 4 \\ 4$
$\begin{array}{c} 69\\ 70\\ 71\\ 72\\ 73\\ 75\\ 76\\ 77\\ 75\\ 76\\ 77\\ 78\\ 79\\ 30\\ 31\\ 32\\ 33\\ 34\\ 55\\ 56\\ 77\\ 7\\ 7\\ 7\\ 7\\ 7\\ 7\\ 7\\ 7\\ 7\\ 7\\ 7\\ 7$	••• ••• ••	U. D. C., Gampola Do. P. W. D. Do. D. R. C., Matale P. W. D. Do. Do. Do. Do. Do. Do. Do. Do. Do. D	· · · · · · · · · · · · · · · · · · ·	 Habarana-Dambulla road Hill street Illawatura road Kadugannawa-Alagalla road Kaikawela-Magallewa minor road (first section up to 1⁴/₂ milepost) Kalalpitiya-Ukuwela road Kandy-Ampitiya road Kandy-Ampitiya road Kandy-Matale-Nalanda-Dambulla road : (a) Kandy to 31st milepost, Nalanda-oya bridge (with the exception of the Katugastota bridge on which the maximum weight allowed is 3 tons (b) 31st milepost to Dambulla Kandy-Rikiligasgoda-Padiyapelella-Mulhalkele road with the exception of Mulhalkele bridge, Kurundu-oya Katugastota-Galagedara road (a) Up to Madawela junction, 6³/₄ milepost (b) 6³/₄ milepost to 9¹/₄ milepost (c) 7¹/₄ milepost to 9¹/₄ milepost (d) Up to Madawela road Katugastota-Madulkele road (a) Up to Madawela junction, 6³/₄ milepost (b) 6³/₄ milepost to 9¹/₄ milepost (c) 7¹/₄ milepost to 9¹/₄ milepost Madulkele-Kabaragala road Madulkele-Conanagala road Madulkele-Oonanagala road Mavalapitiya-Dolosbage road Norwood bridge Campion road Norwood bridge Campion road 	$\begin{array}{c} 3 \\ 4 \\ 3 \\ 3 \\ 3 \\ 5 \\ 5 \\ 3 \\ 5 \\ 5 \\ 3 \\ 6 \\ 4 \\ 4 \\ 4 \\ 4 \\ 4 \\ 4 \\ 4 \\ 4 \\ 4$
$\begin{array}{c} 69\\ 70\\ 71\\ 72\\ 73\\ 74\\ 75\\ 76\\ 77\\ 78\\ 79\\ 30\\ 31\\ 32\\ 33\\ 45\\ 56\\ 77\\ 88\\ .\\ 8\\ .$	••• ••• ••	U. D. C., Gampola Do. P. W. D. Do. Do. Do. Do. Do. Do. Do. Do. Do. D	· · · · · · · · · · · · · · · · · · ·	 Habarana-Dambulla road Hill street Illawatura road Iriyagama-Aladeniya road Kadugannawa-Alagalla road Kadugannawa-Alagalla road Kakawela-Magallewa minor road (first section up to 1⁴/₄ milepost) Kalalpitiya-Ukuwela road Kandy-Ampitiya road Kandy-Matale-Nalanda-Dambulla road : (a) Kandy to 31st milepost, Nalanda-oya bridge (with the exception of th Katugastota bridge on which the maximum weight allowed is 3 tons (b) 31st milepost to Dambulla Kandy-Rikiligasgoda-Padiyapelella-Mulhalkele road with the exception of Mulhalkele bridge, Kurundu-oya Katugastota-Galagedara road Katugastota-Madulkele road : (a) Up to Madawela junction, 6³/₄ milepost (b) 6³/₄ milepost to 9¹/₄ milepost (c) 7¹/₄ milepost to 9¹/₄ milepost (d) Up to Madawela junction, 6³/₄ milepost (e) 7¹/₄ milepost to 9¹/₄ milepost (f) 7¹/₄ milepost to 9¹/₄ milepost (g) 7¹/₄ milepost of 1¹/₄ milepost (h) 6³/₄ milepost to 9¹/₄ milepost (h) 6³/₄ milepost ($\begin{array}{c} 3 \\ 3 \\ 3 \\ 3 \\ 3 \\ 5 \\ 3 \\ 5 \\ 3 \\ 5 \\ 3 \\ 5 \\ 3 \\ 5 \\ 3 \\ 5 \\ 3 \\ 5 \\ 4 \\ 4 \\ 4 \\ 4 \\ 4 \\ 4 \\ 4 \\ 4 \\ 4$
$\begin{array}{cccccccccccccccccccccccccccccccccccc$	••• ••• ••	U. D. C., Gampola Do. P. W. D. Do. D. R. C., Matale P. W. D. Do. Do. Do. Do. Do. Do. Do. Do. Do. D		 Habarana-Dambulla road Hill street Illawatura road Iriyagama-Alagalla road Kaduganawa-Alagalla road Kaikawela-Magallewa minor road (first section up to 1⁴/₂ milepost) Kalalpitiya-Ukuwela road . Kandy-Ampitiya road Kandy-Matale-Nalanda-Dambulla road : (a) Kandy to 31st milepost, Nalanda-oya bridge (with the exception of the Katugastota bridge on which the maximum weight allowed is 3 tons (b) 31st milepost to Dambulla Kandy-Rikiligasgoda-Padiyapelella-Mulhalkele road with the exception of Mulhalkele bridge, Kurundu-oya Katugastota-Galagedara road Katugastota-Galagedara road Katugastota Madulkele road : (a) Up to Madawela junction, 6³/₄ milepost (b) 6³/₄ milepost to 7³/₄ milepost (c) 7¹/₄ milepost to 7³/₄ milepost Lindula-Nanu-oya-Nuwara Eliya road Madulkele-Kabaragala road Madulkele-Onanagala road Madulkele-Onanagala road Madulkele-Conanagala road Madulkele-Conanagala road Madulkele-Conanagala road Madulkele-Onanagala road Madulkele-Onanagala road Madulkele-Binterne road 1 to 8¹/₄ miles Norton-Luccombe road 1 to 8¹/₄ miles Norwood bridge Campion road Nugatenne-Deanstone branch road Lady McCallum's drive 	$\begin{array}{c} 3 \\ 3 \\ 4 \\ 3 \\ 3 \\ 3 \\ 5 \\ 3 \\ 5 \\ 3 \\ 5 \\ 3 \\ 5 \\ 3 \\ 4 \\ 4 \\ 4 \\ 4 \\ 4 \\ 4 \\ 4 \\ 4 \\ 4$
$\begin{array}{c} 69\\ 70\\ 71\\ 72\\ 73\\ 74\\ 75\\ 76\\ 77\\ 78\\ 79\\ 30\\ 31\\ 32\\ 33\\ 45\\ 56\\ 77\\ 88\\ .\\ 8\\ .$	••• ••• ••	U. D. C., Gampola Do. P. W. D. Do. Do. Do. Do. Do. Do. Do. Do. Do. D	· · · · · · · · · · · · · · · · · · ·	 Habarana-Dambulla road Hill street Illawatura road Iriyagama-Aladeniya road Kadugannawa-Alagalla road Kadugannawa-Alagalla road Kakawela-Magallewa minor road (first section up to 1⁴/₄ milepost) Kalalpitiya-Ukuwela road Kandy-Ampitiya road Kandy-Matale-Nalanda-Dambulla road : (a) Kandy to 31st milepost, Nalanda-oya bridge (with the exception of th Katugastota bridge on which the maximum weight allowed is 3 tons (b) 31st milepost to Dambulla Kandy-Rikiligasgoda-Padiyapelella-Mulhalkele road with the exception of Mulhalkele bridge, Kurundu-oya Katugastota-Galagedara road Katugastota-Madulkele road : (a) Up to Madawela junction, 6³/₄ milepost (b) 6³/₄ milepost to 9¹/₄ milepost (c) 7¹/₄ milepost to 9¹/₄ milepost (d) Up to Madawela junction, 6³/₄ milepost (e) 7¹/₄ milepost to 9¹/₄ milepost (f) 7¹/₄ milepost to 9¹/₄ milepost (g) 7¹/₄ milepost of 1¹/₄ milepost (h) 6³/₄ milepost to 9¹/₄ milepost (h) 6³/₄ milepost ($\begin{array}{c} 3 \\ 3 \\ 3 \\ 3 \\ 3 \\ 5 \\ 3 \\ 5 \\ 3 \\ 5 \\ 3 \\ 5 \\ 3 \\ 5 \\ 3 \\ 5 \\ 3 \\ 5 \\ 4 \\ 4 \\ 4 \\ 4 \\ 4 \\ 4 \\ 4 \\ 4 \\ 4$

1233

ļ

PART I. (GENERAL) - CEYLON GOVERNMENT GAZETTE - Aug. 11, 1933

Column II.

Tons.

193	• •	P. W.	D.		New Bazaar street	4½
194			Do.	••	Queen's Cottage to Hawa Eliya viâ Kachcheri corner	41
195	••		Do.		Uda Pussellawa road junction to Brewery, Nuwara Eliya	$ 4\frac{1}{2}$
196	••		Do.		Nuwara Eliya-Uda Pussellawa road	$ 4\frac{1}{2}$
197			Do.		Nuwara Eliya-Welimada road	$ 4\frac{1}{2}$
198	••		Do.		Oonanagala-Madulkele road (Public Works Department)	$ 4\frac{1}{2}$
199	••		Do.	••	Padiyapelella-Ellamulla road	$, \frac{41}{5}$
200	••		Do.	• •	Palapatwela-Galawela road up to the 36 ¹ / ₂ milepost	
201	••		Do.		Pupuressa road	
202	••		Do.		Pussellawa-Ramboda-Nuwara Eliya road (with the exception No. 34/8 on the 34th mile, over which the gross weight and speare restricted to $2\frac{1}{2}$ tons and 4 miles per hour respectively)	on of bridge bed of vehicles $\dots 4\frac{1}{2}$
203			Do.		Riverside-Ulapane road	
$200 \\ 204$	•••		Do.		Rattota road from junction with Kandy-Dambulla road to Rat	tota only
205		U. D.	C., Gampola		Slaughter House road	3
206	••	P. W.		••	Talatuoya-Kirimetiya estate road	3
207			Do.	•.•	Talawakele-Watagoda road	4
208	••		Do.		Trincomalie street, Matale	5
209	••		Do.		Ulapane-Riverside road	5
210		P . R .	C., C. P.	••	Vellaioya-Shanon estate cart road (only pneumatic tyred vehicles	
211		P. W.	D.	••	Wallaha road	3
212	••		Do.	•••	Wanarajah branch road up to, but not over, Castlereagh bridge	
					and up to Osborne factory $2\frac{1}{2}$ tons)	41
213	••		Do.	••	Watagoda-Tawalantenna road :	· .
				-	(a) Tawalantenna to Pundaluoya (with the exception of the bridge on which only 2 tons are allowed at 4 miles vehicle to be on the bridge at one time)	per hour, one
					(b) Watagoda to Pundaluoya	$3\frac{1}{2}$
214	••		Do.	••	Wattegama to Ukuwela Railway Station and thence to the	
			-		Kandy-Matale road	
215	••	D. R.	C., Matale	••	Yatawatta-Selagama factory minor road (from junction with the Department road at Yatawatta near the 264 milepost to Sela total length 13 miles speed not to exceed 10 miles per hour)	gama factory,
•				. 1		5
					Southern Province.	
216	••	D. R.	C., Galle	••	Approach roads to Goods Sheds, Induruwa, Kosgoda, Balapitiy	a, Talpe, and
					Ahangama	3
217	••		C., Matara	••	Approach road to Goods Shed, Kamburugamuwa	· 5
218	••	P. W		••	Ambalangoda Elpitiya road	
219	••		Do.	• •	Beliatta-Tangalla road	
220	••		Do.	••	Dikwella-Beliatta road (speed over Godakumbura bridge not to	exceed 4 miles
001			Da		per hour) Galle-Baddegama road (speed not to exceed 4 miles per hour ov	
221	••		Do.	••	the 9th milestone)	
000		M			China Garden Cross steret	3
222	••,	м. с.	, Galle	• •	China Garden front road between Wackwella road and Haveloo	5
223	•••		Do. Do	••		•••••
224	••		Do.	••	Church Cross street	5
225	••		Do.	••	Cripps road (from Hirimbura road to metal quarry)	
226	••		Do.	••	Fort-(1) The circle formed from the Old Gate comprising parts	of (i.) Hospital
					street from the Old Gate to the junction of Pedlar street ; (ii.) Pedlar street
					from Hospital street to junction of Church street ; (iii.) Chur Realize street to Queen street ; (iii.)	ch street from
007			D-		Pedlar street to Queen street ; (iv.) Queen street Leyn Bann street from the Old Gate to Leyn Bann Cross street	5
227	~ •		Do. Do.	••	Leyn Bann Cross street	
$228 \\ 229$	••		Do.	••	Lighthouse street and Middle street from the New Gate to the	n 11 5
249					Lighthouse street and middle street from the New Gate to the	Public Works
	••		D 0.	••		
920	••		-	••	Department yard Bampart street from Hospital street to Messre Volkowt Prov	5
$230 \\ 231$	••		Do.		Rampart street from Hospital street to Messrs. Volkart Bros	
231	•••	~	Do. Do.		Rampart street from Hospital street to Messrs. Volkart Bros Fowl Market road	5
$\begin{array}{c} 231 \\ 232 \end{array}$		~	Do.	··· ··· ··	Rampart street from Hospital street to Messrs. Volkart Bros Fowl Market road Havelock road	- ·. 5 5
231 232 233	••	~	Do. Do. Do. Do.	••	Rampart street from Hospital street to Messrs. Volkart Bros Fowl Market road Havelock road Hirimbura road, up to but not across bridge (2 ¹ / ₂ tons allowed ov Jail road	··· 5 ·· 5 ver bridge) ·· 5
$\begin{array}{c} 231 \\ 232 \end{array}$	•••	-	Do. Do. Do.	••	Rampart street from Hospital street to Messrs. Volkart Bros Fowl Market road Havelock road Hirimbura road, up to but not across bridge (2 ¹ / ₂ tons allowed ov Jail road	··· 5 ·· 5 ver bridge) ·· 5
231 232 233 234 235	•••		Do. Do. Do. Do. Do.	•••	Rampart street from Hospital street to Messrs. Volkart Bros Fowl Market road Havelock road Hirimbura road, up to but not across bridge (2½ tons allowed ov Jail road Pedlar street from its junction with Church street to the Office Officer of Health	ver bridge) 5 5 5 5 of the Medical
231 232 233 234 235 236	•••	•	Do. Do. Do. Do. Do. Do.	•••	Rampart street from Hospital street to Messrs. Volkart Bros Fowl Market road Havelock road Hirimbura road, up to but not across bridge (2½ tons allowed ov Jail road Pedlar street from its junction with Church street to the Office Officer of Health Road from Customs road to New Gate	ver bridge) 5 of the Medical 5
231 232 233 234 235 236 236 237	•••	-	Do. Do. Do. Do. Do. Do. Do.	•••	Rampart street from Hospital street to Messrs. Volkart Bros Fowl Market road Havelock road Hirimbura road, up to but not across bridge (2½ tons allowed ov Jail road Pedlar street from its junction with Church street to the Office Officer of Health Road from Customs road to New Gate Talbot Town road between Colombo-Galle road and Wackwell	ver bridge) 5 of the Medical 5
231 232 233 234 235 236 237 238	•••	•	Do. Do. Do. Do. Do. Do. Do. Do. Do.	•••	Rampart street from Hospital street to Messrs. Volkart Bros Fowl Market road Havelock road Hirimbura road, up to but not across bridge (2½ tons allowed ov Jail road Pedlar street from its junction with Church street to the Office Officer of Health Road from Customs road to New Gate Talbot Town road between Colombo-Galle road and Wackwella Wackwella road from Havelock road to the Colombo-Galle road	
231 232 233 234 235 236 237 238 239	•••	~	Do. Do. Do. Do. Do. Do. Do. Do. Do. Do.	•••	Rampart street from Hospital street to Messrs. Volkart Bros Fowl Market road Havelock road Hirimbura road, up to but not across bridge (2½ tons allowed ov Jail road Pedlar street from its junction with Church street to the Office Officer of Health Road from Customs road to New Gate Talbot Town road between Colombo-Galle road and Wackwella Wackwella road from Havelock road to the Colombo-Galle road Ward street .	
231 232 233 234 235 236 237 238 239 240	•••	P. W	Do. Do. Do. Do. Do. Do. Do. Do. Do. Do.	· · · · · · · · · · · · · · · · · · ·	Rampart street from Hospital street to Messrs. Volkart Bros Fowl Market road Havelock road Hirimbura road, up to but not across bridge (2½ tons allowed on Jail road Pedlar street from its junction with Church street to the Office Officer of Health Road from Customs road to New Gate Talbot Town road between Colombo-Galle road and Wackwella Wackwella road from Havelock road to the Colombo-Galle road Ward street . Hambantota-Wellawaya road from Andalla to Tanamalurila	
231 232 233 234 235 236 237 238 239 240 241	· · · · · · · · · · · · · · · · · · ·	P. W	Do. Do. Do. Do. Do. Do. Do. Do. Do. Do.	· · · · · · · · · · · · · · · · · · ·	Rampart street from Hospital street to Messrs. Volkart Bros Fowl Market road Havelock road Hirimbura road, up to but not across bridge (2½ tons allowed ov Jail road Pedlar street from its junction with Church street to the Office Officer of Health Road from Customs road to New Gate Talbot Town road between Colombo-Galle road and Wackwella Wackwella road from Havelock road to the Colombo-Galle road Ward street . Hambantota-Wellawaya road from Andalla to Tanamalwila Weligama-Telijijawela road (up to the 2nd milepost oply)	5 ver bridge) 5 of the Medical 5 5 5 5 5 5 5 5 5 5 5 5 5 5 5 3
231 232 233 234 235 236 237 238 239 240	•••	P. W	Do. Do. Do. Do. Do. Do. Do. Do. Do. Do.	· · · · · · · · · · · · · · · · · · ·	Rampart street from Hospital street to Messrs. Volkart Bros Fowl Market road Havelock road Hirimbura road, up to but not across bridge (2½ tons allowed or Jail road Pedlar street from its junction with Church street to the Office Officer of Health Road from Customs road to New Gate Talbot Town road between Colombo-Galle road and Wackwella Wackwella road from Havelock road to the Colombo-Galle road Ward street . Hambantota-Wellawaya road from Andalla to Tanamalwila Weligama-Telijjawela road (up to the 2nd milepost only) Weligatta-Bundala road (speed not to exceed 4 miles per hour ov	
231 232 233 234 235 236 237 238 239 240 241 242	· · · · · · · · · · · · · · · · · · ·	P. W	Do. Do. Do. Do. Do. Do. Do. Do. Do. Do.	· · · · · · · · · · · · · · · · · · ·	Rampart street from Hospital street to Messrs. Volkart Bros Fowl Market road Havelock road Hirimbura road, up to but not across bridge (2½ tons allowed ov Jail road Pedlar street from its junction with Church street to the Office Officer of Health Road from Customs road to New Gate Talbot Town road between Colombo-Galle road and Wackwella Wackwella road from Havelock road to the Colombo-Galle road Ward street . Hambantota-Wellawaya road from Andalla to Tanamalwila Weligama-Telijjawela road (up to the 2nd milepost only) Weligatta-Bundala road (speed not to exceed 4 miles per hour ov on the 9th mile)	
231 232 233 234 235 236 237 238 239 240 241	· · · · · · · · · · · · · · · · · · ·	P. W	Do. Do. Do. Do. Do. Do. Do. Do. Do. Do.	· · · · · · · · · · · · · · · · · · ·	Rampart street from Hospital street to Messrs. Volkart Bros Fowl Market road Havelock road Hirimbura road, up to but not across bridge (2½ tons allowed ov Jail road Pedlar street from its junction with Church street to the Office Officer of Health Road from Customs road to New Gate Talbot Town road between Colombo-Galle road and Wackwella Wackwella road from Havelock road to the Colombo-Galle road Ward street . Hambantota-Wellawaya road from Andalla to Tanamalwila Weligama-Telijjawela road (up to the 2nd milepost only) Weligatta-Bundala road (speed not to exceed 4 miles per hour ov on the 9th mile) Wirawila-Kirinda (from the 10½ milepost to Kirinda)	
231 232 233 234 235 236 237 238 239 240 241 242	· · · · · · · · · · · · · · · · · · ·	P. W	Do. Do. Do. Do. Do. Do. Do. Do. Do. Do.	· · · · · · · · · · · · · · · · · · ·	Rampart street from Hospital street to Messrs. Volkart Bros Fowl Market road Havelock road Hirimbura road, up to but not across bridge (2½ tons allowed ov Jail road Pedlar street from its junction with Church street to the Office Officer of Health Road from Customs road to New Gate Talbot Town road between Colombo-Galle road and Wackwella Wackwella road from Havelock road to the Colombo-Galle road Ward street . Hambantota-Wellawaya road from Andalla to Tanamalwila Weligama-Telijjawela road (up to the 2nd milepost only) Weligatta-Bundala road (speed not to exceed 4 miles per hour ov on the 9th mile)	5 ver bridge) 5 of the Medical 5 troad 5 d 5 d 5 d 5 3 3 ter bridge No. 1
231 232 233 234 235 236 237 238 239 240 241 242	· · · · · · · · · · · · · · · · · · ·	P. W	Do. Do. Do. Do. Do. Do. Do. Do. Do. Do.	· · · · · · · · · · · · · · · · · · ·	Rampart street from Hospital street to Messrs. Volkart Bros Fowl Market road Havelock road Hirimbura road, up to but not across bridge (2½ tons allowed or Jail road Pedlar street from its junction with Church street to the Office Officer of Health Road from Customs road to New Gate Talbot Town road between Colombo-Galle road and Wackwella Wackwella road from Havelock road to the Colombo-Galle road Ward street . Hambantota-Wellawaya road from Andalla to Tanamalwila Weligama-Telijjawela road (up to the 2nd milepost only) Weligatta-Bundala road (speed not to exceed 4 miles per hour ov on the 9th mile) Wirawila-Kirinda (from the 10¼ milepost to Kirinda) Northern province. Approach road to Goods Shed, Jaffna	5 ver bridge) 5 of the Medical 5 troad 5 d 5 d 5 d 5 3 ter bridge No. 1 3 3
231 232 233 234 235 236 237 238 239 240 241 242 243 244 245		P. W	Do. Do. Do. Do. Do. Do. Do. Do. Do. Do.	· · · · · · · · · · · · · · · · · · ·	Rampart street from Hospital street to Messrs. Volkart Bros Fowl Market road Havelock road Hirimbura road, up to but not across bridge (2½ tons allowed or Jail road Pedlar street from its junction with Church street to the Office Officer of Health Road from Customs road to New Gate Talbot Town road between Colombo-Galle road and Wackwella Wackwella road from Havelock road to the Colombo-Galle road Ward street . Hambantota-Wellawaya road from Andalla to Tanamalwila Weligama-Telijjawela road (up to the 2nd milepost only) Weligatta-Bundala road (speed not to exceed 4 miles per hour ov on the 9th mile) Wirawila-Kirinda (from the 10 ³ / ₄ milepost to Kirinda) Northern province. Approach road to Goods Shed, Jaffna Laffna-Elephant Pass road (miles 1661 to 1001)	5 ver bridge) 5 of the Medical 5 5 5 5 5 5 5 5 3 3 3 3 3 3
231 232 233 234 235 236 237 238 239 240 241 242 243 244		P. W	Do. Do. Do. Do. Do. Do. Do. Do. Do. Do.	· · · · · · · · · · · · · · · · · · ·	Rampart street from Hospital street to Messrs. Volkart Bros Fowl Market road Havelock road Hirimbura road, up to but not across bridge (2½ tons allowed or Jail road Pedlar street from its junction with Church street to the Office Officer of Health Road from Customs road to New Gate Talbot Town road between Colombo-Galle road and Wackwella Wackwella road from Havelock road to the Colombo-Galle road Ward street . Hambantota-Wellawaya road from Andalla to Tanamalwila Weligama-Telijjawela road (up to the 2nd milepost only) Weligatta-Bundala road (speed not to exceed 4 miles per hour ov on the 9th mile) Wirawila-Kirinda (from the 10¾ milepost to Kirinda) Northern province. Approach road to Goods Shed, Jaffna Jaffna-Elephant Pass road (miles 1 to 11⅓) except the portion be	5 ver bridge) 5 of the Medical 5 5 5 5 5 5 5 5 3 3 3 3 3 3
231 232 233 234 235 2366 237 238 239 240 241 242 243 244 245 246		P. W	Do. Do. Do. Do. Do. Do. Do. Do. Do. Do.	· · · · · · · · · · · · · · · · · · ·	Rampart street from Hospital street to Messrs. Volkart Bros Fowl Market road Havelock road Hirimbura road, up to but not across bridge (2½ tons allowed or Jail road Pedlar street from its junction with Church street to the Office Officer of Health Road from Customs road to New Gate Talbot Town road between Colombo-Galle road and Wackwella Wackwella road from Havelock road to the Colombo-Galle road Ward street . Hambantota-Wellawaya road from Andalla to Tanamalwila Weligama-Telijjawela road (up to the 2nd milepost only) Weligatta-Bundala road (speed not to exceed 4 miles per hour ov on the 9th mile) Wirawila-Kirinda (from the 10¼ milepost to Kirinda) Northern province. Approach road to Goods Shed, Jaffna Jaffna-Elephant Pass road (miles 166½ to 199½) Jaffna-Kankesanturai road (miles 1 to 11½) except the portion be	5 5 5 of the Medical 5 of the Medical 5 3
231 232 233 234 235 236 237 238 239 240 241 242 243 244 245		P. W	Do. Do. Do. Do. Do. Do. Do. Do. Do. Do.	· · · · · · · · · · · · · · · · · · ·	Rampart street from Hospital street to Messrs. Volkart Bros Fowl Market road Havelock road Hirimbura road, up to but not across bridge ($2\frac{1}{2}$ tons allowed ov Jail road Pedlar street from its junction with Church street to the Office Officer of Health Road from Customs road to New Gate Talbot Town road between Colombo-Galle road and Wackwella Wackwella road from Havelock road to the Colombo-Galle road Ward street Hambantota-Wellawaya road from Andalla to Tanamalwila Weligama-Telijjawela road (up to the 2nd milepost only) Weligatta-Bundala road (speed not to exceed 4 miles per hour ov on the 9th mile) Wirawila-Kirinda (from the $10\frac{2}{4}$ milepost to Kirinda) Northern province. Approach road to Goods Shed, Jaffna Jaffna-Elephant Pass road (miles $166\frac{1}{2}$ to $199\frac{1}{2}$) Jaffna-Kankesanturai road (miles $160\frac{1}{2}$ to $11\frac{1}{2}$) except the portion be road and Manipay road	5 5 5 of the Medical 5 of the Medical 5 3
231 232 233 234 235 236 237 238 239 240 241 242 243 244 245 246 247	· · · · · · · · · · · · · · · · · · ·	P. W	Do. Do. Do. Do. Do. Do. Do. Do. Do. Do.	· · · · · · · · · · · · · · · · · · ·	Rampart street from Hospital street to Messrs. Volkart Bros Fowl Market road Havelock road Hirimbura road, up to but not across bridge (2½ tons allowed or Jail road Pedlar street from its junction with Church street to the Office Officer of Health Road from Customs road to New Gate Talbot Town road between Colombo-Galle road and Wackwella Wackwella road from Havelock road to the Colombo-Galle road Ward street . Hambantota-Wellawaya road from Andalla to Tanamalwila Weligama-Telijjawela road (up to the 2nd milepost only) Weligatta-Bundala road (speed not to exceed 4 miles per hour ov on the 9th mile) Wirawila-Kirinda (from the 10¼ milepost to Kirinda) Northern province. Approach road to Goods Shed, Jaffna Jaffna-Elephant Pass road (miles 166¼ to 199½) Jaffna-Kankesanturai road (miles 1 to 11½) except the portion be road and Manipay road Jaffna-Karativu road from the 9th milepost up to the 14¼ mil- including ferry)	5 ver bridge) 5 of the Medical 5 5 a road 5 d 5 d 5 er bridge No. 1 3 3 3 3 3 3 3 3
231 232 233 234 235 236 237 238 239 240 241 242 243 244 245 246 247 248	· · · · · · · · · · · · · · · · · · ·	P. W	Do. Do. Do. Do. Do. Do. Do. Do. Do. Do.	· · · · · · · · · · · · · · · · · · ·	Rampart street from Hospital street to Messrs. Volkart Bros Fowl Market road Havelock road Hirimbura road, up to but not across bridge (2½ tons allowed or Jail road Pedlar street from its junction with Church street to the Office Officer of Health Road from Customs road to New Gate Talbot Town road between Colombo-Galle road and Wackwella Wackwella road from Havelock road to the Colombo-Galle road Ward street . Hambantota-Wellawaya road from Andalla to Tanamalwila Weligama-Telijjawela road (up to the 2nd milepost only) Weligatta-Bundala road (speed not to exceed 4 miles per hour ov on the 9th mile) Wirawila-Kirinda (from the 10¾ milepost to Kirinda) Northern province. Approach road to Goods Shed, Jaffna Jaffna-Elephant Pass road (miles 1 to 11½) except the portion be road and Manipay road Jaffna-Karativu road from the 9th milepost up to the 14¼ mile including ferry) Jaffna-Palali road (miles 1 to 10.75)	5 ver bridge) 5 of the Medical 5 5 a road 5 d 5 d 5 er bridge No. 1 3 3 3 stween Hospital 3 epost only (not 3
231 232 233 234 235 236 237 238 239 240 241 242 243 244 245 246 247 248 *249		P. W	Do. Do. Do. Do. Do. Do. Do. Do. Do. Do.	· · · · · · · · · · · · · · · · · · ·	 Rampart street from Hospital street to Messrs. Volkart Bros Fowl Market road Havelock road Harvelock road, up to but not across bridge (2½ tons allowed or Jail road Pedlar street from its junction with Church street to the Office Officer of Health Road from Customs road to New Gate Talbot Town road between Colombo-Galle road and Wackwella Wackwella road from Havelock road to the Colombo-Galle road Ward street . Hambantota-Wellawaya road from Andalla to Tanamalwila Weligatta-Bundala road (up to the 2nd milepost only) Weligatta-Bundala road (speed not to exceed 4 miles per hour ov on the 9th mile) Wirawila-Kirinda (from the 10½ milepost to Kirinda) Northern province. Approach road to Goods Shed, Jaffna Jaffna-Elephant Pass road (miles 1 to 11½) except the portion be road and Manipay road Jaffna-Karativu road from the 9th milepost up to the 14¼ mile including ferry) Jaffna-Palali road (miles 1 to 10·75) Jaffna-Point Pedro road (miles 1 to 21) 	5 ver bridge) 5 of the Medical 5 5 a road 5 d 5 d 5 er orad 5 3 3 3 3 3 3 3 3 3 3 3 3 3 3 3 3 3 3 3
231 232 233 234 235 236 236 237 238 239 240 241 242 243 244 245 246 247 248 *249 250		P. W	Do. Do. Do. Do. Do. Do. Do. Do. Do. Do.	· · · · · · · · · · · · · · · · · · ·	Rampart street from Hospital street to Messrs. Volkart Bros Fowl Market road Havelock road Hirimbura road, up to but not across bridge ($2\frac{1}{2}$ tons allowed ov Jail road Pedlar street from its junction with Church street to the Office Officer of Health Road from Customs road to New Gate Talbot Town road between Colombo-Galle road and Wackwella Wackwella road from Havelock road to the Colombo-Galle road Ward street . Hambantota-Wellawaya road from Andalla to Tanamalwila Weligama-Telijjawela road (up to the 2nd milepost only) Weligatta-Bundala road (speed not to exceed 4 miles per hour ov on the 9th mile) Wirawila-Kirinda (from the $10\frac{2}{4}$ milepost to Kirinda) Northern province. Approach road to Goods Shed, Jaffna Jaffna-Elephant Pass road (miles 1 to $11\frac{1}{2}$) except the portion be road and Manipay road Jaffna-Karativu road from the 9th milepost up to the $14\frac{1}{4}$ mile including ferry) Jaffna-Palali road (miles 1 to 10.75) Jaffna-Punnalai road (miles 1 to $10\frac{1}{2}$)	5 ver bridge) 5 of the Medical 5 5 a road 5 d 5 d 5 er bridge No. 1 3 3 3 3 3 3 3 3 3 3 3 3 3 3 3 3 3 3 3 3 3 3 3 3 3 3 3 3 3 3 3 3
231 232 233 234 235 236 237 238 239 240 241 242 243 244 245 246 247 248 *249		P. W	Do. Do. Do. Do. Do. Do. Do. Do. Do. Do.	· · · · · · · · · · · · · · · · · · ·	 Rampart street from Hospital street to Messrs. Volkart Bros Fowl Market road Havelock road Harbour road, up to but not across bridge (2½ tons allowed or Jail road Pedlar street from its junction with Church street to the Office Officer of Health Road from Customs road to New Gate Talbot Town road between Colombo-Galle road and Wackwella Wackwella road from Havelock road to the Colombo-Galle road Ward street . Hambantota-Wellawaya road from Andalla to Tanamalwila Weligatta-Bundala road (up to the 2nd milepost only) Weligatta-Bundala road (speed not to exceed 4 miles per hour ov on the 9th mile) Wirawila-Kirinda (from the 10½ milepost to Kirinda) Northern province. Approach road to Goods Shed, Jaffna Jaffna-Elephant Pass road (miles 1 to 11½) except the portion be road and Manipay road Jaffna-Karativu road from the 9th milepost up to the 14¼ mili including ferry) Jaffna-Palali road (miles 1 to 10.75) Jaffna-Punnalai road (miles 1 to 21) Jaffna-Punnalai road (miles 1 to 10½) 	5 ver bridge) 5 of the Medical 5 5 a road 5 5 5 3 3 3 3
231 232 233 234 235 236 236 237 238 239 240 241 242 243 244 245 246 247 248 *249 250		P. W	Do. Do. Do. Do. Do. Do. Do. Do. Do. Do.	· · · · · · · · · · · · · · · · · · ·	Rampart street from Hospital street to Messrs. Volkart Bros Fowl Market road Havelock road Hirimbura road, up to but not across bridge (2½ tons allowed or Jail road Pedlar street from its junction with Church street to the Office Officer of Health Road from Customs road to New Gate Talbot Town road between Colombo-Galle road and Wackwella Wackwella road from Havelock road to the Colombo-Galle road Ward street . Hambantota-Wellawaya road from Andalla to Tanamalwila Weligama-Telijjawela road (up to the 2nd milepost only) Weligatta-Bundala road (speed not to exceed 4 miles per hour ov on the 9th mile) Wirawila-Kirinda (from the 10½ milepost to Kirinda) Northern province. Approach road to Goods Shed, Jaffna Jaffna-Elephant Pass road (miles 166½ to 199½) Jaffna-Kanakesanturai road (miles 1 to 11½) except the portion be road and Manipay road Jaffna-Palali road (miles 1 to 21) Jaffna-Palali road (miles 1 to 10.75) Jaffna-Punnalai road (miles 1 to 10½) Stanley road Lastern Province.	5 ver bridge) 5 of the Medical 5 5 a road 5 d 5 d 5 d 5 er bridge No. 1 3 31 32 31 3 3
231 232 233 234 235 236 236 237 238 239 240 241 242 243 244 245 246 247 248 *249 250		•	Do. Do. Do. Do. Do. Do. Do. Do. Do. Do.	· · · · · · · · · · · · · · · · · · ·	Rampart street from Hospital street to Messrs. Volkart Bros Fowl Market road Havelock road Hirimbura road, up to but not across bridge (2½ tons allowed or Jail road Pedlar street from its junction with Church street to the Office Officer of Health Road from Customs road to New Gate Talbot Town road between Colombo-Galle road and Wackwelle Wackwella road from Havelock road to the Colombo-Galle road Ward street . Hambantota-Wellawaya road from Andalla to Tanamalwila Weligama-Telijjawela road (up to the 2nd milepost only) Weligatta-Bundala road (speed not to exceed 4 miles per hour ov on the 9th mile) Wirawila-Kirinda (from the 10½ milepost to Kirinda) Northern province. Approach road to Goods Shed, Jaffna Jaffna-Elephant Pass road (miles 166½ to 199½) Jaffna-Kankesanturai road (miles 1 to 11½) except the portion be road and Manipay road Jaffna-Palali road (miles 1 to 21) Jaffna-Point Pedro road (miles 1 to 21) Jaffna-Punnalai road (miles 1 to 10½) Stanley road Eastern Province.	5 ver bridge) 5 of the Medical 5 5 a road 5 d 5 d 5 d 5 d 5 er bridge No. 1 3 3 otween Hospital 3 epost only (not 3 3 3 3 and the second
231 232 233 234 235 236 237 238 239 240 241 242 243 244 245 246 247 248 247 248 2249 250 251		•	Do. Do. Do. Do. Do. Do. Do. Do. Do. Do.	· · · · · · · · · · · · · · · · · · ·	Rampart street from Hospital street to Messrs. Volkart Bros Fowl Market road Havelock road Hirimbura road, up to but not across bridge ($2\frac{1}{2}$ tons allowed ov Jail road Pedlar street from its junction with Church street to the Office Officer of Health Road from Customs road to New Gate Talbot Town road between Colombo-Galle road and Wackwella Wackwella road from Havelock road to the Colombo-Galle road Ward street . Hambantota-Wellawaya road from Andalla to Tanamalwila Weligama-Telijjawela road (up to the 2nd milepost only) Weligatta-Bundala road (up to the 2nd milepost only) Weligatta-Bundala road (speed not to exceed 4 miles per hour ov on the 9th mile) Wirawila-Kirinda (from the $10\frac{3}{4}$ milepost to Kirinda) Northern province. Approach road to Goods Shed, Jaffna Jaffna-Elephant Pass road (miles $1 \text{ to } 11\frac{1}{2}$) except the portion be road and Manipay road Jaffna-Karativu road from the 9th milepost up to the $14\frac{1}{4}$ mil- including ferry) Jaffna-Palali road (miles $1 \text{ to } 10^{-75}$) Jaffna-Point Pedro road (miles $1 \text{ to } 10\frac{1}{2}$) Stanley road Eastern Province. Approach roads to Passenger Stations, Batticaloa (from Coast n (2) from Kalmunai along Dhoby street, 1st Cross street)Erav malee	5 ver bridge) 5 of the Medical 5 5 a road 5 d 5 d 5 d 5 d 5 er bridge No. 1 3 3 otween Hospital 3 epost only (not 3 3 3 3 and the second
231 232 233 234 235 236 237 238 239 240 241 242 243 244 245 246 247 248 247 248 2249 250 251		•	Do. Do. Do. Do. Do. Do. Do. Do. Do. Do.	· · · · · · · · · · · · · · · · · · ·	Rampart street from Hospital street to Messrs. Volkart Bros Fowl Market road Havelock road Hirimbura road, up to but not across bridge (2½ tons allowed or Jail road Pedlar street from its junction with Church street to the Office Officer of Health Road from Customs road to New Gate Talbot Town road between Colombo-Galle road and Wackwella Wackwella road from Havelock road to the Colombo-Galle road Ward street . Hambantota-Wellawaya road from Andalla to Tanamalwila Weligama-Telijjawela road (up to the 2nd milepost only) Weligatta-Bundala road (speed not to exceed 4 miles per hour ov on the 9th mile) Wirawila-Kirinda (from the 10¼ milepost to Kirinda) Northern province. Approach road to Goods Shed, Jaffna Jaffna-Elephant Pass road (miles 1 to 11½) except the portion be road and Manipay road Jaffna-Karativu road from the 9th milepost up to the 14¼ mil- including ferry) Jaffna-Palali road (miles 1 to 10·75) Jaffna-Point Pedro road (miles 1 to 21) Jaffna-Point Pedro road (miles 1 to 10½) Stanley road (12) from Kalmunai along Dhoby street, 1st Cross street)Eram malce	5 ver bridge) 5 of the Medical 5 5 a road 5 d 5 d 5 d 5 er bridge No. 1 3 3
231 232 233 234 235 236 237 238 239 240 241 242 243 244 2445 246 247 248 •249 250 251 252		•	Do. Do. Do. Do. Do. Do. Do. Do. Do. Do.	· · · · · · · · · · · · · · · · · · ·	Rampart street from Hospital street to Messrs. Volkart Bros Fowl Market road Havelock road Hirimbura road, up to but not across bridge ($2\frac{1}{2}$ tons allowed ov Jail road Pedlar street from its junction with Church street to the Office Officer of Health Road from Customs road to New Gate Talbot Town road between Colombo-Galle road and Wackwella Wackwella road from Havelock road to the Colombo-Galle road Ward street . Hambantota-Wellawaya road from Andalla to Tanamalwila Weligama-Telijjawela road (up to the 2nd milepost only) Weligatta-Bundala road (up to the 2nd milepost only) Weligatta-Bundala road (speed not to exceed 4 miles per hour ov on the 9th mile) Wirawila-Kirinda (from the $10\frac{3}{4}$ milepost to Kirinda) Northern province. Approach road to Goods Shed, Jaffna Jaffna-Elephant Pass road (miles $1 \text{ to } 11\frac{1}{2}$) except the portion be road and Manipay road Jaffna-Karativu road from the 9th milepost up to the $14\frac{1}{4}$ mil- including ferry) Jaffna-Palali road (miles $1 \text{ to } 10^{-75}$) Jaffna-Point Pedro road (miles $1 \text{ to } 10\frac{1}{2}$) Stanley road Eastern Province. Approach roads to Passenger Stations, Batticaloa (from Coast n (2) from Kalmunai along Dhoby street, 1st Cross street)Erav malee	5 ver bridge) 5 of the Medical 5 5 a road 5 d 5 d 5 d 5 er bridge No. 1 3 3

No.

PART I. (GENERAL) - CEYLON GOVERNMENT GAZETTE - Aug. 11, 1933

. . p

r

	Road Authority.		Column I. Colum	mn T
). ~	•		Detting in Weller del and i	T
5	P. W. D. Do.	••	Batticaloa-Kalkudah road	, .
6	Do.	••	Coast road south from Batticaloa to Arugam Bay, miles 1 to 24, Kalmunai	
7	D0,	••	(only 2 tons allowed beyond the 24th milepost)	L
8	Do.		Gravets road, Trincomalee	
9	Do.		Kalkudah road	•
ő	Do.		Kalkudah-Valaichchenai road	
1	Do.		Kalladi bridge approach road	
$\frac{1}{2}$.	Do.		Kalmunai Sea View road	
3	Do.		Pottuvil-Moneragala road	
4	Do.		Trincomalee-Horawapotana road (up to the 25th milepost)	
5	Do.		Trincomalee-Kuchchaveli Yan-oya road (up to the 41 milepost)	
6	Do.		Valaichchenai loop road	
			North-Western Province.	
7	P. W. D.	••	Alawwa-Dampelessa road	
8	Do.		Approach roads to Goods Sheds, Battulu-oya, Bangadeniya, Chilaw, Kakka	-
			palliya, and Nattandiya	•
9	Do.	••	Approach roads to Goods Sheds, Bolawatta and Lunuwila	•
0	Do.	•• •	Approach road to Goods Shed, Kurunegala	
1	Do.	••	Approach road to Goods Shed, Madampe	•
2 .	Do.	• •	Approach roads to Passenger Stations, Battulu-oya, Bangadeniya, Chilaw	,
			Kakkapalliya, and Nattandiya	•
3	Do.		Approach roads to Passenger Stations, Bolawatta and Lunuwila	•
4	Do.		Approach road to Passenger Station, Kurunegala	•
5	Do.	• •	Approach road to Passenger Station, Madampe	•
6	Do.	••	Bazaar street, Kurunegala	÷
7	Do.	• •	Bo-tree road, Chilaw	•
8	Do.	•••	Chilaw-Hettipola road	•
9	Do.	• •	Chilaw-Puttalam road	•
9а.,	Do.		Circular road south and west	÷ .
0	D. R. C., Kurunegala	ι	Dambadeniya-Labuyaya road (a length of approximately 21 miles only, viz.	,
			from junction with P. W. D. road at Dambadeniya to $1\frac{3}{4}$ milepost and from	
			near the 4th milepost to $4\frac{1}{2}$ milepost)	•
ı [.]	P. W. D.	•••	Edinburgh street	•
2	U. D. C., Kurunegala	x	Esplanade street	
3	P. W. D.		Galagedera-Kurunegala road	
£	Do.		Getuwana Circular road	
5	Do.		Kachcheri road (Puttalam) .	
6	Do.		Kammala-Dankotuwa road .	
7	Do.		Kandahapola-Rambawewa road (first 3 miles only)	
· · · · · · · · · · · · · · · · · · ·	V. C.	•••	Katepillagolla-Deduru-oya road (a length of approximately 1 mile only, viz.	
			from near the 12th mile on Mallowapitiya-Rambodagalla Branch road a	ŕ
			Katepillagolla to Deduru-oya)	
9	P. W. D.	<u>.</u> .	Kuliyapitiya-Hettipola road (only $2\frac{1}{2}$ tons allowed over wooden platform	n'
·· · ·		••	bridges and speed not to exceed 4 miles per hour) \cdots	
0	Do.		Kurunegala-Dambulla road (up to the 22nd mile)	•
1	Do.		Kurunegala-Narammala road	
$\frac{1}{2}$	U. D. C., Kurunegala			
3	Do.		Section of Morris street between Puttalam road and Saunders street	
4	P. W. D.		Kurunegala-Wariyapola road (with the exception of the Maguruoya bridge on	n n
	2	•••	which the maximum weight allowed is 2 tons)	
5	Do.		Maharagama-Polgahawela road	•
6	Do.	•••	Mallowapitiya-Rambodagalla road	•
7	Do.	•••	Marawila-Udabaddawa road	
~	Do.		Mawatagama-Barandara road (first 2 miles only)	•
•	Do.	••	Nikaweratiya-Nikawewa road	•
		••		•
0	Do. Do,	••	Palavi-Kalpitiya road (from Palavi to Etalai)	•.
1 2	Do. Do.	••	Pannalai-Kuliyapitiya road.	•
z 3		••	Puttalam-Wariyapola road	•
	Do. II D. C. Kurupogola		Puttalam-Kalaoya road (2 tons only allowed over Kalaoya bridge)	•
4	U. D. C., Kurunegala		Rajapehilla road	
5	P. W. D.	••	Road from Kurunegala to Petrol Service station at Polgahawela (6 tons allower	u.
e	D-		from the Petrol Service station at Polgahawela to Kegalla)	•
в	Do. Do	••	Salt Store road (Puttalam)	•
7 .	Do.	••	Service road (Puttalam)	• .
	Do.	••	Talgodapitiya-Yatawatta road (miles 0 to 7.70)	•
8	D .	••	Tambagalla road (first half mile only up to junction with Kakkapalliya Station	n
з	Do.		approach road)	•?
8 €			TODDY MAY LODDY CONTRACT COMMENTS NOT MANAGE AND WITH STATE	
8 ∋	Do.	••	Toppu via Dankotuwa, Giriulla-Narammala, and Kuliyapitiya to Madampe	
8 →)	Do. Do.	••	Toppu-Madampe road (from Dankotuwa to Nattandiya)	
3 3))	Do. Do. Do.	••	Toppu-Madampe road (from Dankotuwa to Nattandiya) Toppu-Marawila-Chilaw road	
B D DA L 2	Do. Do. Do. Do.		Toppu-Madampe road (from Dankotuwa to Nattandiya) Toppu-Marawila-Chilaw road Vilkatupota-Ganewatta road	
3 3)∧)∧ ↓ 2 3	Do. Do. Do. Do. Do.	••	Toppu-Madampe road (from Dankotuwa to Nattandiya) Toppu-Marawila-Chilaw road Vilkatupota-Ganewatta road Villu road	
8 9 0 0 1 2 3 4	Do. Do. Do. Do. Do. Do.	••	Toppu-Madampe road (from Dankotuwa to Nattandiya) Toppu-Marawila-Chilaw road Vilkatupota-Ganewatta road Villu road Wariyapola-Hettipola road	
3 3))) 1 2 3 ↓	Do. Do. Do. Do. Do.	••	Toppu-Madampe road (from Dankotuwa to Nattandiya) Toppu-Marawila-Chilaw road Vilkatupota-Ganewatta road Villu road	
8 9 0 0 1 2 3 4	Do. Do. Do. Do. Do. Do.	••• •••	Toppu-Madampe road (from Dankotuwa to Nattandiya) Toppu-Marawila-Chilaw road Vilkatupota-Ganewatta road Villu road Wariyapola-Hettipola road Wennapuwa-Kirimetiyana road	
8	Do. Do. Do. Do. Do. Do. Do.	••• •••	Toppu-Madampe road (from Dankotuwa to Nattandiya) Toppu-Marawila-Chilaw road Vilkatupota-Ganewatta road Villu road Wariyapola-Hettipola road Wennapuwa-Kirimetiyana road North-Central Province.	
8 9 0 0 0 1 2 3 5 3	Do. Do. Do. Do. Do. Do. P. W. D.	••• •••	Toppu-Madampe road (from Dankotuwa to Nattandiya) Toppu-Marawila-Chilaw road Vilkatupota-Ganewatta road Villu road Wariyapola-Hettipola road Wennapuwa-Kirimetiyana road North-Central Province. Approach road to Goods Shed, Anuradhapura	
$\begin{array}{cccccccccccccccccccccccccccccccccccc$	Do. Do. Do. Do. Do. Do. P. W. D. Do.	••• •••	Toppu-Madampe road (from Dankotuwa to Nattandiya) Toppu-Marawila-Chilaw road Vilkatupota-Ganewatta road Vilku road Wariyapola-Hettipola road Wennapuwa-Kirimetiyana road North-Central Province. Approach road to Goods Shed, Anuradhapura Approach road to Passenger Station, Anuradhapura	
8 9 0A 1 2 3 4 5 6 7 3	Do. Do. Do. Do. Do. Do. Do. P. W. D. Do. Do.	••• ••• •••	Toppu-Madampe road (from Dankotuwa to Nattandiya) Toppu-Marawila-Chilaw road Vilkatupota-Ganewatta road Villu road Wariyapola-Hettipola road Wennapuwa-Kirimetiyana road North-Central Province. Approach road to Goods Shed, Anuradhapura Approach road to Passenger Station, Anuradhapura Habarana-Topawewa road up to the 27th mile	
8 9 0A 1 2 3 4 5 6 7 3	Do. Do. Do. Do. Do. Do. Do. P. W. D. Do. Do. Do. Do.	· · · · · · ·	Toppu-Madampe road (from Dankotuwa to Nattandiya) Toppu-Marawila-Chilaw road Vilkatupota-Ganewatta road Villu road Wariyapola-Hettipola road Wennapuwa-Kirimetiyana road North-Central Province. Approach road to Goods Shed, Anuradhapura Habarana-Topawewa road up to the 27th mile Horawapotana to Eastern Province boundary near the 87th milepost	
$\begin{array}{cccccccccccccccccccccccccccccccccccc$	Do. Do. Do. Do. Do. Do. Do. Do. Do. Do.	· · · · · · ·	Toppu-Madampe road (from Dankotuwa to Nattandiya) Toppu-Marawila-Chilaw road Vilkatupota-Ganewatta road Villu road Wariyapola-Hettipola road Wennapuwa-Kirimetiyana road North-Central Province. Approach road to Goods Shed, Anuradhapura Habarana-Topawewa road up to the 27th mile Horawapotana to Eastern Province boundary near the 87th milepost	
8 9 00 1 2 3 4 5 6 7 3 9 10 11	Do. Do. Do. Do. Do. Do. Do. P. W. D. Do. Do. Do. Do.	· · · · · · · ·	Toppu-Madampe road (from Dankotuwa to Nattandiya) Toppu-Marawila-Chilaw road Vilkatupota-Ganewatta road Vilku road Wariyapola-Hettipola road Wennapuwa-Kirimetiyana road North-Central Province. Approach road to Goods Shed, Anuradhapura Approach road to Passenger Station, Anuradhapura Habarana-Topawewa road up to the 27th mile Horawapotana to Eastern Province boundary near the 87th milepost Maradankadawela-Habarana road Kekirawa-Eppawela road (miles 051)	
8 9 0A 1 2 3 5 6 7 8 9 10 11 12 13 14 15 10	Do. Do. Do. Do. Do. Do. Do. Do. Do. Do.	· · · · · · · · ·	Toppu-Madampe road (from Dankotuwa to Nattandiya) Toppu-Marawila-Chilaw road Vilkatupota-Ganewatta road Vilku road Wariyapola-Hettipola road Wennapuwa-Kirimetiyana road North-Central Province. Approach road to Goods Shed, Anuradhapura Approach road to Passenger Station, Anuradhapura Habarana-Topawewa road up to the 27th mile Horawapotana to Eastern Province boundary near the 87th milepost Maradankadawela-Habarana road Kekirawa-Eppawela road (miles 051)	
8 9 0 1 2 3 4 5 6 7 3 9 10	Do. Do. Do. Do. Do. Do. P. W. D. Do. Do. Do. Do. Do. Do.	· · · · · · · · · · · · · ·	Toppu-Madampe road (from Dankotuwa to Nattandiya) Toppu-Marawila-Chilaw road Vilkatupota-Ganewatta road Villu road Wariyapola-Hettipola road Wennapuwa-Kirimetiyana road North-Central Province. Approach road to Goods Shed, Anuradhapura Approach road to Passenger Station, Anuradhapura Habarana-Topawewa road up to the 27th mile Horawapotana to Eastern Province boundary near the 87th milepost Maradankadawela-Habarana road Kekirawa-Eppawela road (miles 0-,5 ¹ / ₂) Kittulutu vid Habarana to boundary of Central Province	
3)A)A)A (1)A (2)A (3)A (4)A (5)A (3)A (4)A (5)A (5)A (1)A (2)A (3)A (4)A (5)A (4)A (5)A (4)A (5)A (5)A (6)A (7)A (7)A (8)A (9)A (1)A (2)A	Do. Do. Do. Do. Do. Do. Do. Do. Do. Do.	· · · · · · · · · · · · · ·	Toppu-Madampe road (from Dankotuwa to Nattandiya) Toppu-Marawila-Chilaw road Vilkatupota-Ganewatta road Vilku road Wariyapola-Hettipola road Wennapuwa-Kirimetiyana road North-Central Province. Approach road to Goods Shed, Anuradhapura Approach road to Passenger Station, Anuradhapura Habarana-Topawewa road up to the 27th mile Horawapotana to Eastern Province boundary near the 87th milepost Maradankadawela-Habarana road Kekirawa-Eppawela road (miles 051)	
8 9 0A 1 2 3 4 5 6 7 8 9 10 2	Do. Do. Do. Do. Do. Do. Do. Do. Do. Do.	· · · · · · · · · · · · · ·	Toppu-Madampe road (from Dankotuwa to Nattandiya) Toppu-Marawila-Chilaw road Vilkatupota-Ganewatta road Villu road Wariyapola-Hettipola road Wennapuwa-Kirimetiyana road North-Central Province. Approach road to Goods Shed, Anuradhapura Approach road to Passenger Station, Anuradhapura Habarana-Topawewa road up to the 27th mile Horawapotana to Eastern Province boundary near the 87th milepost Maradankadawela-Habarana road Kekirawa-Eppawela road (miles 0-,5 ¹ / ₂) Kittulutu vid Habarana to boundary of Central Province	
8 9 0A 1 2 3 4 5 6 7 8 9 9 1 2	Do. Do. Do. Do. Do. Do. Do. Do. Do. Do.	· · · · · · · · · · · · · ·	Toppu-Madampe road (from Dankotuwa to Nattandiya) Toppu-Marawila-Chilaw road Vilkatupota-Ganewatta road Vilku road Wariyapola-Hettipola road Wennapuwa-Kirimetiyana road North-Central Province. Approach road to Goods Shed, Anuradhapura Approach road to Passenger Station, Anuradhapura Habarana-Topawewa road up to the 27th mile Horawapotana to Eastern Province boundary near the 87th milepost Maradankadawela-Habarana road Kekirawa-Eppawela road (miles 0-,5 ¹ / ₄) Kittulutu viá Habarana to boundary of Central Province Province of Uva. Ambawela road Biblie-Alutnuwara road up to the 5th milepost	
8 9 0 1 2 3 4 5 6 7 3 9 10	Do. Do. Do. Do. Do. Do. Do. Do. Do. Do.	· · · · · · · · · · · · · ·	Toppu-Madampe road (from Dankotuwa to Nattandiya) Toppu-Marawila-Chilaw road Vilkatupota-Ganewatta road Villu road Wariyapola-Hettipola road Wariyapola-Hettipola road Wennapuwa-Kirimetiyana road North-Central Province. Approach road to Goods Shed, Anuradhapura Habarana-Topawewa road up to the 27th mile Horawapotana to Eastern Province boundary near the 87th milepost Maradankadawela-Habarana road Kekirawa-Eppawela road (miles 0-,5‡) Kittulutu vid Habarana to boundary of Central Province Province of Uva.	

			Column I.	Column II.
No.		Road Authority.		Tons.
		P. W. D	Dickwella-Welimada road (from the 79 ¹ / ₄ milepost up to the Hangiliel	a bridge
327	• •	P. W. D	near the 684 milepost)	0
328		Do	Haldumulla-Wellawaya road from 122nd to 123rd milepostspeed	not to
020	••	200	exceed 4 miles per hour over bridges	3
329		Do	Halpe 99 ¹ / ₂ milepost to Haldumulla	$ 4\frac{1}{2}$
330	••	Do	Moneragala-Pottuvil road	3
331		Do. · · ·	Welimada-Nuwara Eliya road	$\frac{1}{2}$
332	••	Do	Wellawaya-Tanamalwila road	
			Province of Sabaragamuna.	
333		P: W. D	Ambepussa-Alawwa road (up to the $4\frac{1}{2}$ milepost only)	3
334	•••	Do	Approach road to Goods Shed. Dehiowita	'4호
335		Do	Approach roads to Goods Sheds and Passenger Stations, Eheliyagoda	ı, Kara-
			wanella, Yatiyantota, and Avissawella	·· 4ź
336		Do	Approach road to Passenger Station, Dela	4
337	••	Do	Approach roads to Passenger Stations, Kuruwita, Parakaduwa, Ti	riwana-
			ketiya, and Gettahetta	3
338	••	Do	Avissawella-Kitulgala road (with the exception of the bridge on the	hour). $4\frac{1}{2}$
		D.	mile, Yatiyantota on which only 3 tons are allowed at 4 miles per Avissawella-Ratnapura road :—	1001) 4 8
339	••	Do. ··	*	43
			(a) Up to, but not across Kuruwita bridge	4 <u>1</u>
			(b) Over Kuruwita bridge up to and over Malankanda bridge on t	ne ozna
			mile (speed not to exceed 4 miles per hour over the Kuruwita	3
			on the 48th mile) (c) From but not across Malankanda bridge on the 52nd mile to Ra	
			town 55th milepost	41
				12
340	••	Do	Balangoda-Chetnole road	·· 4½
341	••	Do	Balangoda-Halpe-Haldumulla road :—	
			(a) from the $87\frac{1}{4}$ milepost to Belihuloya (93rd milepost)	$ 4\frac{1}{2}$
			(b) from the 96th milepost to Halpe (speed over the subsidence at th	e Halpe
		1	slip on the 100th mile not to exceed 4 miles per hour)	$ 4\frac{1}{2}$
940		Do	Balangoda-Kaltota road (first 41 miles only)	3
342	••	Do	Dehiowita-Algoda ferry road \ldots	$ 3 \\ 4\frac{1}{2}$
$\begin{array}{c} 343 \\ 344 \end{array}$	••	Do	Heminford road	··· +2 ·· 41
345	••	Do	Karandupone-Rambukkana road	$3\frac{1}{2}$
346	••	Do	Keenadeniya road	3
347		Do.	Kegalla-Bulathkohupitiya road	3
348		Do	Kendangamuwa-Dehiowita road	$ 4\frac{1}{2}$
349		Do	Kukul Korale road (miles 1 to $20\frac{1}{2}$)	·· 4.
350	••	Do	Lavant minor road	3
351	••	Do	Madampe-Hambantota road (up to the $113\frac{1}{4}$ milepost)	3
352	••	Do	Malwala ferry road	4불
353	••	P. R. C., Sabaragamuwa	Malwala ferry-Wewelwatta factory estate road (speed not-to exceed	4 miles
			per hour across bridges on miles 69 to 72).	4
354	••	P. W. D	Mawanella-Aranayake road	3
355	••		Pindeniya road	4
356	••	P. R. C., Sabaragamuwa	Polatagama-Poonagala-Halgolla estate road (speed on this road is lin	
357		P. W. D	10 miles per hour and over bridges to 4 miles per hour) \therefore Rakwana to Springwood estate bungalow (2 ¹ / ₂ tons allowed from Spri	·· 3
007	••	· · · · · · · · · · · · · · · · · · ·	estate bungalow to the 96th milepost)	
358		Do.	Rambukkana-Mawanella road	$\frac{1}{2}$
359	••	Do	Ratnapura-Nambapana road (not more than 2 lorries are allowed at the	ne same
000	••		time over the Kurugammodera bridge)	4
360	· .	, Do	Ratnapura-Palawella road (up to the $5\frac{1}{4}$ milepost only)	··· · · · · · · · · · · · · · · · · ·
361		Do	Ruanwella-Veyangoda road	$\frac{1}{2}$
362		Do	Talduwa-Mapitigama road	\cdots 3
363		Do	Warakapola-Ruanwella road up to the 4 ¹ / ₄ milepost only	3
364	••	Do.	Watapota road	3
365	••	Do	Yatiyantota-Ardross road	3
366	• •	Do	Yatiyantota-Polatagama road	3

SCHEDULE C,

Western Province.

			-	Column I.		Colum	n II.
No.		Road Authority.				ŋ	Fons.
367		P. W. D.	••	Approach road to Angoda Lunatic Asylum	••		2
368	••	Do.	••	Approach roads to Passenger Stations, Anguland to and across bridge (3 tons allowed from Ga bridge) and Lunawa from Passenger Station up allowed from Galle road up to but not across	lle road up to but no p to and across bridge	ot aeross	0
369		Do.		Beruwala Customs road	orage)	••	2
370	••	Do.		Biyagama Ganemulla road .	••	••	2
371	••	Do.	••	Paiyagaha-Gahemuna road	• • •	••	112
		-		COLOMBO—DISTRICT ROAD COMMITTEE ROADS. Alutkuru Korale North.		••	11
372		D. R. C., Colombo		Ettukala road			•
373		Do.		Ewariwatta Yagodamulla road	· • •	••	2
374	••	Do.	••	Kandamalla Gaal	• •	• •	2
	••	Do.	•••	Kandawella-Seeduwa road	••		2
375	••		••	Katana road	• •		2
276	• •	Do.	••	Katunayake-Kadirana road	••		2
377	••	Do.	• •	Kimbulapitiya-Andiampalama road			2
378	••	Do.	••	Kochchikade-Pallansena road		••	$\overline{2}$
379	••	Do.	• •	Kotugoda-Udugampola road	••	••	2

1236

.

.

•

				Column I.				Colum	
о.		Road Authority.		12		· . • •			ons.
	••	D. R. C., Colombo	••	Kurana road	••••			• •	2
	••	Do.	••	Minuwangoda-Dagonna road	••	••		· • •	2
	•	Do.	••	Minuwangoda Resthouse road	••	••		•••	2
	• •	Do.	••	Palangature road	••	••		• •	2
	••	Do.	••	Weediyawatta-Kirindiwita road	••	••		••	2
	••	Do.	••	Welihena-Kaluairippuwa road	••	••		2 • •	2
6	••	Do.	••	Udugampola-Dewalapola road	••	· • •		••	2
•				Alutkuru Korale South.	•				
-	•	D D C Colemaka		Kandana-Ganemulla road	-			•	•
7	••	D. R. C., Colombo	••	Kirindiwita-Ganemulla road	•••	· • •		••"	2 2
	••	Do. Do.	••	Ragama-Kandana road	••	• •		••	2
~	••	Do. Do.	••	Seeduwa-Kotugoda road	••	••		••	2
	••	Do.	•••	Tudella-Pamunugama road		••		• •	2
2	••	Do.		Weligampitiya-Batagama-Ganemulla road				••	2
3		. Do.		Boralesgamuwa-Pannipitiya road	· · · ·				2
	· · ·	Do.		Dehiwala-Mirihana road		'	-	• •	2
-		Do.		Gangodawila-Boralesgamuwa road		~			2
~		Do.		Gangodawila-Udahamulla road	· · · ·				$\overline{2}$
-		Do.		Madiwala-Udahamulla road					$\overline{2}$
~		. Do.		Mirihana-Kottawa road					2
~		Do.		Nikape-Boralesgamuwa road					$\overline{2}$
~	•••	Do.		Pitakotte-Talawatugoda road	••		• ,		2
	•••	Do.		Ratmalana-Athidiya road	••	••		•••	2
						-		-	
				Hapitigam Korale.					
2	••	D. R. C., Colombo	•••	Nalla-Magurugampola road	•• .	• ·		••	2
•				Hewagam Korale.	• *			÷ .	
3		D. R. C., Colombo		Arangala-Kottawa road				21	2
	••	D. IV. C., Colombo Do.		Atturugiriya-Kottawa road		••	. •	••	22
_	•••	Do.		Avissawella-Kudagama.		••		•••	22
•	•••	Do. Do.		Battaramulla-Pannipitiya road	••	••		••	2
-	••	Do.	••	Bope-Dambore road (first two miles from	Bone iun	etion)		••	2
~	•••	Do.	••	Homagama-Diyagama road	-opo jun			•••	22
_	••	Do.	••	Kalapaluwawa-Talangama road		••		•••	2
~	•••	Do.		Panagoda-Henpita road		••		• •	$\frac{2}{2}$
• `	••	Do.		Talangama-Kaduwala road	•••	••		••	$\hat{2}$
2		Do.	•••	Talawatugoda-Hakundara road	•••	•••		•••	2
~	•••	Do.	••	Tummodara-Puwakpitiya estate road :		••	. *	••	
				(i.) First four miles from Tummodara	••	••	ž	••	2
				(ii.) Last two miles from Tummodara	••	••		••	1
4	••	Do.	•.•	Walagama-Homagama road	• •	••	-	• •	2
	••	Do.	••	Walpola-Welikada road	••			• •	2
6	••	Do.	•••	Welikada-Kohilawatta road	•••	••		•••	2
				Salpiti Korale.					
7		D. R. C., Colombo		Angulana-Kaldemulla	••	••	•	• •	2
8		Do.		Henemulla, Uyana, and Gorakapola ferry	roads	• •		••	2
9	••	Do.		Hiripitiya-Kiriwattuduwa road	• •	••		· • •	2
0		D o.	•••	Hiripitiya-Siyambalagama road			2	••	2
1	. 1	Do.		Kahatuduwa-Kiriwattuduwa road	••	• • •		••	2
2		Do.		Katukurunda-Panadure road		••		• •	$\tilde{2}$
3	••	Do.		Kesbewa-Jambureliya road	• •	••			2
4		Do.		Madapàtha-Moraenda road			· •		2
5	••	Do.		Mampe-Kottawa road	••	• • •			2
6	••	Do.	• •	Talawala road	••	••		••	2
7		Do.		Wewela ferry road	·	• ••		••	2
			-	•		· · .		•••	
•		÷		Siyane Korale West.				· · ·	
8	••	D. R. C., Colombo	••	Dalupitiya-Karagahamuna road	••.		۰	• • •	:
9	••	Do.	• •	Gampaha Yakwala road	••	• ••			1
0	••	Do.	• •	Pattalagedera-Kalaeliya road	• '•	• •		• •	2
1	••	Do.	• •	Talawatuhenpita-Udupila road	••			••	2
2	••	Do.	• •	Telangapatha road		• • *	e.	· · ·	2
3 ⊿	••	Do. Do.	••	Wattala-Mahara road via Hunupitiya	••	· ••		<u>,</u> • •	
4	••	D 0.	••	Wattala-Wanawahala road	••	֥			
		Dehi	wala-	Mount Lavinia—Roads within Urban Distr	ict Counci	il limits.	5 - F		
5	••	U.D.C., Dehiwala-	Moun			• .			
e		Lavinia	••	Quarry road	••	· · ·		••	
6	••	Do. Do	••	Hill street				••	
17 19	••	Do. Do.	••	Karagampitiya road from Dehiwala junct		- •	n		
18 19	••	Do. P. W. D.	• •	Nikape road to Bellantara junction Heneratgoda-Yakkala road	••	••			
9 :0	••	P. W. D. Do.	••	Heneratgoda-Yakkala road Hunupitiya-Hendala road (junction with	Negombo	o road to Hen	dala	n an teachtraine an t	
			·	· · · · ·				• •	ŗ
			K	alutara—Roads within Urban District Coun	cil limits	•		2 at	•.
41 42	••	U. D. C., Kalutara Do.	••	Adam street	••	••		•	- 17 - 17
_	••	Do.	••	Circular road	••	••		••	
43	•••	Do.	• •	Cross road (Kalutara South)	••	•••		•	
			••	De Silva street	•• *	· · ·	te n	•	
43 14 15		. D0.							
	••	Do.	• •	De Silva street	••	•••			

				Col	umn I.		Column .	11
No.		Road Authority.					Ton	
446	•••	U. D. C., Kalutara		Dewapansala road		••		
447		Do.		Fourth Cross street (Kalutara Nor	h	••		2 2 글
448	••	Do.	••	Fifth Cross street	••	••		2
449	••	Do.	••	Gregory road	••	•••		
450	••	Do.		Hill street	••	••	. 2	
451	• •	Do.		Hospital street o Jeddah street				1 ಕಿ
452	••	Do. Do.	••	Lake road		•••	· I	Ιį
453 454	••	Do. Do.	••	Moor street.		••	1	1.
455	•.•	Do.		Mosque street		· • •	• • • • •	lį
456		Do.		Old road	••	••	2	2 <u>-</u> 1 - 1 - 5
457	••	Do.	••	Olimulla road	••	••	1	$\frac{1}{2}$
458	••	Do.	••	Sea Beach road	••	••	4	4 11
459	••	Do.	••*	St. Philip Neris road	••	••	1	11
46 0	••	Do.	••	San Sebastian Church road	••		2	$\hat{2}^2$
461	••	Do.	••	Temple road Kelaniya-Wedamulla road	••	••		- 1ż
462	••	P. W. D.	••	Kolonnawa-Angoda High Level r	oad		2	2^2
463	••	Do. Do.	• •	Mahara Prison road			2	2
464	••	D 0•	••					
	-		M c	oratuwa—Roads within Urban Dist	rict Council l	imits.		
465		U. D. C., Moratuwa		Moratumulla road	••	•••		$\frac{2}{2}$
46 6	••	Do.		Upper Indibedda road	••	••	· 2	z
							· .	
107		P. W. D.		Magurugampola-Kotadeniyawa ro	had			2
467 468	•••	P. W. D. Do.	••	Neboda Hospital road				
469	•••	Do.	••	Paiyagala-Dodangoda road				$2\frac{1}{2}$ $1\frac{1}{2}$
	••	201	••	j g				-
				Nugegoda-Roads within Sanitary	y Board limit	8.		
470		S. B., Nugegoda		Kesbewa road	· .		•	2
471	••	Do.		Kirillapone road				2
472	•••	Do.		Railway Avenue				2
473	••	P. W. D.		Ragama Station road		••		2
474	••	Do.	••	Ratmalana-Aththidiya road up to	o 1 · 38 miles	••		2
475		Do.	••	Wedamulla-Kelaniya road		••	••	11
476	••	Do.	••	Yakkala-Heneratgoda road		•••		2
477	••	Do.	• •	Wattala-Hekitta approach road to				
		л.		4 miles per hour over timber-de	ecked bridge	s)	••	$1\frac{1}{2}$
478	••	Do.	••	Welisara-Ragama road	••	••	••	
		· /		Central Province.			•	
•			:					
479	••	U. D. C., Nawalapiti U. D. C., Hatton-Dil		Bailey road	••	••	••	2
480 481	••	Do.	коуа	Cross road	•••	••	••	$2\frac{1}{2}$ $2\frac{1}{2}$
482		$\mathbf{P} \cdot \mathbf{W} \cdot \mathbf{D}$.	••	Embilimegama-Alagalla road (fro	m 0 to the 1	et milenoet only	· · · ·	$\frac{2}{2}$
483		1	••	Sintoninio gama-ritagana road (ii)	in o to the i	ы шпорові ошу	/ ···	4
484	•••	P.R.C. , C.P.		Galaha-Pupuressa estate road (f	rom Galaha	to Vedehetta e	state 14 miles	
		•		and from Yarrow estate to Pur	ouressa 6½-7	miles)		23
			a	manufa Dondo within The Di		· ·		
405		U.D.C. Commolo		umpola—Roads within Urban Dist Moulten street	rict Council	umits.		
485 486	••	U. D. C., Gampola Do.	••	Polkumbura road	••	`••		2
487	••	D. R. C., Kandy	••	Gelioya-Embekka bridge road (fir	at half mile.	••		2
488		\mathbf{P} . W: D.		Gorge Valley road (from and ove	r Henfold br	idgo un to and a	····	2
				bridge)				01
489		D. R. C., Nuwara El	liya	Harasbedda-Ragala road	· •	••	••	24 2
490	••	P . W. D.		Kawataya-Ammuna road		••		2
491	• •	D. R. C., Nuwara El	•	Maswela-Nugawela road	·			2
492	• •	P. W. D.	••	Lewella-Madawela road	• ••	••		$\tilde{2}$
493	••	, Do. Do.	••	Maskeliga-Moray road, 331 to 361	th milepost	••		$2\frac{1}{2}$
4 94	••	.00.	• •	Mirisgonioya-Beligomuwa road	••	••	••	2
				Nuwara Eliya District Road Com	mittee Roads		•	
495		D. R. C., Nuwara El	liya	Kurunduoya-Nildandahinna road				0
496		Do.	•••	Mahagastota-Blackpool road	••	••		2 2
497	••	Do.	••	Nugawela-Maswela road	••	••		$\frac{z}{2}$
498	••	. Do.	••	Poramadulla-Ekiriya road		· · ·		2
499	••	Do.	••	Ragala-Harasbedda road	••	•••		$\tilde{2}$
500	••	Do. Do.	••	Tillicoultry-Agras road		••		2
501	••	D0.	••	Westward Ho-Pundaluoya road		••		$\overline{2}$
		;		•				
		,		· · ·			•	
502		P. W. D.	••	Madawela-Lewella road	_ /			ຄ
503	••	Do.	••	Sigiriya road		••		2 21
504	••	, Do.	••	Wanarajah branch road over Cast	lereagh brid	ge and up to Os	borne factory	$2\frac{1}{2}$
ر ۲ ۵ ۳		D -		(4) tons allowed up to but not a	cross Castler	eagh bridge)		21
505 506	• • •	Do. P. R. C., S. P.	•••	Circular road, Tangalla		- • ·		$2\frac{1}{2}$ $1\frac{1}{2}$
000	• •	L · LVI VIJ DI EI	••	Deniyaya-Beverley estate road (on the Deniyaya-Viharahena ro	b_{1} miles in b_{1}	ngth between 5	2nd milepost	
				viio oin yaya- v maranensi re	au anu the l	uana-dola)		21

		,	Column I. Colum	nn II.
No.		Road Authority.		Tons.
507	••	D. R. C., Matara	Deniyaya-Pallegama District Road Committee road, first mile (Deniyaya	
500		P. W. D.	junction to Factory on Ratnayake Group)	$2 \\ 2\frac{1}{2}$
$\begin{array}{c} 508 \\ 509 \end{array}$	••	Do.	Hikkaduwa-Gonapinuwela road $(2\frac{3}{4} \text{ miles})$	$2^{\frac{2}{2}}$
510	•••	Do.	Jail road, Tangalla	11
511	••	D. R. C., Matara	Kadawedduwa-Yatiyana road from the Kadawedduwa junction to the remote	
510		DWD	Central Wireless Station at Uggoda, in the Matara District $(1\frac{1}{2} \text{ miles only})$	$2\frac{1}{2}$
$\frac{512}{513}$	••	P. W. D. Do.	Kahawe-Battapola road	2 21
514	•••	\mathbf{D}_{0} .	Matara-Hakmana-Beliatta road (speed not to exceed 4 miles per hour over	24
•	•••		Tudawa bridge on 2nd mile)	21
515	••	Do.	Road from the 139th mile of the Tangalla-Hambantotaroad to Liyangahatota	11
516	••	Do. D. B. C. Matana	Wirawila-Kirinda road from the 5th milepost to 103 milepost only	13
517	••	D. R. C., Matara	Yatiyana-Aparekka District Road Committe road from Yatiyana junction to the Kadawedduwa junction (3 mile only)	$2\frac{1}{2}$
				-2
		,	Northern Province.	
510				
$518 \\ 510$	••	P. W. D. Do.	Approach roads to Goods Sheds, Navatkuli, Chunnakam, and Kankesanturai Approach road to Hospital, Mannar	$\frac{2}{2\frac{1}{2}}$
$\begin{array}{c} 519 \\ 520 \end{array}$	••	Do	Approach roads to Passenger Stations, Jaffna and Kankesanturai	$2^{\frac{2}{2}}$
521		Do.	. Averangal-Thondaimannar road	2
522		Do.	Bazaar road (Mannar Market to New road South Bar)	$2\frac{1}{2}$
523	••	Do.	Chankanai-Vallai road	2^{-}
524	••	U. D. C., Jaffna	Chemma street between Hospital road and Manipay road	2
525	••	Do.	Chernia street between Hospital road and Tharakulam road	2
526 597	••	Do.	Esplanade road	2
527	••	Do.	Hospital road except the portions between Chernia street and Point Pedro road	2
528		P. W. D.	Jaffna-Karativu road from the 1st up to the 9th mileposts only (speed not	-
	••		to exceed 4 miles per hour over Valukkai Aru bridge on the 5th mile)	2
529	••	Do.	Kadduvan-Tellippalai-Vaddukkodai road	2
530	••	U. D. C., Jaffna	Second Cross street between Main street and Beach road	2
531	••	P. W. D.	Tharakulam road between Esplanade road and First Cross street	2
			Kayts—Roads within Sanitary Board limits.	
532	••	S. B. Kayts	Kayts-Suruvil road	2
533	••	Do.	Olluvil road	2
534	••	Do.	Quarantine Camp road	2
535	••	Do.	St. James' Church road	2
			· · · · · · · · · · · · · · · · · · ·	
536		P. W. D.	Kokkuvil-Vaddukoddai road	2
537	••	Do.	Madawachchiya-Elephant Pass road (from 106th milepost to Elephant	
-			Pass)	$2\frac{1}{2}$
538	· • •	Do.	Madawachchiya-Parayanalankulam road	21
539	••	Do.	Manipay-Kaitady road	2
540	••	Do.	Mankulam-Mullaittivu road	$2\frac{1}{2}$
$541 \\ 542$	••	Do. Do.	Mannar-Pesalai road Pannaiturai-Kayts road	$2\frac{1}{2}$ 2
543	••	Do.	Point Pedro-Kodikamam road	$\overline{2}$
544	•••	Do.	Point Pedro-Punnalai road (speed not to exceed 4 miles per hou over	-
			Thondaimannar bridge)	2
•			Point Pedro—Roads within Sanitary Board limits.	
545	••	S. B., Point Pedro	Court House road	2
546	••	Do.	Drainage Channel road	2
$\begin{array}{c} 547 \\ 548 \end{array}$	••	Do. Do.	East Coast road First, Second, Third, and Fourth Cross streets	2 2
549	••	D0. D0.	Road from Point Pedro 20th milepost to Alvay	$\frac{2}{2}$
550	••	D0.	Road from the market excluding the Public Works Department road	2
551		Do.	Thumpalai road	$\tilde{2}$
552		Do.	Venayagamudaliyar road	2
559		PWD	Puliadi Irakkam Madhu road	
$\begin{array}{c} 553\\ 554 \end{array}$	••	P. W. D. Do.	Puliadi Irakkam-Madhu road Puttur-Kanterodai road	$2\frac{1}{2}$ 2
555	••	Do.	Road connecting Kayts and Punnalai roads	22
556		Do.	Road connecting Punnalai and Point Pedro roads	$\frac{1}{2}$
557		Do.	Sandilipay-Senthankulam road	2
558		, Do.	South Bar road (road from Mannar Railway Station)	$\frac{1}{2\frac{1}{2}}$
559	••	Do.	Thavedy-Suthumalai road ,	2
560	••	Do.	Thondaimannar-Thunnalai road	2
561 569	••	Do. Do	Vallai-Valvettiturai road	2
$\begin{array}{c} 562 \\ 563 \end{array}$	••	Do. Do.	Vałukkai Aru-Velanai road Vavuniya-Mannar road	2
563	••	Do.	Vavuniya-mainar road	$2\frac{1}{2}$
JOI	••	1 00.	······································	11
		. · · ·	North-Central Province.	•
58=		D W D		
$\begin{array}{c} 565 \\ 566 \end{array}$	••	P. W. D. Do.	Anuradhapura-Galkulam road Anuradhapura-Horowapotana road viá Mihintale	$2\frac{1}{2}$
567	••	Do.	Annual homenes to Kalo and huides (9 tons to be allowed by Kalo and huides	2 1
	••		on 23rd mile)	21
568	••	Do.	Anuradhapura-Madawachchiya road viâ Rambewa (2 tons only allowed	
	· .		over the Manalaar (Welioya) bridge on the 89th mile)	$2\frac{1}{2}$,
569	• •	Do.	Anuradhapura-Talawa road	2불

Ø

	,				Anur	adhapura—Roads within Ur		ouncil limits.	• .	Colours	
Na		10		-1 A			Column I.			Colum	Tons.
No. 570	1.			d Authority.		Peacock street					$2\frac{1}{2}$
$\begin{array}{c} 570\\ 571 \end{array}$	•••	υ.	D .	C., Anuradhap Do.	· ·	Sittampalam road	···	••	••	• •	$2\frac{1}{2}$
572		Р.	w.	D.		Eppawela-Talawa road (fro	m 15‡ milepo	st to Talawa)			$2\frac{1}{2}$
573	••			Do.	• •	Madawachchiya-Elephant Mirisgonioya-Galkulam roa	Pass road (from	m the 95th to t	he 106th n Malwatta.	ulepost)	$2\frac{1}{2}$
574	•••			Do.	••	on the 74th mile over wh	nich the maxir	num weight all	owed is 2 t	ons)	$2\frac{1}{2}$
						Eastern Pro					
575	••	Р.	w.		••	Approach road to Passenge Approach road to Railway	r Station, Val	aichchenai	••	••	13 13
576 577	•••			Do. Do.	-••• •••	Approach road to Salt Stor	res. Nilaveli	••		••	$1\frac{1}{2}$
578	•••			Do.	•••	Coast road south Batticalo	a to Arugam I	Bay beyond the	24th miler	oost (3 tons	2
579				Do.		allowed up to the 24th m Branch road to Toppu	ulepost)	•• •	••	•••	11
580				Do.		Coast road north, Valaiche	henai ferry to	Kandy road :-			-
						(a) Kandy road junction (b) Valaichchenai ferry (to Kinnivai fe	erry (north side) 791 to 74	th milepost	$\frac{2}{1\frac{1}{2}}$
581			-	Do.		Muthur to Foul Point road		runniy ar iorry	(1101 011 010	,,	13
582				Do.	•••	North coast road beyond R			• •		11
583	••			Do.	••	Pankudaveli road	••	••	••	• •	11
584 585	••			Do. Do.	. • •	Peratuveli-Kantalai road Road from Saviriturai caus	 way to Mant	·· ival crossing	••	••	$\frac{1\frac{1}{2}}{2}$
586				Do.	•••	Trincomalee-Kituluttu road	1	••		•••	2
587	••			Do.	••	Trincomalee-Kuchchaveli-Y	anoya road fi	rom the 41 mil	Post to Ki	ichchaveli	1늘
588 -	••			Do.	••	Valaichchenai-Mahaweligan 34th milepost	iga road from	junction with		ISU TORU TO	11
	•					North-Western	Province.	.÷			
589	••	Ρ.	W.		•••	Approach road to Goods SI			• •	••	$\frac{2}{2}$
590	••.			Do.	••	Approach road to Passenge			••	••	z
591		e i	P	Kalnitim	•	Kalpitiya—Roads within S Bazaar street to Fish mark		unnus.			01
592	••	ю. I	ь.,	Kalpitiya Do.	••	First Cross street		••	••		$2\frac{1}{2}$ $2\frac{1}{2}$
593	••	_		Do.		Second Cross street	••		••	•••••	$2\frac{1}{2}$
594 595	•• •	Р.	W.	D. Do.	••	Kurunegala-Polgahawela re Madurankuli-Koddaimotta		ds estate	••	• •	$2^{ ilde{2}}_{2rac{1}{2}}$
596				Do.	•••	Mahawewa-Kudawewa roa		mile up to jun	etion with	Kudawewa	22
597	•••			Do.		Station approach road) Padeniya-Siyambalagama		e Kurunegala	road june	tion up to	2
59 8				Do.		the 17th milepost at Wer Palavi-Kalpitiya road :		•••	••	•••	$2\frac{1}{2}$
		•	4			 (a) from Palavi up to Et (b) Etalai to Kalpitiya (18th mile) 		empty over b	idge No. 1	8/4 on the	3 2
599				Do.		Toppu-Madampe road from	 n Nattandiva	to Madamne s	need not t	o exceed 5	4
				20.	••	miles per hour over bridg	ge No. 1 on 43			· · ·	2
60Ö	•	Р.	w	D		Province of Approach road to Goods SI		nger Station T	Nivotalawa		91
601	•••		•••	Do.	•••	Approach road to Night Sc	il Depôt, Diy	atalawa	•••		2½ 2½ 2½
602 602	••	•		Do.	••	Badulla-Teldeniya road up	to bridge on	4½ mile	•••		$2\frac{\tilde{1}}{2}$
603	••		•	D o.	••	Dickwella-Welimada road (up to Welimada)	from the Han	gili-ela bridge	near the 68	4 milepost	$2\frac{1}{2}$
604	•••			Do.		Diyatalawa road (Roeham)		lawa)			23
605 606	••			D o. D o.	•••	Haputale-Dambatenna roa		um to the 91 m		••	$2\frac{1}{2}$ $2\frac{1}{2}$ $2\frac{1}{2}$
607				Do.		Ohiya to junction of Horto Passara-Nakkala road up	to the 8th mil	up to the 27 n epost only	nepost on	y	$\frac{22}{2}$
608	••			D ɔ.	•• ,	Road to Slaughter-house, I	Divatalawa	•••	••	• •	$2\frac{1}{2}$
609		P .	w	D		Province of Saba Balangoda Halpo Haldumu		Daliburi anna da d	0011		01
610		••	•••	D. Dວ.	• • • •	Balangoda-Halpe-Haldumu Balangoda-Kaltota road fro	om the 4½ mile	post to Kaltot	a (speed no	t to exceed	21
611	••	D.	R.	C., Ratnapura	• •	12 miles per hour) Barra-Elchico minor road	(first section f	rom junction w	 vith the Pu	blic Works	11
612		Р.	R.	C., Sabaragam	uwa	Department road up to 1 Beville-Digowa estate road	raiamcottu fa	ctory)	••	•••	$\frac{2\frac{1}{2}}{2}$
613	•••			Do.	•••	Chetnole-Rasagala estate re	oad	•••	••		고 2빛
614	••	Р.	w.	D.	• •	Gevelipitiya-Hettimulla ro	oad from Ge	velipitiya jun	ction to	Debatgama	. –
615	••			Do	••	junction Hatgampola-Hettimulla ro	 ad (last ½ mil	e from Hettin	ulla to ju	 action with	21
616	•••	V .	C.		••	Ettie estate road) Higgashena-Wattuyaya Vi	llage Commit	tee road (first	section ab	out ½ mile	2
<u></u>	- - 11- 					only, viz., from junction but not including the 36-f not to exceed 4 miles pe	1 with the Pu Seet span bridg r hour)	blic Works De e. (Speed over	partment the 8-feet	road up to span bridge	1
617	••	D.	R.	C., Ratnapura	•••	Iddangoda-Ayagama mino	r road 5‡ mil	es in length (le	orries with	solid tyres	
618	••	Р.	R.	C., Sabaragam	uwa	excepted on last 34 miles Karandana-Labugama esta	s) ate road (spee	 d over bridges	not to exc	eed 4 miles	$2\frac{1}{2}$
619	• •	D.	R.	C., Ratnapura	•	per hour) Kurugammodera-Mattuwa	 gala factory n	inor road	••	•••	2월 2월
620	••	D.	R.	C., Kegalla		Nelundeniva-Tuntota mino	or road (first s	ection up to th	e 3½ milepo	st)	$\frac{z_2}{2}$
621	••	D.	к.	C., Rainapura	• •	Rakwana-Depedene minor	road (1½ ton	s only on brid	lgès and sp	eed not to	
622 623	••	Ρ.	W.	D. Do.	••	exceed 4 miles per hour Rambukkana-Katupitiya 1	oad up to the	6th milepost	••	••	$2rac{1}{2}{2}{2}{1\over 2}{1\over 2}{1}{1}{1}{1}{1}{1$
624	••	ъ	P	1	••	Springwood estate bunga Rakwana to Springwood	l estate bunga	low)			2 <u>1</u>
	••	Ъ.	т у.	C., Kegalĺ á	••	Walpola-Habbalawake mir per hour)	or road (spee	a over bridges	not to exc	eed 4 miles	2

•

.

A. L. 152/33

"THE BUFFALOES PROTECTION ORDINANCE, 1920." RULES in respect of the revenue district of Kegalla made by the Governor by virtue of the powers vested in him by section 3 (1) of the Buffaloes Protection Ordinance, 1920, and by Article 93 of the Ceylon (State Council) Order in Council, 1931.

D. S. Senanayake,

Minister for Agriculture and Lands. Ministry of Agriculture and Lands,

Colombo, July 31, 1933.

RULES.

1. No buffalo shall be removed or transported from the area comprised in the revenue district of Kegalla to any other area except under a permit in that behalf from the local authority for the said revenue district of Kegalla. Every such permit shall be in Form A in the schedule hereto.

hereto. 2. The local authority for the revenue district of Kegalla may in his discretion refuse or issue a permit or issue such permit subject to such conditions as he may think fit to impose.

Schedule.

FORM A.

Permit for Removal of Buffaloes.

"The Buffaloes Protection Ordinance, 1920."

Permission is hereby granted to ______ of _____ to remove the buffaloes described below from ______ to ______ within ______ days from the date hereof for the purpose of ______ on the conditions stated on the back.

Description.	Colour.	Age.	Brand- marks.	Partic- ulars of Title,	Name and Resi- dence of Owner.	Name and Resi- dence of Driver.

Back of Permit.

1. This permit is to be kept with the person removing the buffaloes and produced for inspection at the request of any Peace or Police Officer.

any Peace or Police Officer.
2. This permit is to be delivered not later than three days after its expiry, to the local authority of the district to which the animals are removed.

"THE SMALL TOWNS SANITARY ORDINANCE, 1892."

IT is hereby notified that the Sanitary Board of the Nuwara Eliya District has, under the provisions of section 7 of Ordinance No. 18 of 1892, and with the sanction of the Governor given by virtue of the powers vested in him by the said section and by Article 93 of the Ceylon (State Council) Order in Council, 1931, made and assessed a rate of 6 per cent. on the annual value of all houses, buildings, lands, and tenements within the limits of the town of Padiyapelella, Nuwara Eliya District, for the year 1934.

CHAS. BATUWANTUDAWE,

Minister for Local Administration. Ministry of Local Administration, Colombo, August 8, 1933.

I 140

· 1241 😳

I 142

"THE SMALL TOWNS SANITARY ORDINANCE, 1892."

IT is hereby notified that the Sanitary Board of the Nuwara Eliya District has, under the provisions of section 7 of Ordinance No. 18 of 1892, and with the sanction of the Governor given by virtue of the powers vested in him by the said section and by Article 93 of the Ceylon (State Council) Order in Council, 1931, made and assessed a rate of 6 per cent. on the annual value of all houses, buildings, lands, and tenements within the limits of the town of Ragalla, Nuwara Eliya District, for the year 1934.

CHAS. BATUWANTUDAWE,

Minister for Local Administration. Ministry of Local Administration, Colombo, August 8, 1933.

BOARD OF EDUCATION.

HIS EXCELLENCY THE GOVERNOR has been pleased to nominate Miss H. M. PARK to be member of the Board of Education for a period of nine months with effect from August 1, 1933, in accordance with section 9 (3) of Ordinance No. 1 of 1920.

By His Excellency's command,

The Ministry of Education, C. W. W. KANNANGARA, Colombo, August 9, 1933. Minister for Education.

Com	parative	Monthly	Ret	urn of Revenu	ie from	October, 1929	, to A	pril, 1933.	*	O 188/2 (BK)
				1929-30.		1930-31.	. *	1931-32.		1932-33.
				$\mathbf{Rs.}$		Rs.		Rs.		Rs.
October	••			8,773,569		7,148,094		6,613,536		11,607,414
November	••		•••	8,328,489		6,518,337	· • •	6,163,363	• •	6,932,785
December	••			7,198,824	• • •	7,107,763		5,726,242		9,663,368
January	• •		••	11,166,690	••	9,308,940		7,711,972	·	9,511,924
February	••		••	8,048,732		7,455,232	••	7,689,662	• •	6,712,109
March	••			11,112,419	••	9,479,925		7,813,645		9,434,719
April	••			7,636,176	·· · ·	6,385,154		6,998,921		6,060,918
May	• •			7,172,719		7,272,898	••	5,986,896		
June	••		<i>.</i> .	7,161,087	•••	6,523,126	•	6,739,867		المراجع المسترجع
July	• •	-		8,385,338	••	6,822,060		7,192,405		
August	••			7,579,534	••	6,484,740	••	8,091,030	1.4	e 10 e 20 e 10 e
September	••		••	18,363,286	. ••	21,261,287		8,115,668		
		Total	••	110,926,863		101,767,556		84,843,207	•	· · ·
General Treas mbo, August					•	,		De	C. V outy Fi	V. BICKMORE, nancial Secretary.

NOTICES CALLING FOR TENDERS.

THE Chairman, Tender Board, General Treasury, P. O. Box 500, Colombo, will receive tenders up to 12 noon on Tuesday, September 12, 1933, for a contract for the conveyance of mails for three years from May 1, 1934, between Matara Post Office, Wireless Station and Hakmana Post Office and intermediate offices.

Tenders should be made on forms obtainable on application from the Postmaster-General, from whom all particulars on the subject can be obtained.

General Post Office,H. A. BURDEN,Colombo, August 3, 1933.Postmaster-General.

THE Chairman, Tender Board, General Treasury, P. O. Box 500, Colombo, will receive tenders up to 12 noon on Tuesday, September 12, 1933, for a contract for the conveyance of mails for three years from January 1, 1934, between Teldeniya and Madugoda Post Offices and intermediate effices.

2. Tenders should be made on forms obtainable on application from the Postmaster-General from whom all particulars on the subject can be obtained.

	General Post Office,	H. A. BURDEN,	
•	Colombo, August 8, 1933.	Postmaster-General.	

THE Chairman of the Tender Board, General Treasury, P. O. Box 500, Colombo, will receive tenders up to 12 noon on Tuesday, August 29, 1933, for the supply of South Indian tiles from October 1, 1933, to September 30, 1934. Tenders should be on forms obtainable from the Colonial Storekeeper from whom all particulars on the subject can be obtained.

Colombo, August 8, 1933. Acting Colonial Storekeeper.

J. W. WARBY, a Colonial Storekeene 1. TENDERS are hereby invited for the purchase from the Ceylon Government Railway of 500 tons (more or less) of mixed scrap iron and steel that will be collected at Lakeside Wharf, Norris road (opposite Old Government Factory), Colombo, up to October 31, 1933. Full details of the materials and permission to inspect

them may be had upon application to the Railway Storekeeper, Colombo.

Tenders are due at the Office of the Chairman of the Tender Board, General Treasury, Post Box No. 500, Colombo, not later than midday on Tuesday, August 22, 1933.

General Manager's Office, Colombo, August 8, 1933.

E. W. HEAD, General Manager.

TENDERS are invited for the purchase of (1) Kitchen and Incinerator Ash, Sweepings, Rubbish, &c., and (2) Conjee and Cooked Food Remnants from Mahara Prison for one year commencing from October 1, 1933. All tenders should reach the Office of the Inspector

All tenders should reach the Office of the Inspector-General of Prisons at or before noon on September 9, 1933, the envelopes being marked "Tenders for Kitchen and Incinerator Ash, Sweepings, Rubbish, &c.," or "Tenders for Conjee and Cooked Food Remnants," as the case may be. For further particulars, apply to the Superintendent of Mahara Prison, or to the Inspector-General of Prisons;

Colombo.

C. C. SCHOKMAN. Prisons Office, Acti Colombo, August 11, 1933. Acting Inspector-General of Prisons.

THE Provincial Engineer, Northern Province, and the District Engineers, Jaffna, Mannar, and Anuradhapura, will receive tenders at their respective offices up to 12 noon on September 5, 1933, for the supply of bridge planks, &c., for the use of the Public Works Department in the respective Districts for the financial year 1933-34.

Tenders should be made on forms obtainable on application from the respective District Engineers from whom all particulars on the subject can be obtained.

Public Works Office; S. DAVIES, Colombo, August 8, 1933. for Director of Public Works.

SEALED tenders will be received by the Chairman, Tender Board, General Treasury, P. O. Box 500, Colombo, up to 12 noon on Tuesday, August 29, 1933, for the supply of 400 palu logs (more or less) at the Jaffna Depôt from Cheliavil, Ilanthaivillu, and Kondavil Forests in Pooneryn District. Further particulars, tender forms, and conditions may be obtained from the Divisional Forest Officer, Northern Division, Jaffna.

J. D. SARGENT, Conservator of Forests.

Office of the Conservator of Forests, Colombo, August 8, 1933.

TENDERS are hereby invited for the supply of materials as per annexed list to the Salt Stores at Hambantota, Bundala, Kirinde, and Palatupana for twelve 2. All tenders should be in duplicate and sealed under

one cover, and should be addressed to the Chairman of the Tender Board, General Treasury (P. O. Box 500), Colombo.

3. Tenders should either be deposited in the tender box the General Treasury (room No. 223, second floor, Galle Face, Secretariat), or be sent through the post under registered cover.

Tenders should be marked "Tender for the Supply 4: of Materials to the Salt Department at Hambantota the left hand top corner of the envelope, and should reach the Chairman of the Tender Board not later than midday on September 5, 1933.

5. The tenders must be made upon forms which will be supplied upon application at the Hambantota Kachcheri, and no tender will be considered unless it is on the recognized form.

All alterations and erasures in tenders must be 6.

6. All alterations and crusters in initialled by the tenderers. 7. A deposit of Rs. 20 will be required to be made either at the Treasury or at a Kachcheri, and a receipt produced for the same before any form of tender is issued. Should any person decline or fail to enter into the contract and head or fail to furnish approved security, within 10 days of receiving notice in writing that his tender has been

accepted, such deposit will be forfeited to the Crown. Notice of acceptance of the tender will be deemed to have been received by the tenderer if it has been sent by post addressed to, or left at, the address given by the tenderer. All other deposits will be returned upon signature of a contract.

8. Each tender must be accompanied by a letter signed by two responsible persons, whose addresses must be given, engaging to become security for the due fulfilment of the contract.

9. If required, samples must be deposited.

10. The tenderer will be required to deliver at the said stores, cadjans up to 20,000 within 14 days, and any quantity beyond that within one month; umang sticks

quantity beyond that within one month; umang sticks up to 1,500 within 14 days, and any quantity beyond that but not exceeding 2,500 within one month, and other materials up to any quantity within 14 days of notice. 11. Sufficient surveies will be required to join in a bond for the due fulfilment of each contract. The amount of security required will be Rs. 1,000. All other necessary information can be ascertained upon application at the Hambarota Kacheheri Hambantota Kachcheri.

12. No tender will be considered unless all the conditions above laid down have been strictly fulfilled.

The Government reserves to itself the right, without 13. question, of rejecting any or all tenders, and the right of accepting any portion of a tender.

14. No contract may be assigned or sublet without the authority of the Tender Board. The Government reserves to itself the right to refuse to recognize a power of attorney issued by a contractor to any person authorizing him to carry on the contract on the contractor's behalf.

15. The Assistant Government Agent, Hambantota, may, for reasons which appear to him sufficient, give notice in writing of his objection to the employment by the con-tractor of any person specified in such notice, and no such person shall be employed by the contractor.

16. A tenderer who has not previously held a Government contract, when applying for tender forms, should furnish the officer issuing the forms with a written statement giving his full name and permanent address, stating in which district or districts he owns landed property or other interests. The extent of landed property, and the nature and extent of other interests should also be given.

A tenderer who has carried out contracts with the department, but not in the division or district concerned in the notice calling for tenders, should state in which division or district or divisions or districts he has held contracts.

A tenderer who has carried out Government contracts with any other department should state the name of such department and the district in which the service was rendered.

The contract shall be entered into by the contractor 17. with the Head of the Department, acting for and on behalf of His Majesty the King, and the designation of such officer shall mean and include the officer for the time being holding such office and his successors in office for the time being under the Government of Ceylon.

18. No contract will be entered into with any person whose name is on the list of Crown defaulting contractors, either individually or jointly with any other person.

F. LEACH,

Assistant Government Agent.

The Kachcheri, Hambantota August 2, 1933.

	Descriptio	n of Materials.		Per
Cadjans, new, an	d not less	than 6 ft. in length		1,000
Umang sticks, 14	ft. long 3	ft. in circumference		100
Do: 15	ft. long 4	ft. in circumference		100
Baskets (18 in. d	iameter, 7	in. deep)		100
Pingo sticks	,			each
Planks, del, sapu	ı, jak, and	mango (1 in. by 14 in	. or	
more)	••			sq.ft.
Chunam, boiled,	in cakes			100
Chunam, slaked				bushel
Kotoos, tarana,	ilkenda, or	galkera 6 ft. long		100
Do.	do.	10 ft. long		100
Do.	do.	12 ft. long		100
Needles, gunny		10. Iong	••	each
Coir strings			••	ewt.
. 8		•••	•••	•••• ••

TENDERS are hereby invited for the supply of gunny bags to the Salt Department at Hambantota for twelve months ending September 30, 1934.

a. All tenders should be in duplicate and sealed under 2. All tenders should be in duplicate and sealed under one cover, and should be addressed to the Chairman of the Tender Board, General Treasury (P. O. Box 500), Colombo.
3. Tenders should either be deposited in the tender box in the General Treasury (room No. 223, second floor, Celle Free Secondariat) or he cant through the post under Galle Face, Secretariat), or be sent through the post under registered cover.

١V

4. Tenders should be marked "Tender for the Supply of Gunny Bags to the Salt Department at Hambantota" on the left hand top corner of the envelope, and should reach the Chairman of the Tender Board not later than midday on September 5, 1933.

5. The tenders must be made upon forms which will be supplied upon application at the Hambantota Kachcheri, and no tender will be considered unless it is on the recognized form.

6. All alterations and erasures in tenders, must b^e initialled by the tenderers.

7. A deposit of Rs. 20 will be required to be made either at the Treasury or at a Kachcheri, and a receipt produced for the same before any form of tender is issued. Should any person decline or fail to enter into the contract and bond, or fail to furnish approved security, within 10 days of receiving notice in writing that his tender has been accepted, such deposit will be forfeited to the Crown. Notice of acceptance of the tender will be deemed to have been received by the tenderer if it has been sent by post addressed to, or left at, the address given by the tenderer. All other deposits will be returned upon signature of a contract.

8. Each tender must be accompanied by a letter signed by two responsible persons, whose addresses must be given, engaging to become security for the due fulfilment of the contract.

9. The tenderer must submit sample bags to the Chairman, Tender Board, together with his tender. The sample bags will not be returned.

10. It will be made a condition of the contract that no bags previously used for storing salt will be accepted.

11. The tenderer will be required to deliver at the Salt Stores, Hambantota, quantities up to 10,000 within 14 days, and any quantity beyond that but not exceeding 30,000 within one month of notice.

12. Sufficient sureties will be required to join in a bond for the due fulfilment of each contract. The amount of security required will be Rs. 1,000. All other necessary information can be ascertained upon application at the Hambantota Kachcheri.

13. No tender will be considered unless all the conditions above laid down have been strictly fulfilled $\frac{1}{2}$

14. The Government reserves to itself the right, with and question, of rejecting any or all tenders, and the right of accepting any portion of a tender.

15. No contract may be assigned or sublet without the authority of the Tender Board. The Government reserves to itself the right to refuse to recognize a power of attorney issued by a contractor to any person authorizing him to carry on the contract on the contractor's behalf.

16. The Assistant Government Agent, Hambantota, may, for reasons which appear to him sufficient, give notice in writing of his objection to the employment by the contractor of any person specified in such notice, and no such person shall be employed by the contractor.

17. A tenderer who has not previously held a Government contract, when applying for tender forms, should furnish the officer issuing the forms with a written statement giving his full name and permanent address, stating in which district or districts he owns landed property or other interests. The extent of landed property, and the nature and extent of other interests should also be given.

A tenderer who has carried out contracts with the department, but not in the division or district concerned in the notice calling for tenders, should state in which division or district or divisions or districts he has held contracts.

A tenderer who has carried out Government contracts with any other department should state the name of such department and the district in which the service was rendered.

18. The contract shall be entered into by the contractor with the Head of the Department, acting for and on behalf of His Majesty the King, and the designation of such officer shall mean and include the officer for the time being holding such office and his successors in office for the time being under the Government of Ceylon.

19. No contract will be entered into with any person whose name is on the list of Crown defaulting contractors either individually or jointly with any other person.

F. LEACH, . Assistant Government Agent.

Absistant Government

The Kachcheri, Hambantota, August 2, 1933. THE Divisional Irrigation Engineer, Tangalla, will receive tenders up to 4 P.M. on Thursday, August 31, 1933, for the transport of stores for the Irrigation Department, from October 1, 1933, to September 30; 1934, between the Matara Railway Station and the various irrigation works and offices in the Southern Province.

Tenders should be made on forms obtainable on application from the Divisional Irrigation Engineer, Tangalla, from whom all particulars on the subject can be obtained.

> H. W. L. POOLE, Acting Divisional Irrigation Engineer.

Tangalla, August 7, 1933.

VITAL STATISTICS.

Registrar-General's Report on Vital Statistics of the City of Colombo for the Week ended August 5, 1933.

Births.—The total births registered in the city of Colamba in the week were 133 (9 Burghers, 73 Sinhalese, 20 Tamils, 21 Moors, 4 Malays, and 6 Others). The birth interform 1,000 per annum (calculated on the estimated population, 4 on July 1, 1933, viz., 294,400) was 23 6, as against 29 6 inf? the preceding week, 26 9 in the corresponding week of last year, and 30 3 the weekly average for last year.

Deaths.—The total deaths registered were 133 (1 European, 4 Burghers, 77 Sinhalese, 25 Tamils, 19 Moors, 3 Malays, and 4 Others). The death rate per 1,000 per annum was 23.6, as against 27.3 in the previous week, 25.8 in the corresponding week of last year, and 24.5 the weekly average for last year.

Infantile Deaths.—Of the 133 total deaths, 21 were of infants under one year of age, as against 32 in the preceding week, 29 in the corresponding week of the previous year, and 29 the average for last year.

Stillbirths.—The number of stillbirths registered during the week was 12.

Principal Causes of Death.—1. (a) Nineteen deaths from Pneumonia were registered, 10 in Maradana hospitals (including 5 deaths of non-residents), 2 each in New Bazaar and Wellawatta South, and 1 each in St. Paul's, San Sebastian, Kotahena South, Maradana East, and Wellawatta North, as against 28 in the previous week and 15 the weekly average for last year.

(b) Three deaths from *Influenza* were registered, l each in Maradana East, Slave Island, and Wellawatta South, as against 6 in the previous week and 8 the weekly average for last year.

(c) Seven deaths from *Bronchitis* were registered, 2 each in New Bazaar and Maradana hospitals (including 1 death of a non-resident) and 1 each in Maradana North, Maradana South, and Wellawatta North, as against 6 in the previous week and 3 the weekly average for last year.

2. Eleven deaths from *Phthisis* were registered, 5 in Maradana North, 4 in Maradana hospitals (including 1 death of a non-resident) and 1 each in San Sebastian and New Bazaar, as against 14 in the previous week and 11 the weekly average for last year.

3. Four deaths from *Enteric Fever* were registered in Maradana hospitals (including 2 deaths of non-residents), as against 5 in the previous week and 3 the weekly average for last year.

4. Eleven deaths from Dysentery were registered, 7 from Debility, 4 from Enteritis, 3 each from Worms and Puerperal Septicaemia, 1 each from Diarrhoea, Tetanus, Suicide, and Accidents, and 57 from Other Causes.

5. Reported Cases.—Six cases of Chickenpoin, 2 each of Measles and Enteric Fever, and 1 each of Diphtheria, Mumps, and Whooping Cough were reported during the week, as against 4, 1, 6, 2, 2, and 1, respectively, of the preceding week.

State of the Weather.—The mean temperature of air was $79 \cdot 7^{\circ}$, against $79 \cdot 7^{\circ}$ in the preceding week and $81 \cdot 5^{\circ}$ in the corresponding week of the previous year. The mean atmospheric pressure was $29 \cdot 858$ in. against $29 \cdot 892$ in. in the preceding week and $29 \cdot 858$ in. in the corresponding week of the previous year. The total rainfall in the week was 0.35 in., against 0.82 in. in the preceding week, and $1 \cdot 26$ in. in the corresponding week of the previous year.

; Registrar-General's Office, Colombo, August 8, 1933. CHAS. M. AGALAWATTA, for Registrar-General.

UNOFFICIAL ANNOUNCEMENTS.

p. 10. Auction Sale. UNDED mortgage decree in D. C., Colombo, case No. 50, 51, I shall sell by public auction, at the spot, on Friday September 1, 1933, at 5 P.M. :---

1244

Ń

14

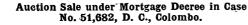
10.

14

And that lot marked "B" of the land called Ambagaha-watta, situated at Kawdana aforesaid ; and bounded on the north by lot "A" being a part of the same land, on the east by the land belonging to Mapatunage and Ranwalage people, on the south by lot "C" being a part of the same land, and on the west by a road; containing in extent 2 roods 21 perches.

Further particulars from George H. Gratiaen, Esq., Proctor and Notary, Hulftsdorp, or

> R. C. MCHEYZER Auctioneer and Broker.



6⁰ A Residential House called and known as "Mithila" at Meetotamulla, close to the Government Factory and Stonley Power Station, belonging to K. Don Chandra-tine and another. Shall sell by public auction on Friday, September 8, at 5 PM at the mot - All that defined parties of the

ear 1933, at 5 P.M., at the spot ---All that defined portion of the land called and known as Haliyawatta, situated at Meetotain the District of Colombo, Western Province, in extent 17 02 perches.

A. V. PERERA, Auctioneer and Broker. No. 161, Hulftsdorp, Colombo.

Auction Sale under Mortgage Decree in Case No. 49,707, D. C., Colombo.

p.10.00 A Valuable Property at Galkissa (Mt. Lavinia) belonging to Badanasinghe Nangallege Marshall Fernando.

BY virtue of a commission issued to me in the above of case, I shall sell by public auction on Friday, September of the land bearing U. D. C. assessment No. 486, together $\{\}$ with the buildings and everything standing thereon of the land called Kongahawatta, situated at Galkissa in the Palle pattu of Salpiti korale, in the District of Colombo, Western Province; in extent 9 75/100 perches

A. V. PERERA No. 161, Hulftsdorp, Colombo. Auctioneer and Broker.

Auction Sale under Mortgage Decree in Case

No. 48,460, D. C., Colombo. A Valuable Property at Nedimale belonging to Jayasundere Mudianselage Don James Appuhamy and Don Victor Jayasundere. I shell soll bu

1933, commencing at 5 P.M. at their respective spots :-(1) All that allotment of land called Kahatagahawatta, in the District of Colombo, Western Province, in extent A 60/100 perches. (2) All that undivided $\frac{2}{3}$ share of the eastern part or share of the tiled house and of the land on which the house is situated falling by the high road forming the western boundary within the undivided $\frac{2}{3}$ of 1/14 part or share of and in all that defined $\frac{1}{2}$ part or share of the land called and known as Delgahawatta, situated at Nedimale aforesaid, in extent 2 roods.

> A. V. PERERA, Auctioneer and Broker.

Auction Sale.

No. 161, Hulftsdorp, Colombo.

UNDER and by virtue of commission issued by the District Court of Colombo, in action No. 49,935, I will offer for sale by public auction at the spot on Tuesday, September 5, 1933, at 4 P.M. for the recovery of the amount stated in the decree with interest and costs : 24.00

Property situated at Dehiwala,

941. An undivided half part or share or all that another of and called Apathecarayawatta bearing lot No. 37 in egistered plan No. 1, situated at Dehiwala, in the Palle

pattu of Salpiti korale in the District of Colombo, Western Province; bounded on the north by lot 34, on the east by the high road, on the south by lots Nos. 38A and 38, and on the west by lot 36, containing in extent 3 roods and 5 perches; registered in Dehiwala Vol. 1/162.

An undivided half part or share of all that allotment of land called Apathecarayawatta bearing lot 38A in the registered plan No. I, situated at Dehiwala aforesaid; and bounded on the north by lot 37, on the east by the high road, on the south by lots 40, 40c, and 40A, and on the west by lot 38, containing in extent 1 rod and 10 perches; and registered in Dehiwala Vol. 1/164.

An undivided half part or share of all that allotment 3. An undivided half part of share of all that allothent of land called Apathecarayawatta bearing lot No. 38 in registered plan No. 1, situated at Dehiwala aforesaid; and bounded on the north by lot 37, on the east by lot 38A, on the south by lots 39A and 39, and on the west by lot 36, containing in extent 1 rood and 17 perches; registered in Dehiwala Vol. 1/166.

4. An undivided 7/24 part of $\frac{1}{2}$ share of an allotment of and called Apathecarayawatta marked lot 34 "A" in registered plan No. 1, situated at Dehiwala aforesaid; bounded on the north by lots 33, 30, and 31, south by lot 37, east by the high road, and west by lot "B" (a portion of the same land), containing in extent 3 roods and 45 perches; registered Dehiwala 10/17.

5. An undivided 7/24 part of $\frac{1}{2}$ share of an allotment of an allotment of Apathacaravawatta marked lot 34 "B" in land called Apathacarayawatta marked lot 34 "B" in registered plan No. 1, situated at Dehiwala aforesaid; bounded on the north by lot 33, south by lots Nos. 35, 36, and 37, east by lot "A" (a portion of the same land), and west by the sea, containing in extent 1 acre 3 roods and $12 \cdot 55$ perches; registered Dehiwala 10/19.

Further particulars from Mr. J. G. de S. Wijeyeratne, Proctor and Notary, or-

Offices :	189,	Hulftsdorp,	and	C.	SAB	SENARATNA,
	129,	York street,	Colomb	0.		Commissioner.

Auction Sale, D. C., Kalutara, No. 244 Insolvency \mathcal{O}^{O} of A. Pakir Mohamed of Alutgama.

by of A. Pakir Monameu of Autgama. BY visue of the commission issued to me in the above case. I shall sell by public auction on Saturday, August 20,4483, organizeting at 3 P.M., at the respective spots :---31. One-third of one-fourth share of Mariamtotam *alias* Gangabodawatta, situated at Alutgamweediya in Kalutara District : Mextent about half an acre. 2. One-third share of Kaladitotam, situated at Alutgam-weediya and the tiled house thereon.

weediya, and the tiled house thereon. 3. One-fourth share of Wanniyamtotam alias Ganga bodawatta, situated at Alutgamweediya, together with the entire stone and mud walled tiled house ; in extent 1 rood and 1 perch.

Further particulars can be obtained from Mr. A. H. Senaratne, Official Assignee, Wadduwa.

H. D. S. PERERA, Auctioneer.

Auction Sale.

Panadure.

Valuable Property.

In the District Court of Kalutara.

Lady Glencora Barnes Schneider of Homewood,

Folly road, Havelock Town Plaintiff. No. 17,856. Vs.

(1) Weerawarnakurukulasooriya Boosabadugev Euse-Fernando of Katukurunda, Kalutara, and bius another Defendants.

UNDER and by virtue of the commission and decree issued to me in the above case for the recovery of the sum of Rs. 17,475, together with further interest and costs, I shall put up for sale by public auction on Saturday, September 9, 1933, at the respective spots commencing from 1.30 P.M. the following property, to wit :---

(1) All that defined portion of the allotment of land (1) All that using pointed point of the anomene of family called Pitagon Eliya depicted in plain No. 3,697 dated May 1, 1917, made by H. O. Scharenguivel, Surveyor, Kalu-tara, situate at Nagoda in Kalutara badde of Kalutara totamune, Kalutara District, Western Province; and bounded on the north by the minor road, east by the property of the late Eradis de Silva Gunaratna, Notary, and by the property belonging to Themis Appu and others, south by a portion of the same land described as lots 23 and 25 in partition plan No. 210 made by H. O. Scharenguivel, Surveyor, and west by a portion of the same land allotted to W. Bastian Perera; containing in extent 14 acres and 2 roods.

(2) All that defined poppin of the allotment of land called Pitagon Eliya tepicted in plan No. 3,695 dated May I, 1917, made by H. Schrenguivel, Surveyor, situated at Nagoda atopsaid, and bounded on the north by the cart road leading to Nagoda, east by a portion of the same land allotted to W. Bastian Perera, south by a portion of the same land (lot 21 in partition plan No. 210 filed in case No 2:832 D. C. Kalutara), and west by a road and portion No. 2;832, D. C., Kalutara), and west by a road and portion of the same land (lot Nos. 6, 7, and 9 in the said partition plan No. 210); containing in extent 12 acres and 3 roods. (3) All that defined eastern portion of the allotment of

85.

land called Taddigodakurunduwatta marked lot B depicted in plan No. 1,001 dated August 2, 1905, made by James Orr, Surveyor of Kalutara, situated at Nagoda aforesaid ; and bounded on the north by land said to belong to Velun Aratchirala, east by portion of same land said to belong to the heirs of the late Am ris Perera (Peace Officer of Katu-

the herrs of the late Am ris Perera (Peace Officer of Katu-kurunda), south by the road to Agalawatta, and west by lot A, a portion of the same land allotted to B. Lewis Fernando; containing in extent 3 acres and 33 perches. (4) All that defined portion of the allotthent of lang called Koswatta marked lot 1 depicted in plan is . 968 dated May 4, 1923, made by J. Weeraratne, Surveyor of Kalutara, situated at Katukurunda in Kalutara badde aforesaid; and bounded on the north by Koswatta elaimed by Seneviratne. Vidane Arachchi, east by Colombo-Galle by Seneviratne, Vidane Arachchi, east by Colombo-Galle road, south by lot 2 in the said plan No. 968, and west by Koswatta belonging to S. Pereral; and containing in extent

Roswatta beforing to 3.1 efferts, and containing in extension 1 rood and 97/25 perches. (5) All that defined portion of the allottment of land called Koswatta marked lot 2 depicted in plan. No. 968 aforesaid, together with the entirety of the tiled house thereon, situate at Katukurunda aforesaid ; and bounded on the north by lot 1 in the said plan No. 968, east by Colombo-Galle road, south by $\frac{1}{3}$ portion of the same land claimed by P. A. S. Gunasekera, and west by Koswatta belonging to estate of S. Perera ; and containing in extent 2 roods and 2 2/15 perches.

(6) All that allotment of land marked "C" of the land called Wellabodawatta with the trees and plantations thereon, situated at Katukurunda aforesaid ; and bounded? on the north by lot D, east by Kalu-ganga, south by lot B and west by the seashore ; containing in extent 2 roods and 36¹/₂ perches.

(7) All those four contiguous allotments of land now forming one property called Wallabodawatta alias Modarawatta, situated at Katukurunda aforesaid; and bounded on the north by Daladawatta described in T. Ps. 183,542 and 178,686, east by Kalapuwa, south by southern half portion of lot C in plan filed in D. C., Kalutara, 1,567, and est by seashore; containing in extent I acre 1 rood and 30 perches.

For further particulars and title deeds please apply to Messrs. Fernando & de Silva, Proctors and Notaries, Kalutara, or to me the undersigned-

Phone · 56. MANUEL FERNANDO WANIGARATNAM, Kalutara, August 1, 1933. Auctioneer and Broker.

Auction Sale.

Valuablé Property.

20 In the District Court of Kalutara. Waffkalahakurug2Shijina Fernando of Nagoda...Plaintiff.

(17,5) vs. (17 Polwatteliyanadewagey Simon Fernando, Rammunidewagey Alice Fernando, both of Bombuwella Defendants.

UNDER and by virtue of the commission and decree issued to me in the above case for the recovery of the sum of Rs. 635, together with further interest and cost, I shall put up for sale by public auction on Saturday, September 2, 1933, at the respective spots commencing from 2 P.M., the following property, to wit :-

(1) An undivided 2/5 shares of the soil and remaining trees (excluding the planter's 1/2 share of the trees of all the plantations thereon) of the land called Imbuleudumulle-welbimkattiya, situate at Bombuwella in Kalutara badde, Kalutara totamune, Kalutara District, Western Province; and bounded on the north by Crown land and land belonging to T. Babicha and the land belonging to K. Juwan Silva, Baba, and others, north-east by Crown land, east by land in plan No. 68,884, south by a road, west by Crown land, and north-west by the land belonging to T. Baba and others and land belonging to T. Dingo ; and containing in extent 4 acres 2 roods and 10 perches. (2) All that allotment of land called Welipittaniya

marked lot No. 4 appearing in plan No. 2,078 dated Sep-tember 9, 1911, made by H. O. Scharenguivel, Surveyor, situated at Bombuwalla aforesaid; and bounded on the

north by land in plan No. 68,829, east by lot No. 5 reserved. for a road, south by a road, and west by a portion of the same land marked lot No. 3; and containing in extent 1 rood and 24 3/10 perches.

1245

14

For further particulars and title deeds please apply to Messrs. Fernando & de Silva, Proctors and Notaries, Kalutara, or to me the undersigned-

'Phone : 56. MANUEL FERNANDO WANIGARATNAM, Kalutara, August 1, 1933. Auctioneer and Broker.

Auction Sale.

UNDER mortgage decree in D. C., Kandy, case No. 43,459, entered in favour of A. R. Waduganathan Chettiar of Kandy, against Yatawara Wickremasinghe Banda and another of Ampitiya, I shall sell by public auction at the spot at 2.30 P.M. on September 2, 1933 :--

An undivided half part of Narangaspitiyawatta, with the buildings and everything standing on lots "B" and "B1" in plan made by H. Keyt, Licensed Surveyor, ex-clusive of B 1.

For further particulars apply to Messrs. Silva & Karunaratne, Proctors, Kandy, or to-

117, Trincomalee street, A. R. WICKREMESEKERE, Kandy, August 8, 1933. Auctioneer.

Kandy, August 8, 1933. Auctioneer. Auction Sale under Mortgage Decree. UNDER, decree ontered in case No. 7,075, D: C., Negembol in favour of Suma Pana Lena Raman Chettiar by his attorney Pena Leena Muna Velauthan of Kochchi-kathy against Dananginya Appuhamillage Rosalin Perera Hamind and hoshand Ratnayake Mudiyanselage Guna-tillake fard Anjuhang, both of Metikotuwa, Subasinghe. Matyanselage Utanhamy Corner of Sandalankawa, Mayakodi Arachonge Charles Appuhamy of Dankotuwa, T. N. Sokkalagam Chettiar by his attorney Kana Ruma T. N. Sokkab gam Chettiar by his attorney Kana Runa Saminada Pulle of Negombo, for the recovery of Rs. 6,125, with interest on Rs. 3,500 at 15 per centum per atinjum from September 21, 1932, till February 22, 1933, and there-after at 9 per centum per annum on the aggregate amount till payment in full, and costs of suit, from the 1st to 4th defendants, jointly and severally, due in respect of mort-gage bond No. 284 dated April 16, 1926, attested by M. Austin Fernando, Notary Public, I shall sell by public auction at the respective spots, the following properties mortgaged and hypothecated as a primary mortgage by the aforesaid bond No. 284, to wit :---

On Monday, September 4, 1933, commencing at 12.30 P.M.

1. All that and those the lands, plantations, buildings, and premises now called and known as Gederawatta, depicted in plan-No. 984 dated January 18, 1926, made by M. Perera, Licensed Surveyor, situated at Metikotuwa in Otara palata of the Pitigal korale in the District of Chilaw, North-Western Province; in extent 8 acres 2 roods and 10 perches, together with the residing tiled house and other

 The undivided 4 share of the land called Dombagaha-watta at Metikotuwa aforesaid ; in extent 2 acres more or Bess, registered B 65/201. 3. The undivided $\frac{1}{2}$ share of the land called Higgaha-

watta at Metikotuwa aforesaid ; in extent 11 acres more or less, registered B.65/202.

All that allotment of land called Gorakagahawatta. at Metikotuwa aforesaid; in extent $\frac{1}{2}$ an acre more or less, registered B 63/21.

5. The undivided 3/54 shares of the land called Ruk-kattanagahawatta at Metikotuwa aforesaid; in extent ground sufficient for sowing 2 bushels of kurakkan more or less, registered B 65/203.

The undivided 5/18 shares of the land called Madan-6. gahaowita at. Metikotuwa aforesaid; in extent 3 roods more or less, registered B 65/204.

The undivided is share of the land called Galgodella at Metikotuwa aforesaid; in extent $2\frac{1}{2}$ roods more or less, registered B 65/205.

All that allotment of field called Kondeniye-kumbura and the pillewa appertaining thereto at Metikotuwa afore-said; in extent ground sufficient for sowing 8 berrahs of paddy more or less, registered B 69/43. 9. The undivided 1/12 share of the land called Attikka-

gahawatta, depicted as lot S 344 at Metikotuwa aforesaid ; in extent 1 acre 1 rood and 30 perches, registered B 65/195.

10. The undivided 7/24 shares of the field called Goda-irawella at Metikotuwa aforesaid; in extent ground sufficient for sowing 3 berrahs of paddy more or less, registered under B\61/21. 64/21.

ا المالي جرافي المساور في المساور المساور في المساور المساور في المساور المساور في المساور

11. The undivided 7/24 shares of the field called Ambagaha irawella at Metikotuwa aforesaid; in extent ground sufficient for sowing 1 bushel of paddy more or less, registered B 61/22.

12. The undivided 1/32 share of the field called Kajugaha irawella at Metikotuwa aforesaid; in extent ground sufficient for sowing 4 bushels of paddy more or less, registered B 61/221.

13. The undivided $\frac{1}{2}$ share of the field called Rethi-polgaha-irawella at Metikotuwa aforesaid; in extent ground sufficient for sowing 4 bushels of paddy more or less, registered B 69/180.

The undivided 2/6 shares of the field called Muru-\$ 14. thagahakumbura at Metikotuwa aforesaid; in extent 1 acre 2 roods and 9 perches, registered B 69/181.

The undivided 1 share of the field called Beligaha irawella at Metikotuwa aforesaid; in extent 4 berrahs of

paddy sowing ground more or less, registered B 47/100. 16. The undivided $\frac{1}{5}$ share of the land called Madangahawatta at Metikotuwa aforesaid; in extent 4 acres more or less, registered B 69/182.

The undivided 2/8 shares of the land called Walaowita at Metikotuwa aforesaid; in extent 3 acres and 2 roods more or less, registered B 69/183, but the said premises are otherwise described as Owitawatta; in extent about 3 acres, registered B 37/314. 18. The undivided $\frac{1}{2}$ sh

The undivided $\frac{1}{2}$ share of the land called Weliowita, at Metikotuwa aforesaid; in extent 1 acre more or less, registered B 69/184. 19. All that portion in extent 2 acres and 2 roads, from

All that portion in extent 2 acres and 2 rogels, from and out of the land called Weniwelgodella at Metikotitwa aforesaid, registered B 69/185.

20. The undivided 1 share of the land called Kosgaha-watta at Metikotuwa aforesaid; in extent 3 roods more of less, registered B 69/186.

21. All that allotment of land called Paragawawatta alias Siyambalagahawatta at Metikotuwa aforesald; in extent 1 rood and 10 perches more or less, registered B 50/ 131

The undivided 13/96 shares of the field called Wala 22. irawella at Metikotuwa aforesaid; in extent 8 bushels of paddy sowing ground more or less, registered B 50/130, but the said field is registered under B 46/177, with the eastern boundary as the field now of Mai-appuhamy and others, and the western boundary as the field of Suse Peries Paulu Pulle and others.

23. The undivided 13/24 shares of the field called Hiriwalakumbura at Metikotuwa aforesaid; in extent ground sufficient for sowing 5 berrahs of paddy more or less, registered B 47/366.

24. The undivided $\frac{1}{2}$ share of the field called Kongahakumbura at Metikotuwa aforesaid; in extent ground sufficient for sowing 3 bushels of paddy more or less, registered B 47/161.

25. The undivided ½ share of the field called Hulan-kattiyeaswedduma at Metikotuwa aforesaid; in extent ground sufficient for sowing 1 bushel of paddy more or less, registered B 47/162.

26. The undivided 69/504 shares of the field called Rukkattanagaha-irawella at Metikotuwa aforesaid; in extent ground sufficient for sowing 6 berrahs- of paddy more or

ore or less, registered B 57/289. 27. The undivided 26/32 shares of the field called ahawelagoda-irawella at Metikotuwa aforesaid; in Mahawelagoda-irawella extent ground sufficient for sowing 1 or 2 bushels of paddy more or less, registered B 69/187. 28. The field called Karandagaha-irawella, at Meti-

kotuwa aforesaid; in extent ground sufficient for sowing 3 berrahs of paddy more or less, registered B 69/188.

29. The undivided $\frac{1}{2}$ share of the field called Goda-kumbura at Metikotuwa aforesaid; in extent 4 berrahs of paddy sowing ground more or less, registered B 53/50.

The undivided $\frac{1}{2}$ share of the field called Kahata-30. gaha-irawella at Metikotuwa aforesaid; in extent ground sufficient for sowing 4 berrahs of paddy more or less, registered B 63/149.°

31. The undivided $\frac{1}{3}$ share of the field called and known as Hiriwalakumbura at Metikotuwa aforesaid; in extent ground sufficient for sowing 2 berrahs of paddy more or less, registered B 53/48.

32. The undivided $\frac{1}{2}$ share of the land called Gorakagahakumbura and its adjoining Ehetugahapillewa, now forming one property at Metikotuwa aforesaid; in extent ground sufficient for sowing 5 berrahs of paddy, registered B 53/49.

The undivided 121/168 shares of the field called 33. Heenatiwelakumbura at Metikotuwa aforesaid; in extent ground sufficient for sowing 8 berrahs of paddy more or less, registered B 69/189.

On Tuesday, September 5, 1933, commencing at 10.30 A.M. 34. The undivided $\frac{1}{4}$ share of the divided and defined portion in extent 6 acres more or less of the land comprised of the contiguous allotments called Kongahawatta alias

Siyambalagahawatta, Liyambuwegodella, and Thuththiri-owita at Welihinda in Yatikaha pattu of the Hapitigam korale in the District of Negombo, Western Province, and registered under D 72/91.

35. The undivided 1 share of all those three contiguous allotments of land called Thuththiriowita at Welihinda aforesaid, now forming one block; and in extent 2 roods and 2 perches, more or less, exclusive of the road running through the land, and registered under D 70/247.

The undivided $\frac{1}{4}$ share of all that allotment of land Thuththiriowita *alias* Thoraowita at Welihinda 36. called aforesaid; in extent 1 acre more or less, registered B 72/92. For further particulars apply to S. K. Wijeratnam, Esq., Proctor, Supreme Court, and Notary Public, or to me—

K. H. PERERA,

Negombo, August 2, 1933.

Licensed Auctioneer.

Auction Sale under Mortgage Decree. Valaable Proverties in Dehipagoda, &c., in Udunuwara. Ana Plaintiff. pola, J

No. 42,062.
(1) Wijelunge Hudiancelage Ganegedera Ukku Banda,
(2) Wijelunge Hudiancelage Ganegedera Punchi Banda, bold of Polgada-anga, (3) D. S. Perera of Kandy,assuree of the msolvent estate of 1st defend-ant, (4) N. S. A. Andrappa Chettiar of Gampola, (5) Nain Uniby Selliah of Ward place, Colombo, (6) Dissunayaka Mudianselage Mudianselage Ganege Ganege in Udunuwara, (7) Wijetunga Mudianselage Gane-gedera Mudianse of Polgaha anga, (8) A. D. Amara-sinha of Kandy, and (9) A. V. R. M. S. P. Ramasamy Chettiar of Gampola Defendants.

UNDER instructions received from the plaintiff and under authority from court, I shall sell by public auction on Saturday, September 2, 1933, commencing from 2 P.M. at the fourth field in the first shedule hereunder the premises following, to wit :-

First Schedule.

(1) Talgahakotuwehena of 1 pela paddy sowing in extent; (2) All those fields called Uda-angekumbura of 16 lahas paddy sowing and Pitakandedeniya of 2 pelas paddy paddy sowing and Pitakandedeniya of z peras paudy sowing, both adjoin each other and form one property of 3 pelas and 6 lahas paddy sowing in extent; (3) Undivided $\frac{1}{2}$ of Welikumbura *alias* Wiyalakumbura of 12 lahas paddy sowing; (4) Undivided $\frac{1}{2}$ share of and in all that field called Gurudeniya *alias* Uda Gurudeniya of 3 pelas paddy sowing in extent all situate at Debinagoda in Ganganalata of in extent, all situate at Dehipagoda in Gangapalata of Udunuwara in the District of Kandy, Central Province; (5) Undivided $\frac{1}{2}$ share of western portion of 5 lahas paddy sowing from and out of Wiyalakumbura Daranda of 17 lahas paddy sowing; (6) Kalaldorahena of 2 pelas paddy sowing in extent, both situate at Dehipagoda aforesaid; (7) Palikohehena of 2 peals paddy sowing in extent, situate at Polgaha anga in Gangapalata of Udunuwara; (8) Western portion of 2 lahas paddy sowing out of Dambekumbura, situate at Dehipagoda aforesaid ; (9) Palikohehena of 2 pelas paddy sowing, situate at Polgaha anga aforesaid, which said land is identical with the seventh land above described; (10) Undivided $\frac{1}{4}$ share of Dambekumburehena described; (10). Undivided $\frac{1}{4}$ share of Damockumburenena of about 2 amunams paddy sowing, situate at Dehipagoda aforesaid; (11) Undivided $\frac{1}{4}$ share of the land called Gal-pottehena of 1 amunam paddy sowing, situate at Polgaha-anga; (12) Undivided 9/10 shares of a portion described as of about 2 pelas paddy sowing or 1 acre 1 rood and 8 perches towards the north and east out of Pitakandehena; (13) Undivided 1 share of the northern just one-third share described as of about 5 lahas paddy sowing or 311 perches out of Kalaldorakumburewatta; (14) Undivided $\frac{1}{3}$ of the southern $\frac{1}{3}$ share described as of about 1 amunam paddy sowing out of Urukanugahagodahena; and (15) All that land called Samayanpolagalkotuwehena of 2 lahas paddy sowing, all situate at Dehipagoda aforesaid.

Second Schedule.

(1) The right, title, and interest of the 2nd defendant (1) The right, title, and interest of the zhd defendant in and to lease created by indenture No. 15,364 dated November 23, 1922, attested by E. M. B. Seneviratne, Notary Public, and to the land thereby leased, namely, all that northern portion of 1 pela paddy sowing from and out of Delgahayatawatta *alias* hena of 2 pelas paddy

sowing, situate at Polgaha-anga aforesaid. (2) All the right, title, and interest of the 1st defendant in and to the following leases :---

Lease created by indenture bearing No. 11,567 dated November 23, 1922, attested by E. S. Rajasekera, Notary Public, affecting an undivided 1 share of Berawadeniyehena of yelamunam paddy sowing, situate at Karamada in Gangapalata aforesaid.

(3) Lease created by indenture NG 10,826 dated Feb-ruary 21, 1922, attested by the said E. S. Rajasekera, Notary Public, affecting an undivided 1 share of Hama-yanpolawatta of 2 pelas paddy sowing, situate at Dehipagoda aforesaid.

(4) Lease created by indenture No. 11,597 dated December 2, 1922, attested by the said E. S. Rajasekera, Notary Public, affecting the northern portion of 15 pelas paddy sowing out of Berawadeniyehena of 3 lahas paddy sowing; situate at Karamada aforesaid.

(5) Lease created by indenture No. 11,002 dated April 27, 1922, attested by the said E. S. Rajasekera, Notary Public, affecting Dambagahagodahena of 3 pelas paddy sowing or 2 acres and 5 perches in extent.

(6) Lease created by indenture No. 21,685 dated March 13 1926, attested by J. W. Ilangantilake, Notary Public, affecting the following lands, namely :

(a) Galkaduwe Tewatta of about 6 pelas, and $2\frac{1}{2}$ lahas

paddy sowing or about 8 acres in extent. (b) Tea garden called Werellehena of about 3 pelas paddy, sowing or about 3 acres in extent.

(7) Lease created by indenture No. 12,387 dated Sep-tember 17, 1923, attested by E. S. Rajasekera, Notary Public, affecting all those contiguous allotments of land called Koralegodahena of about 1 pela paddy sowing and Koralegodawatta of 1 amunam paddy sowing, both forming one property of 5 pelas paddy sowing in extent (save and except the threshing floor lying towards the south with the ground of about 2 lahas paddy sowing in a straight line with the said threshing floor).

(8) Lease created by indenture No. 1,946 dated August 10, 1926, attested by A. D. Amarasinha, Notary Public, affecting only the tea plantation growing on Gederawatta and Dehigahakotuwewatta, together containing 1 amunam paddy sowing in extent, all situated at Karamada aforesaid.

(9) Lease created by indenture No. 16,180 dated September 13, 1921, attested by J. W. Ilangantilake, Notary Public, affecting undivided $\frac{2}{3}$ of Ooruangekumbura of about 2 pelas paddy sowing or 2 roods and 35 perches in extent; and

(10) Lease created by indenture No. 12,599 dated January 3; 1919, attested by J. W. Ilangantilake, Notary Public, affecting Moonamalgahakumburewatta of 2 pelas paddy sowing in extent, both situate at Dehipagoda aforesaid.

For further particulars please apply to Messrs. Liesching & Lee, Solicitors, Kandy, or to me

K. EDMUND PEREBA, Castle Stores. 115, Castle Hill street, Kandy. Auctioneer and Broker.

Auction Sale.

Vana pola 24 20 No. 42,081. $\mathbf{v}_{\mathbf{s}}$

No. 42,081. Vs. (1) Wijetunga Indiansfinge Ganegodera Ukku Banda of Polgaha-anga in Udungwara (2) D. S. Perera of No. 1, Castle Hijf Street, Kanay, assignee of the 1st defendant, in Slvent, (3) Dissanayake Mudianselage Mudianse of Ambadeniya in Udunuwara ... Defendants:

UNDER instructions received from the plaintiff and under authority from court, I shall sell by public auction on Saturday, September 2, 1933, commencing from 1 P.M. at the 3rd land hereunder the premises following, to wit :

All that land called Pitakanda of 1 pela paddy sowing 1. in extent.

An undivided 1 of Thalkahakotuwehena of 15 paddy 2 sowing in extent.

All that land called Samayanpolahena (now a tea 3. garden) of 12 lahas paddy sowing, all situate at Dehipa-goda in Gangapalata of Udunuwara, Kandy District.

Galkotuwehena of 1 kurunie paddy sowing in extent, 4. situate at Dehipagoda aforesaid.

Deparadeniyehena of 12 lahas paddy sowing in extent, 5. situate at Karamada in Cangapalata aforesaid.

DehipagodapihitiKovaramentugehena of l pela paddy

sowing in extent, situate at Dehipagoda aforesaid ; and On Tuesday, September 5, 1933, commencing from 2 P.M. at the 1st land hereunder the premises following :

All that land called Perawanguwe Thibena Kudagala-1 hena of 2 lahas kurakkan sowing in extent, situate at Hapuwela in Diyatilaka korale of Uda Hewaheta, Kandy District aforesaid ; and

2. All that land called Perawanguwehena of 3 kurunies kurakkan sowing in extent, situate at Ambaliyadda in Diyatilaka korale aforesaid.

For further particulars please apply to Messrs. Liesching & Lee, Solicitors, Kandy, or to me

K. EDMUND, PERER Castle Stores, 115, Castle Hill street, Kandy. Auctioneer and Broker.

Auction Sale.

In the District Court of Kandy.

(1) Pana Lana Sav	vanna Sawanna	Sathappa Che	ttiar
and (2) Sawann	a Ramanathan	Chettiar, bot	n of
Gampola	···· • • • • • • • • • • • • • • • • •	 I	Plaintiffs.
Gampola, No. 43,467.	O Star		1
Mohamad Vichh	To in All	Jaam of No.	1. 1
pitiya		\mathbf{D}	
piliya f:		••••••••••••••••••••••••••••••••••••••	nengant

UNDER Estructions received from the plaintiffs and under authority from cost, I shall sell by public auction on Thursday, September 7, 1933, at 3 P.M. at the poin the premises following, to wit :-

All that divided portion of land called Amuwatta of 1 rood and 4 perches, with all the buildings and plantations thereon, situate at Penikuduwa in Pasbage korale of Uda Bulatgama, Kandy District, Central Province, and which said divided portion is a part and parcel of

(a) Amuwatta of about 2 amunams and 3 pelas paddy sowing, (2) Gurubebilehena of about 12 lahas paddy sowing, and (c) portion lying below the road of about 3 pelas paddy sowing (erroneously stated in the previous deeds as lying above and below the road) out of the land called Lindamulahena, all situate at Penikuduwa aforesaid.

For further particulars please apply to Messrs. Liesching & Lee, Solicitors, Kandy, or to me-

		-		
	Castle Stores.		K. EDMUND.	PERERA.
115,	Castle Hill street,	Kandy.		
· · · ·	,	•/		

Auction Sale under Mortgage Decree.

Valuable Tea Properties, &c.

In the District Court of Kandy.

Sena Muna Muttusamy Pillai of Galaha in Lower Hewa-

héta.....Plaintiff. No. 43,216. Vs.

(1) Bindu Hewage Appusingho, (2) Tennegedera Siri-malie, both of Palle Deltota in Udapalata . . Defendants.

UNDER instructions received from the plainter and 20 under authority from court, I shall sell by public mation on Saturday, September 9, 1933, commencing from 2 to M. at the 3rd land hereunder the premises following, appendix 1. Maussawehena and Maussawehena alias Orlaboda-hena of 6 acres and 8 perches, with everything thereon (sive and except 2 acres sold to Pulinguwa and 1 acre sold to Halena Hamine).

Helena Hamine). 2. Undivided 31/36 parts or shares of Galkadullehena of 1 amunam and 1 pela paddy sowing in extent, and which said undivided share is now divided as shown in plan dated December 26, 1926, as Galkadullehena of 4 acres 1 rood

become the percent of the second sec the aforesaid plan as lot A of 1 acre 2 roods and 6 perches, together with the zinc-roofed house standing thereon, all situate at Palle Deltota in Kandukarapahala korale of Udapalata, Kandy District.

4. The southern 1 share in extent 5 lahas paddy sowing out of Kandettapitahena of 2 pelas paddy sowing.
5. Undivided 1 share of the contiguous lands called Halgahamuladeniyekumbura of 1 amunam paddy sowing in extent and Wanatha of thimba paddy sowing, and which said share is now divided as shown in the plan dated as aforesaid as Halgahamuladeniya of 2 roods and 1 perch in extent, with everything thereon, all situate at Palle Deltota aforesaid.

For further particulars please apply to W. A. de Silva, Esq., Proctor, &c., or to me--

K. EDMUND PERERA Castle Stores. Auctioneer and Broker. 115, Castle Hill street, Kandy.

Duction Sale under Partition Ordinance in D. C., Galle, Case No. 27,173.

h sell by public auction the following property in on Saturday, September 23, 1933, at 2 P.M., at blóck

A. Othet the land called Weerapurage Mahawatta asilting 1 lots 1 and 5 and excluding lots 2, 3, and 4, and ad, signated at Horanduwa in Bentota, in extent 5 acres 3 roods and 36.9 perches.

The said 8 lots of the said land will be sold in terms of Partition Ordinance, No. 10 of 1863.

D. G. RATNAPAIL, Auctioneer.

Auction Sale under Mortgase Decree in D. C., Galle, .Case No. 31,649.

Jage NO. 31,049. I shall sell by public auction on Saturday, August 26, 1933, at 3 r.m., at the 2nd land - (1). All these undivided 136, 190, 34/504, 17/504; 2,267/4,032, parts, and $\frac{1}{2}$ of B F trees, 2 cocount trees of 3rd plantation, 4 trees of 2nd transform, the cocount tree entitled to P/S of 1st and 3rd functions of Boralupitiyewatta together with the mass ry built tiled houses of 17 cubits and all other Ould gs standing on said land at Narigama, in extent 3 acres, (2) all that undivided $\frac{1}{2}$ of 5/12 parts of Telpol-wata together with an undivided $\frac{1}{2}$ share of all the plantations made by D. I. de S. A. Gunawardena, F. A., standing thereon at ditto, in extent about 3 acres. standing thereon at ditto, in extent about 3 acres.

Unawatuna, February 4, 1933.

Unawatuna, August 8, 1933.

D. G. RATNAPALA, Auctioneer.

Auction Sale under Partition Ordinance in D. C., Galle, Case No. 29,799.

I shall sell by public auction the following property in blocks on Monday, September 25, 1933, at 3 P.M. at the

the land called Delgahawatta Medakebella, Ethligoda in Galle, in extent 2 roods and 25.40

aid 4 lots of the said land will be sold in terms of ion Ordinance, No. 10 of 1863.

Unawatuna, August 8, 1933.

hate

D. G. RATNAPALA, Auctioneer.

Auction Sale in D. C., Galle, No. 29,321.

H. E. de Silva, executor of the estate of Mudliyar OB, E. de Silva, deceased Plaintiff.

Vs

Benasinghe and another Defendants. we of commission in the above case, I shall sell auction at the spots commencing at 10.30 A.M. mber 9, 1933, the first and second lands at Magalle, and in the same day at the spots commencing at 4 P.M. the remaining 6 lands herein under-mentioned, to wit. :-

1. All that defined portion of land called Wellabodawatta alias Bodiyewatta together with the tiled, stonewalled bungalow and other buildings thereon, situated at Magalle facing the high road to Matara, extent about

2 roods. 2. All that defined portion of the land called Padau-

totawatta at Magalle, extent about 2 roods, 3. All that defined 1 portion of Dimbulpekumbura, extent. 3 roods and 11.61 perches, at Haragampita near Wakwella Resthouse.

All those four contiguous fields called Radagodella, 2 pelas-in extent, Kanuwabodakumbura, 1 amuna, Divulpa kumbura, 10 pelas, and Mannehegeliadda, 9 kurunies forming one property at ditto.

5. All that field called Ketigalawagura at ditto, extent 2 roods and 30 perches.

6. All that field called Galagawaliadda at ditto, extent 3 roods and 14 perches

7. All that field called Wileliadda at ditto, extent 2 pelas.

All that field called Wellekumbura at ditto, extent 8. 7 pelas.

Galle, August 8, 1933.

J. A. JAYAWARDENE, Auctioneer:

Anction Sale.

200 pomp issued to me in D. C., Matara, the recovery of the amount decreed I shall solvey by public auction on Saturday, Septem-933, at 4. M., at the office of Mr. N. Karunaratna, roctor, Matara, the following properties, to wit :-

(1) The soil and trees of Dehigahawatta alias Nawinnehena, situate at Weliwe in Morawaka, together with the tiled house of 13 cubits thereon ; in extent about 9 acres.

(2) The soil and trees of the divided and separated (4) the son and trees of the divided and separated portion marked lot G of the land called Senanayakageidama *alias* Heenpitakandegoda, situate at Weliwe in Morawaka; in extent 6 acres 2 roods 31–25 perches.

Matara, August 8, 1933.

D. P. JAYAWARDENE, Commissioner.

Auctioneer.

Auction Sale.

UNDER mortgage decree in D. C., Matara, case No. 6,315, I shall sell by public auction on August 26, 1933, at 10 A.M., at the pot :--All that defined $\frac{1}{8}$ portion of Rilapaluwatta, at situated at Galbokka in Weligam korale of Matara District containing in extent about 2 roods with the entirety of stone built 15 cubit tiled house.

For further particulars please apply to A. M. Buhari, Esq., Proctor, Supreme Court.

A. M. JORDIS. Pamburana, Matara, July 29, 1933.

Ø0. Auction Sale.

Auction Sale. ONDER mortgage decree entered in D. C., Ratnapura, case No. 5, 36, in fayour of the plaintiff, K. A. de Silva of 72 Main street, Ratnapura, against the defendant; M. A. F. Kupratne, Muliantiram of Weralupe in Ratnapura, and syntitue of the order to soll issued to me therein, I shall sell by public addition on Saluder, September 2, 1933, at 3 P.M. at the spot the following property and premises for the recovery of Rs. 1,599 5, with interest on Rs. 1,470 at the rat of 12 per cent per annum from September 17, 1932, till December 19, 1932, and thereafter at the rate of 9 per cent. per annum on the aggregate amount till bayment in cent. per annum on the aggregate amount till payment in full, and costs Rs. 87 07, viz. :-

An undivided 1 share of all that the land called Udahaambagahaowita, together with the entirety of the calicut tiled upstair house bearing assessment No. 15, built by the defendant standing thereon, situated at Warakatota road in the town of Ratnapura; bounded on the north by Siyambalagahawatta and Agoappugewatta, east by road, south by Pahala-ambagahaowita, and on the west by land belonging to Baddege Ban Naide ; and containing in extent about 2 acres (subject to the primary mortgage thereof bearing No. 16,646 dated August 21, 1930, attested by D. P. S. Rajapaksa, Notary Public), and registered in A 193/106. A 193/106.

Further particulars from Winfield Jayawardena, Esq., Proctor, Supreme Count, Raenapura, or from me-

M. T. C. GUNARATNE, Auctioneer and Broker. 19A, Hospital idad Ratnapura, August 3, 1933.

Auction Sale under Mortgage Decree.

A Valuable Rubber Land near Arnayake.

UNDER and by virtue of the commission issued to me in D. C., Kepula, case No. 9,949, for the recovery of the sum y of Rs. 9,447 74, together with legal interest on Rs. 9,170 from January 24,1922, till payment in full, I shall sell by public austion the under mentioned properties on Friday, represented in 1, 1973 geometric at 3 P.M., at the spot,

All the landscallen Lunuhunugalawatta comprising of the additional solution that the provide the second solution of the soluti defined and depicted in plan No. 1,691 dated October, 1919, and made by E. Ebert, Surveyor, in extent 10 acres 3 roods and 15 perches, Puhulagamagearamba alias Gala-bodayagewatta, Nugehena alias Galadodayagehena, Marawehena alias Deniyamulahena, Galgodehena alias Gallenamulahena, Kalu Ukkuweheressa, Nayalagehena, Kiripalkadahena, and Balagallehena alias Puhukosgaha-mulahena ali adioning one another and forming one mulahena, all adjoining one another and forming one property of 4 amunams paddy sowing, with all the plantations thereon, Dikhena, Meegahamulahena, Rangawa-tennehena forming one property of 5 pelas paddy sowing, Balagodehena in extent 1 acre 1 rood and 37 perches-

An undivided extent of 2 lahas paddy sowing out of those allotments of lands called Gonkarayagehena, Marawehena, Metihakkahena, and Kiripalkadahena forming one property of 2 amunans paddy sowing. An undivided $\frac{1}{2}$ shares of the lands called Gala-ahabada-aramba and hena forming one property of 1 amunam paddy sowing extent. An undivided 4 share of the lands called Borahuwehena and Weellehena forming one property of 5 pelas paddy sowing. An undivided $\frac{1}{3}$ share of the land called Haladeiyawalahena, Meegahamulahena, and Dikhena forming one property of 10 amunams paddy sowing, all those lands are situated at Elangipitiya in Tunpalata pattu of Paranakuru korale, Kegalla District.

The above described several allotments of lands 1. adjoining one another and now form one property, contain-ing in extent about 80 acres; and is bounded on the north by Haladeiyawala-ela, ela of Walpelehena and Nayalagedikhena, east by Aranayake rubber estate, ima of Puwak-gahamadehena, ima of Telambugahahena and Puwak-gahamade-ela, south by Niyangamalahena, stone fence of Maligatennehena, and the big rock, and west by Dodangas-tennehena-ela, stone fence of Harankahatennehenawatta, ditch, and ima of Endarugollehena; and situated at Elangipitiya aforesaid.

2. All that field called Pallewelapura defined and depicted in plan No. 169 made by K. B. Nugapitiya, Licensed Surveyor, in extent 2 roods situated at Debatgama in aforesaid pattu. 3. All that field called Pallewalipurana *alias* Pallewela-

owita defined and depicted in plan No. 427 made by K. K. Nugapitiya, Licensed Surveyor, in extent 28 perches or 8 lahas paddy sowing, situated at Debatgama Pallebage in aforesaid pattu.

Kegalla, August 2, 1933.

D. S. WICKRAMASINGHE, Licensed Auctioneer.

Application for Enrolment as a Proctor. Q.

I, Bohaned Heinten, Jamaldeen Samsudeen of "Crescent. View" Balula, presently of 240, Dam street, Hultsdorp, its pereby give notice that six weeks hence, I shall apply to the Hon. the Chief Justice and other Justices of the Surreme Court of the Island of Ceylon to be admitted and molled as a Proctor of the said court.

August 4, 1933. M. H. J. SAMSUDEEN.

Messation of Partnership. NOTICE is hereby given that the partnership subsisting between maland MA Enlen Abeyewardene of Hill street, Colombo and Mr. Dob Bernard Perera Abeyewardene also of Hill breet, Gelombo h the business hitherto carried on under the name, style, and firm of D. S. P. Abeyewardene & Co., tagend as from Mrch 1, 1933. Under the terms of the dissolution, Mrs. Ellen Abeye-wardene and Mr. Dob Bernard Perera Abeyewardene have under taken to be bable and responsible for all the debts and obligations of the firm in consideration of my not claim-ing any share of the profits thereof.

ing any share of the profits thereof. I do not hold myself responsible for any obligations or

liabilities of the business carried on under the said name of D. S. P. Abeyewardene & Co., whether incurred before or after March 1, 1933.

1.14 Colombo, August 3, 1933.

T. G. C. PERERA.

8 APPLICATION FOR FOREIGN LIQUOR LICENCES, &c.,

I hereby the hotfit that I have on August 5, 1933, applied to the Government Arent Western Province, Colombo, for a renewal of information for the flavour of my ather, the law Mr. D. A. de Silva, in my name as shown in the schedule koreto annexed, for the licensing period ending September 30, 1934, in compliance with Excise Notification N6, 200 dated September 18, 1930 :----Schedular

Scheduler

Name and address of applicant: D: Vincent de Silva, Saila Giri, Pamankada, Wolkwatta. Description of licence applied for: To sell foreign liquor by retail (not to be consumed on the premises). State whether application is for renewal of existing licence or licence of the premise of the premises of the

or licences or for a new licence or licences : For a new licence in place of the existing one.

Schedule of premises to be licensed: 114, Galle road, Wellawatta.

D. VINCENT DE SILVA,

I hereby give notice that I have on July 31, 1933, applied

Schedule.

Name and address of applicant: S. K. Charles. Description of licence applied for : Beer and porter. State whether application is for renewal of existing licence or licences or for a new licence or licences : Renewal Situation of premises to be licensed : , Ambewela bazaar.

S. K. CHARLES.

I hereby give notice that I have on August 1, 1933, applied

Name an address of app Managing Goppetor, Maysl Description of licence a Nuwara Eliya, hotel licence, of applicant : George F. Fernand, metor, Maysland Hotel, Nuwara Eliya. of licence applied for Maysland Hotel,

State whether application is for renewal of existing licence or licences or for a new licence : Renewalof existing licence.

Situation of premises to be licensed: North and east Hadden Hill road, south and west Maysland annexe road.

GEORGE F. FERNANDO.

I hereby give notice that I have on June 10, 1933, applied to the Government Agent, Southern Province, Galle, for the licence shown in the scherhole hereto annexed, for the licensing period ending September 30, 1934, in compliance with Excise Notification No. 200 of September 18, 1930 :----

Schedule.

Name and uddress of applicant : D. S. Abeyesunders The Central Dispensary, Kaluwella, Galle. Description of licence applied for : The sale of medicated

wines.

State whether application is for renewal of existing licence or licences or for a new licence or licences : Renewal of existing licence.

Situation of premises to be licensed : 50, Kaluwella, Galle.

D. S. ABEYESUNDARA.

MISCELLANEOUS DEPARTMENTAL NOTICES.

J/Karanavai South Vetharanyeshwara T, M. S.

NOTICE is hereby given that the above school situated in Vadamaradchi in the Jaffna District of the Northern Province, under the management of Mr. T. Kailasanatha Desikar has been registered as a grant in aid school with effect from July, 1932.

Education Office, L. McD. ROBISON, Colombo, August 10, 1933. Acting Director of Education.

Change of Management.

NOTICE is hereby given that Rev. L. J. Gaster has been appointed Manager of the schools mentioned below with effect from August 15, 1933, in place of Rev. A. M. Walmsley :-

(1) Kegalla C. M. S. Sinhalese Mixed School, (2) Deewala C. M. S. Sinhalese Mixed School, (3) Jakaduwa C. M. S. C. M. S. Sinhalese Mixed School, (3) Jakaduwa C. M. S. Sinhalese Mixed School, (4) Meetanwala C. M. S. Sinhalese Mixed School, (5) Nabirithawewa C. M. S. Sinhalese Mixed School, (6) Amunugama C. M. S. Sinhalese Mixed School, (7) Munamale C. M. S. Sinhalese Mixed School, (8) Nara-mana C. M. S. Sinhalese Mixed School, (9) Talampitiya C. M. S. Sinhalese Mixed School, (9) Talampitiya C. M. S. Sinhalese Mixed School, (10) Hewaftiwela C. M. S. Sinhalese Mixed School, (10) Hewaftiwela C. M. S. Sinhalese Mixed School, (11) Aragoda C. M. S. Sinhalese Mixed School, (12) Kudagama C. M. S. Sinhalese Mixed School. School.

Education Office, Colombo, August 8, 1933. Acting Director of Education.

L. McD. ROBISON,

SJ

ು

(14) Langdale Estate School, (15) Laxapana Estate School, (16) Lippakelle Estate School, (17) Lynford Estate School, (18) Mayfield Estate School, (19) Middleton Estate School, (20) Mount Vernon Estate School, (21) Nahaketiya Estate School, (22) Pittenween Estate School, (23) Pooprassie Giroup Estate School, (24) Ragalla Estate School, (25) Sandringham Estate School, (26) St. John Del Rey Estate School, (27) St. Margarets Estate School, (28) Summerville Estate School, (29) Tälankande Estate School, (30) Tillicoutry Estate School, (31) Tillyrie Estate School, (32) Wattegodde Estate School, (33) Wellington Estate School, (34) West Holyrood Estate School, (37) Chalmers Estate School. (14) Langdale Estate School, (15) Laxapana Estate School, Change of Management. NOTICE is hereby given that Rev. S. F. Pearce has been appointed Manager of the schools mentioned below in place of Rev. S. J. de S. Weersinghe. Schools referred to: Mt/Elwela (Baptist) lixed School, Mt/Hulangomuwa (Baptist) Sinhalese Mixed School, Mt/Hulangomuwa Sinhalese Mixed School. Education Office L. McD. Robison. Acting Director of Education. Colombo, August 8, 1933. Estate School. Change of Management. L. MCD. ROBISON, Education Office, Acting Director of Education. NOTICE is hereby given that Rev. S. M. Thomas has Colombo, August 8, 1933. been appointed Manager of the following schools of the Tamil Cooly Mission with effect from August 15, 1933, in place of Rev. A. M. Walmsley :--Change of Management.

(1) Ardallie-Mornington Estate School, (2) Balmoral Estate School, (3) Bunyan Estate School, (4) Carolina No. 1 Estate School, (5) Clydesdale Estate School, (6) Craigie Lea Estate School, (3) Crydestate Estate School, (6) Charle Lean-Estate School, (7) East Holyrood Estate School, (8) Edin-burgh Estate School, (9) Fairfield Estate School, (10) Forres Estate School, (11) Gouravilla Estate School, (12) Great Western Estate School, (13) Kotagala Estate School, NOTICE is hereby given that Mr. S. Ganapathy Pillay has been appointed Manager of the school mentioned below in place of Mr. K. Suppramaniam.

School referred to: J/Karativu Tamil Mixed School (Pri.)

L. McD. Robison, Education Office Acting Director of Education. Colombo, August 4, 1933.

Local Managers of Buddhist Theosophical Society Schools.

NOTICE is hereby given that the following have been appointed Local Managers of the Buddhist Theosophical Society Schools mentioned below :-

School.	Local Manager.	Address.	
CH/Kadupitimadampe V. M. S. MR/Weragampita V. M. S. C/Kossinna V. G. S. K/Katugastota, V. G. S. C/Udahamulla V. M. S.	 Rev. W. Dhammapala Mr. J. P. Wickrémasinghe Mr. Y. A. Don Jan Peiris Jayasinghe Mr. P. B. Ranaraja Mr. P. D. R. Perera	 Thinapiti Vihare, Madampe Weragampita, Matara Kossinna, Ganemulla Katugastota Udahamulla, Nugegoda	
Education Office, Colombo, August 4, 1933.		L. McD. ROBISON Acting Director of Educ	, ation.

Sale of Goods.

* NOTICE is hereby given that the under-noted packages which have been lying at B 1 and B 2 warehouses, and Transhipment warehouses beyond the time allowed by law, will be sold by public auction on Tuesday, September 12. 1933, at 1 P.M., unless previously cleared. All goods sold but not cleared within three days after approval of the sale will become liable to the payment of rent and dues at the rates prescribed in the Customs Tariff :

	B 1 WAREHOUSE.	A.
Entry No. and Date. Vessel.	Marks.	Number and Description.
439 of March 6, 1933 ss. Strathnaver	M R H B 2 WAREHOUSE.	l case cinema films
543 of May 7, 1931 ss. Unicoi	JAINUDEEN BROS in a re A C M A around	ectangle and 5 cases shoe polish
1741 of May 26, 1931 ss. Neidenfels TRANS 20 cases brandy ex ss. Mahsud of Nov 12 cases brandy ex ss. Malancha of No 23 cases brandy ex ss. Anchoria of De 5 cases gin ex ss. Mangalore of Decem	GFH HHPMENT WAREHOUSE T 1 AND T 2. ember 15, 1932. ovember 30, 1931. scember 10, 1931.	
H. M. Customs, Colombo, August 7, 1933.		M. M. ANTHONISZ, for Principal Collector.

Munneswaram Festival, 1933.

Between August 9 and September 4, 1933, no motor 1. or other vehicle will be allowed to halt anywhere on the

Chilaw-Hettipola road between the 1st and 11 milepost. 2. Motor cars and other vehicles of those attending the festival from the direction of Chilaw will be parked in Chekkuwatta and in the opposite land Nugagahawatta, at the 1st milepost. Those arriving from the direction of Hettipola will be stopped at the $1\frac{1}{2}$ milepost, and parked by the side of the road so as not to cause any obstruction to other traffic.

3. All traffic will be stopped during the progress of the procession from 9 P.M.-12 midnight and 4 A.M.-8 A.M. from August 14-August 30, and from 3 P.M.-8 P.M. from August 31-September 4, 1933. When the procession gets on to the Chilaw-Hettipola road, any vehicles wanting to proceed. towards Hettipola will be sent along the circular road beginning from the banyan tree and going round Munneswaram temple.

Between August 21 and September 4, all motor vehicles shall travel at a speed not exceeding 12 miles per hour on the Chilaw-Hettipola road between the Puttalam-Chilaw road junction and the 1st milepost, and at a speed not exceeding 5 miles per hour between the 1st and 11 milepost.

A. S. PHILIPS

Assistant Superintendent of Police, Chilaw.

Vacancies for Jailers in the Prisons Department. APPLICATIONS are invited for two posts in the rank of Jailer, Class II., in the Prisons Department, to fill vacancies occurring in September and November, 1933, respectively.

Applicants must be Ceylonese natural born British subjects permanently domiciled in Ceylon under 35 years of age, of good health and physique with a sound knowledge of Sinhalese and Tamil, and must have passed the Cambridge Junior or equivalent examination.

Salary Rs. 1,260 to Rs. 2,100 per annum by annual increments of Rs. 105, subject at present to a temporary levy of $7\frac{1}{2}$ per cent. allowances, free uniform, and boot allowance, and free quarters if available, or rent allowance in lieu in accordance with sanctioned scales. The posts are pensionable and the appointments will be made in the The posts first instance on one year's probation.

Applications accompanied by copies of educational qualifications and not less than three certificates of good character from persons acquainted personally with the candidate should reach the undersigned not later than August 25, 1933.

> C. C. SCHOKMAN, Acting Inspector-General of Prisons.

Prisons Office, Colombo, August 11, 1933.

Ceylon Government Railway.

THE Railway level crossing at 2 miles 11 chains, between Marajina and Kelaniya, will be closed to vehicular traffic from 10 P.M. or Saturday, August 26, to 6 A.M. on Sunday, August 27, and again from 10 P.M. on Saturday, September 2, to 6 A.M. on Sunday, September 3, to enable repairs to be carried out.

Colombo, August 4, 1933.

E. W. HEAD, General Manager.

Ceylon Government Railway.

THE Railway level crossing at 22 miles 11 chains, between Katunayaka and Negombo, will be closed to vehicular traffic from 10.30 P.M. on Saturday, August 26, to 12.80 P.M. on Sunday, August 27, 1933, to enable repairs to be carried out.

Colombo, August 5, 1933.

E. W. HEAD, General Manager.

Closing of the Civil Medical Stores for Annual. Verification and Stock-taking.

THE Civil Medical Stores will be closed, so far as the issue of drugs, &c., is concerned, from September 1 to September 30, 1933 (both days inclusive), for the purpose of the Annual Verification and Stock-taking.

Heads of Departments, Medical Officers, and Estate Superintendents are requested to note that no requisitions for drugs, &c., except such urgent items as Sera and Quinine will be entertained during this period.

R. BRIERCLIFFE, Director of Medical and Sanitary Services. Colombo, August 5, 1933.

Auction Sale of Timber, Jaffna Depot.

THE under-mentioned Government timber lying at the Jaffna Depôt will be sold by public auction on the spot by the Divisional Forest Officer, Northern Division, Jaffna, on Thursday, August 24, 1933, at 9.30 A.M.:--

	• •				
. Lot 1		· ·	50 Palu logs	÷ .	~

ot.	2	 ۰.	10	Satin	logs

Lot 3 62 Rejected posts

Further particulars and conditions regarding the sale

may be obtained at the Office of the Divisional Forest Officer, Northern Division, Jaffna.

J. D. SARGENT,

Conservator of Forests.

Office of the Conservator of Forests,

P. O. Box 500, Colombo, August 7, 1933.

Rabies.

NOTICE is hereby given that as rabies exists in the rural area of the Ratnapura District, the whole district outside the Ratnapura Urban District Council area is hereby proclaimed from this day under Ordinance No. 6 of 1929.

2. Any dog found in any public place or road or any place other than a private building, compound, or garden within the said district, and not being tied or led, shall be 2. liable to be destroyed forthwith.

The Kachcheri, Ratnapura, August 1, 1933.

N. J. LUDDINGTON, Government Agent.

Interruption to Traffic on Main Roads.

PROVINCE OF SABARAGAMUWA.

Ratnapura District.

IT is hereby notified that owing to reconstruction of culvert No. 67/13 on 67th mile, Kendangamuwa-Pelmadulla road, the gross weight of vehicles over the culvert and temporary bridge will be restricted to 3 tons from August 7, 1933, until further notice.

Public Works Office, T. H. LEADER, Colombo, August 3, 1933. for Director of Public Works. Public Works Office

Destruction of Dangerous Elephant.

IN terms of section 7A of the Game Protection Ordinance No. 1 of 1909, the Assistant Government Agent, Mullaittivu, is prepared to issue licences, free of stamp duty for the destruction of a dangerous elephant. It generally roams about between Karupaddamurrippu and Mankulam, within a radius of 3 miles from Mankulam Resthouse. The footprints of the animal measure as follows:

Front leg 1 foot 4 inches long by 1 foot 6 inches broad. Hind leg 1 foot 7 inches long by 1 foot 1 inch broad.

Further information can be had from the Police Vidhan of Olumadu.

The Kachcheri, G. DE SOYZA, Mullaittivu, August 3, 1933. Assistant Government Agent

LOCAL GOVERNMENT NOTICES.

"The Cemeteries and Burials Ordinance, 1899."

REGULATIONS made by the Sanitary Board of the Hambantota District, being the proper Authority in that behalf, in pursuance of the powers conferred by sections 18 and 23 of "The Cemeteries and Burials Ordinance, 1899," in respect of the general cemeteries at Tangalla and Hambantota and the Christian cemetery, Hambantota

Sanitary Board Office F. LEACH. Hambantota, August 2, 1933. Chairman.

REGULATIONS.

1. All applications for graves shall be made to the cemetery-keeper at least six hours before the time fixed for the burial.

2. The cemetery keeper shall at all times keep order in the cemetery and all lawful direction given by him in that behalf shall be obeyed by every person entering the cemeterv.

3. No grave shall be less than four feet in depth or at a distance of less than four feet from any other grave.

No grave shall be reopened within a year, and no vault within six months, from the date of the last interment therein, except upon the order of a court of competent jurisdiction.

5. (1) No dead body shall be buried or cremated in the cemetery without the permission of the cemetery-keeper. (2) Such permission shall not be granted till all fees due have been paid.

The following fees shall be paid in advance :---6.

- (a) For the purchase of space for a grave : Re. 1 per sq. ft. (surface).
- (b) For the purchase of space for a vault : Re. 1.25 per sq. ft.
- Fees for cremation : Rs. 5.
- (d) Fees for digging a grave : Rs. 2 for an adult and Re. 1 for a child under 12 years of age.

7. Paupers dying in the Government Civil Hospital shall be buried free of charge all necessary work being done by the Hospital contractor or servants under the direction of the cemetery-keeper.

8. On the production of a certificate from a Christian Minister or the Mudaliyar of the Pattu or a Justice of the Peace, that the relatives and friends of any deceased person of the dead body, the keeper of the cometery shall cause a grave to be dug and the body to be buried therein free of charge.

9. Any site not purchased for exclusive use within one year from the date of the burial, shall be regarded as avail able for further burials at the discretion of the cemeterykeeper.

10. Cremations shall take place only on such sites as may be indicated by the cemetery-keeper; and the ashes, unless removed within six days of cremation, shall be disposed of by the cemetery-keeper.

11. The cemetery shall be open daily to the public from 6 A.M. till sunset.

12. Should it be necessary for the purpose of preventing the disturbance of one funeral party by another, the cemetery-keeper may require that one burial service shall be concluded before another is commenced.

13. The regulations published in Government Gazette No. 5,590 of December 9, 1898, and regulations published in Government Gazette No. 6,429 of March 10, 1911, are hereby cancelled.

[Continued on page 1260.]

1251

 \mathcal{X}

NOTICES. MUNICIPAL COUNCIL

THE COLOMBO MUNICIPAL COUNCIL.

General Meeting.

Wednesday, July 5, 1933, at 3 p.m.

The Council met this day at 3 P.M., pursuant to notice, dated June 28, 1933.
Present --Mr. W. L. Murphy, B.A., C.C.S., Chairman; Mr. N. H. M. Abdul Cader; Dr. E. V. Ratnam; Mr. C. H.
Z. Fernando; Dr. E. A. Coorey; Mr. N. R. Blande; Mr. M. L. M. Reyal; Dr. S. Muttiah; Mr. T. C. Dyball; Mr. F.
Dadabhoy, J.P.; Mr. A. E. Goonesinha, M.S.C.; Mr. Aelian W. Pereira; Mr. A. R. A. Razik; Dr. S. T. Gunasekera;
Mr. G. K. Thornhill; Mr. T. W. Hockly; Mr. W. J. Price; and Mr. T. A. Owles.

The Minutes of the General Meeting of June 14, 1933, having been previously printed and copies thereof having

 The Minutes of the General Meeting of June 14, 1955, having been previously printed and copies thereof having been sent to each Member of Council, were taken as read. It was resolved, on the motion of the Chairman, that the Minutes of the General Meeting of June 14, 1933, be confirmed subject to the substitution of the words "Gazette No. 7,979 of April 28, 1933" for the words "Gazette No. 7,958 of December 16, 1932" occurring in item No. 13 of the extracts from the Minutes of the Standing Committee on Sanitation and Markets of May 29, 1933, and item No. 16 of the extracts from the Minutes of the Standing Committee on Municipal Works and Finance (meeting together) of May 31, 1933, on pages 119 and 200 respectively, as the wrong Gazette Number was inducated by the substitute of the substitute of the Standing Committee on Municipal Works and Finance (meeting together) of May 31, 1933, on pages 119 and 200 respectively, as the wrong Gazette Number was inducated by output of the substitute of the substitute of the Standing Committee on Sanitation and Markets of May 29, 1933, and item No. 16 of the extracts from the Minutes of the Standing Committee on Municipal Works and Finance (meeting together) of May 31, 1933, on pages 119 and 200 respectively, as the wrong Gazette Number was inducated by output of the substitute of the Standing Committee Standing Commit Standing Co was inadvertently quoted.

2. Pursuant to notice, the Chairman moved-That the Council should resolve itself into a Committee of the whole Council to consider the following extracts from the proceedings of the Committees annexed to the agenda. Dr. E. V. Ratnam seconded.-Carried.

Council in Committee

The following Extract from the Minutes of the Relief of Distress Committee of June 17, 1933, was considered.

(2) To consider :--(a) Letter No. P. 9/M. 33, dated June 5, 1933, from the Hon. the Minister for Labour, Industrd

Resolution of Council in Committee.

It was resolved that the matter be considered in connection with the recommendation of the Four Standing Committees (meeting together) of June 28, 1933.

The following Extracts from the Minutes of the Standing Committee on Sanitation and Markets of June 19, 1933, were considered.

WATERWORKS DEPARTMENT.

(2) To re-consider :---(1) The representations received in response to the notification in the Press regarding the recommendation of the following new scale of charges for water supplied for petty trade purposes and the withdrawal of the concession of a free supply of water allowed to registered dairies. (2) The reports of the Waterworks Engineer and the Acting Municipal Treasurer. (3) The report of the Medical Officer of Health regarding the quantity of water required per head of cattle per day.

Becommendation referred to.—(a) That the following scale of charges be substituted for water supplied for petty trade purposes in place of that sanctioned by Council on March 4, 1925:—For estimated quantity of water used in a month : 2,000 gallons, Re. 1; 3,000 gallons, Rs. 2; 4,000 gallons, Rs. 3; 5,000 gallons, Rs. 4; 6,000 gallons, Rs. 5; 7,000 gallons, Rs. 6; provided that in the case of eating-houses, restaurants, private laundries, and cattle galas, double the quantity of water shall be allowed. If the consumption exceeds 7,000 gallons a month (in the case of eating-houses, restaurants, private laundries, and cattle galas, double the quantity of water shall be allowed. private laundries, and cattle galas 14,000 gallons a month) the service to the premises shall be metered and charges levied private laundries, and cattle galas 14,000 gallons a month) the service to the premises shall be metered and charges levied at the rates specified in Regulation 32A. (b) That registered dairies be not in future exempt from the operation of section 1 of Regulation No. 30 under Ordinance No. 18 of 1907. Registered No. 761.—Recommended (a) and (b) above, subject to the addition of the following words at the end of (b) "but that they be charged at the usual rate of 80 cents per thousand gallons for all water used in excess of a free allowance calculated at 75 gallons per diem for each head of cattle which the dairy is licensed to keep," and that the new scale of charges be put into operation as from October 1, 1933. Also recommended that Council permit the installing of wells, provided they are of the Abyssinian type and that they are in every second provided by the Medicel Officer of Health every case approved by the Medical Officer of Health.

Resolution of Council in Committee.

It was resolved that the matter be considered in connection with the recommendation of the Standing Committee on Law and General Subjects of June 24, 1933.

(3) To consider :--(a) The petition, presented by Mr. A. E. Goonesinha, M.M.C., in Council on April 5, 1933, from the licensed eating house keepers of Maradana Ward regarding the notices served by the Waterworks Engineer requesting them to take steps within seven days of receipt of the notices to have meters fixed to their respective premises. (b) The following motion of M_{1} . A. E. Goonesinha, M.M.C., in Council on June 14, 1933 :—" That in view of the prevailing depression, the notices served on eating-house keepers to fix water meters, be withdrawn and the question be deferred, as the sion, the notices served on eating-noise keepers to in water meters, be withdrawn and the question be deterred, as the fixing of such meter is calculated to be an extra burden on eating-house keepers "... Registered No. 659...-Recommended that the petitioners in question remain under petty trade charge until September 30, 1933, or such date as the recom-mendation of item No. 2 above comes into operation and that if their consumption in each case is then found to be in excess of 14,000 gallons a month, the fixing of meters be imposed and charges levied as provided for in the Ordinance.

Resolution of Council in Committee.

It was resolved that the matter be considered in connection with the recommendation of the Standing Committee on Law and General Subjects of June 24, 1933.

MUNICIPAL ENGINEER'S DEPARTMENT.

(7) To consider :--(a) A petition, presented by Mr. M. L. M. Reyal, M.M.C., in Council on May 17, 1933, from Mr. M. K. Seiyadu Mohamadu, praying that he be granted a licence to resume work at Metal Quarry at No. 342/353, Alutmawatte. (b) A report thereon of the Municipal Engineer. Registered No. 843.—Recommended that the previous decision be adhered to, viz., that the licence be refused.

The following Extracts from the Minutes of the Standing Committees on Municipal Works and Finance (meeting together) of June 21, 1933, were considered.

MUNICIPAL ENGINEER'S DEPARTMENT.

(2) To consider :---(a) A petition, presented by Mr. M. L. M. Reyal, M.M.C., in Council on May 17, 1933, from Mr. M. K. Seiyadu Mohamadu, praying that he be granted a licence to resume work at Metal Quarry at No. 342/353, Alutmawatte. (b) A report thereon of the Municipal Engineer. Registered No. 843.--Recommended that the previou decision be adhered to, viz., that the licence be refused.

(6) To consider :---(a) The quotations received, locally as well as through the Council's Agents, for the supply of tools, &c., for 1933. (b) The recommendation of the Municipal Engineer (supported by the Acting Municipal Treasurer) that the quotations be accepted as follows :---(1) Group A from Messrs. Hunter & Co., at £14. 5s. C.I.F. (2) Group B

from Messrs. Beechwood, Ltd., at £7. 2s. 9d. F.O.B. (3) Group C from the National Galvanizers, Ltd., at £14. 14s. F.O.B. (4) Group D from Messrs. Duncan Wallet & Co., Ltd., at £34. 6d. F.O.B. (5) Group E from Messrs. Follows & Bate, Ltd., at £6. 14s. 8d. F.O.B. (6) Group F from Messrs. Ceylon Hardware Stores at Rs. 110.40. (7) Group G from Messrs. A. & F. Parkes & Co., Ltd., at £4. 7s. 1d. F.O.B.

-In Group C, although the quotations of Messrs. Hoare & Co., and The Ceylon Hardware Stores are shown in the schedule as lower, the samples were inspected by the Mechanical Engineer and found to be lighter than those quoted for by The National Galvanizers, Ltd. Quotations were called for, for heavy type, the acceptance of the National Galvanizers' quotation is therefore recommended. With the exception of quotations for Group C the lowest has been recommended in every case. Registered No. 987.—Recommended.

MUNICIPAL ASSESSOR'S DEPARTMENT.

(10) To consider :—(a) An application from Mr. S. Kumarasingham for confirmation in his appointment as 2nd Assistant Assessor. (b) A memorandum thereon of the Municipal Assessor. Registered No. 968.—Recommended that the period of probation be extended by one year, *i.e.*, up to December 31, 1934.

MUNICIPAL TREASURER'S DEPARTMENT.

(11) To consider an application from the Acting Municipal Treasurer for supplemental provision of Rs. 1,678.95 being the difference between the book values of Rs. 1,904.51 and the amount of Rs. 225.56 realized at the disposal of unserviceable and obsolete materials mentioned in his application and which had been condemned for disposal by a Board of Engineers. Registered No. 1,021.-Recommended.

(12) To consider an application from the Acting Municipal Treasurer for supplemental provision of Rs. 5,183.42 being the difference between the book value of Rs. 5,246.42 and the amount of Rs. 63 realized at the disposal of some old castings, valves, valve connections, &c., which had been condemned by a Board of Engineers. Registered No. 566. -Recommended.

(13) To consider an application from the Acting Municipal Treasurer for supplemental provision of Rs. 1,262.71, being the difference between the book value of Rs. 1,271.21 and the amount of Rs. 8.50 realized at the sale of condemned machinery parts, &c. Registered No. 935.—Recommended.

The following item, which was approved of in circulation, is submitted for sanction :-

(15) To recommend the purchase by the Waterworks Engineer of a supply of lead wire for jointing the Wellampitiya 30 inch main at a cost of £180 from Messrs. Stewarts & Lloyds on thier last quotation. Funds are available under the estimate for the work. Registered No. 1,059.

The following Extracts from the Minutes of the Standing Committee on Finance of June 21, 1933, were considered.

WATERWORKS DEPARTMENT.

(2) To consider :---(1) The representations received in response to the notification in the Press regarding the the Acting Municipal Treasurer. (3) The report of the Medical Officer of Health regarding the quantity of water required per head of cattle per day.

per head of cattle per day. Recommendation referred to.—(a) That the following scale of charges be substituted for water supplied for petty trade purposes in place of that sanctioned by Council on March 4, 1925 :—For estimated quantity of water used in a month : 2,000 gallons, Re. 1; 3,000 gallons, Rs. 2; 4,000 gallons, Rs. 3; 5,000 gallons, Rs. 4; 6,000 gallons, Rs. 5; 7,000 gallons, Rs. 6; provided that in the case of eating-houses, restaurants, private laundries, and cattle galas, double the quantity of water shall be allowed. If the consumption exceeds 7,000 gallons a month (in the case of eating-houses, restaurants, private laundries, and cattle galas 14,000 gallons a month) the service to the premises shall be metered and charges levied at the rates specified in Regulation 32A. (b) That registered dairies be not in future exempt from the operation of section 1 of Regulation No. 30 under Ordinance No. 18 of 1907.—Recommended (a) and (b) above, subject to the addition of the following words at the end of (b) "but that they be charged at the usual rate of 80 cents per thousand gallons for all water used in excess of a free allowance calculated at 75 gallons per diem for each head of cattle which the dairy is licensed to keep " and that the new scale of charges be put into operation as from October 1, 1933. Also recommended that Council permit the installing of wells, provided they are of the Abyssinian type and that they are in every case approved by the Medical Officer of Health.. Resolution of Council in Committee.

Resolution of Council in Committee.

It was resolved that the matter be considered in connection with the recommendation of the Standing Committee (3) To consider :---(a) The petition presented by Mr. A. E. Goonesinha, M.M.C., in Council on April 5, 1933, from

the licensed eating-house keepers of Maradana Ward regarding the notices served by the Waterworks Engineer requesting them to take steps within seven days of receipt of the notices to have meters fixed to their respective premises. (b) The following motion of Mr. A. E. Goonesinha, M.M.C., in Council of June 14, 1933 :-- That in view of the prevailing depression, notices served on eating-house keepers to fix water meters be withdrawn and the question be deferred, as the fixing of such meters is calculated to be an extra burden on eating-house keepers. Registered No. 659.—Recommended that the petitioners in question remain under petty trade charge until September 30, 1933, or such date as the recommendation of item No. 2 above comes into operation and that if their consumption in each case is then found to be in excess of 14,000 gallons a month the fixing of meters be imposed and charges levied as provided for in the Waterworks Ordinance No. 18 of 1907. Where meters have, however, already been fixed by the Waterworks Engineer for the purpose of testing consumption, it is recommended that no charge for fixing be recovered.

Resolution of Council in Committee.

It was resolved that the matter be considered in connection with the recommendation of the Standing Committee on Law and General Subjects of June 24, 1933.

MUNICIPAL ASSESSOR'S DEPARTMENT.

(4) To consider a memorandum of the Municipal Assessor, dated June 14, 1933, regarding revision of assessment. Registered No. 1,015.—Recommended that the suggestion of the Municipal Assessor, in his memorandum of June 14, 1933, be approved.

CHARITY COMMISSIONER'S DEPARTMENT.

(8) To consider :---(a) An application from the Charity Commissioner (supported by the Acting Municipal Treasurer) for supplementary provision of Rs. 216 61 on Vote N. I. Salaries for reasons stated in his application. Registered No. 1004. -Recommended.

MUNICIPAL TREASURER'S DEPARTMENT.

A 6

Resolution of Council in Committee.

Dr. S. Muttiah moved that the matter be referred to the Four Standing Committees (meeting together) for consideration. Mr. A. E. Goonesinha seconded.-Carried.

Write off of Arrears of Rates.

(12) To consider a report of the Acting Municipal Treasurer recommending that arrears of rates amounting to Rs. 264.32 be written off (20 cases, all on grounds of poverty). Registered No. 1,016.—Recommended.

Pensions and Gratuities.

(13) To recommend, under Rule 21 of the Municipal Council Pension Rules, the grant of a gratuity of Rs. 289.64 to Perumal, B. T. 877 of the Municipal Engineer's Department, who is condemned by a medical board as unfit for further service. The gratuity is based on his service of 196 months and his average monthly pay of Rs. 26 60. Registered No. 946.-Recommended.

(14) To recommend, under Rulé 24 of the Municipal Council Pension Rules, the grant of a gratuity of Rs. 2,940, to the widow of late Mr. D. H. Rylands, Municipal Veterinary Surgeon. Registered No. 932.--Recommended.

The following item, which was approved of in circulation, is submitted for sanction :-

 (15) To consider :—(a) A memorandum of the Librarian, dated June 22, 1933, regarding the supply of books for
 (b) A memorandum thereon of the Acting Municipal Treasurer, dated June 27, 1933, stating that Council's sanction 1933. be obtained to purchase the books of non-fiction from Messrs. Gordon & Gotch, Ltd., as per their quotation of October 26, 1932, in schedule attached to papers. Registered No. 1,093.

The following Extracts from the Minutes of the Standing Committee on Law and General Subjects of June 24, 1933, were considered.

WATERWORKS DEPARTMENT

(2) To re-consider (1) the representations received in response to the notification in the Press regarding the recommendation of the following new scale of charges for water supplied for petty trade purposes and the withdrawal of the concession of a free supply of water allowed to registered dairies. (2) The reports of the Waterworks Engineer and the Acting Municipal Treasurer. (3) The report of the Medical Officer of Health regarding the quantity of water required per Acting Municipal Treasurer. head of cattle per day.

head of cattle per day. Recommendation referred to.—(a) That the following scale of charges be substituted for water supplied for petty trade purposes in place of that sanctioned by Council on March 4, 1925 :—For estimated quantity of water used in a month : 2,000 gallons, Re. 1; 3,000 gallons, Rs. 2; 4,000 gallons, Rs. 3; 5,000 gallons, Rs. 4; 6,000 gallons, Rs. 5; 7,000 gallons, Rs. 6; Provided that in the case of eating-houses, restaurants, private laundries, and cattle galas, double the quantity of water shall be allowed. If the consumption exceeds 7,000 gallons a month (in the case of eating-houses, restaurants, private laundries, and cattle galas 14,000 gallons a month) the service to the premises shall be metered and charges levied at the rates specified in Regulation 32A. (b) That registered dairies be not in future exempt from the operation of section 1 of Regulation No. 30 under Ordinance No. 18 of 1907.—Recommended (a) and (b) above, subject to the addition of the following words at the end of (b) " but that they be charged at the usual rate of 80 cents per thousand gallons for all water used in excess of a free allowance calculated at 75 gallons per diem for each head of cattle which the dairy is licensed to keep " and that the new scale of charges be put into operation as from October 1, 1933. Also recommended that Council permit the installing of wells, provided they are of the Abyssinian type and that they are in every case approved by the Medical Officer of Health. by the Medical Officer of Health.

(3) To consider :—(a) The petition presented by Mr. A. E. Goonesingha, M.M.C., in Council on April 5, 1933, from the licensed eating-house keepers of Maradana Ward regarding the notices served by the Waterworks Engineer requesting them to take steps within seven days of receipt of the notices to have meters fixed to their respective premises. requesting them to take steps within seven days of receipt of the notices to have meters fixed to their respective premises. (b) The following motion of Mr. A. E. Goonesinha, M.M.C., in Council on June 14, 1933 :--That in view of the prevailing depression, the notices served on eating-house keepers to fix water meters be withdrawn and the question be deferred, as the fixing of such meters is calculated to be an extra burden on eating-house keepers. Registered No. 659.--Recommended that the petitioners in question remain under petty trade charge until September 30, 1933, or such date as the recommendation of item No. 2 above comes into operation; that where meters have already been fixed by the Waterworks Engineer for the purpose of testing consumption, no charge for fixing be recovered; and that section 38 of Ordinance No. 18 of 1907 be amended to read as follows, the amendment is shown in italics :---

Section 38—The cost of fixing meters (other than meters fixed by the Waterworks Engineer for ascertaining the consumption of water used for petty trade purposes), including labour, materials (other than the meter), and supervision, shall be paid in advance by the owner or occupier of the premises to which the water service is laid.

MUNICIPAL TREASURER'S DEPARTMENT.

(4) To consider :---(a) Letter No. H. 127, dated May 23, 1933, from the Commissioner of Local Government stating (4) To consider (-6) because the problem of the of the publication in the *Gazette* of the financial statement and minutes under section 83 should be deleted. And requesting the views of the Council on those suggestions. (b) A report thereon of the Acting Municipal Treasurer. Registered No. 876.—Recommended (a) (1) and (2).

MUNICIPAL ENGINEER'S DEPARTMENT.

(6) To consider :—(a) Letter No. 357/3 B.K. of May 11, 1933, from the Controller of Finance and Supply requesting that the sum of Rs. 10,000 deposited with the Council in accordance with clause 7 of the conditions for laying Electric Mains in Colombo roads be withdrawn or reduced to a nominal sum of Rs. 500. (b) Reports thereon of the Municipal Engineer and the Acting Municipal Treasurer. Registered No. 1,007.—Recommended that the amount be reduced to Rs. 500, and that the following clause be substituted for clause 7 of the conditions in question :—

New Clause 7.—All earth which cannot be replaced in the trenches is to be removed promptly. Reinstate-ment of road surface will be done by the Council at Government's expense. Government will deposit with the Council a sum of Rs. 500 to cover the cost of such reinstatement. The actual cost will be debited to deposit on completion. On completion of the first reinstatement, the Director of Electrical Undertakings will notify the Municipal Engineer, who will arrange to take over the maintenance at the cost of the Director of Electrical Undertakings, pending final reinstatement, and will notify the Director of Electrical Undertakings accordingly. of Electrical Undertakings accordingly.

Resolution of Council in Committee.

The Chairman moved that the matter be referred to the Standing Committees on Municipal Works and Finance (meeting together) for consideration. Mr. A. E. Goonesingha seconded.—Carried.

The following Extracts from the Minutes of the Four Standing Committees (meeting together) of June 28, 1933, were considered.

MUNICIPAL ENGINEER'S DEPARTMENT.

(2) To consider :-- (a) Letter, No. P 9/M. 33, dated June 5, 1933, from the Hon. the Minister for Labour, Industry (2) to consider :---(a) Letter, No. r 9/M. 33, dated sume 3, 1933, from the fion, the Minister for Labour, industry, and Commerce regarding Unemployment Relief Works. (b) A memorandum thereon of the Chairman. Registered No. 1,038.--Recommended that the Council should agree to increase from Rs. 100,000 to Rs. 150,000 the maximum contribution payable from Municipal Funds to the Government's Scheme for raising the flood embankments, if it is undertaken as a relief work at the present juncture and provided that a further scheme, to which the Municipality is prepared

to contribute its share, is undertaken by Government simultaneously, so as to afford, together with the Flood Scheme, employment to not less than 1,800 persons daily for a period of at least 9 months from October 1, 1933. Also recommended that the Council once more urges on the Government the importance of immediate steps being taken by Government with a view to investigating the whole problem of poor relief.

Resolution of Council in Committee.

The Chairman read letter No. P. 9 of July 4, 1933, received that day by him from the Controller of Labour on the subject of Unemployment Relief Works.

Mr. A. E. Goonesinha moved that the Council's contribution be increased to Rs. 200,000, as recommended by the Relief of Distress Committee.-Dr. S. Muttiah seconded.

Dr. E. A. Coorey spoke to the motion.

The Chairman explained the reasons which prompted the Four Standing Committees to make that recommendation. Dr. E. A. Coorey moved, as an amendment, that if the Government guaranteed that at least 1,000 unskilled labour will be employed and that the unemployment work will be extended to a period of 12 months, this Council agree to vote half the total cost of flood improvement the maximum not to exceed 200,000 provided that a further scheme, to which the Municipality is prepared to contribute its share, is undertaken by Government simultaneously, so as to afford, together with the Flood Scheme, employment to not less than 1,800 persons daily during the period.

The Chairman suggested that the amendment might be worded as follows :--That the Council agrees to contribute, up to a maximum contribution of Rs. 200,000, half the total cost of the Government's Scheme for raising the flood embank up to a maximum contribution of Rs. 200,000, half the total cost of the Government's Scheme for raising the flood embank-ments, if it is undertaken as a relief work at the present juncture and provided that a further scheme (or schemes) to which the Municipality is prepared to contribute its share, is undertaken by Government simultaneously, so as to afford, together with the Flood Scheme, employment to not less than 1,800 persons daily for a period of 12 months. The mover and the seconder of the amendment accepted the wording suggested by the Chairman. Mr. A. E. Goonesinha, with the permission of the seconder, withdrew his motion. The amendment, as drafted by the Chairman became the substantive motion, which was put to the meeting and carried

carried.

(5) To consider :---(a) Letter, dated February 13, 1933, from Mr. A. R. A. Razik, M.M.C., suggesting that in view of the heavy travelling necessitated by the intensive campaign carried on to arrest the epidemic of smallpox by the field of the heavy travening necessitated by the intensive campaign carried on to arrest the epidemic of smarpox by the intensive campaign carried on to arrest the epidemic of smarpox by the intensive campaign carried on to arrest the epidemic of smarpox by the intensive campaign carried on to arrest the epidemic of smarpox by the intensive campaign carried on to arrest the epidemic of smarpox by the intensive campaign carried on to arrest the epidemic of smarpox by the intensive campaign carried on to arrest the epidemic of smarpox by the intensive campaign carried on the acting the excenses for the extra travelling expenses they necessarily must meet. (b) Reports thereon of the Medical Officer of Health and the Municipal Treasurer. Registered No. 283.—Recommended (a) That the recommendation of the acting Medical Officer of Health, as contained in his memorandum, dated May 13, 1933, involving a sum of Rs. 2,601, be adopted. (b) That the 2nd and 3rd Assistant Medical Officers of Health be paid at Rs. 50 a month each. Mr. C. H Z. Fernando and Dr. E. A. Coorey dissenters.

Resolution of Council in Committee.

The Chairman moved that the above recommendation be adopted and that the 1st Assistant Medical Officer of Health be also paid at the rate of Rs. 50 a month to cover extra travelling expenses incurred by him, as the Medical Officer Inertified also paid at the rate of NS. 50 a month to cover extra travening expenses incurred by him, as the Medical Onder of Health was of opinion that no differentiation should be made in the matter of recompensing the three Assistant Medical Officers of Health, all of them having performed extra mileage. Dr. E. V. Ratnam seconded. Mr. M. L. M. Reyal and Dr. E. A. Coorey spoke to the motion.
Mr. C. H. Z. Fernando opposed the motion and moved, as an amendment, that the recommendation of the Standing Committees be rejected. Mr. Aelian W. Pereira seconded.
Mr. M. L. M. Reyal, Dr. E. V. Ratnam, and Mr. C. H. Z. Fernando spoke again.
Mr. T. W. Hoekly and Mr. A. E. Cooregrinke supervised the amendment.

Mr. T. W. Hockly and Mr. A. E. Goonesinha supported the amendment.

Mr. A. R. A. Razik and Dr. S. T. Gunasekera supported the motion.

The amendment was put to the meeting and declared lost.

Mr. C. H. Z. Fernando called for a division and the Council divided as follows :-

Ayes.—(1) Mr. N. H. M. Abdul Cader, (2) Mr. C. H. Z. Fernando, (3) Dr. E. A. Coorey, (4) Mr. N. R. Blande, (5)
Dr. S. Muttiah, (6) Mr. F. Dadabhoy, (7) Mr. A. E. Goonesinha, (8) Mr. Aelian W. Pereira, (9) Mr. T. W. Hockly. Noes.—(1) The Chairman, (2) Dr. E. V. Ratnam, (3) Mr. M. L. M. Reyal, (4) Mr. T. C. Dyball, (5) Mr. A. R. A. Razik, (6) Dr. S. T. Gunasekera, (7) Mr. G. K. Thornhill, (8) Mr. W. J. Price, (9) Mr. T. A. Owles. The Chairman gave his casting vote against the amendment. The motion of the Chairman was thereaver a the test the mention.

The motion of the Chairman was thereupon put to the meeting and carried.

General.

(10) (i.) To consider a memorandum of the Chairman, dated May 25, 1933, regarding the proposal for the substi-tution of Government Financial Regulation 831, or relevant portions thereof for Municipal Council Leave by-law 25. (ii.) To re-consider the question of obtaining legal opinion on the interpretation of the Municipal Council Leave by-law. Registered No. 616.—Recommended that the draft leave by-law, as per annexure "B" be substituted for Municipal Council Leave by-law No. 25, and that effect be given to it administratively as from July 1, 1933, inclusive, in every case in which the payment or non-payment of acting pay arises. (ii.) In view of the above recommendation, the question of obtaining legal opinion on the interpretation of the Municipal Council Leave by-law No. 25 was not considered.

Resolution of Council in Committee.

Mr. A. E. Goonesinha moved that the recommendation of the Standing Committees be rejected. Dr. E. V. Ratnam seconded.

Mr. C. H. Z. Fernando spoke to the motion.

Mr. A. E. Goonesinha suggested that the matter be held over.

The Chairman stated that he received a deputation consisting of certain Staff Officers who made representations, the points made by them had already been cited in his memorandum circulated to the Council. Mr. G. K. Thornhill supported the motion.

Mr. C. H. Z. Fernando moved, as an amendment, that the recommendation of the Standing Committees be adopted. Mr. M. L. M. Reyal seconded.

Aves.—(1) The Chairman, (2) Mr. N. H. M. Abdul Cader, (3) Mr. C. H. Z. Fernando, (4) Dr. E. A. Coorey, (5) Mr. N. R. Blande, (6) Mr. M. L. M. Reyal, (7) Dr. S. Muttiah, (8) Mr. T. C. Dyball, (9) Dr. S. T. Gunasekere, (10) Mr. T. W. Hockly. Noes.—(1) Dr. E. V. Ratnam, (2) Mr. F. Dadabhoy, (3) Mr. A. E. Goonesinha, (4) Mr. Aelian W. Pereira, (5) Mr. A. R. A. Razik, (6) Mr. G. K. Thornhill, (7) Mr. W. J. Price, (8) Mr. T. A. Owles. The amendment was thereupon put to the meeting as the substantive motion and carried.

The following Extracts from the Minutes of the Special Meeting of the Four Standing Committees (meeting together) of July 3, 1933, were considered.

VETERINARY DEPARTMENT.

(1) To consider the question as to what steps should be taken to fill the vacant post of Municipal Veterinary (1) To consider the question as to what steps should be taken to fill the vacant post of Municipal veterinary Surgeon. Registered No. 1,062.—Recommended :—(1) That the post be advertised in the United Kingdom to be filled on a temporary agreement for a period of 5 years without renewal ; the commencing salary to be Rs. 12,000 a year rising to Rs. 15,000 a year by annual increments of Rs. 600, with a travelling allowance of Rs. 1,800 a year, the officer being required to provide himself with a car. *Qualifications.*—Applicants should hold the degree of M.R.C.V.S. and it would be desirable that they should in addition possess the D.V.S.M. All applicants should have had at least two years' experience with a local authority. (2) That, as a temporary measure, Government be asked for the loan of the services of Mr. G. B. payment of a special allowance of Rs. 300 per mensem.

Resolution of Council in Committee.

Mr. A. E. Goonesinha moved that part (2) of the recommendation be rejected and that the present acting arrange-

ments be continued. Mr. A. R. A. Razik seconded. Mr. M. L. M. Reyal supported. The Chairman moved, as an amendment, that the recommendation of the Standing Committees be adopted and that the Chairman be authorized to arrange with Government the terms on which the services of Mr. G. B. de Silva are to be lent to the Council. Dr. E. V. Ratnam seconded.

Mr. A. E. Goonesinha pressed his motion. Mr. Aelian W. Pereira supported the motion.

The Chairman's amendment was put to the meeting and declared lost

Dr. E. V. Ratnam called for a division and the Council divided as follows :-

Ayes.—(1) The Chairman, (2) Mr. N. H. M. Abdul Cader, (3) Dr. E. V. Ratnam, (4) Dr. E. A. Coorey, (5) Dr. S. Muttiah, (6) Mr. T. C. Dyball, (7) Mr. F. Dadabhoy, (8) Dr. S. T. Gunasekere. Noes.—(1) Mr. C. H. Z. Fernando, (2) Mr. M. L. M. Reyal, (3) Mr. A. E. Goonesinha, (4) Mr. Aelian W. Pereira, (5) Mr. A. R. A. Razik, (6) Mr. G. K. Thornhill, (7) Mr. T. W. Hockly, (8) Mr. W. J. Price, (9) Mr. T. A. Owles. (Mr. N. R. Blande declined to vote.) The motion of Mr. A. E. Goonesinha was put to the meeting and carried. (2) To consider a report of the Acting Municipal Veterinary Surgeon and a memorandum of the Chairman, dated June 23, 1933, on the request of the Ministry of Agriculture and Lands for Council's opinion as to the revision of the quota.

June 23, 1933, on the request of the Ministry of Agriculture and Lands for Council's opinion as to the revision of the quota for the importation of sheep and goats. Registered No. 1,024.-Recommended that the Council agree to the quota being reduced from 5,000 to 4,000 a month.

The following Extract from the Minutes of the Special Committee regarding Housing and Town Improvement of June 30, 1933, was considered.

MUNICIPAL ENGINEER'S DEPARTMENT.

(3) To consider the petition, presented by Mr. A. E. Goonesinha, M.M.C., in Council on April 5, 1933, from the residents of Mount Pleasant, Baseline road, praying for the installation of gas or electric lights on their road. Registered No. 661.—Recommended that electric lighting of street be provided on payment by the frontaging owners of the initial cost of connection to the existing electric main.

Resolution of Council in Committee.

Dr. E. A. Coorey moved that the principle enunciated in the recommendation be recorded as accepted by Council Dr. E. V. Ratnam seconded.—Lost.

It was resolved that the recommendation of the Special Committee be adopted.

The following Extract from the Minutes of the Standing Committee on Law and General Subjects and Special Committee regarding Housing and Town Improvement (meeting together) of June 30, 1933, was considered.

1. To consider a memorandum by the Chairman, dated June 23, 1933, regarding the recent pronouncement of the Supreme Court on the meaning of the words "existing street" in section 18 (1) (a) of Ordinance No. 19 of 1915. Registered No. 999.—Recommended that section 18 (1) (a) of Chapter II. of Ordinance No. 19 of 1915, be amended by the substitution of the words "a street in existence at the time of the passing of this Ordinance and " for the words "an existing street". The portion when amended to read as follows:—(a) "Shall be erected either upon the line of a street in existence at the time of the passing of this Ordinance and not less than twenty feet in width, or \ldots 4"

3. The Chairman moved in Committee :-

The Chairman moved in Council the resolutions of Council in Committee, and the recommendations of the various Committees, subject to any amendments of such recommendations by the Council in Committee, be adoped.
Mr. N. H. M. Abdul Cader seconded.—Carried.
5. The Council proceeded to elect by ballot a member in place of Mr. H. K. de Kretser, resigned, for the Standing

Committee on Municipal Works.

 The Chairman declared that Mr. W. J. Price was elected.
 To appoint a member in place of Mr. G. W. Dodds, resigned, for the Special Committee regarding Relief to Ratepayers.

Dr. S. muttiah moved that Mr. T. A. Owles be appointed. Mr. A. E. Goonesinha seconded.—Carried.
7. The following documents were also laid on the table :---

(1) Statements of Receipts and Disbursements from January 1 to May 31, and Progress Reports showing expenditure for May, 1933. (2) Weekly statements of Plague. (3) Attendance Return of Committees of the Municipal Council for 1933.

(4) C. L. I. Band Programme for July, 1933.

(4) O. D. I. Data Trogramme for July, 1933.
(5) Return of average daily supply and consumption of water for May, 1933.
(6) The Municipal Engineer's Report for June, 1933, on the condition of Tramway routes.
(7) The Municipal Engineer's Report on House Drainage, No. 266 for April, 1933.
(8) The Municipal Engineer's Report on the Calorific value, Illuminating Power, and Purity of the Gas supplied by the Colombo Gas and Water Co., Ltd., during June, 1933.
(9) Digrids of the following officers for the grade to the provide the grade to the following officers for the grade to the provide the grade to the following officers for the grade to the provide the grade to the following officers for the grade to the provide the grade to the grade to the following officers for the grade to the grade t

(9) Diaries of the following officers for the month of June, 1933, with a statement of out-door work done :-

Municipal Engineer's Department .-- The Municipal Engineer; the Chief Assistant Municipal Engineer; the Municipal Engineer's Department.—The Municipal Engineer; the Uniet Assistant Municipal Engineer; the Engineer, sanitation; the Assistant Works Engineer; the Engineer, Roads; the Engineer, Pumping Stations; the Engineer, House Drainage; the Assistant Engineer; the Maintenance Inspectors (four); and the Chief Playground Instructor. The Engineer, Buildings, was on leave. Waterworks Department.—The Waterworks Engineer, and the Assistant Engineer. The Assistant Waterworks Engineer was on leave.

Waterworks Department.—The Waterworks Engineer, and the Assistant Engineer. The Assistant Waterworks Engineer was on leave.
 Public Health Department.—The Medical Officer of Health, the Chief Assistant Medical Officer of Health, 2nd Assistant Medical Officer of Health, 3rd Assistant Medical Officer of Health, Assistant Medical Officer-in-charge of Maternity and Child-Welfare, and the City Microbiologist.
 Veterinary Department.—The Acting Veterinary Surgeon, and Veterinary Inspectors (three).
 Municipal Treasurer's Department.—The Acting Municipal Treasurer, and Revenue Inspectors (twelve). The Municipal Treasurer was on leave.

Municipal Treasurer was on leave. Municipal Assessor's Department .-- The Municipal Assessor, the Assistant Municipal Assessor, and the 2nd

Assistant Municipal Assessor. The Charity Commissioner's Department.-The Charity Commissioner.

(10) Monthly reports of work done by the following officers for the month of June, 1933 :- The City Analyst and the Acting City Microbiologist.

Confirmed on August 2, 1933:

W. L. MURPHY. Chairman, Municipal Council, and Mayor of Colombo.

W. L. MURPHY,

Chairman, Municipal Council, and Mayor of Colombo.

Proposed New By-law 25.

25. (i.) If any office be vacated by the death, removal, or absence on long leave of the holder, the person appointed to act in that office shall be remunerated as follows :---

- (1) If the person appointed is not in the Municipal Service he shall be remunerated at such rate, as may be decided in terms of Municipal Leave By-law 13.
- (2) If he is the holder of another office, but is not performing the duties of it-
 - (a) If his salary in his substantive office is not less that the initial salary of the office in which he is acting he shall continue to draw the former.
 - (b) If his salary in his substantive office is less than the initial salary of the office in which he is acting, he may, while so acting, receive half the initial salary of the office in which he is acting, half the initial salary of his substantive office and all the increments he has earned in his substantive office, provided that he shall not receive in all more than the initial salary of the office in which he is acting of the office in which he is acting.
- (3) If he is the holder of another office and is required to discharge the duties of that office while acting, he may receive—
 - (a) If the offices are distinct and separate offices in different departments or do not stand to one another in any immediate relation of superiority or subordination, half the initial salary of the office in which he is acting together with the whole of his salary in his substantive office.
 - (b) In any other case the salary which he would receive if his case fell under (2) above.
- (4) When an officer acts in a post to which a higher commuted allowance than that which he normally draws is attached he may draw the higher allowance while it is available.

(ii.) For the purposes of this by-law, absence on long leave shall mean absence on leave for a period amounting to or exceeding sixty days.

(iii.) An officer appointed to act in an appointment other than his own cannot draw "acting" or "officiating" pay while he himself is on leave. This rule does not apply to casual leave granted under Municipal Leave By-law 14.

Summary of Income and Expenditure from January 1 to June 30, 1933.

HEAD OF INCOME.		Estimat Income 1933.	for		Income January May 3 1933	1 to 31, 3.		Income f June, 1933.			Total.	
		Rs.	c.		Rs.	c.		Rs.	c.		Rs.	c.
A.—Taxes	••	69,900	0	••	60,177	6 0	••	1,610	85	••	61,788	45
BLicences		449,940	0		386,039	54		20,080	58		406,120	12
CJudicial fines	· • •	80,000	0	••	37,912	94	••	8,991	29	••	46,904	23
D.—Markets		164.900	0	••	67,738	96	••	13,359	36	·	81,098	32
E.—Slaughter-house		62,600	0		21,409	5	• • .	5,856	50		27,265	55 ·
FCattle Mart and Quarantin	e Station	24,250	0	••	8,981	30	••	2,212	15	••	11,193	45
GConsolidated rate	••	4,060,000	0	••	1,839,540	90	••	269,345	8	••	2,108,885	98
H.—Water		852,000	Ó	••	369,853	49	••	45,225	20	••	415,078	69
I.—Rents	• •	118,000	0		46,912	23		12,066	45	••	58,978	68
K.—Drainage	••	20,900	0	••	8,229	16		2,548	36	••	10,777	52 .
LMiscellaneous		125,038	0		64,815	32		13,508	92	••	78,324	24
M.—Government refunds	••	111,000	0	••	140,089	41	••	2,377	80	••	142,467	21
ŗ	otal	6,138,528	_0	-	3,051,699	90		397,182	54		3,448,882	44

HEAD OF EXPENDITURE.		Estima Expenditu 1933, d	ıre f	or	Expenditu from Janua to May 3 1933.	ry :	l	Expend for Ju 1933	ne,		Total.	
		Rs.	c.		Rs.	e,		Rs.	c.		Rs.	c.
A.—Non-effective charges	••	943,783	0		112,020 8	37	••	362,127	58	••	474,148	.45
B.—Chairman	••	27,600	0	••	11,500	0	• •	2,300	0		13,800	
C.—Secretariat	••	112,434	0		46,775	12		7.667	35	• •	54,442	
D.—Treasurer's Department		408,195	0		155,440	21	••	32,489	62	·	187,929	83.
E.—Veterinary Department	••	125,493	0	••	43,923	14		7,667	5		51,590	
F.—Municipal Court		35,762	0	•••	13,612	79	••	2,943	61	•••	16,556	
G.—Fire Brigade and Ambulances		75,462	23		36,588 9	93	•• •	5,094	. 71			
H.—Public Health Department		593,010	0	••	229,516	18		47,619	58		277.136	
I.—Engineer's Department		3,687,855	73	••	1,120,757	17	••	241,701	63	• •	1,362,458	
K Waterworks Department	••	735,559	38	• •	149,617	84	••	42,283	12		191,900	
L.—Assessing Department	••	290,452	17	••	78,245	83		12,390	88			-
M.—Public Library	•••	24,654	0	••	8,142 2	27		1,815			9,958	
N.—Charity Commissioner	••	12,258	0	••	4,974	79	••	1,000		••	5,975	
Excess of income over expendit	ture										2,778,217	6
carried to Balance Sheet	••	•		••			•••			••	670,665	38
Total	••	7,072,518	51	•	2,011,115	76		767,101	30	· ·	3,448,882	44

The Town Hall, Colombo, July 20, 1933. VIVIAN PEREIRA, Acting Municipal Treasurer.

Statement of Receipts and Payments on Current Capital Works, June 30, 1933.

	HEAD OF RECEIPT.	•	Dece	eipts to mber 31,)32.	Receipts to June 30, 1933	. Tota	1.
1.	Duplication of 30-inch water ma works :	in and filtrati	Rs		Rs. c.	Rs.	c.
	(a) Loan funds(b) Revenue contributions	•	·· 3,000,0	000 0 163 87		3,000,000 554,463	
2.	Colombo Drainage Works :						
3.	 (a) Loan funds (b) Grant-in-aid (c) Revenue contributions Sinking Fund investment and interest 	• • • • • • • • • • • • • • • • • • • •	11,072, 7,100,0 1,717,8 2,105,9	000 0 809 8	104, 036 85	11,072,980 7,100,000 1,821,845 2,105,978) () 5 93
4.	Town Hall at Victoria park :						
4.	Revenue contributions	·	330,5	526 37		330,526	37
-	 Cost of drainage works and publ over and above the loan, grant- contributions Raising of Labugama Reservoir d Construction of Town Hall at Vic 	in-aid and reve .am	kc., nue 	·· ··	•	·· – ·· –	
		Total	25,881,	757 71	104,036 85	25,985,794	56
	HEAD OF PAYMENT.	Estimate.	Decem	ents to ber 31, 32.	Payments to June 30, 1933		1.
1.	Duplication of 30-inch water main	Rs. c.	Rs.	c.	Rs. c.	Rs.	c.
	and filtration works	3,554,463 87	3,554,4	163 87	-	3,554,463	87
2.	Colombo drainage works :		.*				
	(a) Works carried out by Resident Engineer as per modified scheme	17,830,564 12	17,830,	564 12		17,830,564	12

. .

.. 1,784,171 4

769,050 6 ...

319,293 76

1,624,214 86

25,881,757 71

••

• •

. 1,867,868 35

• •

. .

Total

789,389 60

319,293 76

1,624,214 86

..25,985,794 56

Kochchikade Housing Scheme.

HEAD OF RECEIPT.		Receipts to December 31, 1932.	Receipts to June 30, 1933.	Total.
• · ·		Rs. c.	Rs. c.	Rs. c.
Contribution from Municipal Fund Grant-in-aid	 	305,628 22 150,000 0		405,628 2 2 150,000 0
Balance being Advance from Cash Balances				555,628 22 161,565 58
	-	· · · · · · · · · · · · · · · · · · ·		
Total	••	455,628 22	100,000 0	717,193 80
		Payments to	Payments to	
HEAD OF PAYMENT. Estimate.		December 31, 1932.	June 30, 1933.	Total.
Rs. c.		Rs. c.	Rs. c.	Rs. o.
Architect's fee 1,500 0 Land 391,653 22 Buildings 543,078 28 Interest on Advance from Municipal Fund 24,970 57	•• •• ••	$\begin{array}{rrrr} 1,500 & 0 \\ 329,720 & 28 \\ 270,639 & 84 \\ 14,792 & 4 \end{array}$		1,500 0 364,913 2 325,810 21 24,970 57
Total 961,202 7	-	616,652 16	100,541 64	717,193 80

The Town Hall, Colombo, July 20, 1933.

· • • (b) Extensions of sewers and underground drains and other

improvements carried out by Municipality since 1922 . . . (c) Public lavatories and house connections

Raising of Labugama Reservoir

Town Hall at Victoria park

3.

4.

dam

VIVIAN PEREIRA, Acting Municipal Treasurer.

.. 1,867,868 35

.. 1,624,214 86

25,985,794 56

. .

789,389 60

319,293 76

83,697 31

20,339 54

104,036 85

LIABILITIES.		, Rs.	с.	*	ne 30, 1933. Assets.		Rs.	Ċ.	Rs.	
		, 10 0 .		400+ L	apital expenditure :		118.	. U .	178.	c.
ans outstanding :— (a) Government of Ceylon, du					(a) Duplication of 30-inch v	ater			D FT 4 400	
eation of 30-inch water make.	in,	3,000,000			main and filtration work (b) Colombo Drainage Works	· · .			3,554,463	
Less redemption of loan	· • •	458,766		2,541,233 6	Works carried out by Res	dent				
(b) Government of Ceylon, Colo Drainage Works	11	,072,980 ,693,303	0		Engineer as per mod scheme	••		j	17,830,564	12
Less redemption of loan	· · · ·	.,000,000		9,379,676 3	Extensions of sewers underground drains other improvements ca	and and rried				
ants-in-aid :	•				out by Municipality 1922		<u> </u>		1,867,868	35
Government of Ceylon, Colon Drainage Works Kochchikade Housing Scheme	7	7,100,000	0		Public lavatories and h connections.	ouse	: <u></u>		789,389	60
				7,250,000	(c) Raising of Labugama reser dam	voir_	-	4	319,293	76
demption of Debt Account :		450 800			(d) Town Hall at Victoria par	ς		ा ू* .च ६	1,624,214	
 (a) Loan redeemed—Waterwork (b) Loan redeemed—Colon Drainage Works 	abo	458,766			(e) Child Welfare Centre :	-				
Didilidgo Horks		,000,000		2,152,070	Land Buildings	••	52,500 107,434	5		es af Singer
ermanent works executed out	of	. e			(f) Kochchikade Housing Sch	eme			1 59,934 717,193	
(a) Waterworks	· ·	554,463	87		mounts advanced to Munic Council officials for pure				i Santari Aliantari Aliantari	
 (b) Colombo Drainage Wo (extensions to scheme) (c) Kochchikade Housing Scher 	1	,821,845 405,628			of vehicles	••		•	7,792	. N
(d) Town Hall at Victoria park		330,526		3,112,464 3	dvance Accounts :					
iking fund, investment and inter thereon	rest			2,105,978 3	(a) Miscellaneous	••	25,450	73		2
	••	 -		וס סויפנטעדייים ס	 (b) Municipal quarries (c) Works pending recovery (d) Making articles for stock 	••	1,071 59,042 5 371	25		بر شرید بر افراح
ild Welfare Centre :— (a) Contribution from War Me	mo				(d) Making articles for stock	-	5,371		90,936	
b) Revenue contributions	•••	94,259 65,674			undry debtors . xpenditure on laying water m	ains	010 000		15,864	ZZ
aterworks reserve fund			,	159,934 1 258,484 54	in private streets Less recoveries from land owne	ərs	213,239 167,797		45,442	50
ood Protection Works Reserve surance Fund and interest there		·	•	50,000 (153,191 55	xpenditure on aided house drain Less recoveries from owners	iage	659,058 447,116		4J,44Z	.00 (
preciation Fund :	• . *	- -			ores on hand :				211,942	3 5 (
Workshop Plant including ste rollers	am	74,377	QA		(a) General	•	269,979			
All Motor and Steam Vehicles	••	143,498		217,875 92	(b) Waterworks		462,855	36	732,835	19
ttah Library Bequest and inter	est				vestments :	- -				
MICYCUII ••	•• •	· _ ·	•	3,689 35	Ceylon Government 4 per c inscribed stock	ent.	930			
posits :	· · ·	c			Ceylon Savings Bank	••	2,481	6	3,411	6
a) Pending execution of works b) Miscellaneous	··· ···	9,430 16,752		26,183 27	xed deposits at Imperial Band India, Ltd., and Hong K	ong		. ۲۰ ۱۹۰۱ - ۲۰ ۲۰		
curities :			٠,		Shanghai Banking Corporation Flood Protection Work Reserv	· · · ·	50,000			
Cenders	••	200	Q		Waterworks Reserve Fund Insurance Fund	••	258,484 153,191	55		
Market Stalls Contractors (General) Contractors (Drainage)	••	39,311 17,960	0		Depreciation Fund Kochchikade Housing Scheme	•••	217,875	.92	679,552	Ĩ,
Water supply to shipping Junicipal Council officials	••	15,245 42,500 17,664	0		xed Deposits (General) at	in an				
Rate Collectors	••	27,150 23,487	$\begin{array}{c} 0\\ 15\end{array}$		Mercantile Bank of India, Ltd. National Bank of India, Ltd.	••	100,500			
fiscellaneous Jokeep of graves Public Library borrowers	•••	369 6,290 7 259	0		Chartered Bank of India, Ltd. tralia, and China, Ltd.	us-	510,000 9,000	· ·		
	··	7,352		197,529 16	Hong Kong and Shanghai Banl Corporation		193,242			
trust	in •••	<u> </u>	· • .	1,159 35	Imperial Bank of India, Ltd.	••			812,742	99
uspense account leceipts in advance	••	- <u>-</u> 2	•.	4,091 78 1,904 18	ah :					
undry Creditors	•••		20	1,792 13	(a) At Imperial Bank of Inc. Ltd., on Current Account	lia,	392,722	84		
excess of Income over Expend	li.	622,756 (58		(b) In hand :	یں۔ اور ماند ماریک		1. 1. j. j.		
ture up to June 30, 193 as per Statement of Incor and Expenditure	ne	670 ee= -	20		With Shroff, Municipal Coun		855	D		- ನೆ.ಕ ಕ್ಷಣಕ್ಷೆ ಕ
Daponuture	. –	67.0,665 :		2,293,422 6	With Municipal Council offic	ials	380	, 0	393,957	84
and the second				9,910,680 8		47 T T	1.1	در د		

The Town Hall, Colombo, July 20, 1933.

Auction Sale of Articles.

NOTICE is hereby given as required by section 140 of Ordinance No. 6 of 1910, that the under-mentioned movable property seized in virtue of a warrant issued by the Chairproperty seized in virtue of a warrant issued by the Char-man of the Municipal Council of Colombo in terms of sections 20 and 21 of the Ordinance No. 18 of 1907 and section 137 of Ordinance No. 6 of 1910, for default in the payment of the sum due for water supplied to premises, and for the period mentioned in the subjoined schedule, will be sold by public auction at the place and at the time therein montioned unloss in the meantime the amount therein mentioned, unless in the meantime the amount due and costs are duly paid. VIVIAN PEREIRA,

August 8, 1933.

Acting Municipal Treasurer.

SCHEDULE.

Premises: 362, Dematagoda road; Period: 2nd quarter, 1933; Property seized: I glass almirah; Place of Sale: Suduwella Stores; Time of Sale: 8 A.M. on August 21, 1933.

Auction Sale of Articles.

NOTICE is hereby given as required by section 140 of Ordinance No. 6 of 1910, that the under-mentioned movable property seized by virtue of a warrant issued by the Chairman of the Municipal Council of Colombo, in terms of section 137A of Ordinance No. 6 of 1910, for arrears of rent due on premises, and for the period mentioned in the sub-joined schedule, will be sold by public auction at the place and at the time therein mentioned, unless in the meantime the amount due and costs be duly paid.

August 8, 1933.

VIVIAN PEREIRA. Acting Municipal Treasurer.

SCHEDULE.

Premises: Rocm No. 1, Cattle Mart, Demetagoda; Period: Months of March and April, 1933; Property seized: 1 almirah, 1 candle lamp, 1 cement baby elephant, 1 table, 1 press copying stand with press, 1 stool; Place of Sale: Suduwella Stores; Time of Sale: 8 A.M. on August 21, 1933.

Auction Sale of Articles.

NOTICE is hereby given that the under-mentioned movable property seized by virtue of a warrant issued by the Chairman of the Municipal Council of Colombo, in terms of section 137 of the Ordinance No. 6 of 1910, for arrears of drainage instalments due on premises and for the period mentioned in the subjoined schedule, will be sold by public auction at the place and at the time therein mentioned, unless in the meantime the amount of the

drainage instalments and costs be duly paid. The movable property is on view at the Municipal Stores, Darley road, between the hours of 9 A.M. and 4 P.M., on Saturdays between 9 A.M. and 1 P.M.

August 9, 1933.

VIVIAN PEREIRA, Acting Municipal Treasurer.

SCHEDULE.

Premises No. and Street: 111/112, Layard's broadway and 61/62, Grandpass road; Quarter and Year: 4th quarter, 1932; Property seized: One gold pendant set with rubies, one bracelet set with rubies and pearls; Place of Sale: Town Hall; Time of Sale: 2 P.M. on August 21, 1933.

Auction Sale of Articles.

NOTICE is hereby given that the under-mentioned movable property seized by virtue of a warrant issued by the Chairman of the Municipal Council of Colombo, in terms of section 137 of the Ordinance No. 6 of 1910, for arrears of rates due on premises and for the period mentioned in the subjoined schedule, will be sold by public auction at the place and at the time therein mentioned, unless in the meantime the amount of the rates and costs be duly paid.

The movable property is on view at the Municipal Stores, Darley road, between the hours of 9 A.M. and 4 P.M. and the jewellery will be made available for inspection at the Town Hall, between the same hours.

August 9, 1933.

VIVIAN PEREIRA, Acting Municipal Treasurer.

SCHEDULE.

Premises No. and Street: 10, 15th lane, Bambalapitiya; Premises No. and Street: 10, 15th lane, Bambalapitiya; Quarter and Year: 2nd and 3rd quarters, 1932—1 Elgin pocket watch and 1 lady's hairpin set with pearls. Pre-mises No. and Street: 24, Ward place; Quarter and Year: 2nd and 3rd quarters, 1932—1 "Corona" typewriter. Premises No. and Street: 8, 44th lane "C"; Quarter and Year: 1st quarter, 1933—1 pair of earrings. Premises No. and Street: 93 (16-20), Siripina lane; Quarter and Year: 3rd and 4th quarters, 1932—1 almirah, 2 chairs, 2 tables, 1 jakwood box, and 4 teapoys. (1) Sale to be held at 8 A.M. on Mondav. August 21, 1933

(1) Sale to be held at 8 A.M. on Monday, August 21, 1933, at the Municipal Stores, Darley road.

(2) Jewellery referred to in schedule, will be sold at the Town Hall at 2 P.M., on Monday, August 21, 1933.

Auction Sale of Immovable Property.

NOTICE is hereby given that in the absence of movable property liable to seizure, (1) rents and profits from 1 to 10 years, (2) timber and produce, (3) materials of house, and (4) the under-mentioned properties themselves, seized in virtue of a warrant issued by the Chairman of the Municipal Council of Colombo, in terms of the 140th clause of the Ordinance No. 6 of 1910, for arrears of drainage instalments due on the premises, and for the period mentioned in the subjoined schedule, will be sold by public auction on the spot at the time therein mentioned, unless in the meantime the amount of the drainage instalments and costs be duly paid.

The Municipal Office, Colombo, August 9, 1933. VIVIAN PEREIRA. for Chairman.

SCHEDULE.

Premises No. and Street : 185, Sea street ; Ouarter and Year : 1st quarter, 1933 ; Time of Sale : 8 A.M., on September 13, 1933.

LOCAL **GOVERNMENT** NOTICES.

(Continued from page 1251.)

Sale of Properties, Urban District Council, Moratuwa.

NOTICE is hereby given that in the absence of movable properites liable to seizure, (1) rents and profits from 1 to 3 years, (2) timber and produce, (3) materials of house, and (4) the under-mentioned properties themselves seized in virtue of a warrant issued by the Chairman of the Urban District Council, Moratuwa, in terms of 140th clause of Ordinance No. 6 of 1910, for arrears of assessment rates due on the properties mentioned in the subjoined schedule for fourth quarter, 1932, will be sold by public auction, on the spot at the time therein mentioned unless in the meantime the amount of assessment rates and costs be duly paid.

No. C. 1,756. Office of the Urban District Council, C. S. A. PERERA,

Moratuwa, August 2, 1933. Chairman

SCHEDULE.

Time of Sale : To commence at the First-named Premises at 8 a.m. each day.

Rawatawatta Division.

On Tuesday, September 5, 1933.

Laxapathiya : 5, 6, 7, 7A, 8, 13, 20, 44, 54, 54A, 59, 68, 85, 87A, 88, 94, 121, 123, 132, 134, 135A, 137, 143, 159, 160, 160A, and 161.

On Wednesday, September 6, 1933.

Laxapathiya : 171, 172, 173, 182, 183, 185, 187, 190, 191, 192, 193, 199, 199A, 209, 210, 211, 212, 212A, 213, 215, 217, 218, 219, 220, 220A, 223, and 224.

On Thursday, September 7, 1933.

Laxapathiya : 226/227/228, 229/230, 231, 234, 234A, 235, 241, 242, 246A, 249, 252, 258, 260, 260A, 260B, 262, 263, 264, 266, 269/270/270A, 271/272/273, 274, 275, 276, 278, 279, and 280A.

On Friday, September 8, 1933.

Laxapathiya : 282, 292, 293/294, 299, 300, 302, 306, 307, 308, 310, 313, 321/322/325/326, 327, 327A, 327C, 337, 341, 346, 350, 351, 363A and B, 373, 376, 393, 400A, 400C, and 400p.

On Tuesday, September 12, 1933.

Laxapathiya : 404, 406/407/410/411, 441, 444, 446/447, 450, 455, 466, 467, 468A, 472, 474, and 475A.

On Wednesday, September 13, 1933.

Rawatawatta : 8/8A, 15, 17, 23/24, 25, 31, 41, 42, 43, 47, 47B, 47C, 47D, 47E/48, 49/50, 57, 59, 60, 61, 62, 65, 65A, 66, 67, 70, 72, 93, 97, 100, 102, 105, 105A, 105B, and 106.

On Thursday, September 14, 1933.

Rawatawatta : 107, 107A, 108, 109, 110, 116, 117, 121, 123, 123A, 124, 127, 128, 172, 180, 192, 193, 194A, 203, 221, 227, 242, 243, 243A, 258, 264, 267, 268, 271, 275, 280, 280A, 289, and 292.

On Friday, September 15, 1933.

Rawatawatta : 293, 298, 301A, 303, 309, 312, 324, 334, 339, 347, 348, 357, 357A, 359, 361, 375, 376, 388, 397, 399, 415, 419, 420, 426A, 428, 429, 430, 438, 439, 440, 443, 446, 448, and 449.

On Tuesday, September 19, 1933.

Rawatawatta : 450, 452, 469, 478/477, 481, 481A, 482, 482A, 483, 483A, 487, 488, 490, 491, 492, 507, 509, 510/511, 525, 528, 530A, 531, 534, 541, 552, 555, 556, 556A, 559, 560, 562, 564, 572, and 581.

On Wednesday, September 20, 1933.

Rawatawatta : 582/594A, 583, 583A, 583B, 583C, 588A⁵ 591, 591A, 600, 601, 606/607, 608, 609, 623, 625, 635, 637, 637A, 638B, 644, 645, 646, 647, 648, 649, 660/663, 662, 668, 671A, and 677.

On Thursday, September 21, 1933.

Kuduwamulla : 8, 9, 13, 19, 22, 39, 40, 43A, 47A, 49A, 51, 54, 56, 62, 63, 64, 65, 68A, 70, 74, 75, 82, 85, and 86.

Moratumulla Division.

On Monday, September 4, 1933.

Moratumulla : 3, 5, 10, 10A, 10B, 10C, 11, 13, 14, 15A, 16A, 20, 21, 24A, 28A, 29A, 31, 33, 34, 37, 38, 38A, 39, 39A, 40, 41, 42, 43, 45, 46B, and 48.

On Wednesday, September 6, 1933.

Moratumulla: 51, 52, 53A, 55, 55A, 58, 59, 60, 61, 62, 64, 65, 66, 67, 68, 69, 71, 75, 76, 77, 78, 79, 81, 84, 87, 88, 89A, 96, 98, 99, and 101.

On Thursday, September 7, 1933.

Moratumulla: 114, 115, 124, 129, 130, 133, 135, 135A, 135B, 135C, 135D, 140, 141, 143, 143A, 149, 149A, 159, 160, 160A, 161, 162, 163, 164, 164A, 165A, 167, 172, 173, 180, and 181.

On Friday, September 8, 1933.

Moratumulla : 182/182A, 183, 183A, 184, 185, 185A, 185B, 186, 187, 187A, 188, 188A, 190/191, 201A, 203, 204/204A, 205, 205A, 207, 209, 214, 214A, 214B, 218, 223, 224, 224B, 225, 226, 226A, and 227.

On Monday, September 11, 1933.

Moratumulla : 228A, 229, 230, 231, 232, 233, 234, 235, 238, 239, 240, 241, 243, 243c, 244A, 246, 247, 248, 248A, 250, 251/253, 254A, 257A, 258, 270, 272A, 272B, 272C, 272D, 274, and 276A.

On Wednesday, September 13, 1933.

Moratumulla: 277, 278, 281, 282, 282A, 283, 293, 294, 303, 304, 308, 313, 317, 318, 320, 320A, 325, 326, 330, 332, 333, 334, 335, 336, 336A, 337, 340, 347, 348, 350, and 350A.

On Thursday, September 14, 1933.

Moratumulla: 353, 356, 359, 360, 362, 364, 364a, 364B, 364c, 365, 366, 368, 369, 371, 373, 373A, 376, 377, 378, 380, 381, 382, 383, 383A, 384, 385, 387, 388, 394, 396, and 397.

On Friday, September 15, 1933.

Moratumulla: 398, 399, 399A, 400, 406, 409A, 413D, 414B, 414c, 415A, 415B, 415c, 425, 427, 428A, 431, 432, 433, 434, 436, 439, 440, 441, 442/444, 442A, 445, 448, 448A, 449, 452, 456A, 457, and 458.

On Monday, September 18, 1933.

Moratumulla: 461, 461a, 464, 467, 469, 471, 473, 475, 475a, 482, 485a, 489/536, 494, 494a, 495, 498c, 500, 501, 502a, 507, 508, 513, 513a, 514, 515, 518, 522, 524a, 533, 538, 539, and 541.

On Wednesday, September 20, 1933.

Moratumulla : 542B, 548, 551, 552, 553, 554, 554A, 560, 562, 567, 569, 568, 570, 571, 574, 575, 576, 578A, 578B, 581, 582, 587, 594, 594A, 595, 595A, 603, 605A, 606A, 616A, 617, 619, and 623.

On Thursday, September 21, 1933. Moratumulla: 624, 627, 627A, 630, 631, 636, 639, 641, 644, 645, 649, 652A, 654, 654A, 661, 663, 665, 667, 668, 670, 673, 678, 674/679, 677, 680, 680A, 681, 681A, 682, 683, 684, 685, and 686A.

On Friday, September 22, 1933.

Moratumulla: 687, 687A, 689, 689A, 692, 692A, 694, 695, 698, 698A, 708, 710, 711, 712, 713, 714, 714A, 728, 729, 732, 740A, 747, 752, 753, 755, 757, 758, 759, 762, 771, 771A, and 776.

On Monday, September 25, 1933.

Moratumulla: 778, 781A, 783, 784, 788, 795/796, 799, 799A, 803, 805, 806A, 807, 817, 818A, 819, 820/821, 822/823, 824, and 829.

On Wednesday, September 27, 1933.

Indibedda : 1, 2, 3, 4, 5A, 6, 7/8, 7A, 7B, 11, 11A, 15, 15A, 16, 19, 21, 30, 30A, 32, 32A, 33, 35A, 38, 39A, 44, 44A, 45, 46, 47, 48A, 51, and 53A.

On Thursday, September 28, 1933.

Indibedda : 56, 56A, 58, 58B, 59, 60/61, 62, 63, 64, 64B, 68, 70, 72, 72A, 74A, 75, 76, 78, 81, 87, 88, 89, 91, 92B, 93, 94, 94A, 94B, 94D, 94E, 96/96A, and 97.

On Friday, September 29, 1933.

Indibedda: 97A, 102A, 103, 103A, 103B, 103C, 103D, 103E, 105, 107, 108, 108A, 110, 110A, 110B, 112, 118, 119, 119A, 122B, 122E, 123, 125, 125A, 126, 127/128, 129, 129B, 136, and 136A.

On Monday, October 2, 1933.

Indibedda: 136B, 137, 137A, 138, 140, 154/155, 156, 157, 159, 160, 163B, 163c, 164, 166A, 167, 171, 175, 176, 177, 178, 179, 178A, 187, 187A, 188, 189/190/215A, 189B, 189c, 191A, 192, 194, and 198.

On Wednesday, October 4, 1933.

Indibedda : 198A, 200, 201, 204, 205, 207, 208, 211, 212, 212A, 214, 215, 216, 218, 218A, 218B, 219, 219A, 221, 221A, 222A 224, 227, 228, 229, 231, 232, 234, 234A, 235, 238A, and 241.

On Thursday, October 5, 1933.

Indibedda : 242, 245, 246, 250; 251, 252, 253, and 254:

On Friday, October 6, 1933.

Willorawatta: 1, 2, 3, 5, 6, 7, 8, 9A, 10, 11, 12, 13, 15, 15A, 18, 19A, 20, 22, 26B, 27, 28, 40, 46, 50, 51B, 52, 53/55/82/84, 54, 56, 58, 58A, and 59.

On Monday, October 9, 1933.

Willorawatta: 60, 60A, 61, 62, 64A, 66, 67, 70, 73, 74, 75, 76, 77, 78, 78A, 78B, 80, 81, 83, 83A, 86, 87, 88, 89, 90, 90A, 91/93, 92, 94, 95/96, 98, and 99.

On Wednesday, October 11, 1933.

Willorawatta: 104, 107, 114, 117, 119, 120, 122, 122A, 124A, 133, 136, 137, 138, 140, 140A, 140B, 141, 142, 143, 144, 145, 147, 148, 150, 155, 156, 157, 158, 159, and 160.

On Thursday, October 12, 1933.

Willorawatta: 161, 162, 164, 164A, 165, 166, 167, 168, 169, 172, 173, 174, 177, 178, 178A, 181, 194, 194A, 199, 201, 202, 203, 204, 209, 209A, 210, 211, 213, 213A, 213B, and 213c.

On Friday, October 13, 1933.

Willorawatta : 216, 217A, 219, 220/221, 222, 223, 224/225, 226, 231, 235, 238, 239, 240, 241, 241c, 241A, 241B, 242, 242A, 243, 246, 247, 250, 251, 252, 252A, 253, 254, and 256A.

On Monday, October 16, 1933.

Willorawatta: 258, 261, 262, 264, 265, 268, 272, 278, 279, 281, 282, and 283.

On Wednesday, October 18, 1933.

Molpe: 5, 6, 7, 9, 10, 13, 14, 15, 18/18a/15a, 17, 19, 26, 27, 28, 29a, 30, 31, 32, 32a, 32b, 33/34, 38, 39, 39a, 40, 41, 41a, 41b, 43, 45, 47, and 49.

On Thursday, October 19, 1933.

Molpe: 51, 52, 53, 53A, 54, 56, 56A, 58, 59, 62, 63, 65, 67, 67A, 67C, 67D, 67E, 67F, 70, 72, 74, 75, 76, 80, 81, 91, 91A, 91B, 92, 92A, 93, and 94.

On Friday, October 20, 1933.

Molpe : 96, 96A, 96B, 96C, 96D, 98, 101, 102, 103, 106/107, 109, 110, 111A, 113, 114, 115, 117, 118, 120A, 121, 122, 123, 125, 126, 127, 127A, 128, 129, 132, 133, 134, and 134A.

A 7

PART I. (GENERAL) -- CEYLON GOVERNMENT GAZETTE -- AUG. 11, 1933

On Monday, October 23, 1933.

Molpe: 134B, 135, 136, 137, 138, 139, 141, 144, 147, 150, 151, 152, 153, 153A, 154, 154A, 158, 159, 160, 162, 164, 165, and 166.

On Wednesday, October 25, 1933.

Katubedda : 9, 13, 18, 21, 24, 24c, 26, 26A, 27, 29, 30, 32, 33, 35, 37A, 38, 38A, 38B, 39, 40, 42A, 44, 45, 45A, 47, 47A, 50, 52, 53, 56, 57, and 58.

On Thursday, October 26, 1933.

Katubedda : 57A, 61, 63, 65, 67, 68, 71, 71B, 74A, 75, 76B, 84, 85, 85A, 86, 87A, 89, 89A, 89B, 97, 107, 108, 110, 110A, 111, 113, 115, 126, 132, 133, 135A, and 136.

On Friday, October 27, 1933.

Katubedda : 143, 151, 151A, 154, 155, 157, 160, 162B, 163, 168, 169, 173, 176, 180A, 181, 181A, 186, 186A, 187, 190, 192, 195, 196, 199, 200, 201, and 202.

Idama Division.

On Monday, September 4, 1933.

Uyana : 2, 8, 20, 22, 23A, 27, 44A, 77, 78A, 82, 87, 93/93A, 104, 109, 109A, 111A, 135, and 136.

On Tuesday, September 5, 1933.

Uyana : 147, 154, 155, 155a, 155b, 158a, 160, 166, 168, 170, 172, 174, 177b, 178, 180, 181, and 183.

On Thursday, September 7, 1933.

Uyana : 184, 186, 186A, 186B, 188, 189, 190, 191A, 191B, 193, 195, 196, 196A, 197, 198, 198A, and 199.

On Friday, September 8, 1933.

Uyana : 200, 202, 202A, 204, 208A, 211, 214, 215, 216, 218, 219, 219B, 220, 227, 230.

On Monday, September 11, 1933.

Uyana: 233, 233A, 234, 238, 246, 249, 257A.

On Tuesday, September 12, 1933.

Uyana : 262, 260/263, 270, 300/301, 342, 344, 350, 368, 371, 393A.

On Thursday, September 14, 1933..

Idama : 12, 12A, 19, 26, 31, 51, 67, 68, 70, 71, 84, 86, 90, 133, 134, 135, 201, and 219.

On Friday, September 15, 1933.

Idama : 271, 279, 280, 281, 284, 285, 302, 307, 308, 311, 312/313, 316, 317, and 320.

Moratuwelle Division.

On Monday, September 4, 1933.

Moratuwelle : 16, 17, 27, 167, 168, 169, 196, 196A, 196B, and 197Δ .

On Tuesday; September 5, 1933.

Moratuwelle : 201, 207, 208, 209, 211, 216, 222, 228, 229, 242. On Wednesday, September 6, 1933.

Moratuwelle: 255, 260, 266a, 271, 284, 288, 294, 322, 342a, 346, 358, 358a, 363a.

On Friday, September 8, 1933.

Moratuwelle: 367, 367D, 367F, 367E, 367E 1, 367E 2, 367E 3, 367E 4, 367E 5, 367A, 369/370, 367B, 371/372, and 368.

On Monday, September 11, 1933.

Moratuwelle : 373, 398, 399, 401, 403, 405, 413A, 419A, 422B, 423, 426A, 428, and 430A,

On Tuesday, September 12, 1933.

Moratuwelle : 445, 445A, 447, 448, 449, 451, 466A, 469, 470, 477, 480, 481, 482, and 485.

On Wednesday, September 13, 1933.

Moratuwelle: 501, 502, 504, 505, 505A, 506, 514, 516, 527, 539, 541, 548, 579, 579B, and 579A.

On Friday, September 15, 1933.

Moratuwelle: 597, 597A, 597B, 603/604, 609, 623, 632, 633A, 639A, 640, and 641A.

On Monday, September 18, 1933.

Koralawelle: 10, 10A, 11, 12, 17A, 19, 21, 21A, 24, 26, 27, 28, 29/32, 33A, 33B, 34, 34A, 35, 36, 38, and 48.

On Tuesday, September 19, 1933.

Koralawelle : 102/103A, 103, 106, 115, 117A, 120, 122, 123, 124, 125, 125A, 132, 132A, 133, 134, and 140.

On Wednesday, September 20, 1933.

Koralawelle : 145, 147, 147A, 150, 152, 155, 157, 163, 163A, 165, 166, 167, 175, 177, 169, 173, and 174.

On Friday, September 22, 1933.

Koralawelle: 181, 182, 183, 185, 185A, 185B, 186, 190, 191, and 196.

On Monday, September 25, 1933.

Koralawelle : 201, 202, 203, 208, 210, 215, 216, 215A, - and 218.

On Tuesday, September 26, 1933.

Koralawelle : 227, 229, 232, 233/233A, 234, 238, 241,242-254, 258, 259, 262, and 264A.

On Wednesday, September 27, 1933.

Koralawelle: 267, 276, 281; 287, 288, 292, 293, 299, 300/301, 301A, 306, 307, 308, and 309.

On Friday, September 29, 1933.

Koralawelle : 313, 315, 318, 321, 322, 324, 337, 338, 340, 341, 343, 345, 347, and 348.

On Monday; October 2, 1933.

Koralawelle : 352, 355, 359, 365, 369, 373A, 375, 381, 382/383, 381A, 386, and 387.

On Tuesday, October 3, 1933.

Koralawelle : 395A, 397, 399, 401, 401A, 402A, 403, 403A, 405, 406, and 407.

On Wednesday, October 4, 1933.

Koralawelle : 411, 412, 413, 414, 415, 416, 417, and 418.

On Friday, October 6, 1933.

Koralawelle : 427A, 427B, 431, 433, 433A, 434/437, 438, 440, 437A, and 441.

On Monday, October 9, 1933.

Koralawelle : 444, 447, 454A, 456, 469/470, 471, 472, 473, 474, 474A, 474B, 474C, and 474D.

On Tuesday, October 10, 1933.

Koralawelle : 475, 475A, 478, 484, 485, 486, 487, 488, 490, 491A, 492/493, 495, and 496.

On Wednesday, October 11, 1933.

Koralawelle: 499, 500/501, 504, 504A, 504B, 521, 524, 524A, and 528.

On Friday, October 13, 1933.

Koralawelle : 531, 532, 536, 537, 538/539/540, 553, 554, 558a, 561, and 561 \mathbf{B} .

On Monday, October 16, 1933.

Koralawelle: 589, 585/592, 601, 601A, 602A, 605A, 606-612, 619, and 636.

On Tuesday, October 17, 1933.

Koralawelle : 658, 659, 667, 670, 671, 672, 673, 674, 673r, 676, and 678.

On Wednesday, October 18, 1933.

Koralawelle: 693, 695, 700, 716, 717, 717A, 720, 720A, and 724.

On Friday, October 20, 1933.

Koralawelle: 728, 729, 730, 732, 743, 748, 750, 753, 756/757, 759, and 761.

ROAD COMMITTEE NOTICES.

Rambadagalla-Keppitigala Estate Road.

NOTICE is hereby given in terms of section 5 of "The Estate Roads Ordinance, 1902," that a proposal having been made to include the under-mentioned estate among the estates liable for assessment for the above road, the Provincial Road Committee, will on August 19, 1933, at 10.30 A.M., at the Kurunegala Kachcheri, proceed to redefine the limits of the district to include this estate, and at the same time and place the Committee will take evidence, if necessary, and receive and consider objections and suggestions :--

Ist to 4th section, 3½ miles.Proprietors or Agents.Estates.Mr. A. C. G. Wijekoon . . Lower Woodsley... 73

C. HARRISON-JONES, Provincial Road Committee's Office, Kurunegala, July 28, 1933. -

Mallawapitiya-Rambadagalla Branch Road.

NOTICE is hereby given in terms of section 6 of "The Branch Roads Ordinance, 1896," that a proposal having been made to include the following estates among the estates liable for assessment for the above road, the Provincial Road Committee will on August 19, 1933, at 10.30 A.M. at the Kurunegala Kachcheri proceed to redefine the limits of the district to include these estates, and at the same time and place the Committee will take evidence, if neces-sary, and receive and consider objections and suggestions :-

and the second		·	the states	2.11
lst to 23rd se	ection, 11½ mi	les.	1. A.	_^ ¥
Proprietor or Agent.	Estate.	· · · ·	Acrea	ge.
Mr. D. C. Wijewardena . To	elambugolla yangodella	and Di	vi-	50
lst to 24th s	ection, 12 mil	es.		
Banneka Mudiyanselage		· .	2	
	ebellegodawat gewatta, watta, Gedera	Berayag	ge-	
	Kuratiyawat		••	25
lst to 18th sec	tion, 13.75 m	iles.	· .	
Mr. A. C. G. Wijekoon. Lo	ower Woodsle	y	••	73
			×	

C. HARRISON-JONES. Provincial Road Committee's Office, Chairman. Kurunegala, July 28, 1933.

Rambadagalla-Keppitigala Estate Road.

THE report of the Local Committee of the above road having been received, notice is hereby given that, in accord-ance with the provisions of the 19th section of "The Estate Roads Ordinance, 1902," the Provincial Road Committee will on August 19, 1933, at 10.30 A.M., at the Office of the Government Agent, Kurunegala, after hearing objections, if any, adopt, alter, modify, or confirm such report, and will proceed to assess in the manner prescribed by the said section the proportion due by each estate for the recovery of the private contributions for repairs to flood damages (1932 - 33).

The Local Committee have recommended that the following estates should be assessed for the sections and on the acreage stated opposite to each :

Government moiety Private contributions	Rs. 140.04 Rs. 140.04
1st to 2nd sect	ion, 2 miles.
Proprietors or Agents.	Estates. Acreage.
Messrs. James Finlay & Co.	. Ogodapola 132
lst to 4th secti	on, 3 ¹ / ₄ miles.
Mr. E. L. Ebrahim Lebbe Maril	car Nella Oola 300
	Marlbe 586
Do	. Keppitigala . 708
	Field View 200
Mr. A. C. G. Wijekoon	Lower Woodsley 73

C. HARRISON-JONES. Provincial Road Committee's Office, Chairman. Kurunegala, July 28, 1933.

Parakaduwa-Hemmingford Branch Road.

IN terms of section 14 of the Branch Roads Ordinance, No. 14 of 1896, I do hereby give notice of my intention to hold a General Meeting of the proprietors or resident managers of the estates interested in the Parakaduwa-Hemmingford Branch road, in the District of Ratnapura, Province of Sabaragamuwa, for the purpose of electing a Local Committee, which shall consist of not less than three nor more than five members, to perform the duties imposed upon such committee by the said Ordinance, for the next two years, namely, from August 11, 1933, to August 11, 1935.

The General Meeting shall consist of such number of proprietors or resident managers within the district as shall

represent not less than one third of the acreage. The meeting will be held at Parakaduwa Tennis Club, on Monday, August 14, 1933, at 9 A.M.

Ratnapura, July 31, 1933.

N. J. LUDDINGTON.

Provincial Road Committee's Office, Chairman.

TRADE MARK NOTICES.

Trade Marks Renewed.

Trade Mark	Advertised in Gazette.				
No.	No. of		Propriet	ors.	Clas
	606911.8.1				
	606911. 8.				31
	607018.8.1 70428.8.1				¥ :
	705112. 9.1	1919 The I	eyland and	Birming.	14
90.07	500Å 14 11	han	1 Rubber Qo	JIMa .	
2087	706414.11.	1919 Calife		Corpora	
2098.	7065 21.11.			ns. Ltd.	
2119.	7069. 5.12.1	1919The S	ydney Ross	Co	
2173.	.708827.2.1			Corpora	
2174	708827. 2.	tion 1920 The N		Co. Ltd	
	71027.5.1				
2251.	710811. 6.1			eral Elec-	
2260	711118. 6.		e Co. Inc. do.		e 8-
	711225. 6.1		do.		υæ

Registrations Expired

598606521. 7.1905Horlicks Malted Milk Com-	
	12
599606728. 7.1905. Appleton, Machin & Smiles,	` -n .
	42
2194709319. 3.1920Simmons Hardware Co.	12
2077706414.11.1919 do.	13
2078706414.11.1919 do.	40
2079706414.11.1919 do 13 &	50
2080706414.11.1919 do.	13
2081706414.11.1919 do	50È
2082706414.11.1919 do.	12
2140707423.12.1919 do.	12
20397042 8. 8.1919J. & E. Atkinson, Ltd.	4 8
2043704415. 8.1919Samson Tractor Company	6
2141707423.12.1919Scripps Booth Corporation	22
2047704829. 8.1919. American Chiele Co.	42
2152707923. 1.1920. Anglodol, Ltd.	18
2161708130: 1.1920General Motors Corporation	22
2162708130, 1.1920 do.	22
216970826. 2.1920 do 2	22:
21687082 6. 2.1920General Motors Truck Co.	22

Registrar-General's Office J.C. W. ROCK Čolombo, Aŭgust 2, 1933. Registrar of Trade Marks.

NOTICE is hereby given that any person who has grounds of objection to the registration of the following Trade Mark may, within two months from the date of this Gazette, lodge Notice of Opposition on Form T. M. No. bearing an uncancelled or impressed stamp of Rs. 20. The period for lodging Notice of Opposition may be enlarged, by the Registrar if he thinks fit and upon such terms as he may direct.

(1) Trede Mark No. 5,719. (2) Date of Receipt : January 10, 1933. (3) Applicant (Proprietor of the Trade Mark): ABDUL AZEEZ MOHAMED AWOOF, No. 110. Receipt :-Mark): Third Cross street, Colombo; merchant. (4) Class 17. (5) Goods : All goods included in class 17. (6) Representa-tion of the Trade Mark :

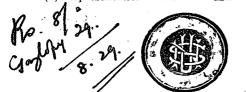


Registrar-General's Office, J. C. W. ROCK: Colombo, July 11, 1933. Registrar of Trade Marks.

NOTICE is hereby given that any person who has grounds of objection to the registration of the following Trade Mark may, within two monthe from the date of this Gazette, lodge Notice of Opposition on Form T. M. No. 7 bearing an uncancelled or impressed stamp of Rs. 20. The period for lodging Notice of Opposition may be enlarged by the Registrar if he thinks fit and upon such terms as he may direct.

1263


 Trade Mark No. 5,819. (2) Date of Receipt : July 7, 1933. (3) Applicant (Proprietor of the Trade Mark): MAHAPPUHAMILLAGE DON WILLIAM, c/o The United Stores, Nakiadeniya ; manufacturer. (4) Class : 3.
 (5) Goods : A pain destroying balm for human use.
 (6) Representation of the Trade Mark :



Registrar-General's Office, Colombo, July 25, 1933. J. C. W. Rock, Registrar of Trade Marks.

NOTICE is hereby given that any person who has grounds of objection to the registration of the following Trade Mark may, within two months from the date of this *Gazette*, lodge Notice of Opposition on Form T. M. No. 7 bearing an uncancelled or impressed stamp of Rs. 20. The period for lodging Notice of Opposition may be enlarged by the Registrar if he thinks fit and upon such terms as he may direct.

(1) Trade Mark No. 5,821. (2) Date of Receipt : July 7, 1933. (3) Applicant (Proprietor of the Trade Mark): GENERAL MOTORS CORPORATION (a corporation organized under the laws of the State of Delaware), Detriot, Michigan, United States of America; manufacturers. (4) Address for service in the Island : C/o Julius & Creasy, Prince street, Fort, Colombo. (5) Class : 22. (6) Goods : Automobiles, their structural parts and accessories such as are included in this class. (7) Representation of the Trade Mark :



This trade mark is to be associated with the trade mark No. 2161 under section 24.

Registrar-General's Office, Colombo, August 9, 1933. J. C. W. Rock, Registrar of Trade Marks.

1264