

THE

CEYLON GOVERNMENT GAZETTE

No. 8,210 – FRIDAY, MARCH 27, 1936.

Published by Authority.

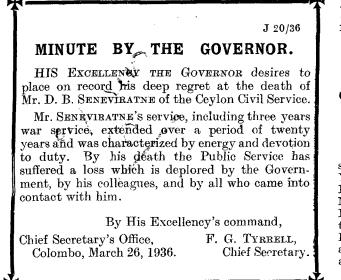
PART I.-GENERAL.

(Separate paging is given to each Part in order that it may be filed separately.)

		PAGE				PAGE
Minutes by the Governor		544	"Excise Ordinance" Notices	••	••	561
Proclamations by the Governor	••	544	Sales of Toll and Other Rents	••	••	<u> </u>
Appointments by the Governor	••	545	Trade Mark Notifications	••	••	561
Appointments, &c., of Registrars	••		Local Government Notices	••	••	562
Government Notifications	••	547	Road Committee Notices		••	564
Revenue and Expenditure Returns	••	-	Municipal Council Notices	••	••	572
Currency Commissioners' Notices	••	556	Patents Notifications	••	••	<u> </u>
Notices calling for Tenders Sales of Unclaimed and Unserviceable Artic	 Jog ko	557	Notices to Mariners		••	
Unofficial Announcements		558	Meteorological Returns			
Miscellaneous Departmental Notices	••		Books registered under Ordinand		1885	

PRINTED AT THE CEYLON GOVERNMENT PRESS, COLOMBO.

543- J. N. 53875- 7 (3/36)



PROCLAMATIONS BY THE GOVERNOR.

H./Y. A. BY HIS EXCELLENCY THE GOVERNOR.

A PROCLAMATION.

R. E. Stubbs.

WHEREAS by a declaration dated March 18, 1936, the proper authority, to wit, the Chairman, Urban District Council, Anuradhapura, declared that the area described in the schedule hereto annexed shall be a "diseased locality" within the meaning of "The Quarantine and Prevention of Diseases Ordinance, 1897," and the regulations made thereunder.

Now know Ye that We, the Governor, by virtue of the powers in Us vested by Article 93 of the Ceylon (State Council) Order in Council, 1931, do hereby confirm the said declaration dated March 18, 1936, in accordance with the regulations made under "The Quarantine and Prevention of Diseases Ordinance, 1897," and published in the *Supplement to the Government Gazette* No. 7,481 dated August 28, 1925, and do hereby declare that the area described in the schedule hereto shall, until further notice in terms of the said regulations, be a "diseased locality" for the purposes and within the meaning of the said Ordinance and the regulations made thereunder.

By His Excellency's command,

G. M. RENNIE, Secretary to the Governor.

Galle, March 23, 1936.

GOD SAVE THE KING.

Schedule.

The area in Anuradhapura town bounded as follows :---North : Cameron road.

East : Market and Kurunegala roads.

South: Ottupallam irrigation channel and Chittambalam road.

West : Cameron road and Hindu Temple road.

A. L. 33/35

BY HIS EXCELLENCY THE GOVERNOR.

A PROCLAMATION.

R. E. Stubbs.

KNOW Ye that by virtue of the powers in Us vested by section 5 of the Forest Ordinance, 1907, We, the Governor of Ceylon, do by this Proclamation declare that the land bounded by the limits set forth in the schedule hereto and declared the property of the Crown by orders under the Waste Lands Ordinances, 1897 to 1903, and the Land Settlement Ordinance, 1931, published in the *Gazette* of February 6, 1931, of March 6, 1931, and of May 4, 1934, respectively, shall be a reserved forest from and after the first day of May, 1936.

By His Excellency's command,

G. M. Rennie,

Secretary to the Governor.

Galle, March 23, 1936.

GOD SAVE THE KING.

SCHEDULE.

The land called or known as Pelwehera forest reserve, situated in the villages of Pelwehera Kandalama, and Yakkuragala in Wagapanaha Pallesiya pattuwa and Kudarotawewa and Inamalawa in Inamalawa korale of Matale North division of the Matale District, in the Central Province, comprising lots 1 to 6 in F. S. P. P. 43; containing in extent 4,759 acres and 7 perches exclusive of Bellanne-oya, Mirisgoni-oya, Navagolla-oya, and all roads and paths retained for the use of the public; and bounded as follows :—

Block A comprising lots 2 to 6 in F. S. P. P. 43.

North by Inamalawakele, Crown, Maharotawewakele alias Dambagasnawalakele, Crown, and the village limit cf Bellanoya.

East by the village limit of Kumbukkandawala, Kandalamamukalana, Crown, and Yakkuragalamukalana, Crown.

South by Yakkuragalamukalana, Crown, Kandalamamukalana, Crown, and Pelweheramukalana, Crown. West by Pelweheramukalana, Crown, and Inamalawa

West by Pelweheramukalana, Crown, and Inamalawa-kele, Crown.

Block B comprising lot 1 in F. S. P. P. 43.

North by Welenemukalana alias Pelweheramukalana, Crown.

East by the Kandy-Trincomalee main road.

South by Welenemukalana alias Pelweheramukalana, Crown. West by the village limits of Pallegama and Kotakittige-

west by the vinage limits of Fallegama and Kotakituge-

A. L. 33/35

BY HIS EXCELLENCY THE GOVERNOR.

A Proclamation, R. E. Stubbs.

KNOW Ye that by virtue of the powers in Us vested by section 5 of the Forest Ordinance, 1907, We, the Governor of Ceylon, do by this Proclamation declare that the land bounded by the limits set forth in the schedule hereto and declared the property of the Crown by orders under the Waste Lands Ordinances, 1897 to 1903, published in the *Gazette* of February 20, 1931, and of March 6, 1931, respectively, shall be a reserved forest from and after the first day of May, 1936.

By His Excellency's command,

G. M. RENNIE, Secretary to the Governor.

Galle, March 23, 1936.

GOD SAVE THE KING.

SCHEDULE.

The land called or known as Inamalawa forest reserve, situated in the villages of Digampataha, Avudangawa, Nagalawewa, and Inamalawa in Inamalawa korale of Matale North division of the Matale District, in the Central Province, comprising lots 1 to 6 in F. S. P. P. 44; containing in extent 4,912 acres 1 rood and 23 perches exclusive of all roads and paths retained for the use of the public; and bounded as follows :—

Block A comprising lots 1, 3 to 6 in F. S. P. P. 44.

North by the North-Central Province boundary and Anketugalemukalana, Crown.

East by the Kandy-Habarana main road, the village limit of Digampataha, Galpottawalamukalana, Crown, and the village limits of Henwalayagama, Kibissa, and Potana.

South by Kalugalamukalana, Crown, Manawemukalana, Crown, and Ehetullawewamukalana, Crown.

West by Ehetullawewamukalana, Crown, and the North-Central Province boundary.

Block B comprising lot 2 in F. S. P. P. 44.

East by the Kandy-Habarana main road and on all other sides by Anketugalemukalana, Crown.

ÅPPOINTMENTS, &c., BY THE GOVERNOR.

No. 142 of 1936,

HIS EXCELLENCY THE GOVERNOR has been pleased to make the following appointments :---

J 76/35

Mr. P. M. RENISON to be Additional Private Secretary to His Excellency the Governor from March 19, 1936, until further orders.

J 40/34

Mr. T. A. HODSON, Government Agent, Central Province, to be, in addition to his own duties, Chairman, Municipal Council, Kandy, and Local Authority under the Petroleum Ordinance within the limits of the Kandy Municipality, from March 16, 1936, until further orders.

J 66/35

Mr. W. J. L. ROGERSON to be Government Agent, North-Western Province; Fiscal, North-Western Province; Additional District Judge, Kurunegala; Member of the Board of Health, North-Western Province; and Local Authority under the Petroleum Ordinance for the North-Western Province, from March 16, 1936, until further orders.

J 96/35 Mr. L. S. B. PERERA, Cadet, Kalutara Kachcheri, to act, in addition to his own duties, as Office Assistant, Kalutara Kachcheri, from April 6 to May 4, 1936, both days inclusive.

j 42/35

Mr. J. T. PARAMANATHAN, Chief Clerk, Nuwara Eliya Kachcheri, to be in addition to his own duties, Extra Office Assistant, Nuwara Kiya Kachcheri, from March 18 to 21, 1936, inclusive.

J 5/35

Mr. J. W. H. O'REGAN, Castet, Colombo Kachcheri, to be, in addition to his own duties, an Additional Police Magistrate, Colombo, from March 23, 1936.

Mr. E. RODRIGO to act as Director of Agriculture from March 17, 1936, until forther orders.

I 903/35

I 130/35

Mr. D. B. ELLEPOLA to be an Assistant Settlement Officer under section 3 (1) of the Land Settlement Ordinance, 1931, from March 21, 1936, until further orders.

Mr. S. A. PAKEMAN, Professor of History and Economics, to act, in addition to his own duties, as Principal, University College, with effect from March 19, 1936, during the absence of Professor R. MARRS on leave, or until further orders.

I 35/36

I 304/36

Mr. E. J. CHRISTOFFELSZ, Superintendent of Excise, to act as Assistant Commissioner of Excise, Southern Division, Kalutara, during the absence on leave of Mr. -D. DE KRETSER, from March 16, 1936, until the resumption of duties by that officer.

I 35/36

Mr. C. W. NICHOLAS, Superintendent of Excise, City Circle, to be Superintendent of Excise, Headquarters, Colombo, from March 14, 1936.

I 35/36

Mr. D. V. ATTAPATTU, Superintendent of Excise, Colombo District Circle, to be in charge of Colombo City Circle, from March 13, 1936. Mr. E. G. M. LOCKHART, Excise Inspector, to act as Superintendent of Excise, Colombo District Circle, from March 12, 1936, until further orders.

I 35/36

Mr. E. J. SINNATAMBY, Superintendent of Excise, Kandy, to act as Assistant Commissioner of Excise, Central Division, Kandy, during the absence on leave of Mr. H. E. D. BANDARANAYAKE, from April 9 to May 6, 1936.

I 35/36

N 18/36

Mr. G. W. EKANAYAKE, Excise Inspector, to act, in addition to his own duties, as Superintendent of Excise, Kandy, in place of Mr. E. F. SINNATAMBY, from April 9 to May 6, 1936.

By His Excellency's command,

Chief Secretary's Office, Colombo, March 25, 1936.

F. G. TYRRELL, Chief Secretary.

No. 143 of 1936.

HIS EXCELLENCY THE GOVERNOR has been pleased to approve the retirement of Lieutenant-Colonels GERALD OWEN HUNT, GEORGE AUGUSTUS STEVENSON COLLIN, M.C., V.D., and WILLIAM EDWARD VANDER-SMAGT DE ROOY from the Commands of the Ceylon Army Service Corps, Ceylon Planters' Rifle Corps, and Ceylon Engineers, with effect from March 24, 1932, May 13, 1933, and August 31, 1933, respectively, and to post them to the Reserve of their respective Corps with the rank of Colonel.

Notifications Nos. N 11/32 dated March 7, 1932, in Gazette No. 7,911 of March 11, 1932; N 11/32 dated June 9, 1932, in Gazette No. 7,930 of June 16, 1932; N 34/33 dated May 3, 1933, in Gazette No. 7,980 of May 5, 1933; and N 73/33 dated August 28, 1933, in Gazette No. 8,003 of September 8, 1933, are hereby cancelled, and the Notification N 19/36 dated January 24, 1936, in Gazette No. 8,200 of January 31, 1936, is hereby amended by the deletion of the words "honorary" and "Honorary" wheresoever they occur in that Notification in conjunction respectively with the words "colonel" and "Colonel."

By His Excellency's command,

F. G. TYRRELL,

Chief Secretary's Office, Colombo, March 11, 1936.

No. 144 of 1936.

CF 84/33

Chief Secretary.

HIS EXCELLENCY THE GOVERNOR has been pleased to appoint the Hon. Mr. L. C. DALTON to act in the office of the Chief Justice of the Island of Ceylon from April 1, 1936, until the vacancy created by the retirement of the Hon. Sir PHILIP MACDONELL shall be supplied by a new appointment or until His Excellency otherwise directs.

> By His Excellency's command, J. W. R. ILANGAKOON,

Acting Attorney-General.

Attorney-General's Chambers, Colombo, March 12, 1936.

No. 145 of 1936.

CF 89/31

HIS EXCELLENCY THE GOVERNOR has been pleased, under section 24 of the Courts Ordinance, 1889, to appoint the Hon. Mr. W. E. BARBER to be Commissioner of Assize for a part of the Second Criminal Session of

I 35/36

546

the Supreme Court for the Western Circuit to be held at Colombo from March 20, 1936, namely, from March 20 to 31, 1936, or until His Excellency otherwise directs.

By His Excellency's command,

J. W. R. ILANGAKOON, Acting Attorney-General.

Attorney-General's Chambers, Colombo, March 18, 1936.

No. 146 of 1936.

HIS EXCELLENCY THE GOVERNOR has been pleased to make the following appointments :---

CF 31/36

Mr. O. G. D'ALWIS to act as District Judge, Additional Commissioner of Requests, and Additional Police Magistrate, Kalutara, from March 27 to 29, 1936.

K 130/35

Mr. H. A. DE SILVA to be, in addition to his own duties, an Additional District Judge, Negombo, on March 25, 1936, to enable judgment to be delivered in D. C., Negombo, case No. 9,022.

K 121/35

Mr. C. A. LABROOV to act as District Judge and Additional Commissioner of Requests, Kandy, during the absence of Mr. R. F. DIAS, on March 24, 1936.

K 173/36

Mr. V. C. MODDER to act as District Judge, Nuwara Eliya, and Commissioner of Requests and Police Magistrate, Nuwara Eliya-Hatton, during the absence of Mr. W. HOLMES, from March 27 to 30, 1936.

K 129/35

Mr. S. RODRIGO to be, in addition to his other duties, an Additional District Judge, Mullaittivu, on April 3 and 4, 1936, to try P. C., Mullaittivu, case No. 13,143.

K 101/35

Mr. B. L. DRIEBERG to act as District Judge, Commissioner of Requests, and Police Magistrate, Avissawella, during the absence of Mr. S. S. J. GOONESEKERA, on March 29 and 30, 1936.

K 108/35

Mr. T. P. GOONETILLEKE to be an Additional Commissioner of Requests and an Additional Police Magistrate, Colombo, on March 20, 1936, to hear C. R., Colombo, case No. 7,351.

K 176/36

Mr. E. C. RATNAIKE to act as Commissioner of Requests and Police Magistrate, Gampaha; Additional District Judge, Negombo; and Additional Police Magistrate, Colombo and Negombo, during the absence of Mr. D. A. LEANAGE, from April 9 to 14, 1936.

K 53/36

Mr. M. H. JAVATILLEKE to act as Commissioner of Requests and Police Magistrate, Panadure, and Additional District Judge, Colombo and Kalutara, during the absence of Mr. T. F. C. ROBERTS, on March 21, 1936.

K 106/35

Mr. T. M. FERNANDO to act as Commissioner of Requests, Police Magistrate, and Additional District Judge, Chilaw, during the absence of Mr. E. V. R. SAMARAWICKREMA, on March 25, 1936. K 27/36

Mr. NIGEL I. LEE to act as Police Magistrate, Municipal Magistrate, Additional Commissioner of Requests, and Additional District Judge, Kandy, during the absence of Mr. A. R. MACDONALD, on April 1 and 2, 1936.

K 102/35

Mr. T. F. BLAZE to be an Additional Police Magistrate, Badulla, on March 23, 1936, to hear P. C., Badulla, case No. 19,532.

F 246/35

Mr. A. H. M. ISMAIL to act as Crown Counsel for the Island from March 9 to 20, 1936.

F 246/35

Mr. A. H. M. ISMAIL to be an Additional Crown Counsel for the Island from March 21, 1936, to April 3, 1936.

F 246/35

Mr. J. HOMER-VANNIASINKAM to be an Additional Crown Counsel for the Island from March 20, 1936, until further orders.

By His Excellency's command,

J. W. R. ILANGAKOON, Acting Attorney-General.

Attorney-General's Chambers, Colombo, March 21, 1936.

No. 147 of 1936.

HIS EXCELLENCY THE GOVERNOR has been pleased, under section 120 of the Criminal Procedure Code, 1898, to appoint Mr. TENNAKOON MUDIYANSELAGE TIKIRI-BANDA AMUNUGAMA to be an Inquirer for Rekopattu korale in Dambadeni hatpattu of Kurunegala District, North-Western Province, with effect from March 14, 1936.

By His Excellency's command,

J. W. R. ILANGAKOON, Acting Attorney-General.

Attorney-General's Chambers, Colombo, March 14, 1936.

No. 148 of 1936.

A 9

HIS EXCELLENCY THE GOVERNOR has been pleased, under section 11 (2) of Ordinance No. 11 of 1920, to nominate Dr. W. G. WICKRAMASINGHE, Medical Officer of Health, Health Unit, Kalutara, to be a member of each of the Urban District Councils of Kalutara and Beruwala, in place of Dr. B. C. DAS GUPTA, with effect from March 16, 1936.

> CHAS. BATUWANTUDAWE, Minister for Local Administration.

Colombo, March 17, 1936.

No. 149 of 1936.

A 10

HIS EXCELLENCY THE GOVERNOR has been pleased, under section 11 (2) of Ordinance No. 11 of 1920, to nominate Dr. V. NADARAJAH, Medical Officer of Health,

Health Unit, Matara, to be a member of the Matara Urban District Council, in place of Dr. W. G. WICKRAMA-SINGHE, with effect from March 18, 1936.

> CHAS. BATUWANTUDAWE, Minister for Local Administration.

Colombo, March 17, 1936.

No. 150 of 1936.

IT is hereby notified for general information that Col. T. Y. WRIGHT has been renominated under section 3 (2) of Ordinance No. 10 of 1930 to represent the Ceylon Estates Proprietary Association on the Board of Management of the Rubber Research Scheme (Ceylon) for a period of 3 years from April 21, 1936.

> D. S. SENANAYAKE, Minister for Agriculture and Lands.

Ministry of Agriculture and Lands, Colombo, March 17, 1936.

No. 151 of 1936.

HIS EXCELLENCY THE GOVERNOR has been pleased to appoint Mr. VINCENT LEONALD WIJEMANNE of Kalutara North to be a Notary Public throughout the judicial division of Kalutara, and to practise as such in the English language.

> G. C. S. COREA, Minister for Labour, Industry and Commerce.

Colombo, March 21, 1936.

No. 152 of 1936.

HIS EXCELLENCY THE GOVERNOR has been pleased to appoint Mr. Don MADRIS WANNIGAMA of Pallattara to be a Notary Public throughout the judicial division of Tangalla, and to practise as such in the English language.

> G. C. S. COREA, Minister for Labour, Industry and Commerce.

Colombo, March 21, 1936.

No. 153 of 1936.

HIS EXCELLENCY THE GOVERNOR has been pleased to appoint Mr. CLARENCE LLEWELLYN DE SILVA of Ran-dombe to be a Notary Public throughout the judicial division of Balapitiya, and to practise as such in the English language.

> G. C. S. COREA, Minister for Labour, Industry and Commerce.

Colombo, March 21, 1936.

GOVERNMENT NOTIFICATIONS.

N 30/36

THE DEFENCE FORCE ORDINANCE, 1910.

REGULATION under sections 9 and 12 of the Defence Force, Ordinance, 1910, made by the Officer Commanding the Troops after consultation with the Commandant and approved by His Excellency the Governor.

By His Excellency's command,

Chief Secretary's Office, F. G. TYRRELL, Colombo, March 20, 1936. Chief Secretary.

REGULATION.

The regulations of the Ceylon Defence Force published in the Government Gazette of August 24, 1934, as last amended by Notification in the Gazette of February 28, 1936, are hereby further amended as follows :

(i.) By the deletion of the sentence "In special cases the Governor may accept candidates up to 40 years of age." in lines 2 and 3 of Regulation 33 and the substitution therefor of the following :-

"The Governor may accept candidates up to 40 years of age in special cases, and candidates over 40 years of age if they have previously held Commissions with a rank not below that of Captain."

(ii.) By the addition of the following sub-paragraph immediately after sub-paragraph (e) of Regulation 248:-

"(f) Officers who have undergone an attachment to the Regular Army and obtained a satisfactory report will be exempted, on the recommendation of their Commanding Officers, from the technical sub-heads of their promotion examination from second-lieutenant to lieutenant and lieutenant to lieutenant to second-lieutenant to lieutenant to lieutenant to second the second technical second t to captain ".

F 749/34

APPLICATIONS on form General 187 (F 2) from officers in Class II. of the Clerical Service who have passed the Second Efficiency Bar for transfer to the post of Chief Clerk, Deputy Fiscal's Office, Trincomalee, will be considered if forwarded through the Head of the operations of the Second Efficiency and the Second Efficiency an applicant's Department, and received in the Secretariat on or before April 3, 1936

By His Excellency's command,

Chief Secretary's Office, Colombo, March 24, 1936. F. G. TYRRELL, Chief Secretary.

THE LABOUR ORDINANCE, No. 1 OF 1923.

Notification No. 176.

IT is hereby notified for general information that His Excellency the Governor, in pursuance of the powers conferred on him by section 9 (1) of Ordinance No. 1 of 1923, has been pleased to appoint Dr. Septimus Theodo-sius Gunasekara to be a member of the Board of Indian Immigrant Labour with effect from March 16, 1936, vice Dr. R. Briercliffe, resigned.

By His Excellency's command,

12

G. C. S. COREA,

Minister for Labour, Industry and Commerce.

Colombo, March 21, 1936.

547

L. A./G 813

THE VILLAGE COMMUNITIES ORDINANCE, No. 9 of 1924.

Order.

BY virtue of the powers in me vested by section 14A of the Village Communities Ordinance, No. 9 of 1924, I, Reginald Edward Stubbs, Governor of Ceylon, do, with the advice of the Executive Committee of Local Administration by this Order divide the subdivisions in the Chief Headmen's Divisions of Eravur-Koralai pattu, Manmunai North pattu, Manmunai South and Eruvil-Porativu pattu, Karavaku pattu, Sammanturai pattu, Akkarai pattu, Panama pattu, Wewgam pattu, and Bintenne pattu in the Batticaloa District of the Eastern Province specified in Schedule I. hereunder into wards with the local limits defined in Schedule II.

Galle, March 23, 1936.

R. E. STUBBS, Governor.

SCHEDULE I.

Eravur-Koralai Pattu.

The Koralai Pattu North Subdivision.

The Koralai Pattu Central Subdivision.

The Koralai Pattu South Subdivision. The Eravur Pattu North Subdivision.

The Eravur Pattu North Subdivision.

Manmunai North Pattu.

The Manmunai Town (outside Urban District Council limits) Subdivision.

The Manmunai North Pattu (Western portion) Subdivision.

The Manmunai North Pattu East (Northern portion) Subdivision.

The Manmunai North Pattu East (Southern portion) Subdivision.

Manmunai South and Eruvil-Porativu Pattu.

The Manmunai South Pattu (Eastern portion) and Eruvil Pattu Subdivision.

The Manmunai South Pattu (Western portion) Subdivision.

The Porativu Pattu Subdivision.

Karavaku Pattu.

The Karavaku Pattu North Subdivision.

The Karavaku Pattu West Subdivision.

The Karavaku Pattu South Subdivision.

The Karaitivu Subdivision.

The Nintavur Pattu Subdivision.

Sammanturai Pattu.

The Sammanturai Pattu (excluding the Sanitary Board limits of Sammanturai and the Police Headmen's divisions of Irakkamam and Varipathanchenai) Subdivision. The Irakkamam Subdivision.

Akkarai Pattu.

The Akkarai Pattu North Subdivision. The Akkarai Pattu Central Subdivision. The Akkarai Pattu South Subdivision.

Panama Pattu.

The Panama Pattu Subdivision.

Wewgam Pattu.

The Uda and Meda Palata Subdivision. The Yati Palata Subdivision.

Bintenne Pattu.

The Bintenne Pattu North Subdivision. The Bintenne Pattu South Subdivision.

SCHEDULE II.

The Koralai Pattu North Subdivision.

Ward No. 1 (a portion of the Police Headman's division of Mankerni).—Area bounded on the north by a cart track leading from near $25\frac{3}{4}$ milepost on the Batticaloa-Trincomalee road eastwards to the sea; east by sea; south by Kaduwakarai-odai; and west by the Batticaloa-Trincomalee road leading from the old ferry to the $25\frac{3}{4}$ milepost.

Ward No. 2 (the remaining portion of the Police Headman's division of Mankerni).—Area bounded on the north by a cart track near 304 milepost on the Batticaloa-Trincomalee road leading eastwards to the sea and westwards to the junction with the old cart track from near 26² milepost on the Valaichenai-Punanai road and on to Uppalam; east by sea; south by the northern boundary of Ward No. 1, the portion of the Batticaloa-Trincomalee road lying between the 25³/₄ milepost and the 22nd milepost and the portion of the Valaichenai-Punanai road lying between the 22nd and the 26³/₄ mileposts; and west by Pakilapattu-aru and the old cart track from near 26³/₄ milepost on the Valaichenai-Punanai road up to the junction with the old cart track from near the 28th milepost on the Batticaloa-Trincomalee road and by the cart track leading towards small quoin up to the point where it meets Pakilapattu-aru.

Ward No. 3 (a portion of the Police Headman's division of Vakarai).—Area bounded on the north by the old cart track from near the 43rd milepost on the Batticaloa-Trincomalee road leading westwards to the Province boundary; east by Panichankerni-aru and sea; south by the northern boundary of Ward No. 2, Pakkilapattuaru and the cart track leading towards small quoin; and west by Province boundary.

Ward No. 4 (another portion of the Police Headman's division of Vakarai).—Area bounded on the north by the southern boundary of the premises of the Vakarai Circuit bungalow near 37th milepost on the Batticaloa-Trincomalee road and old cart track from near 37¹/₄ milepost leading westwards to Panichankerni-aru; east by Panichankerni-aru; south by Panichankerni-aru; and west by Panichankerni-aru.

Ward No. 5 (the remaining portion of the Police Headman's division of Vakarai).—Area bounded on the north by the old cart track from near $40\frac{1}{4}$ milepost on the Batticaloa-Trincomalee road leading eastwards to the sea and westwards to Panichankerni-aru; east by sea; south by the northern boundary of Ward No. 4; and west by Panichankerni-aru.

Ward No. 6 (a portion of the Police Headman's division of Kathiraveli).—Area bounded on the north by the old cart track from near 434 milepost on the Batticaloa-Trincomalee road leading eastwards to the sea and the old cart track from the 43rd milepost leading westwards towards the Province boundary; east by sea; south by the northern boundary of Ward No. 5; and west by Panichankerni-aru.

Ward No. 7 (the remaining portion of the Police Headman's division of Kathiraveli).—Area bounded on the north by district boundary (Verugal-ganga); east by sea; south by the northern boundaries of Wards Nos. 3 and 5; and west by the Province boundary.

The Koralai Pattu Central Subdivision.

Ward No. 1.—The area within the village boundaries of Mylankarachai and Nasivantivu which form part of the Police Headman's division of Valaichenai (Tami!).

Ward No. 2 (a portion of the Police Headman's division of Valaichenai (Tamil)).—Area bounded on the north by Valaichenai-aru; east by odai between Valaichenai and Pethalai near $2\frac{1}{4}$ milepost on the Pethalai-Kalkudah road and Vempu; south by a lane from near $19\frac{1}{4}$ milepost on the Batticaloa-Valaichenai road leading eastwards to Vempu; and west by the Batticaloa-Valaichenai road.

Ward No. 3 (the remaining portion of the Police Headman's division of Valaichenai (Tamil)).—Area bounded on the north by Valaichenai-aru; east by lane near $1\frac{1}{2}$ milepost on the Valaichenai-Kalkudah road to Valaichenaiaru and Vempu; south by Vempu; and west by odai, being the eastern boundary of Ward No. 2.

Ward No. 4.—The area within the limits of the Police Headman's division of Valaichenai (Muslim).

Ward No. 5.—The area within the limits of the Police Headman's division of Kalkudah.

Ward No. 6.—Area within the limits of the Police Headman's division of Vakaneri.

Ward No. 7 (a portion of the Police Headman's division of Oddaimavadi).—Area bounded on the north by Valaichenai-aru and Valaichenai Muslim village; east by Valaichenai Muslim village; south by the northern boundary of Ward No. 8; and west by the Valaichenai-aru.

Ward No. 8 (the remaining portion of the Police Headman's division of Oddaimavadi).—Area bounded on the north by the sandy lane running eastwards from Valaichenai-aru to the Old Oddaimavadi road; east by Valaichenai Muslim and Miravodai Tamil villages; south by Miravodai Muslim village; and west by the Valaichenai-aru.

Ward No. 9.—Area within the limits of the Police Headman's division of Miravodai (Muslim).

Ward No. 10.—Area within the limits of the Police Headman's division of Miravodai (Tamil).

Ward No. 11.—Area within the limits of the Police Headman's division of Kallichchai.

The Koralai Pattu South Subdivision.

Ward No. 1.—Area within the limits of the Police Headman's division of Murakkoddanchenai.

Ward No. 2 (a portion of the Police Headman's division of Santiveli).—Area bounded on the north by a sandy lane from near 15¼ milepost on the Batticaloa-Trincomalee road, eastwards to the railway line and a line westwards along Teeveli tank bund and round the tank; east by the railway line; south by a line drawn through the 14th milepost on the Batticaloa-Trincomalee road eastwards to meet the railway line and westwards to the jungle which is the western limits of the Police Headman's division of Santiveli; and west by jungle which is the western boundary of the Police Headman's division of Santiveli.

Ward No. 3 (the remaining portion of the Police Headman's division of Santiveli).—Area bounded on the north by the sandy lane from a point at the junction of the lane from $15\frac{1}{4}$ milepost meeting the railway line, drawn eastwards to the sea; east by the sea; south by the continuation of the line drawn from the 14th milepost on the Batticaloa-Trincomalee road eastwards to the sea; and west by the railway line.

Ward No. 4 (a portion of the Police Headman's division of Kiran).—Area bounded on the north by the lane to the railway line eastwards from the 16th milepost on the Batticaloa-Trincomalee road and westwards to the Korakkallimadu ferry; east by the railway line; south by the northern limits of Ward No. 2; and west by the Theeveli tank bund and lake.

Ward No. 5 (a portion of the Police Headman's division of Kiran).—Area bounded on the north by the Thona near the estate of the Kalkudah Estates Company leading eastwards to the sea, and a line drawn westwards from the Thona to about $17\frac{1}{2}$ milepost; east by the sea; south by a portion of the eastern limits of Ward No. 6, the ralway line and the sandy lane to the sea; and west by the Batticaloa-Trincomalee road.

Ward No. 6 (the remaining portion of the Police Headman's division of Kiran).—Area bounded on the north by the northern limits of the Police Headman's division of Kiran (a lane leading from near 17½ milepost on the Batticaloa-Trincomalee road westwards to Kinnayadi and Anasuddapottanai); east by the railway line Batticaloa-Trincomalee road and lane past Kidachettaveli; south by the northern limits of Ward No. 4; and west by the western limits of the Police Headman's division of Kiran.

Ward No. 7.—Area within the limits of the Police Headman's division of Perillaveli that falls within Koralai pattu.

The Eravur Pattu North Subdivision.

Ward No. / Area within the limits of the Police Headman's division of Chenkaladi.

Ward No. div_Area within the limits of the Police Headman's d'o. ion of Kommaturai.

Ward No. 3.—Area within the limits of the Police Headman's division of Kaluvankerni.

Ward No. 4.—Area within the limits of the Police Headman's division of Perillaveli which lies within Eravur pattu.

Ward No. 5 (a portion of the Police Headman's division of Vantarumulai).—Area bounded on the north by the southern limits of the Police Headman's division of Kaluvankerni; east by the eastern limits of the Police Headman's division of Vantarumulai; south by the Batticaloa-Trincomalce road; and west by the District Road Committee road continued as Village Committee road up to the southern limits of the Police Headman's division of Kaluvankerni.

Ward No. θ (the remaining portion of the Police Headman's division of Vantarumulai).

Ward No. 7 (a portion of the Police Headman's division of Sittandi).—Area bounded on the north by the southern boundary of the Police Headman's division of Murakkoddanchenai; east by the western boundary of the Police Headman's division of Vantarumulai; south by the Batticaloa-Trincomalee road and the Village Committee road leading to the Sittandi Temple; and west by the Village Committee road from Sittandi Temple meeting the southern limits of the Police Headman's division of Murakkoddanchenai.

Ward No. 8 (the remaining portion of the Police Headman's division of Sittandi).

The Eravur Pattu South Subdivision.

Ward No. 1.—Area within the limits of the Police Headman's division of Thannamunai.

Ward No. 2.—Area within the limits of the Police Headman's division of Mylampaveli.

Ward No. 3.—Area within the limits of the Police Headman's division of Arumugathankudiyiruppu.

Ward No. 4.—Area within the limits of the Police Headman's division of Pankudaveli.

Ward No. 5.—Area within the limits of the Police Headman's division of Rugam.

Ward No. 6 (portions of the Police Headmen's divisions of Eravur 1 and 3 which lie outside the Sanitary Board limits of Eravur).—Area bounded on the north by sea; east by the western limits of the Police Headman's division of Arumugathankudiyiruppu; south by the limits of the Eravur Sanitary Board; and west by the Punnakudah road.

Ward No. 7 (portions of the Police Headmen's divisions of Eravur 3 and 4 which lie outside the Eravur Sanitary Board limits).—Area bounded on the north by sea; east by Punnaikudah road; south by the northern limits of the Police Headman's division of Kommaturai and the Eravur Sanitary Board limits; and west by the eastern limits of the Police Headmen's divisions of Vantharumulai and Kaluvankerni.

The Manmunai Town (outside Urban District Council Limits) Subdivision.

Ward No. 1 (a portion of the Police Headman's division of Kokkuvil).—Area bounded on the north by sea; east by the western boundaries of Palameenmadu and Kokkuvil villages; south by the Batticaloa-Trincomalee road; and west by the eastern boundary of Eravur pattu.

Ward No. 2 (a portion of the Police Headman's division of Amirthakali).—Area bounded on the north by sea; east by the Batticaloa lagoon and Urban District Council boundary road; south by the northern boundary of Kokkuvil village; and west by the eastern boundary of Satturukondan village.

Ward No. 3 (a portion of the Police Headman's division of Kokkuvil).—Area bounded on the north by the southern boundary of Palameenmadu and Karuveppankerni villages; east by the sandy lane and a straight line drawn northwards as far as Karuvappankerni; south by the Batticaloa-Trincomalee road; and west by the eastern boundary of Satturukendan village.

Ward No. 4 (a portion of the village of Urani which lies outside the limits of the Urban District Council).—Area bounded on the north by the southern boundary of Karuvappankerni and Palameenmadu villages; east by the Urban District Council boundary road; south by the Batticaloa-Trincomalee road; and west by the eastern boundary of Ward No. 3.

Ward No. 5 (a portion of the Police Headman's division of Timilativu).—Area bounded on the north by the Batticaloa-Trincomalee road; east by the Valaiyiravu-Mantivu Ferry road and the Batticaloa lagoon; south by the Batticaloa lagoon; and west by the Batticaloa lagoon.

Ward No. 6 (a portion of the Police Headman's division of Timilativu).—Area bounded on the north by the Timilativu road; east by the Batticaloa lagoon, south by the Batticaloa lagoon; and west by the Valaiyiravu-Mantivu Ferry road.

Ward No. 7 (a portion of the Police Headman's division of Timilativu).—Area bounded on the north by the Batticaloa lagoon; east by the Batticaloa lagoon; south by the Timilativu road; and west by the lane and a straight line from it as far as the Timilativu road.

Ward No. 8 (a portion of the Police Headman's division of Timilativu).—Area bounded on the north by the Batticaloa lagoon; east by the western boundary of Veechikalmunai village; south by the Timilativu road; and west by Valaiyiravu road.

The Manmunai North Pattu (Western Portion) Subdivision.

Ward No. 1.—Area within the limits of the Police Headman's division of Karaveddi.

Ward No. 2 (a portion of the Police Headman's division of Ichchantivu).—Area bounded on the north by the Batticaloa lagoon; east by the western boundary of Ichchantivu village; south by the northern boundary of Vavunativu, Mankikaddu and Chalampakerni villages; and west by the eastern boundary of Karaveddi, Vilavadduvan, and Mankikaddu villages.

Ward No. 3 (a portion of the Police Headman's division of Ichchantivu).—Area bounded on the north by the Batticaloa lagoon; east by the Batticaloa lagoon; south by the northern boundary of Vavunativu, Chalambakerni, and Mangikaddu villages; and west by the eastern boundary of Navatkadu village.

Ward No. 4 (a portion of the Police Headman's division of Ichchantivu).—Area bounded on the north by the southern boundary of Karaveddi, Vilavadduvan, Navatkadu, and Ichchantivu villages; east by the Batticaloa lagoon; south by the northern boundary of Mandapathadi and Kurichamunai villages; and west by the eastern boundary of Mahilavadduvan village.

Ward No. 5.—Area within the limits of the Police Headman's division of Mahilavadduvan.

Ward No. 6.--Area within the limits of the Police Headman's division of Unnichchai.

Ward No. 7 (a portion of the Police Headman's division of Kannankudah).—Area bounded on the north by the southern boundary of Vavunativu, Mangikaddu, and Chalambakerni villages; east by the western boundary of Kurinchamunai, Kannankudah, and Karayakantivu villages; south by the northern boundary of Illupadichenai and Kottiyapulai villages; and west by the eastern boundary of Unnichchai and Kandianaru villages.

Ward No. 8 (a portion of the Police Headman's division of Kannankudah).—Area bounded on the north by the southern boundary of Vavunativu, Mangikaddu, and Chalambakerni villages; east by the Batticaloa lagoon; south by the school lane; and west by the eastern boundary of Mandapathadi village.

Ward No. 9 (a portion of the Police Headman's division of Kannankudah).—Area bounded on the north by the school lane; east by the Batticaloa lagoon; south by the northern boundary of Karayakantivu village; and west by the eastern boundary of Mandapathadi village.

Ward No. 10 (a portion of the Police Headman's division of Kannankudah).—Area bounded on the north by the southern boundary of Kannankudah village; east by the Batticaloa lagoon; south by the northern boundary of Illupadichenai and Kottiyapulai villages; and west by the eastern boundary of Mandapathadi village.

Ward No. 11.—Area within the limits of the Police Headman's division of Kottiyapulai.

Ward No. 12.—Area within the limits of the Police Headmen's divisions of Kandian-aru and Chiilikodi-aru.

The Manmunai North Pattu East (Northern Portion) Subdivision.

Ward No. 1 (a portion of the Police Headman's division of Kalladi).—Area bounded on the north by sea; east by sea; south by Puthumuhatuvarakudah; and west by the Batticaloa lagoon.

Ward No. 2 (the remaining portion of the Police Headman's division of Kalladi).—Area bounded on the north by Puthumuhatuvarakudah; east by sea; south by the boundary lane between the Police Headman's division of Kalladi and Nochchimunai; and west by the Batticaloa lagoon.

Ward No. 3 (a portion of the Police Headman's division of Nochchimunai).—Area bounded on the north by the boundary lane between the Police Headman's divisions of Kalladi and Nochchimunai; east by the sea; south by Sinnaviar's lane and a straight line drawn up to the sea on the east and the Batticaloa lagoon on the west; and west by the Batticaloa lagoon.

Ward No. 4 (a portion of the Police Headman's division of Nochchimunai).—Area bounded on the north by Sinnaviar's lane and a straight line drawn up to sea on the east and the Batticaloa lagoon on the west; east by the sea; south by Ponnar's lane and a straight line up to the sea on the east and the Batticaloa lagoon on the west; and west by the Batticaloa lagoon.

Ward No. 5 (portions of the Police Headmen's divisions of Nochchimunai and Manchantoduvai).—Area bounded on the north by Ponnar's lane and a straight line drawn up to the sea on the east and the Batticaloa lagoon on the west; east by the sea; south by Mathar lane and a straight line drawn up to the Batticaloa lagoon on the west; and west by the Batticaloa lagoon.

Ward No. 6 (portions of the Police Headmen's divisions of Navatkudah and Manchantoduvai).—Area bounded on the north by Mathar lane and a straight line drawn up to the Batticaloa lagoon on the west; east by sea; south by Odakkarai lane and a straight line drawn up to sea on the east; and west by the Batticaloa lagoon.

Ward No. 7 (a portion of the Police Headman's division of Navatkudah).—Area bounded on the north by Odakkarai lane and a straight line drawn up to the sea on the east; east by sea; south by Kanakapillai's lane and a straight line drawn up to the sea on the east; and west by the Batticaloa lagoon.

Ward No. 8 (a portion of the Police Headman's division of Navatkudah).—Area bounded on the north by Kanakapillai's lane and a straight line drawn up to the sea on the east; east by the sea; south by the Amman Kovil lane, and west by the Batticaloa lagoon.

Ward No. 9 (a portion of the Police Headman's division of Manchantoduvai).—Area bounded on the north by Amman Kovil lane; east by sea; south by Vannatheru lane, the Sanitary Board limits of Kattankudi and a straight line drawn up to the sea on the east; and west by the Batticaloa lagoon.

Ward No. 10 (a portion of the Police Headman's division of Manchantoduvai).—Area bounded on the north by Vannatheru lane and a straight line drawn up to the Batticaloa lagoon on the west; east by the Sanitary Board limits of Kattankudi; south by the Sanitary Board limits of Kattankudi; and west by the Batticaloa lagoon.

The Manmunai North Pattu East (Southern Portion) Subdivision.

Ward No. 1 (a portion of the Police Headman's division of Arapattai No. 1).—Area bounded on the north by the Sanitary Board boundary road; east by Sinnavannankulathu lane; south by Mission House lane; and west by the Batticaloa lagoon.

Ward No. 2 (remaining portion of the Police Headman's division of Arapattai Division No. 1).—Area bounded on the north by the Mission House lane; east by Sinnavannankulathu lane; south by a lane and Village Committee road; and west by the Batticaloa lagoon.

Ward No. 3.—Area within the limits of the Police Head man's division of Arapattai No. 2.

Ward No. 4 (a portion of the Police Headman's division of Arapattai No. 3).—Area bounded on the north by a lane and Village Committee road; east by the Batticaloa-Kalmunai new road; south by a lane and Village Committee road; and west by the Batticaloa lagoon.

Ward No. 5 (the remaining portion of the Police Headman's division of Araipattai No. 3).—Area bounded on the north by a lane and Village Committee road; east by the Batticaloa-Kalmunai new road; south by the northern boundary of Kankayanodai village; and west by the eastern boundary of Kankayanodai village.

Ward No. 6 (a portion of the Police Headman's division of Kankayanodai).—Area bounded on the north by the Village Committee road and a straight line drawn eastwards as far as the Batticaloa-Kalmunai new road; east by the School lane; south by the School lane; and west by the Batticaloa lagoon.

Ward No. 7 (the remaining portion of the Police Headman's division of Kankayanodai).—Area bounded on the north by the School lane; east by the Fatticaloa-Kalmunai new road; south by the Manmunai Kerry road; and west by the Batticaloa lagoon.

Ward No. 8.—Area within the limits "rds the Police Headman's division of Thalankudah No. 1.

Ward No. 9.—Area within the limits of the Police Headman's division of Thalankudah No. 2.

Ward No. 10.—Area within the limits of the Police Headman's division of Puthukudiyiruppu.

Ward No. 11.—Area within the limits of the Police Headman's division of Kirankulam.

Ward No. 12.—Area within the limits of the Police Headman's division of Palamunai.

The Manmunai South Pattu (Eastern Portion) and Eruvil Pattu Subdivision.

Ward No. 1.—Area within the village boundaries of Kurukkalmadam.

Ward No. 2.—Area within the village boundaries of Cheddipalayam.

Ward No. 3.—Area within the village boundaries of Mankadu.

Ward No. 4.—Area within the village boundaries of Thethativu North.

Ward No. 5.—Area within the boundaries of the villages of Thethativu South and Kudiyiruppu.

Ward No. 6.—Area within the village boundaries of Kaluthavalai Divisions Nos. 1 and 2.

Ward No. 7.—Area within the village boundaries of Kaluthavalai Divisions Nos. 3 and 4.

Ward No. 8 (a portion of the village of Kaluvanchikudi).— Area bounded on the north by the southern boundary of Kaluthavalai Divisions Nos. 3 and 4; east by the sea; south by the boundary line from the Batticaloa lagoon to the sea through Ponnambalam's lane and Loxton estate; and west by the Batticaloa lagoon.

Ward No. 9 (a portion of the village of Kaluvanchikudi and the village of Paddiruppu).—Area bounded on the north by the southern boundary of Ward No. 8; east by sea; south by the water-course from the Batticaloa lagoon passing through the culvert situated south of the Arrack Tavern building and by the boundary line of Paddiruppu village up to sea; and west by the Batticaloa lagoon.

Ward No. 10.--Area within the villages of Eruvil and Kodaimedu.

Ward No. 11 (a portion of the village of Kurumanveli).— Area bounded on the north by the southern boundary of Eruvil and Kodaimedu; east by the Eruvil-Kurumanveli road; south by the road leading from Kurumanveli village to Kurumanveli ferry; and west by the Batticaloa lagoon.

Ward No. 12 (a portion of the village of Kurumanveli).— Area bounded on the north by the southern boundary of Ward No. 11; east by the boundary line from the southern end of Paddiruppu-Kurumanveli road to the Batticaloa lagoon; south by the Batticaloa lagoon; and west by the Batticaloa lagoon.

Ward No. 13.—Area within the village boundaries of Mahiloor.

Ward No. 14.—Area within the village boundaries of Mahiloormunai and Chenaiturai.

Ward No. 15.—Area within the village boundaries of Ondachimadam.

Ward No. 16.—Area within the village boundaries of Koddaikallar Division No. 1.

Ward No. 17.—Area within the village boundaries of Koddaikallar Division No. 2.

The Manmunai South Pattu (Western Portion) Subdivision.

Ward No. 1 (a portion of the Police Headman's division of Ampilanturai).—Area bounded on the north by the Ampilanturai-Pulugunawa road; east by the Batticaloa lagoon; south by the Batticaloa lagoon; and west by the Village Committee path from Pulugunawa road to the Batticaloa lagoon.

Ward No. 2 (the remaining portion of the Police Headman's division of Ampilanturai).—Area bounded on the north by the Puranveli road, Kaddukamunai tank, and Pulugunawa road; east by the Batticaloa lagoon, a portion of Pulugunawa road and the Village Committee path from the Pulugunawa road to the Batticaloa lagoon; south by Mavakadai-aru; and west by Kalumanthanveli.

Ward No. 3.—Area within the limits of the Police Headman's division of Kadukkamunai.

Ward No. 4.—Area within the limits of the Police Headman's division of Pandariaveli.

Ward No. 5.--Area within the limits of the Police Headman's division of Muthalaikudah.

Ward No. 6.—Area within the limits of the Police Headman's division of Mahiladitivu.

Ward No. 7 (a portion of the Police Headman's division of Munaikadu).—Area bounded on the north by the Batticaloa lagoon; east by a part of Periyakulam; south by the Veerapathiran Kovil footpath; and west by the Pillayarkoviladi Olungai from the Batticaloa lagoon to Veerapathiran Kovil footpath.

Ward No. & (the remaining portion of the Police Headman's division of Munaikadu).—Area bounded on the north by the Batticaloa Iagoon; east by the western boundary of Sinnamunaikadu; south by the Veerapathiran Kovil footpath; and west by the Batticaloa Iagoon.

Ward No. 9 (a portion of the Police Headman's division of Kokkadicholai).—Area bounded on the north by the Veerapathiran Kovil footpath, up to the Batticaloa lagoon and Muthalaikudah Periyakulam; east by Theerthakulam and Padayandakulam bund; south by the lane from the Manmunai ferry road to the Batticaloa lagoon; and west by the Batticaloa lagoon.

Ward No. 10 (the remaining portion of the Police Headman's division of Kokkadicholai).—Area bounded on the north by the southern boundary of Ward No. 9 and Thevilamunai cart track ; east by Padayandakulam and Theerthakulam ; south by Tikkiliankaddu path, Thamaraikernimadu, and Pulugunawa Vaikal ; and west by the cart track from Veeraikandadichenai to Thevilamunai cart track and boundary line up to Sorikalkalvai-aar.

A 2

Ward No. 11.—Area within the limits of the Police Headman's division of Mavadimunmari.

The Porativu Pattu Subdivision.

Ward No. 1.—Area within the village boundaries of Kovilporativu.

Ward No. 2.—Area within the village boundaries of Munaitivu.

Ward No. 3.—Area within the village boundaries of Periya-Porativu.

Ward No. 4.—Area within the limits of the Police Headman's division of Palukamam No. 1.

Ward No. 5.—Area within the limits of the Police Headman's division of Palukamam No. 2.

Ward No. 6.—Area within the limits of the Police Headman's division of Tikkodai.

Ward No. 7.—Area within the limits of the Police Headman's division of Thampalawatta.

Ward No. 8.—Area within the limits of the Police Headmen's divisions of Kalimadu and Vellaveli.

Ward No. 9.—Area within the limits of the Police Headman's division of Mandur Nos. 1 and 2.

Ward No. 10.—Area within the limits of the Police Headman's division of Mandukoddamunai.

The Karavaku Pattu North Subdivision.

Ward No. 1.—Area within the limits of the Police Headman's division of Periya Kallar North.

Ward No. 2.—Area. within the limits of the Police Headman's division of Periya Kallar South.

Ward No. 3.—Area within the limits of the Police Headmen's divisions of Periyaneelavanai North and Periyaneelavanai South.

Ward No. 4 (a portion of the Police Headmen's divisions of Maruthamunai North and Maruthamunai South).— Area bounded on the north by Kadayadi boundary lane; east by sea; south by Makamady Olungai; and west by Turaivanthiyamedu village limits.

Ward No. 5 (a portion of the Police Headmen's divisions of Maruthamunai North and Maruthamunai South).— Area bounded on the north by Makamady Olungai; east by sea; south by Mowlana Olungai; and west by Turaivanthiyamedu village limits.

Ward No. 6 (the remaining portion of the Police Headmen's divisions of Maruthamunai North and Maruthamunai South).—Area bounded on the north by Mowlana Olungai; east by sea; south by Vidane boundary lane; and west by Turaivanthiyamedu village limits.

Ward No. 7.—Area within the limits of the Police Headman's division of Pandiruppu North.

Ward No. 8.—Area within the limits of the Police Headman's division of Pandiruppu South.

The Karavaku Pattu West Subdivision.

Ward No. 1.—Area within the limits of the Police Headman's division of Turaineelavanai North.

Ward No. 2.—Area within the limits of the Police Headman's division of Turaineelavanai Central.

Ward No. 3.—Area within the limits of the Police Headman's division of Turaineelavanai South.

Ward No. 4.—Area within the village boundaries of Turaivanthiyamedu.

Ward No. 5.—Area within the village boundaries of Chenaikkudi.

Ward No. 6.—Area within the limits of the Police Headman's division of Naippaddimunai Division No. 1.

Ward No. 7.—Area within the limits of the Police Headman's division of Naippaddimunai Division No. 2.

Ward No. 8.—Area within the limits of the Police Headman's division of Naippaddimunai Tamil division.

The Karadaku Pattu South Subdivision.

Ward No. 1 (a portion of the Police Headman's division of Saintamaruthu Tamil Division).—Area bounded on the north by boundary road; east by sea; south by Murugan Vandi Olungai; and west by Cammanturai pattu boundary.

Ward No. 2 (the remaining) ortion of the Police Headman's division of Saintamaruthu Tamil Division).—Area bounded on the north by Murugan Vandi Olungai; easy y sea; south by Kanadi Olungai; and west by Samaartamai pattu boundary. Ward No. 3 (a portion of the Police Headman's division of Saintamaruthu Division No. 1).—Area bounded on the north by Kanadi Olungai; east by sea; south by Mavadi Olungai; and west by Sammanturai pattu boundary.

Ward No. 4 (the remaining portion of the Police Headman's division of Saintamaruthu Division No. 1).—Area bounded on the north by Mavadi Olungai, east by sea; south by Saintamaruthu 1st and 2nd division boundary road; and west by Sammanturai pattu boundary.

Ward No. 5.—Area within the limits of the Police Headman's division of Saintamaruthu Division No. 2.

Ward No. 6.—Area within the limits of the Police Headman's division of Saintamaruthu Division No. 3.

Ward No. 7 (a portion of the Police Headman's division of Saintamaruthu Division No. 4).—Area bounded on the north by the Saintamaruthu 3rd and 4th division boundary road; east by Cross road; south by the Saintamaruthu 4th and 6th division boundary lane; and west by Sammanturai pattu boundary.

Ward No. 8 (the remaining portion of the Police Headman's division of Saintamaruthu Division No. 4).—Area bounded on the north by the Saintamaruthu 3rd and 4th division boundary road; east by sea; south by the Saintamaruthu 4th and 6th division boundary road; and west by Cross read.

Ward No. 9 (a portion of the Police Headman's division of Saintamaruthu Division No. 6).—Area bounded on the north by the Saintamaruthu 4th and 6th division boundary lane; east by Cross road; south by Murunkaitivu road; and west by Sammanturai pattu boundary.

Ward No. 10 (the remaining portion of the Police Headman's division of Saintamaruthu Division No. 6).—Area bounded on the north by the Saintamaruthu 4th and 6th division boundary lane; east by sea; south by Murunkaitivu moad; and west by Cross road.

The Karaitivu Subdivision.

Ward No. 1 (a portion of the Police Headman's division of Karaitivu West).—Area bounded on the north by Murungaitivu road; east by the School lane; south by Kulaveli road; and west by Mavadippalli village limits.

Ward No. 2 (the remaining portion of the Police' Headman's division of Karaitivu West).—Area bounded on the north by Murungaitivu road ; east by Pillayar Kovil lane ; south by Kulaveli road ; and west by School lane.

. Ward No. 3 (a portion of the Police Headman's division of Karaitivu East).—Area bounded on the north by Murungaitivu road; east by sea; south by Temple road; and west by Pillayar Kovil lane.

Ward No. 4 (the remaining portion of the Police Headman's division of Karaitivu East).—Area bounded on the north by Temple road; east by sea; south by Kulaveli road; and west by Pillayar Kovil lane.

Ward No. 5 (a portion of the Police Headman's division of Karaitivu South).—Area bounded on the north by Kulaveli road; east by Paypoopala lane; south by Karavaku drainage channel; and west by Mavadaippalli village limits.

Ward No. 6 (the remaining portion of the Police Headman's division of Karaitivu South).—Area bounded on the north by Kulaveli road; east by sea; south by Karavaku drainage channel; and west by Paypoopala lane.

Ward No. 7.—Area within the limits of the Police Headman's division of Mavadippalli.

The Nintavur Pattu Subdivision.

Ward No. 1 (a portion of the Police Headman's division of Nintavur Division No. 1).—Area bounded on the north by Karavaku drainage channel; east by sea; south by Dhobies lane; and west by Sammanturai pattu boundary.

Ward No. 2 (the remaining portion of the Police Headman's division of Nintavur Division No. 1).—Area bounded on the north by Dhobies lane; east by sea; south by Osta Olungai; and west by Sammanturai pattu boundary.

Ward No. 3 (a portion of the Police Headman's division of Nintavur Division No. 3).—Area bounded on the north by Osta lane; east by sea; south by Adduputti Olungai; and west by Sammanturai pattu boundary.

Ward No. 4 (the remaining portion of the Police Headman's division of Nintavur Division No. 3).—Area bounded on the north by Adduputti Olungai; east by sea; south by Arapurakira lane; and/west by Sammanturai pattu boundary.

Ward No. 5 (a portion of the Police Headman's division of Nintavur Division No. 4).—Area bounded on the north hy Arapurakira jane; east by sea; south by Superintendent's road : and west by Sammanturai pattu boundary. Ward No. 6 (a portion of the Police Headman's division of Nintavur Division No. 4).—Area bounded on the north by Superintendent's road ; east by sea ; south by Mohamed Hassan lane ; and west by Sammanturai pattu boundary.

Ward No. 7 (the remaining portion of the Police Headman's division of Nintavur Division No. 4).—Area bounded on the north by Mohamed Hassan lane; east by sea; south by Puthukoyil lane; and west by Sammanturai pattu boundary.

Ward No. 8.—Area within the limits of the Police Headman's division of Nintavur Division No. 5.

The Sammanturai Pattu (excluding the Sanitary Board Limits of Sammanturai and the Police Headmen's Divisions of Irakkamam and Varipathanchenai) Subdivision.

Ward No. 1.—Area within the limits of the Police Headman's division of Annamalai.

Ward No. 2.—Area within the limits of the Police Headman's division of Navithanveli.

Ward No. 3.—Area within the limits of the Police Headman's division of Chavalakadai.

Ward No. 4 (a portion of the Police Headman's division of Serikalmunai).—Area bounded on the north by the limits of the Police Headman's division of Chavalakadai; east by the Batticaloa lagoon; south by the Serikalmunai Church street; and west by the Chadayantalawa Tank Bund road.

Ward No. 5 (the remaining portion of the Police Headman's division of Serikalmunai).—Area bounded on the north by Serikalmunai Church street; east by the Batticaloa lagoon; south by the limits of the Police Headmen's divisions of Sammanturai and Veeramunai; and west by the Chadayantalawa Tank Bund road.

Ward No. 6 (a portion of the Police Headmen's divisions of Sammanturai and Veeramunai lying outside the Sanitary Board limits of Sammanturai).—Area bounded on the north by the limits of the Police Headman's division of Serikalmunai; east by the boundary of Karavaku pattu and the Sanitary Board limits of Sammanturai; south by the Odanga river; and west by the limits of the Police Headman's division of Malwatta.

Ward No. 7 (a portion of the Police Headman's division of Malwatta).—Area within the village boundaries of Mallikativu.

Ward No. 8.—The remaining portion of the Police Headman's division of Malwatta.

Ward No. 9.—Area within the limits of the Police Headman's division of Malkampiddi.

The Irakkamam Subdivision.

Ward No. 1 (a portion of the Police Headman's division of Irakkamam).—Area bounded on the north by Gal-oya and the southern boundary of Ward No. 9 of the Sammanturai pattu (excluding the Sanitary Board limits of Sammanturai and the Police Headmen's divisions of Irakkamam and Varipathanchenai) subdivision; east by the Akkarai pattu boundary; south by the Irakkamam-Varipathanchenai road and a straight line drawn to meet the Akkarai pattu boundary; and west by the Dispensary lane and a straight line drawn from it to meet the Gal-oya.

Ward No. 2 (a portion of the Police Headman's division of Irakkamam).—Area bounded on the north by Gal-oya; east by the western boundary of Ward No. 1; south by the Irakkamam-Varipathanchenai road; and west by the limits of the Police Headman's division of Varipathanchenai.

Ward No. 3 (a portion of the Police Headman's division of Irakkamam).—Area bounded on the north by the southern boundary of Ward No. 1; east by the Akkarai pattu boundary; south by the Wewgam pattu boundary; and west by the Dispensary lane and a straight line drawn from it to meet the Wewgam pattu boundary.

Ward No. 4 (the remaining portion of the Police Headman's division of Irakkamam).—Area bounded on the north by the Irakkamam-Varipathanchenai read; east by the western boundary of Ward No. 3; south by the Wewgam pattu boundary; and west by the limits of the Police Headman's division of Varipathanchenai.

Ward No. 5 (the northern portion of the Police Headman's division of Varipathanchenai).—Area bounded on the north by Gal-oya; east by the limits of the Police Headman's division of Irakkamam; south by the Irakkamam-Varipathanchenai road and a straight line drawn from it to meet the portion of the Wewgam pattu boundary which is in line with it and by the Wewgam pattu boundary; and west by Gal-oya.

552

Ward No. 6 (the southern portion of the Police Headman's division of Varipathanchenai).—Area bounded on the north by the Irakkamam-Varipathanchenai road and a straight line drawn from it to meet the Wewgam pattu boundary; east by the western boundary of Ward No. 4; south by the Wewgam pattu boundary; and west by the Wewgam pattu boundary.

The Akkarai Pattu North Subdivision.

Ward No. 1.—Area within the limits of the Police Headman's division of Oluvil No. 1.

Ward No. 2.—Area within the limits of the Police Headman's division of Oluvil No. 2.

Ward No. 3.—Area within the limits of the Police Heådman's division of Palamunai.

Ward No. 4.—Area within the village boundaries of Panaiadipiddi.

Ward No. 5.—Area within the village boundaries of Addalachenai Division No. 1.

Ward No. 6.—Area within the limits of the Police Headman's division of Addalachenai No. 2.

Ward No. 7.—Area within the limits of the Police Headman's division of Addalachenai No. 3.

Ward No. 8.—Area within the limits of the Police Headman's division of Addalachenai No. 4.

The Akkarai Pattu Central Subdivision.

Ward No. 1.—Area within the limits of the Police Headman's division of Panankadu.

Ward No. 2.—Area within the limits of the Police Headman's division of Kolavil.

Ward No. 3.—Area within the village boundaries of Karungkoditivu Division No. 9.

. Ward No. 4.—Area within the village boundaries of Karungkoditivu Division No. 8.

Ward No. 5.—Area within the limits of the Police Headman's division of Karungkoditivu No. 7.

Ward No. 6.—Area within the limits of the Police Headman's division of Karungkoditivu No. 6.

Ward No. 7.—Area within the limits of the Police Headman's division of Karungkoditivu Nos. 4 and 5.

Ward No. 8.—Area within the limits of the Police Headman's division of Karungkoditivu Nos. 2 and 3.

Ward No. 9.—Area within the limits of the Police Headman's division of Karungkoditivu No. 1.

The Akkarai Pattu South Subdivision.

Ward No. 1 (a portion of the Police Headman's division of Tirukkovil).—Area bounded on the north by Palliyadi road, a portion of the South Coast road and a straight line drawn from it towards the west along the northern border of Periyakulam across Sagamam Public Works Department road at $47\frac{1}{4}$ milepost to the western boundary of Akkarai pattu; east by sea; south by the southern boundary of Akkarai pattu; and west by the western boundary of Akkarai pattu.

Ward No. 2 (the remaining portion of the Police Headman's division of Tirukkovil).—Area bounded on the north by the road through Mr. Dharmaretnam's estate and extension of it in a straight line to the sea to the western boundary of Akkarai pattu through Periya Kalappu across Sagamam Public Works Department road at $46\frac{3}{4}$ milepost through Sagamam tank to the western boundary of Akkarai pattu ; east by sea; south by the northern boundary of Ward No. 1 ; and west by the western boundary of Akkarai pattu.

Ward No. 3 (a portion of the Police Headman's division of Thampluvil No. 2).—Area bounded on the north by the two lanes running near about the Methodist Girls' School to the sea on the east and to the western boundary of Akkarai pattu on the west in a straight line through Periyakalappu, Urakkai Kandam, across Sakamam road through Sakamam tank; east by sea; south by the northern boundary of Ward No. 2; and west by the western boundary of Akkarai pattu.

Ward No. 4 (the remaining portion of the Police Headman's division of Thampiluvil Division No. 2).—Area bounded on the north by the Village Committee road to the sea, South Coast road and the lane on the west extending in a straight line through Periyakalappu to Sakamam cart track crossing the Sakamam road at the Sakamam Publie Works Department Labour Lines by its southern end through Sakamam tank to the western boundary of Akkarai pattu; east by sea; south by the northern boundary of Ward No. 3; and west by the western boundary of Akkarai pattu. Ward No. 5 (a portion of the Police Headman's division of Tambiluvil Division No. 1).—Area bounded on the north by the two lanes from the South Coast road running eastwards and westwards near about the Methodist Boys' School to the sea and extending the lane on the west through Periyakalappu, Urakkai Kandam, Talipota alias Pannela-oya and continuation of this oya to the western boundary of Akkarai pattu; east by sea; south by the Village Committee road to the sea and the lane opposite to it on the west extending it in a staright line through Periyakalappu to Sakamam cart track crossing the Sakamam road at the Sakamam Public Works Department Labour Lines by its southern end through Sakamam tank to the western boundary of Akkarai pattu; and west by the western boundary of Akkarai pattu.

Ward No. 6 (a portion of the Police Headman's division Thampiluvil Division No. 1).—Area bounded on the north by a straight line drawn through the middle of Periyamuhattuvaram 43rd milepost to the sea, on the east and on the west through the middle of Periyakalappu to the boundary ridge between Urakkai and Paddimedu Kandamus and the continuation of this boundary ridge to the boundary of Meddayakal Kandam; east by sea; south by the two lanes from the South Coast road running eastwards and westwards near about the Methodist Boys' School to the sea and extending the lane on the west through Periya Kalappu, Urakkai Kandam, Talipota *alias* Pannela-oya and continuation of this oya to the western boundary of Akkarai pattu; and west by the boundary ridge between Moddayakal and Urakkai Kandams under Sakamam tank.

Ward No. 7 (the remaining portion of the Police Headman's division of Thampiluvil Division No. 1).—Area bounded on the north by Sinnamuhattuvaram causeway; east by sea; south by a straight line drawn from Periyamuhattuvaram on the 43rd milepost to the sea on the east and to the boundary ridge between Urakkai and Paddimadu Kandams on the west; and west by Periyakalappu midway.

The Panama Pattu Subdivision.

Ward No. 1.--Area within the limits of the Police Headman's division of Komari.

Ward No. 2 (a portion of the Police Headman's division of Pottuvil Division No. 1).—Area bounded on the north by Visaramunai lane; east by sea; south by Naval-aar; and west by the New road, Market road, and the Main road crossing Arugam ferry, as far as it reaches the southern end of Arugam Kalappu, Arugam Kalappu Odai-aar, and : the northern boundary of Pottuvil Division No. 1.

Ward No. 3 (the remaining portion of the Police Headman's division of Pottuvil Division No. 1).—Area bounded on the north by Pottuvilkulam; east by the New road from the 2nd culvert on Beach road to Market road; south by Market road; and west by the Blacksmith's lane dividing Pottuvil Divisions Nos. 1 and 3 and the Main road.

Ward No. 4 (a portion of the Police Headman's division of Pottuvil Division No. 2).—Area bounded on the north by the elephant track passing from 61st milepost Arugam Bay-Batticaloa road up to Darampalamalai and a straight line drawn eastwards to meet the sea; east by sea; south by Pakirmohideen's lane; and west by the footpath from Pottuvil to Rettai viá Palanthivettai fields, *i.e.*, the boundary between Pottuvil Divisions Nos. 2 and 3.

Ward No. 5 (the remaining portion of the Police Headman's division of Pottuvil No. 2).—Area bounded on the north by Pakirmohideen's lane; east by sea; south by Visaramunai lane; and west by the New road from 2nd culvert on the Beach road to Market road.

Ward No. 6.—Area within the limits of the Police Headman's division of Pottuvil Division No. 3.

Ward No. 7.---Area within the limits of the Police Headman's division of Panama.

Ward No. 8.—Area within the limits of the Police Headman's division of Kumunai.

Ward No. 9.—Area within the limits of the Police Headman's division of Lahugala.

Ward No. 10.—Area within the limits of the Police Headman's division of Hulanuge.

Ward No. 11.—Area within the limits of the Police Headman's division of Buckmittiyawa.

The Uda and Meda Palata Subdivision.

Ward No. 1.—Area within the limits of the Police Headman's division of Bakkiela.

Ward No. 2.—Area within the limits of the Police Headman's division of Kohombana.

Ward No. 3 .- Area within the limits of the Police Headman's division of Bokkebedda.

Ward No. 4 (a portion of the Police Headman's division of Uhana).—Area bounded on the north by Andella-oya; east by the Sammanturai pattu boundary; south by Wadigala and Palugolla paddy fields; and west by Dambeela.

Ward No. 5 (the remaining portion of the Police Headman's division of Uhana).—Area bounded on the north by the southern boundary of Ward No. 4 ; sast by the Sammanturai pattu boundary ; south by Kandellagoda and Kellamarutalawa ; and west by Dambe-ela and Uda palata korale boundary.

Ward No. 6 (a portion of the Police Headman's division of Paragahakella).—Area bounded on the north by the southern boundary of Ward No. 5; east by the Sammanturai pattu boundary; south by Galoya; and west by the Gansabhawa road leading to Padagoda.

Ward No. 7 (the remaining portion of the Police Headman's division of Paragahakella).—Area bounded on the north by the cart track from Namal-oya through Swandigala to Paragahakella junction on Padagoda-Paragahakella road ; east by the Gansabhawa road leading to Padagoda ; south by Gal-oya ; and west by Namal-oya.

The Yati Palata Subdivision.

Ward No. 1.-Area within the limits of the Police Headman's division of Hingurana.

Ward No. 2 (a portion of the Police Headman's division of Damana).—Area bounded on the north by Gal-oya and Sammanturai pattu boundary ; east by Sammanturai pattu boundary and Eggel-aru ; south by Eggel-aru ; and west by Moragahakandura and Moragahakandurapallamatalawa.

Ward No. 3 (the remaining portion of the Police Headman's division of Damana).—Area bounded on the north by the cart track from Akkarai pattu to Damana; east by Akkarai pattu boundary ; south by the cart track from Akkarai pattu to Madana ; and west by Veeravinna oya and Eggel-aru.

Ward No. 4 (a portion of the Police Headman's division of Padagoda).—Area bounded on the north by Gal-oya; east by Paragahakelle-Padagoda Village Committee road and Pallang-oya; south by the cart track from Ganegama Vihara ruins in Wellasa through Hatpothakema to Koknakara; and west by Gurulu-oya.

Ward No. 5 (the remaining portion of the Police Headman's division of Padagoda).—Area bounded on the north by Gal-oya; east by Moragahakandura and Mora-gahakandurapallamatalawa; south by Kittulhitiyagoda Kittulhitiyagoda and Eggel-aru; and west by Paragahakelle-Padagoda Village Committee road and Pallang-oya.

Ward No. 6.—Area within the limits of the Police Headman's division of Landegama.

. Ward No. 7 (a portion of the Police Headman's division of Madana).-Area bounded on the north by Eggel-aru, Veeravinna-oya, and cart track from Akkaraipattu through Madana; east by Madanakandura and Mudugala forest; south by Navinnakanda and Iragala-ela; and west by Eggel-aru.

Ward No. 8 (the remaining portion of the Police Headman's division of Madana).—Area bounded on the north by the cart track from Akkarai pattu to Madana; east by the cart track from Thottama leading to Akkaraipattu-Madana cart track, south by Ambalam-oya, and west by Madana-aru and Madugala forest.

Ward No. 9.—Area within the limits of the Police Headman's division of Thottama.

The Bintenne Pattu North Subdivision.

Ward No. 1.—Area within the limits of the Police Headman's division of Tempitiya.

Ward No. 2 (a portion of the Police Headman's division of Pullumalai).-Area bounded on the north by Rugam or Fullumatai).—Area bounded on the north by Rugam tank (Eravur-Koralai pattus boundary); east by the Badulla-Batticaloa road; south by the Badulla-Batticaloa road; and west by the Pullumalai-Tempittiya Village Committee path and the limits of the Police Headman's division of Tempittiya.

Ward No. 3 (the remaining portion of the Police Headman's division of Pullumalai).—Area bounded on the north by the Badulla-Batticaloa road and pattu boundary ; east by Mahilavaddavan-aru; south by Kuda-oya; and west by a straight line drawn from Pethangalla Hill to 74th milepost along the Badulla-Batticaloa cart road and Agricultural road to Tempittiya tank up to the 1st milepost. Ward No. 4.—Area within the limits of the Police Headman's division of Kelewinna.

Ward No. 5 (a portion of the Police Headman's division of Maha-oya).—Area bounded on the north by the boundary between Eravur-Koralai and Bintenne pattus ; east by the boundary between Eravur-Koralai and Bintenne pattus and the Police Headman's limits of Tempittiya; south by Borapola-oya, Maha-oya, and a straight line drawn from Maha-oya to 67th milepost on the Badulla-Batticaloa road and then to Galodai-aru and by Galodai-aru; and west by the limits of the Police Headman's division of Pallegama and Dolagalwela.

Ward No. 6 (the remaining portion of the Police Headman's division of Maha-oya).—Area bounded on the north by Galodai-aru; east by a straight line drawn from Galodaj aru to Maha-oya cutting across Badulla-Batticaloa road near the 67th milepost and by Maha-oya river ; south by Veeradiya-ela and the limits of the Police Headman's division of Lahugala ; and west by the limits of the Police Headman's division of Pallegama.

The Bintenne Pattu South Subdivision.

Ward No. 1 .- Area within the limits of the Police Headman's division of Dolagalwela.

Ward No. 2 (a portion of the Police Headman's division of Pallegama).-Area bounded on the north by the limits of the Police Headman's division of Maha-oya; east by the limits of the Police Headman's division of Maha-oya ; south by the limits of the Police Headman's division of Lahugala, Kalugalbamma old road up to Kiul-oya, Kiul-oya, and the Village Committee path leading from Galodai to Werapokune ; and west by the Mathura-oya.

Ward No. 3 (the remaining portion of the Police Headman's division of Pallegama).—Area bounded on the north by the Village Committee path from Werapokuna to Galodai up to where it meets Kiul-oya, Kiul-oya, and Kalugalbamma old path; east by Talapita-oya; south by the limits of the Police Headman's division of Kehelulla; and west by Mathura-oya.

Ward No. 4 (a portion of the Police Headman's division of Kehelulla).—Area bounded on the north by the limits of the Police Headman's division of Pallegama; east by Talapita-oya; south by a straight line drawn from Talapitaoya where it meets the District Road Committee road to Kolamantalawa up to the 54th milepost on the Badulla-Batticaloa cart road and from thence to the District Road Committee road to Mathura-oya ; and west by Mathura-oya.

Ward No. 5 (the remaining portion of the Police Headman's division of Kehelulla).—Area bounded on the north by the District Road Committee road from Mathuraoya to 54th milepost on the Badulla-Batticaloa cart road and from thence to a straight line to Talapita-oya where it meets the District Road Committee road to Kolamantalawa; east by the limits of the Police Headman's division of Helike; south by the boundary between the Eastern and Uva Provinces; and west by the Mathura-oya.

Ward No. 6.—Area within the limits of the Police Headman's division of Helike.

Ward No. 7 .- Area within the limits of the Police Headman's division of Dorakumbura.

Ward No. 8 (a portion of the Police Headman's division of Lahugala).—Area bounded on the north by the limits of the Police Headman's division of Pallegama; east by Kiul-oya, Kalugalgolla-ela, Paraulla-ela, and the boundary between the Eastern and Uva Provinces; south by the limits of the Police Headmen's divisions of Dorakumbura and Helike ; and west by the limits of the Police Headmen's divisions of Kehelulla and Pallegama.

Ward No. 9 (the remaining portion of the Police Headman's division of Lahugala).—Area bounded on the north by the limits of the Police Headmen's divisions of Maha-oya and Kelewinne; east by the Maha-oya river; south by Kalugalgolla-ela, and west by Kiul-oya up to Okegala hill and the limits of the Police Headmen's divisions of Pallegama and Maha-oya.

THE IRRIGATION ORDINANCE, No. 45 of 1917.

Scheme for the Improvement of Village Irrigation Works.

SCHEME in accordance with the provisions of Chapter VI. of the Irrigation Ordinance, No. 45 of 1917, approved under section 12 (1) (b) at a meeting duly held on February 4, 1036, by the prescribed majority of the proprietors within the irrigable area of the Pallugollewa irrigation work in the North-Central Province, and sanctioned by the Governor by virtue of the powers

vested in him by section 45 of the aforesaid Ordinance, and by Article 93 of the Ceylon (State Council) Order in Council, 1931.

D. S. SENANAYAKE,

Minister for Agriculture and Lands.

Colombo, March 19, 1936.

SCHEME.

1. Name and description of work: Improvements to Palugollewa tank G/6 (3.2 \times 5.8) N.C.P.

2. Extent and nature of lands irrigable under the scheme :

Private lands under cultivation ... 50 acres approxi-

Private lands not under cultivation

mately

Crown lands under cultivation Crown lands not under cultivation

45 acres approximately

3. Terms agreed upon-

(1) The construction of the following items of the necessary work, namely, construction of a right bank spill at level 109.00 and a masonry sluice up to the estimated cost of Rs. 2,200 is undertaken by the Government.

(2) In consideration of the aforesaid undertaking on the part of the Government, the proprietors on their part undertake to complete the following items of work free of all charges, namely, 25 cubes in bund raising to level 112.00 and 100 cubes in closure of existing left bank spill, all such work being in accordance with the specifications issued by the Divisional Irrigation Engineer and to the satisfaction of the Government Agent.

(3) The proprietors further agree to contribute, after the completion of the work, all labour required for its maintenance and repair, free of all charges.

(4) The proprietors further agree that in the event of any default on the part of any of them in contributing any uncommutable labour due under this scheme, the Govern-ment Agent may cause such labour to be performed by any other person and recover the cost thereof in the manner prescribed in Chapter VIII. of the Ordinance.

THE RUBBER CONTROL ORDINANCE, NO. 6 OF 1934. 12

Notification No. 62.

HIS Excellency the Governor, in the exercise of the powers in him vested by regulation 17 of the regulations framed under sections 19 and 50 of the Rubber Control Ordinance, No. 6 of 1934, has been pleased to appoint Mr. R. K. S. Morray to act for Mr. T. E. H. O'Brien on the Board of Assessors of Budded Rubber areas during the latter's absence from the Island.

> D. S. SENANAYAKE, Minister for Agriculture and Lands.

Colombo, February 21, 1936.

THE LAND DEVELOPMENT ORDINANCE, NO. 19 OF 1935. IT is hereby notified for general information that His Excellency the Governor has been pleased to appoint Mr. J. E. Amaratunga of Kandalama, Mirigama, to be a member of the Local Land Advisory Committee established under section 10 of the Land Development Ordinance for Alutkuru-korale south, vice Mr. F. H. Dias Bandaranaike, resigned.

> D. S. SENANAYAKE, Minister for Agriculture and Lands.

Ministry of Agriculture and Lands, Colombo, March 18, 1936.

THE CEYLON (STATE COUNCIL ELECTIONS) ORDER IN COUNCIL, 1931.

IN terms of Article 68 of the Ceylon (State Council Elections) Order in Council, 1931, I do hereby give notice that the return of election expenses and the declarations made in respect thereof regarding the candidature of Dr. Samuel Chelliah Paul for the electoral district of Colombo North have been lodged with me on March 23, 1936, at the Registrar-General's Office, that they are open for inspection on payment of one rupee at the aforesaid office during office hours, and that any person shall, on payment of thirty-six cents for every folio of one hundred and twenty words, be entitled to obtain a copy or copies or of any part thereof.

J. C. W. Rock, Registrar-General and Returning Officer, Colombo North, Central, and South Electorates.

Registrar-General's Office, Čolombo, March 24, 1936.

IN terms of Article 68 of the Ceylon (State Council Elections) Order in Council, 1931, I, Roger Herbert Whitehorn, Returning Officer for the Moratuwa Electoral District, do hereby notify that the return of election expenses of Wilmot Arthur de Silva, a candidate for the Electoral District of Moratuwa and the declarations made in respect thereof, have been lodged with me at this Kachcheri, on March 24, 1936, that they are open for inspection on payment of one rupee at the aforesaid Kachcheri, during office hours, and that any person shall, on payment of thirty-six cents for every folio of one hundred and twenty words, be entitled to obtain a copy or copies of any part thereof.

R. H. WHITEHORN, Returning Officer, The Kachcheri, Colombo, March 25, 1936. Moratuwa Electoral District.

> THE CEYLON (STATE COUNCIL ELECTIONS) ORDER IN COUNCIL, 1931.

Notification.

IN terms of Article 68 of the Ceylon (State Council Elections) Order in Council, 1931, I, Thomas Arthur Hodson, Returning Officer, No. 18, Dumbara Electoral District, do hereby notify that the return of election expenses of Mr. Herath Wijeratna, candidate for the above electoral district of Dumbara, and the declaration made in respect thereof have on March 18, 1936, been lodged with me at this Kachcheri, that they are open for inspection on payment of one rupee at the aforesaid Kachcheri during office hours, and that any person shall, on payment of thirty-six cents for every folio of one hundred and twenty words, be entitled to obtain a copy or copies or of any part thereof.

> T. A. HODSON, Returning Officer, No. 18, Dumbara Electoral District.

The Kachcheri, Kandy, March 21, 1936.

THE CEYLON (STATE COUNCIL ELECTIONS) ORDER IN COUNCIL, 1931.

Notification.

IN terms of Article 68 of the Ceylon (State Council Elections) Order in Council, 1931, I, Thomas Arthur Hodson, Returning Officer, No. 17, Kandy Elector District, do hereby notify that the return of election expenses of Mr. Cecil Norman Dunbar Jonklaas, candidate for the above elector District of Kandy and candidate for the above electoral District of Kandy, and the declaration made in respect thereof have on March 21, 1936, been lodged with me at this Kachcheri, that they are open for inspection on payment of one rupee at the aforesaid Kachcheri during office hours, and that any

person shall, on payment of thirty-six cents for every folio of one hundred and twenty words, be entitled to obtain a copy or copies or of any part thereof.

> T. A. HODSON, Returning Officer, No. 17, Kandy Electoral District.

The Kachcheri Kandy, March 23, 1936.

> THE CEYLON (STATE COUNCIL ELECTIONS) ORDER IN COUNCIL, 1931.

Notification.

IN terms of Article 68 of the Ceylon (State Council Elections) Order in Council, 1931, I, Thomas Arthur Hodson, Returning Officer, No. 16, Galagedara Electoral District, do hereby notify that the return of election expenses of Mr. Punchi Banda Ranaraja, candidate for the above electoral district of Galagedara, and the declaration made in respect thereof have on March 17, 1936, been lodged with me at this Kachcheri, that they

are open for inspection on payment of one rupee at the aforesaid Kachcheri during office hours, and that any person shall, on payment of thirty-six cents for every folio of one hundred and twenty words, be entitled to obtain a copy or copies or of any part thereof.

> T. A. HODSON, Returning Officer, No. 16, Galagedara **Electoral District.**

The Kachcheri, Kandy, March 24, 1936.

Order made by the Food Controller under Regulation 1 of the Defence of the Colony Regulations, 1919.

THE Order dated January 24, 1935, and published in Government Gazette No. 8,101 of January 25, 1935, prohibiting or restricting the removal or transport of country rice, paddy, or kurakkan from the North-Central Province, is hereby cancelled with effect from the 27th day of March, 1936.

Colombo, March 27, 1936.

ACCOUNT showing amount received and charges and expenses incurred in connection with the Ceylon Currency Note issue for the period October 1, 1934, to September 30, 1935 (vide section 19 of Ordinance No. 32 of 1884) :-

ExPENDITURE.		Income.				
Stationery, office firniture, &c. 23 Currency notes and coins 147,63 Registration and destruction of old currency notes 13,87	27 81 39 38	By interest on investments— British and Colonial securities 1, Indian securities ,, Gain on sale of investments ,, Gain on exchange		36]	Rs. 1,567,538 130,295 5,668 1,703,502	15 89
This account has been audited up	nder my direction a	nd is correct :			e ^r	
Colombo, March 19, 1936.	0	. E. GOONETILLEKE, Auditor-General.				
General Treasury,	R. M. M. Worst	Financial Secretary, LEY, Deputy Chief Secretary, Commissioner of Income Tax and Sta	<u>۲</u>		missioner Jurrency.	

Colombo. March 13, 1936.

NOTICES CALLING FOR TENDERS. S · Ceylon Government Mailway.

TENDERS are invited for the case of a building site at Watagoda Railway Station suitable for the erection of a shop, store or godown. \land

shop, store or godown. The lease will be for a period of five years in the first instance. Plans of the site and the conditions of lease can be obtained from the Engineer, Way and Works, Captain's Garden, Maradana.

Sealed tenders marked "Tender for lease of building site, Watagoda", should reach the General Manager not later than 12 noon on Tuesday, April 7, 1936.

Tenderers should state for what purpose the lease is required.

General Manager's Office, Colombo, March 19, 1936.

W. G. HILLS. Acting General Manager.



Ceylon Government Railway.

TENDERS are invited for the lease of 120 fruit bearing reserve land situated of the lease of 120 fruit bearing coconut trees (more or less) now growing on Railway reserve land situated of Kurana 4th Division, within the Urban District Council limits of Negombo town in the Negombo District of the Western Province, and standing on the eastern boundary of the railway line between 21 miles 12 charts and 21 miles 34 chains on the Puttalam line of the Cexton Government Railway.

The lease will be for a period of one year. Full particulars of terms and conditions can be obtained from the Engineer of Way and Works, Captain's Garden, Maradana.

Sealed tenders marked "Tender for the lease of coconut trees at Kurana" should reach the General Manager not later than 12 noon on Tuesday, April 7, 1936.

General Manager's Office, W. G. HILLS. Colombo, March 20, 1936. Acting General Manager.

G. S. WODEMAN, Food Controller,

TENDERS are invited for the construction of the following articles as per particulars and measurements given below. All tenders must reach the undersigned at 12 noon on April 6, 1936. The articles are subject to the approval of the officer then appointed for the purpose. For any further information, please apply to the undersigned :-

- (1) Coir weaving model looms -2, with teak wood $3\frac{1}{2}$ ft. by 3 ft. by $1\frac{3}{4}$ ft.; size of timber— $3\frac{1}{2}$ ft. by $2\frac{3}{4}$ in. by $1\frac{3}{4}$ in. Complete with heddle frames—4, and shafts-4.
- (2) Spinning wheels-sets-2-model in smaller size with teak wood.
- (3) Warping machines—2, model—21 ft. by 2 ft. dia. with teak wood—complete with creels and spools 12 fitted with $\frac{1}{4}$ in. iron pokes and brass bearings.
- (4) Tool box with lock and key-2-plain work- $3\frac{1}{2}$ ft. by 2 ft. by 11 ft.
- (5) Willowing machine-2, for cleaning fibre with teak wood and 24 pokes—portable—2 in. by I_2^1 ft. dia. with coverings.
- (6) Wooden shuttle-2, with teak wood ³5 in. by 3 in. by $1\frac{1}{3}$ in.
- (7) Quilling machine iron road fitted on teak wood and bamboo swifts—small size and its iron post fitted on teak wood—sizes $\frac{1}{4}$ in. by 9 in. and $\frac{1}{2}$ in. by 2 ft. respectively.

J. C. W. Rock Registrar-General and Director of Commercial Intelligence.

Colombo, March 24, 1936.

THE Chairman, Tender Board, General Treasury, P. O. Box No. 500, Colombo, will receive tenders up to 12 noon on Tuesday, April 7, 1936, for the supply of cooked provisions including milk to the Government Hospitals at Alutnuwara, Agrapatana, Dambulla, Deltota, Dolosbage, Madulkelle, Maskeliya, Mulhalkelle, Ramboda, and Watawala.

•.X

2. Tenders should be made on forms obtainable from the Director of Medical and Sanitary Services.

For further particulars see notice dated January 30, 1936, appearing in the Government Gazette No. 8,200 of January 31, 1936.

S. T. GUNASEKARA,

Acting Director of Medical and Sanitary Services. Colombo, March 24, 1936.

THE Chairman, Tender Board, General Treasury, P. O. Box No. 500, Colombo, will receive tenders up to 12 noon on Tuesday, March 31, 1936, for the supply of cooked provi-sions excluding milk to the Government Hospitals at Balangoda, Kahawatte, Karawanella, Kitulgala, Ratna-pura, Badulla, Haputale, Lunugala, Passara, and Matara. 2. Tenders should be made on forms obtainable from the Director of Medical and Sanitary Sourcies the Director of Medical and Sanitary Services.

3. For further particulars see notice dated January 30, 1936, appearing in the Government Gazette No. 8,200 of January 31, 1936.

S. T. GUNASEKARA,

Acting Director of Medical and Sanitary Services.

Colombo, March 24, 1986.

Colombo, March 27, 1936.

THE Chairman, Tender Board, General Treasury, P. O. Box 500, Colombo, will receive tenders up to 12 noon on Tuesday, May 19, 1936, for supplying meals to the inmates of the House of Detention, Mutwal.

Tenders should be made on forms obtainable on application from the Inspector-General of Police, Colombo, from whom all particulars on the subject can be obtained.

> H. L. DOWBIGGIN, Inspector-General of Police.

THE Factory Engineer, Government Factory, Kolonnawa, and the Officer in Charge, Outstation Works, Government Factory, Kolonnawa, will receive renders up to 12 noon on April 6, 1936, for supplying, and delivering the following hora timber :-

2 piles 34 ft. by 4 ft. average girth. 6 piles 30 ft. by 4 ft. 2 piles 31 ft. by 4 ft. 3 piles 31 ft. by 4 ft. 3 piles 31 ft. by 4 ft. 2 piles 29 ft. by 4 ft. , , , 4 piles 27 ft. by 4 ft. , , , "÷1 8 piles 20 ft. by 4 ft. 100

at Bentota bridge site, 39th mile, Colombo Galle road ; and the following hora timber :---

19 piles 23 ft. by 4 ft. average girth. 8 piles 18 ft. by 4 ft. ,, at the Government Factory, Kolonnawa.

2. Tenders should be made on forms obtainable on application from the Officer-in-Charge, Outstation Works, from whom all particulars can be obtained.

> T. H. LEADER, for Director of Public Works.

Public Works Office. Colombo, March 24, 1936.

THE Provincial Engineer, Southern Province, Galle, and the District Engineer, Hambantota, will receive tenders at their respective offices up to 12 noon on April 15, 1936, for-~

Constructing Additions to Hambantota Kachcheri. Plans, specification, conditions of tendering and bill of quantities can be seen and all information obtained at the District Engineer's Office, Hambantota, any week day between the hours of 9 A.M. and 4 P.M. (Saturdays, 9 A.M. and 12 noon).

T. H. LEADER, for Director of Public Works.

Public Works Office, Colombo, March 24, 1936.

SALES OF UNCLAIMED AND UN-SERVICEABLE ARTICLES, &c.

THE following articles will be sold by public auction at the Electrical Stores, Old Government Factory, Pettah, by Messrs. A. Y. Daniel & Son, Auctioneers, at 8 A.M. on Thursday, April 30, 1936 :--

13 baskets of sorts, 4 wire brushes, 5 galvanized buckets of sorts, 1 chequered plate of sorts, 2 chimneys for hurri-cane lanterns, 84 empty kerosene oil tins, 6 empty tins of sorts, 206 lb. brass scraps, 5 fire extinguishers, 600 lb. galvanized wire old, 3 blow lamps, 1 ladder, 2,148 lb. scrap copper wire (burnt, &c.), 7 tarpaulin covers assorted, 2 filt pumps, 6 motor car tyres, 3 motor car tubes, 10 hurri-oran lanterns, 1 compell oil engine mitten 1 motor minor cane lanterns, 1 Campbell oil engine piston, 1 motor mirror, 1 set side curtains, 1 Cheverolet truck broken crank shaft cylinders, 4 Chevrolet connection rod with bearings, 2 Chevrolet axles, 6 engine bearings, 12 piston rings for Chevrolet lorry, 8 valves for Chevrolet lorry, 1 oil can, 1 wooden junction box, 2 compound buckets, 1 stencil brush, 3 empire furnace without stand, 6 road stampers, 1 lot wooden tent frames, 11 batteries of sorts, 2 steel pipes 18 in. diameter, 1 cast iron waste cleaner, 2 main pistons, 2 piston liners, 4 cast iron pipes of sorts, 1 cast iron bends 15 in., 2 cast iron tee pieces of sorts, 2 cans with screw stopper, 2 sighting boards, 11 lb. calcium chloride (damaged), stopper, 2 signing boards, 11 ib. cathal monoride (damaged), 2 lots scrap iron, 19 empty fan barrels, 1 steel drum damaged, 1 ft. rubber hose $\frac{3}{4}$ in., 1 lot screws, 3 glass panes of sorts, 18 wooden barrels, 7 cable drums, 6 baskets Madampe, 1 bucket G.I., 1 frame bicycle, 4 lanterns hurricane, 3 ladders of sorts, 2 sewing machine motor, 3,419 lb. wire burnt and scrap copper, 12 lb. scrap brass caps.

C. H. BRAZEL, Chief Engineer and Manager, Electrical Undertakings. Colombo, March 19, 1936.

UNOFFICIAL ANNOUNCEMENTS.

The Hill Club Company, Limited. ****()

NOTICE is hereby given that the Forty-first Ordinary Annual General Meeting of the Shareholders of the Hill Club Company, Limited, will be held at the registered office of the Company The Hill Club, Nuwara Eliya, on Tuesday, April 14, 1956, at 6.30 p.M. Business.

vor the 1. To receive The twelve months ended statement of arrounds December 31, 1935

To elect two Directors.
 To appoint Auditors.

To appoint Auditors.

Proxies duly stamped and signed should reach this office not later than April 12, 1936.

(The Transfer Books of the Company will be closed from April 4 to 14, 1936.)

. By order of the Directors,

The Hill Club, L. F. LERWAY-DAY, Nuwara Eliya, March 31, 1936. Secretary.

The Gamawella Tea and Rubber Company, Limited.

NOTICE is hereby given that the Twentieth Annual Ordinary General Meeting of the Shareholders of the Company will be held at the registered office of the Company, National Mutual Duilding, Chatham street, Fort, Colombo, on Tuesday, April 7, 1936, at noon. Ŷ

Business.

ઝુરુ, To receive the report of the Directors and account^s 1. for the year ended December 31, 1935.

2. To elect a Director.

3. To appoint Auditors, and to transact such other business as may be duly brought before the Meeting. (The Transfer Books of the Comapny will be closed from

March 27 to April 7, 1936, both days inclusive.)

By order of the Directors,

BOSANQUET & SKRINE, LTD., Colombo, March 24, 1936. Agents and Secretaries.

Ceylon Theatres, Limited.

NOTICE is hereby given that the Seventh Ordinary General Meeting of Shareholders of this Company will be held at the registered office, Regal Theatre, Colombo, on Wednesday, April 8, 3936, at 10.30 A.M.

Braften fiss.

(1) To receive the report of the Directors for the year ended December 31, 1935.
(2) To declare Milvidend.
(3) To elect a Director.
(4) To elect Auditors for the current year.
(5) To transact any other business that of the Directors and accounts

(5) To transact any other business that may be duly brought before the Meeting. The Transer Register of the Company will be closed

from April 1 to 8, 1936, both days inclusive.)

By order of the Board,

Colombo, March 25, 1936.

Managing Director.

A. GARDINER,

Ceylon Printers, Limited.

NOTICE is hereby given that the Sixth Ordinary General Meeting of Shareholders of this Company will be held at the registered office, 8c, Parton's road, Colombo, on Wednesday, April 8, 1936, at 12 noon.

(1) To receive the report of the Directors and accounts for the year ended October 31, 1935.

- (2) To declare a dividend.
- (3) To elect a Director.
 (4) To elect Auditors for the current year.
- (5) To transact any other business that may be duly

brought before the Meeting. (The Transfer Register of the Company will be closed from April 1 to 8, 1936, both days inclusive.)

By order of the Board,

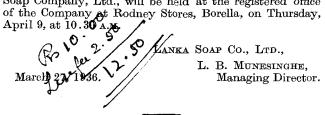
Colombo, March 25, 1936.

S. RATNANATHER,

Managing Director.

Lanka Soap Company, Limited.

THE Second Annual General Meeting of the Lanka Soap Company, Ltd., will be held at the registered office



$\mathcal{O}^{\mathcal{O}}$ The Uva Ketawella Tea Company, Limited.

NOTICE is hereby given that the Twelfth Annual Ordinary General Meeting of the Shareholders of the Company will be held at the Company's registered office, Chartered Bank building, Queen street, Colombo, on Tuesday, April 7, 1936, at noon.



1. There exists the report of the Directors and statement of accounts for the year ended December 31, 1935. 2.

To declare a dividend.

3. To elect a Director.

To appoint Auditors 4.

5. Any other business that may be duly brought before the Meeting.

Notice is hereby given that the Share Transfer Books of the Company will be closed from March 30 to April 7, 1936, both days inclusive.

By order of the Directors,

MACKWOODS, LTD., Agents and Secretaries. Colombo, March 27, 1936.

Auction Sale.

A Valuable Tea Estate.

In the District Court of Colombo.

Vs. No. 46,289.

K. W. David William Fernando of Pattiyagama, Galaha Defendant.

BY virtue of commission issued to me in the above case for the recovery of the sum of Rs. 8,741 87, together with interest on Rs. 8,284 at the rate of 6 per cent. per annum from August 1, 1931, till March 4, 1932, and thereafter on the aggregate amount at 9 per cent. per annum, till payment in full, and costs of suit, I shall sell by public auction at the spot on Saturday, April 25, 1936, at 4 P.M. the following, to wit :-

All those contiguous allotments of land called Yahallekele, Kandetennehena, and Kandetennehena Paluwewa, situated at Pattiyagama in Hewawisse korale in Pata Hewaheta, in the District of Kandy, Central Province; bounded on the north by Dotalugalla and Medakakele-oya, on the east by footpath, on the south-east by Wekettepotteoya, footpath, ditch, and Crown land, on the south by land claimed by villagers and Crown land, south-west and west by Crown land and land appearing in plan No. 44,604; containing in extent (exclusive of the path, water-course,

and reservation 20 links wide passing through the land) and reservation 20 links wide passing through the land) 56 acres 1 rood and 6 perches, according to title plan No. 59,045 dated March 28, 1863 suthenticated by Charles Sim, Surveyor-General, together with all rights, privileges, easements servitudes, and oppurtenences whatsoever to the said premises belonging or usually held, occupied, used, or enjoyed therewith and all the estate, right title, interest, property, claim, and demand whatsoever to the defendant into, out of, or upon the same For further particular, place apply to George A. Gratiaen, Esq., Proctor and Notary, Hulftsdorp, Colombo.

Auction Rooms. 10, Maliban street.

R. C. McHeyzer, Auctioneer and Broker.

Auction Sale. \স

Valuable Property at Junction of Dematagoda and

v atuable Property at Junction of Dematagoda and Reservoir Road.
UNDER commission issued to me in case No. 4,568,
D. C., Colombo, I shall sell by public suction on April 17, 1936, at 5 P.M. at the spot: — The land and buildings bearing assessment Nos (1)1A and 191B situated at Dematagoda road, Colombol: Wontaining in extent 2 66/100 perches.
For title deeds and other particulars, mease apply to A. M. Fuard, Esq., Proctor, Supreme Court, and Notary Public, Hultsdorp street, Colomoo.

21, Belmont street, A. C. KOELMEYER, Hulftsdorp, Colombo. Auctioneer and Broker. .

Auction Sale under Mortgage Decree in D. C., Colombo, 2.2 Case No. 4,077. Two Houses at Wilson street, Hulftsdorp.

W. Rosline Perera of Kolonnawa road, Dematagoda,

administratrix of the intestate estate of Dr. A. C. Perera, deceased

Kovenna Kalinger Mohideen of Wilson street, Colombo. FOR the recorder of the sum of Rs. 1,785 58, with interest thereon at 9 per cent. per annum from January 13, 1936, and costs of suit, I shall sell at the spot at 4 P.M. on Saturday, May 2, 1936: All those premises formerly bearing assessment Nos. 56 and 57 and presently Nos. 101 and 103 and a part of Ward No. 196 and marked letter "B" in plan dated July 30, 1930, situated a Wilson street. Colombo within the Municipal limits: in extent street, Colombo, within the Municipal limits; in extent $2 \cdot 95$ perches.

Further particulars from Messrs. Julius & Creasy, Solicitors, Colombo, or from me—

CHAS. H. PIERES, A.A.L.P.A., 'Phone No. 2607. Auctioneer and Broker. 6, Ferry street, Hulftsdorp.

Auction Sale under Mortgage Decree in D. C., Colombo,

Auction Saie under merson Case No. 3,513. Sale at the Spot op Opril 21, 1936, at 5 p.m. ALL that allotment of land bearing assessment No. 57, Paranawadiya road Maradana, within Municipality of Colombo; and bounded on north by assessment No. 84, east by lot "B" of this land, south by Paranawadiya road, and that by assessment Jos. 49 and 55; in extent 25 51 perches as pen plan No. 1,082 of November 24, 1932, made by P. P. Wierrasingher Surveyor. D' J. WICKREMESINGHE,

D: J. WICKREMESINGHE, Commissioner.

Auction Sale under Mortgage Decree in D. C., Colombo, Case No. 31,597. Case No. 31,597.

BY virtue of a commission issued to me in the above case,

BY virtue of a commission issued to me in the above case, I shall sell by public auction on Monday, April 20, 1936, at the spot at 2 P.M. the following property belonging to the defendant, Cornelius Wilfred, de Alwis of Wellawatta and others for the recovery of the sum of Rs. 5,000, interest and costs, less a sum of Rs. 1,857 25 4 All that allotment of land called Peragahamulawatta, situated in Gabbala village, Welgampetouwa, Kirigoda korale, in Karata District. Province of Sabaragamuwa; in extent to agree and 11 perches, as per survey No. 343,540 dated March 11, 121, made by C.S. Ingles, Esq., Surveyor-General. General.

Further particulars, from D. E. Weerasooriya, Esq., Proctor, Supreme Court, Colombo.

FRANCIS F. KRISHNAPILLAI, F.A.L.P.A., 167, Hulftsdorp. Auctioneer and Broker. . . A 3

Auction Sale under Mortgage Decree, Case No. 34,651,

D. C., Galle. BY virtue of a commission issued to me in the above case, I shall sell by public auction on Saturday, May 2, 1936, commencing at 4 P.M. apphe spot the following property, bound and executable for the recovery of the principal,

bound and executable for the recovery of the principal, interest, and costs due to the plaintiff as entered in the decree : A line on divided 9/12 parts of all that divided lot No. 1 of the land called Dondyber das Koralewalauwewatta alias Basparangerawatta and of the kitchen and old hath room at the back of the main building and entirety of the main building standing on the said lot No. 1 bearing Municipal assessment No. 21, situated at Kaluwella, Galle, Southern Province and containing in extent 1 rood and Southern Province; and containing in extent 1 rood and 14.26 perches.

Fort. Galle, March 24, 1936.

H. D. S. RATNAIKE, Special Licensed Auctioneer.

Auction Sale.

UNDER partition decree in D. C., Galle, case No. 32,973, I shall sell by public auction on Saturday, May 9, 1936, at

I shall sell by public auction on Saturday, May 9, 1936, at 2.30 P.M. at the spot the following premises, to wit :--All that the land called one-singh portion of Etigalduwe-watta, situated at Vilegod, in Ambalangoda in the Wella-boda pattu of Galle District; in extent 1 food and 34 29 perches. The said land will be sold in two separate blocks as per plan No. 302 dated Outeder 1, 1933 made by Mr. C. de S. Ginige, Licensed Surveyor, first among the co-owners at the appraised value thereof, and if not bid over and purchased by any one of them, such will immediately, thereafter, be put any one of them, such will immediately, thereafter, be put up for sale among the public in terms of the Partition Ordinance, No. 10 of 1863. Further particulars from H. de S. Kularatne, Esq.,

Proctor, Supreme Court, Notary Public, and J.P., U.P.M., or to me-

G. SIEBEL DE SILVA, Ambalangoda, March 16, 1936. Commissioner.

Auction Sale under Mortgage Decree in D. C., Galle,

Auction Sale under Mortgage Decree in D. C., Galle, Case No. 33,813. UNDER commission in the above ease, I shall sell by public auction the following properties on April 17, 1936, commencing at 9.30 A.M. at land No. 4 (1) All that lot No. 1 of Kandegodawatta, situated at Gonapinuwela in/Hikkadiuma in Galle District, in extent I rood and 12 05 perches. (2) Lot No. 2 of altro, containing 7 roof and 21 perches. (3) Lot No. 4 ditto, containing 27 rof perches. (4) Half part of trees and set and entire house standing thereon of the contiguous lands called lots 2, 2A, and 2B of Malapalawatta, situated at Gonapinuwela aforesaid, containing I acre 2 roods and 14 perches. aforesaid, containing 1 acre 2 roods and 14 perches.

For further particulars, please apply to E. C. Abeygoonawardena, Proctor, Galle, or to me-

A. H. Albert de Silva, Balapitiya, March 23, 1936. Commissioner.

Auction Sale under Partition Decree.

Auction Sale under Partition Decree. BY virue of a commission issued to me in D. C., Galle, case No. 33,610, I shall sell by public auction on Saturday, May 9, 1936, commencing at 9,50%, at the spot :--All that the allotments of land called and marked lots A, A1 and B of Mawataboda Ambagatabaata dist Mantrividanekebella, situated at Patabodimilla in Ambatangoda in the Wella-boda pattu of Walle District, Southorn Province, and containing in extent 1, reod and 27.5 Ferdices. The said land will be sold in 10 separate bocks (excluding lot No. 8) as per plan No. 220 made by Mr. K. M. R. de Silva, Licensed Surveyor, Ambalangoda, and filed of record, first among the co-owners at the appraised value thereof, and if not purchased by any one of them, it will immediately thereafter be put up for sale among the public in terms of

thereafter be put up for sale among the public in terms of the Partition Ordinance, No. 10 of 1863.

Peraliya, A. KAVIS DE SILVA, Hikkaduwa, March 21, 1936. Auctioneer.

Application for Enrolment as a Notary Public. I, Attanayaka Atchige Don Sugatan Seelawansa of Talawatuhenpita inches Adikari pattu of Siyane korale in the District of Colombo, defineeby give notice in terms of rule 2 in Schedule 15 of Ordinance No. 1 of 1907, that, the nomina hence, I shalkapply for the Registrar-General to be assuited and enrolled a Natory Public to practise in the Sinhalese language in the District of Ratnapura. March 25, 1936.

APPLICATION FOR FOREIGN LIQUOR LICENCES, & 0 nor

I hereby give notice that I have of applied to the Government Again, W the licence shown in the schedule here February 10, 1936. Western Province, for licensing period ending September 30, 1936 annexed, for the

Nonedule. Name and address of applicant : Delmege, Forsyth & Co., Ltd., York street, Fort, Chombo. Description of licence on licences applied for : Foreign liquor wholes le licence. State whether approach is for renewal of existing licence or for a new licence : New licence.

Situation of premises to be licensed : Suduwella stores,

22, Rudd's lane, Maradana. Delmege, Forsyth & Company, Ltd.,

N. O. C. MARSH, Director.

Name and addites of applicant, P. H. K. R. Ranasinghe of 148, Main street, Colombo.

Description of licence applied for : Medicated wines and rectified spint; State whether application is for renewal of existing licence or licences or for a new licence or licences : New

licence.

Situation of premises to be licensed : Ranasinghe Bros., 148, Main street, Colombo.

· P. H. K. R. RANASINGHE.

MISCELLANEOUS DEPARTMENTAL NOTICES.

Notice of Sale.

"A quantity of coal (about 4 tons) salved from the ss. "Sicilia" and ss. "Clan Mackay" reported wrecked in Galle Harbour on May 6, 1905, and February 21, 1906, respectively, will be sold by public auction at 2.30 P.M. on Thursday, April 16, 1936, at Warehouse No. 1, Customs premises, Galle:

H. J. L. LEIGH-CLARE, H. M. Customs, for Principal Collector of Customs Colombo, March-21, 1936. and Superintendent of Wrecks.

Customs (Textile Quotas) Notification No. 36/1.

THE CEYLON IMPORTATION OF TEXTILES (QUOTAS)

ORDER IN COUNCIL, 1934.

Certificate of Origin for Empire Textiles.

IT is hereby notified that, in accordance with Regulation 1 of the Regulations made by the Officer Administering the Government of Ceylon, under the above Order in Council, dated September 5, 1935, published in the Ceylon Govern-ment Gazette No. 8,143 of September 6, 1935, the following Chambers of Commerce in the United Kingdom of Great Britain and Northern Ireland have been approved by the Principal Collector of Customs and are added to the list of those authorized to endorse declarations of origin in respect of textiles referred to in the above regulations :

Chambers referred to.

Batley. Bolton. Carlisle. Preston.	Dundee. Northampton. Southampton.
H. M. Customs,	G. S. WODEMAN,
Colombo, March 26, 1936.	Principal Collector.

Schools attached to Places of Religious Worship.

ڲڒ

P/Punawitiya Temple School. P/Galkulama Temple School. Bd/Ilukpelessa Temple School. Mt/Mettihakka Temple School.

17733

Education Office, Colombo, March 20, 1936.

L. McD. Robison Acting Director of Education.

Bd/Hopton Estate School.

NOTICE is hereby given that the above school situated in the Badulla District of the Province of Uva, under the management of the Superintendent, has been registered as a grant-in-aid school with effect from March, 1935.

L. McD. Robison, Education Office, Colombo, March 27, 1936. Acting Director of Education.

C/Salvation Army Children's Home for Girls, Dehiwala.

NOTICE is hereby given that an application has been received from the General Manager, Salvation Army Schools, for grant in aid of the above Orphanage which is situated in the Salpiti korale, Colombo District of the Western Province.

Observations will be received not later than April 27, 1936.

Education Office, L. McD. Robison, Colombo, March 27, 1936. Acting Director of Education.

Ch/Wennappuwa New English School (R. C.).

NOTICE is hereby given that the above school situated in Pitigal korale, Chilaw District of the North-Western Province, under the management of the Very Rev. Father D. T. de Silva, O.M.I., has been registered as a grant-in-aid school with effect from July, 1935.

Education Office, L. McD. Robison. Colombo, March 27, 1936. Acting Director of Education.

G/Kalegane Abhaya S. M. (Maintained) School.

NOTICE is hereby given that an application has been received from The Chairman, Municipal Education District Committee, Galle, for the removal of G/Kalegane Abhaya Sinhalese Mixed (Maintained) School; under his management, to a site about 150 yards away from the existing school building.

Observations will be received not later than April, 1936.

Education Office L. McD. Robison, Colombo, March 23, 1936. Acting Director of Education.

A/Kainattama Sinhalese Mixed School.

NOTICE is hereby given that the above school situated in the Hurulu palata, Anuradhapura District of the North-Central Province, has been registered as a school maintained under clause 32A of the Code of Regulations for Assisted Vernacular and Bilingual Schools with eff. ct from April 1, 1936

Mr. R. J. F. Mendis, Divisional Inspector of Schools, C.D., has been appointed Manager of the said school.

Education Office. L. McD. Robison, Colombo, March 27, 1936. Acting Director of Education.

Change of Management.

NOTICE is hereby given that Rev. D. Karunaratne has been appointed Manager of the school mentioned below in place of Rev. C. S. Green.

School referred to : K/Attaragama S. M. (C. C.) School.

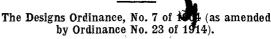
Education Office L. McD. Robison, Colombo, March 23, 1936. Acting Director of Education.

Change of Management.

NOTICE is hereby given that the Rev. C. H. Wikrama-nayake has been appointed Manager of the school mentioned below in place of the Rev. J. E. Hardy.

School referred to : St. Michael's Mixed English School, Polwatta.

Education Office, L. McD. Robison, Colombo, March 21, 1936. Acting Director of Education.



IN compliance with the requirements of Rule 10 of the rules made under section 33 of the Designs Ordinance, No. 7 of 1904, as amended by Ordinance No. 23 of 1914, and published in the Government Gazette No. 7,415 dated September 12, 1924, notice is hereby given that the copyright in the Design No. 261 in Class 3 in the name of Cussons Sons & Co., Ltd., was duly extended for a second period of five years from August 14, 1936.

Registrar-General's Office, Colombo, March 20, 1936.

J. C. W. Rock, Registrar of Designs.

Protective Zone.

WHEREAS hoof-and-mouth disease exists in the division of Kilakkumula(South, Sinhalese division, and the said area has been declared infected in terms of section 5 of Ordinance No. 25 of 1909.

It is hereby notified that the area is declared a protective zone as provided for in regulation 18 of the regulations framed under Ordinance No. 25 of 1909, and published in Government Gazette of February 27, 1925.

No person shall take any cattle or animal into or out of the said protective zone without a permit from the Assistant Government Agent, Mullaittivu, or from an officer appointed by him in that behalf.

This order shall take effect from the date hereof.

F. DE S. JAYARATNE,

Assistant Government Agent. The Kachcheri, Mullaittivu, March 18, 1936.

Closing of Udappu Bridge, 621 Mile Toppu-Puttalam Canal.

North-Western Province.

IT is hereby notified that Udappu bridge situated on the 624 mile Toppu-Puttalam Canal on the minor road from Battuluoya to Pulichchakulam will be closed to all traffic commencing from April 1 to April 30, 1936, both days inclusive, to enable repairs to be carried out to the bridge.

A ferry boat is provided for the convenience of pedestrians.

Vehicles to Udappu village can proceed via Pinketiya bridge over the canal.

A. S. BARKER, Public Works Office, for Director of Public Works. Colombo, March 24, 1936.

Closing of the Naula-Elahera Road to Traffic.

CENTRAL PROVINCE, NORTH.

Matale District.

IT is hereby notified that the Naula-Elahera road will be closed to all wheeled traffic from March 23, 1936, until further notice owing to improvements to the road.

Public Works Office Colombo, March 19, 1936.

A. S. BARKER for Director of Public Works.

NOTICE UNDER "THE EXCISE ORDINANCE, No. 8 OF 1912."

Local Option Polls, Nuwara Eliya District.

IT is hereby notified that the Assistant Government Agent, Nuwara Eliya, in exercise of the powers vested in him by rule 6 of Excise Notification No. 146 published in *Government Gazette* No. 7,478 of August 14, 1925, as amended by Excise Notifications Nos. 180, 187, 194, 221 225, and 231, has appointed the dates and places mentioned in the subjoined schedule for recording the votes for the purpose of ascertaining whether 60 per cent. of the inhabitants of the areas mentioned therein are in favour of granting the licences specified in the said schedule.

SCHEDULE.

No person shall be entitled to vote unless his name is on the final list of voters in respect of each area.

The Kachcheri, Nuwara Eliya, March 20, 1936.

R. M. DAVIES, Assistant Government Agent.

		(Time of Polling: 8 A.M. to 12 noon and 1 P.M. to 6 P.M.)	
Name of Tavern.	Date of Polling.	Voting Area.	Polling Station.
 Toddy tavern at Watagoda Toddy tavern at Karagas- 	April 21, 1936 April 23, 1936	Villages : Dimbula Bazaar and Watagoda Bazaar Estates : Wattegodde, Meddecombra, Yoxford, Devon, East Holyrood, West Holyrood, Great Western, and Harrow Villages : Gerendiella, Tavalantenna, Katukitula, Karagas- talawa, Sangilipalama, Handapangama, Ambatalawa, Ota-	Temporary building on the Volley Ball Ground at the Railway Station premises at Watagoda Temporary building on the land called Walawwewatta at Kara-
talawa		lawa, Panangammana, Deluntalamada, Gankewela Estates : Glenloch Group, Katukitula, Hellbodde, Wavendon, Tawalantenna, Balapokuna	gastalawa

TRADE MARK NOTICES.

NOTICE is hereby given that any person who has grounds of objection to the registration of the following Trade Mark may, within two months from the date of this Trade Mark may, within two months from the date of this *Gazette*, lodge Notice of Opposition on Form T. M. No. 7 bearing an uncancelled or impressed stamp of Rs. 20. The period for lodging Notice of Opposition may be enlarged by the Registrar if he thinks it and upon such terms as he may direct. (1) Trade Mark No. 6,430. (2) Date of Receipt : March 6, 1936. (3) Applicant (Profrieter of the Trade Mark): AUSTRALASIAN CONFERENCE ASSOCIATION, LIMITED (a Company duly incorporated in the State of New South Wales, Commonwealth of Australia, under the

New South Wales, Commonwealth of Australia, under the "Companies Acts, 1899 and 1900"), Fox Valley road, Wahroonga, State of New South Wales, Australia; manu-facturers and merchants. (4) Address for service in the Island: C/o F.J. & G. de Saram, Colombo. (5) Class: 42. (6) Goods: Substances used as food or as ingredients in food. (7) Representation of the Trade Mark:

WEET-BIX

Registrar-Generals' Office, J. C. W. Rock, Colombo, March 18, 1936. Registrar of Trade Marks.

NOTICE is hereby given that any person who has grounds of objection to the registration of the following Trade Mark may, within two months from the date of this

Gazette, lodge Notice of Opposition on Form T. M. No. 7 bearing an uncancelled or impressed stamp of Rs. 20. The period for lodging Notice of Opposition may be enlarged by the Registrar if he thinks fit and upon such terms as he may direct.

(1) Trade Mark No. 6,364. (2) Date of Receipt : Novem-(1) Irade Mark No. 0,004. (2) Late of Receipt : November 27, 1935. (3) Applicant (Proprietor of the Trade Mark): PEEK, FREAN & CO., LIMITED (a Company duly incorporated under the laws of Great Britain), 158, Drummond road, Bermondsey, London, S.E. 16, England; manufacturers. (4) Address for service in the Island : C/o Julius & Creasy, Colombo. (5) Class: 42. (6) Goods: Biscuits. (7) Representation of the Trade Mark :



Registration of this trade mark shall give no right to the exclusive use of the letters "D D" and the device of the Biscuits.

To be associated with the trade mark No. 6,363 under section 24.

Registrar-General's Office, Colombo, March 11, 1936.

J. C. W. Rock. Registrar of Trade Marks.

LOCAL GOVERNMENT NOTICES.

Sale of Properties, Urban District Council, Dehiwala-Mount Lavinia.

NOTICE is hereby given that in the absence of movable properties liable to seizure, (1) rents and profits from 1 to 3 years, (2) timber and produce, (3) materials of house, and (4) the under-mentioned properties themselves seized in virtue of a warrant issued by the Chairman, Urban District Council, Dehiwala-Mount Lavinia, in terms of 140th clause of Ordinance No. 6 of 1910, for arrears of assessment rates due on the premises mentioned in the subjoined schedule for 3rd quarter, 1935, will be sold by public auction on the spot at the time therein mentioned, unless in the meantime the amount of rates and costs be duly paid.

Urban District Council Office, J. VINCENT MENDIS, Dehiwala, March 23, 1936. Chairman.

SCHEDULE.

TIME OF SALE : TO COMMENCE AT THE FIRST-NAMED PREMISES AT 9 A.M. EACH DAY.

Friday, May 1, 1936

Ratmalana South: Nos. 5, 9, 10, 12, 13, 15, 18 and 18A, 18B, 21, 21A, 23, 25, 27, 29, 31, 36B, 39, 43, 45A, 46A, 48.

Monday, May 4, 1936.

Ratmalana South: Nos. 48A, 50 and 51A, 51, 52, 53, 55, 55A, 59A, 62, 63, 66, 67, 69, 72, 82, 84, 85, 88A.

Thursday, May 7, 1936.

Ratmalana South : Nos. 93, 97, 99, 100, 102, 105, 106, 109c, 111, 112b, 113A, 115, 117, 118, 122, 123, 127A, 128, 128A, 131.

Friday, May 8, 1936.

Ratmalana South : Nos. 133, 133A, 135A, 136, 137, 138, 139A, 141A, 142, 144, 145, 148, 150, 151, 152, 154, 155, 156, 162, 164, 168, 168A, 173, 175, 179 and 180, 181.

Monday, May 11, 1936.

Ratmalana South : Nos. 183, 184A, 184A2, 184c, 186, 190, 193A, 196, 198, 201, 204, 205A, 208, 214, 215, 219, 225, 227, 229, 230, 233 and 234, 235, 236, 237, 238.

Tuesday, May 12, 1936.

Ratmalana South : Nos. 238A, 242, 245, 247, 248, 249, 252A, 254, 259, 263A, 268, 269D, 271, 273, 281, 281A, 286, 286А, 290, 291, 292, 295, 300, 307, 308, 308А, 308В.

Wednesday, May 13, 1936.

Ratmalana South: Nos. 309, 310, 313, 314, 318, 319A, 321, 329, 329A, 330, 332, 332A, 336, 336A and 336B, 336C, 337, 338, 341, 342, 342A, 343, 352, 353M, 355, 356, 357, 357c, 358.

Thursday, May 14, 1936.

Ratmalana South: Nos. 360, 360A, 360B, 361, 362, 363, 364, 365, 366A, 367, 368, 370, 377, 378, 384, 385, 385A, 387, 388, 389, 395, 396, 401, 402.

Friday, May 15, 1936.

Ratmalana South: Nos. 403, 414, 415, 419, 423, 424, 431, 432, 435A, 437, 438, 440, 441, 444, 448, 451, 452, 454, 460, 464, 465, 468, 473, 477A, 478.

Monday, May 18, 1936.

Ratmalana South: Nos. 482, 484, 485, 488c, 488d, 491, 500, 501, 505, 506, 509A, 512, 520, 522, 522A, 522B, 526, 529, 533A, 533B, 533D2, 535, 537, 540, 541, 545, 554, 556c, 558, 561, 563A, 564, 565, 563B.

Tuesday, May 19, 1936.

Ratmalana South: Nos. 566A, 573B, 575, 577, 577A, 578, 578A, 578A1, 581, 581A, 581B, 583, 584, 586, 591, 592, 595, 596, 597, 598, 599, 599A, 600.

Wednesday, May 20, 1936.

Ratmalana South: Nos. 601, 602, 603, 605, 606, 607, 609, 610, 611, 612, 613, 614, 615, 616, 617, 618, 618A, 620, 621, 621A, 622, 623M, 624, 625, 626, 625A, 669, 670, 671, 674, 675, 35B.

Sale of Properties, Urban District Council, Ratnapura.

NOTICE is hereby given that in the absence of movable property liable to seizure, (1) rents and profits from 1 to 3 years, (2) timber and produce, (3) materials of house, and (4) the under-mentioned properties themselves seized in virtue of a warrant issued by the Chairman of the Ratnapura Urban District Council in terms of the 137th Clause of Ordinance No. 6 of 1910, for arrears of assessment tax and water rate due on the premises mentioned in the subjoined schedule for 1st quarter, 1935, will be sold by public auction on the spot at the time therein mentioned unless in the meantime the amounts of assessment tax, water rate and costs, be duly paid.

P. A. DHARMADASA, Urban District Council Office Chairman. Ratnapura, March 17, 1936.

SCHEDULE.

TIME OF SALE : COMMENCE AT THE FIRST-NAMED PREMISES AT 9 A.M. EACH DAY.

Monday, April 6, 1936.

Ratnapura Main road : 14, 19, 20, 20A, 22, 22A, 26, 28, **Kathapura Main roau**: 14, 19, 20, 20A, 22, 22A, 20, 20, 31, 32, 35, 36, 45, 46, 47, 51 and 51A, 52, 53, 54, 65, 73A, 73B, 79, 82, 83, 86, 90A, 91, 91A, 98, 103A, 104A, 108A, 110, 111, 111A, 112, 112A, 112B, 113, 114, 117, 118 and 119, 120, 126 and 127, 128, 128A, 128B, 128C, 137, 139, 144, 162A, 165C, 188A, 197, 212A, 214 and 215, 220, 237A, 242, 250, 100, 125, 124, 125, 124, 104, 200, 227 100, 125, 134, 135, 136, 194, 200, 227.

Tuesday, April 7, 1936.

Hellings road: 6, 7, 8, 10, 13 and 14, 17, 18, 18A. Hospital road: 9c, 188, 19, 19a, 19b, 19c, 20, 21, 22, 23, 24, 25, 30, 32A, 36, 41A, 42, 45, 46A, 46B, 46C, 47A, 47D, 47F, 48A, 49, 49B and 49c, 54, 58 and 59, 61A, 65A, 72 and 73, 77A, 79, 80, 38, 38A, 40, 46.

Wednesday, April 8, 1936.

Riverside road: 2, 4, 5, 6, 7, 11, 11A, 12, 13, 19, 20, 21, 22, 23, 24, 25, 26, 26A, 30, 33, 33A, 33B, 35A, 36, 36A, 36B, 37, 38, 39, 39A, 39B, 42, 43, 44, 45, 45A, 46 and 47, 52, 34 and 34A.

Thursday, April 16, 1936.

Warakatota road : 6, 6A, 6B, 7, 8, 9, 10, 11, 15, 16, 17, 17A, 18, 19, 21c, 26, 26A, 27, 29, 32A, 32B, 33, 33A, 35, 40, 40A, 40B, 41, 43, 44, 44A, 14.

Saturday, April 18, 1936.

Mosque road : 7, 8, 9, 12, 13, 3, 4. Mosque lane : 1, 3, 8, 9, 11, 16, 17, 18, 19.

Monday, April 20, 1936.

Cross road : 4, 16, 17, 17A.

Debichchia road : 8, 9, 15. Fort lane : 3, 5, 6, 7A.

Esplanade road : 5.

Tuesday, April 21, 1936.

Pattiaowite lane: 2, 4, 10, 10A, 19, 21, 22, 3, 5, 6, 7, 8 and 9, 9A, 11, 12, 13, 14, 15, 15A, 17, 20.

Wednesday, April 22, 1936.

Church road : 11, 12, 13, 16, 20, 20A, 22, 2, 2A, 2B, 17. Goods Shed road : 3, 5.

Coods Shed road : 5, 5. Inner-Circular road : 1, 3, 42, 13, 14, 17, 17A, 19, 21, 22, 22A, 22B, 24, 27, 27A, 28A, 29A, 29B, 31, 32, 33, 33A, 33B, 33c, 36, 38, 40, 50, 52A, 53, 54, 55 and 55A, 57, 57A.

Thursday, April 23, 1936.

Outer-Circular road : 2, 2A, 2B, 2C, 2D, 8, 9, 9A, 9B, 13, 13A, 15, 16, 18, 19, 20, 27, 27A, 31, 32B, 33, 42, 43, 52, 53, 55, 560, 60, 65.

Saturday, April 25, 1936.

Weralupe Main road: 8, 9, 15, 19, 20, 21, 22, 23, 23A, 23B, 24, 25, 28, 29, 30, 34, 37, 38 and 38A, 39, 40, 44, 45, 58, 59, 61, 62, 63, 63A, 64, 65, 74, 76, 77, 78, 79, 80, 85, 86, 88A, 96, 98 and 99, 102, 7, 26.

Monday, April 27, 1936.

Weralupe Old road : 12, 14, 15, 16, 17, 18, 20, 21, 24A, 26, 28, 32, 33, 34, 39, 47, 48, 50, 51, 54, 57, 59, 60, 62, 66, 67, 68, 69, 70, 71, 72, 74, 74A, 75, 75A, 75B, 77, 80, 82, 85, 86, 89, 91, 92, 95, 96, 99, 101, 102, 103, 105, 105A, 106, 106A, 106B, 106C, 107, 108, 110, 111, 112, 113, 114, 121, 122A, 126, 128, 129A, 130, 130A, 131, 133, 134, 135, 137, 143, 145, 146, 73, 78, 79.

Tuesday, April 28, 1936.

Nambapana road: 3, 3A, 5A, 6, 7, 15, 16, 23, 33 and 33A, 35, 36, 37, 38 and 39, 39A, 39B, 53, 56, 61, 64, 65, 67, 69, 69A, 69B, 69C. Madurawela path: 1, 3, 9, 10.

Wednesday, April 29, 1936.

Kospelawinne road : 1, 6, 11, 15, 15A, 17, 18.

Thursday, April 30, 1936.

Getangama road : 9, 15, 17, 20, 21, 23, 48, 49, 50A, 51, 53, 56, 61, 62, 63, 65, 66, 68, 70, 71, 72, 73, 74, 75, 76, 77A, 81, 82, 83 and 83A, 84, 87A, 88, 89, 91A, 92, 92A and 92B, 93A, 94, 98, 103, 108, 109, 110, 111, 112, 115, 115A, 116, 120A, 124, 126, 127, 128, 129, 129A, 131, 132, 135, 137, 137A, 139, 140, 142, 143, 146, 148, 149.

Monday, May 4, 1936.

Getangama road : 151A, 154, 154A, 155, 156, 157, 158, 159, 159A, 159B, 159C, 163, 167, 168, 168A, 170, 171A, 171B, 174, 176, 178, 179.

Monday, May 11, 1936.

Thomson avenue: 4, 4A, 7, 9, 15, 17, 18, 19, 20, 21, 21A, 23, 24, 25, 26, 26A, 27, 29, 30, 31, 34, 35, 36, 37, 41, 53, 54, 63, 67, 68A, 82, 83, 84, 90, 91A, 93, 94, 95, 96, 97, 98, 98A, 99, 100, 101, 102, 104, 105.

Tuesday, May 12, 1936.

Browning road: 1 and 2, 2A, 3, 4, 5, 5A, 6, 7, 7A, 14, 16, 16A, 18, 21, 24, 26 and 26A, 27, 33, 34.

Wednesday, May 13, 1936.

Muwagama road : 6, 8, 9, 13, 16, 17, 18, 19, 20, 21, 22, 24, 25, 26, 27, 28, 29, 30, 31, 32, 32A, 34, 37, 38, 38A, 39, 40, 41, 43A, 46, 54, 55, 58 and 58A, 59, 63, 64, 69, 71, 75A, 78, 80, 82, 83, 84, 85, 86, 87, 87A, 93, 94, 95, 98, 98A, 98B, 99, 102, 102c, 106A, 106B, 107, 108, 109.

Thursday, May 14, 1936.

Muwagama road : 112, 112A, 114, 114A, 121, 123, 124A, 125, 126, 128, 130, 131, 132, 133, 134, 135, 136, 138, 139, 140, 141, 145, 147, 148, 149, 150, 154, 156, 157, 158, 159, 160, 161, 164, 166, 178, 179, 180, 115.

Monday, May 18, 1936.

Malwala road : 1_A , 4_A , 5, 7_A , 9, 10, 11, 12, 12A, 14, 15, 16, 18, 19, 20, 20A, 24, 25, 26, 27, 27A, 28, 30, 33, 34, 34A and 35, 36, 38 and 38A, 39, 44, 46, 48, 50, 54, 57, 59, 61, 62, 68, 69A, 71, 71A, 74, 75, 81B, 82, 83A, 85, 86, 4, 6, 6A.

Tuesday, May 19, 1936.

Gilimale road: 20, 22, 27, 28, 30, 31, 32A, 33, 34, 41, 41A, 42, 45B, 49, 50, 51, 52, 55, 56, 58, 61, 62, 62A, 64, 65B, 68, 69, 7J, 72, 75, 77, 80, 87, 88, 91, 91A, 91B, 92, 92B, 92C, 94A, 99, 102, 106, 109, 110, 111A, 112, 112A, 113, J14.

Wednesday, May 20, 1936.

Batugedara Main road : 6, 12, 13, 14, 15, 16, 17, 18, 18A, 19, 23, 26, 27, 29, 30, 31, 32, 33, 35, 36, 38, 38A, 43, 44A, 45, 48, 57, 58, 59, 60, 62, 63, 64, 65, 66, 77, 78, 79, 80, 81, 82, 83, 84, 85, 86, 90A, 91, 91A, 92, 92A, 93, 98A, 103, 104, 106, 121, 123, 124, 125, 130, 136, 146, 147, 149.

Thursday, May 21, 1936.

Batugedara Main road : 153, 158, 159, 165, 174, 175A, 178, 179, 182, 183, 188, 189, 191, 192, 193, 194, 195, 201, 203, 204, 206, 207 and 207A, 214, 218, 219, 220, 222, 224A, 226, 230, 233, 233A, 238 and 238A, 239 and 239A, 242, 246, 250 and 251, 256, 257, 258, 262, 263, 263A, 264, 265, 266, 269, 270, 273 and 276, 274, 276A, 288, 289, 290, 290A, 22, 120, 186, 252, 287.

Monday, May 25, 1936.

Batugedara Old road : 5, 6, 7, 12, 14, 16A, 17, 19, 20, 23, 27, 33, 35, 37, 38, 38A, 40, 45, 48, 53, 57, 58A, 60, 60A, 63, 63A, 64, 68, 68A, 69, 70, 70A, 70B, 70C, 72, 73, 74A, 76, 77 and 78, 85, 86, 87, 87A, 87B, 88, 90, 94, 95, 98 and 99, 100, 101, 102, 102B, 103B, 104, 105 and 105A, 108, 112, 114.

Tuesday, May 26, 1936.

Batugedara Old road : 116, 118, 119, 120, 124, 126, 129, 133A, 137A, 138, 141, 142, 143, 146, 151, 155, 157, 158, 4A.

Wednesday, May 27, 1936.

Angammana road : 1, 2, 3, 7, 8, 9, 10, 11, 28A, 31, 32, 33, 34, 35, 40, 42, 43, 46, 47, 48, 52, 61, 65, 66, 74, 74A, 78, 78A, 79, 79A, 87, 88, 88A and 88B, 92, 93, 94, 95, 97, 99, 99A, 100, 100c, 101, 102, 102A, 107, 108, 109, 112, 113, 114, 116, 118, 126, 128, 128A, 129, 130, 134A, 138, 142A, 142B. 143, 144, 146.

Thursday, May 28, 1936.

Angammana road : 152, 155, 160, 160A, 161 and 162, 164, 167A, 170, 170A, 172, 173A, 174 and 175, 178, 178A, 179, 180, 185, 185A, 194A, 196, 196A, 199, 200, 201, 202, 203, 210, 211, 212, 213, 165A.

Sale of Properties, Urban District Council, Kegalla.

NOTICE is hereby given that the movable property found in the house, and in the absence of movable property liable for seizure, (1) rents and profits from 1 to 3 years, (2) timber and produce, (3) materials of house, and (4) the under-mentioned properties themselves seized in virtue of a warrant issued by the Chairman, Urban District Council, Kegalla, in terms of 140th clause of Ordinance No. 6 of 1910, for arrears of assessment rates due on the premises mentioned in the sub-joined schedule, for the 3rd quarter, 1935, will be sold by public auction at the spot at the time therein mentioned unless in the meantime the amount of the assessment rates and costs be duly paid. Further particulars can be obtained from the Office of the Urban District Council. Kegalla.

J. H. FERNANDO,

Office of the Urban District Council, Chairman. Kegalla, March 20, 1936.

TIME OF SALE : TO COMMENCE AT 8.30 A.M. ON MONDAY, APRIL 6, 1936.

SCHEDULE.

Nos. of Premises: 31, 35, 205, 246, 259, 260–261, 262, 263, 265, 289, 307, 318, 344, 249, 350, 353, 392, 406, 446, 447, 454, 488, 604, 679, 704c, 716, 717, 723, 743D, 865–866.

URBAN DISTRICT COUNCIL, KEGALLA.

Statement of Revenue and Exp	penditure for the Year 1935.
Revenue.	Amount. Total.
	Rs. c. Rs . c.
A.—General revenue B.—Thoroughfares C.—Resthouse and ambalams D.—Council lands and buildings E.—Public health F.—Public Recreation G.—Cemeteries H.—Dog Registration I.—Weights and Measures J.—Electricity Department K.—Fire Protection	$\begin{array}{cccccccccccccccccccccccccccccccccccc$
	evenue 52,699 84
Deposits	101 60
Advances	231 48
Balance on Ja	53,032 92 anuary 1, 1935 13,309 92
	Total 66,342 84
Expenditure.	Rs. c. Rs. c.
AGeneral Expenditure	7,711 16
B.—Thoroughfares	7,954 53
CResthouses and ambalams	1,140 35
D.—Council lands and buildings	1,765 95
E.—Public Health	8,529 73
F.—Public Recreation G.—Cemeterics	526 49
G.—Cemeterics H.—Dog Registration	$\begin{array}{cccccccccccccccccccccccccccccccccccc$
I.—Weights and Measures	171 0
JElectricity Department	21,182 5
K.—Fire Protection	27 35
Total	Expenditure 49,315 86
Deposits : Cash Rs. 501.60 and XE	E Rs. 10 511 60
Advances : Cash Rs. 181.17 and XH	E Re. 0.25 181 42
Balance on Decem	50,008 88 aber 31, 1935 16,333 96
	66,342 84

I, James Herbert Fernando, Chairman, Urban District Council, Kegalla, do hereby swear that to the best of my knowledge and belief the above is a true and correct statement of all monies received and paid during the year 1935, on account of the Urban District Council of Kegalla.

Cert	tifie	ed :	
	~		

G. B. P. ATURUPANE, Member.

Sworn to before me at Kegalla, this 16th day of March, 1936.

A. I. ABEYWICKRAMA, Justice of the Peace.

J. H. FERNANDO,

Chairman.

Statement of Assets and Liabilities for the Year 1935.

Assets.		Rs.	c.	Rs.	c.
Cash in Kegalla Kachcheri	••	12,701	23		
Less outstanding payment order	••	15	90		
Receipt order not brought to account December	in 	11	20	12,696	29
Cash in the Imperial Bank, Colombo		4,302	41	12,090	93
Less outstanding cheques	••	1,064	98	3,237	43
Cash in the Ceylon Savings Bank			••	400	0
		Total		16,333	96

		manuonen en				Tro.	O. 1
c.	Deposits Balance, Surplus Receipt order not	 brought to	 account in	Decembe	•• ••	480 15,842 11	0 76 20
	·			Total	• • •	16,333	96 ·
53	I, James Herber of Kegalla, do here belief the above is Liabilities of the U 1935.	by swear th a true and	at to the be correct acc	st of my count of	knov the	vledge a Assets a	nd nd
43				J. H. F		ando, airman.	
0	Sworn to before	me at Kega	alla, this 16	th day o			

Linhilities

A. I. ABEYWICKRAMA, Justice of the Peace.

Rα e

Loan Account for 1935.

Date	of Loan.	Amou	nt.		Rate of Interest Per Cent.		Amoun Annu Repaym	al		Amount to the of 193	end	d	Amoi Outstan			Date of ' Extinction.
		Rs.	c.				Rs.	c.		Rs.	c.		Rs.	e.		
1908		8,000	0		4‡		80	0		4,444	59		3,555	41		1957
1911		8,000	0		$4\frac{1}{2}$		80	0		3,840	0	• •	4,160	0		1961
1929		100,000	0		5^{-}		4,000	0	•••	23,043	39		76,956	61		1954
1933	••	12,000	0	••	4	• •	480	0	••			••	12,000	0	••	1958
Office of the U Kegalla	Jrban Dis , March			1,												J. H. FERNANDO, Chairman.

ROAD COMMITTEE NOTICES.

Railway Gorge Branch Road.

(Between Caledonia Gap and the Railway Gorge.) (Henfold Bridge.)

NOTICE is hereby given that the Governor, with the advice and consent of the State Council, having agreed to grant the under-mentioned sum for maintenance of the above bridge for the year ending September 30, 1936, the Provincial Road Committee, acting under the provisions of "The Branch Roads Ordinance, 1896," have assessed the proportion due by each estate in the district interested in the said bridge at the rate of .01436c. per acre :-

Total acreage, 3,924.

Government moiety Private contributions		Rs. Rs.	55·29 55·43	
Proprietors or Agents.		. Acreage		ount. . c.
Geo. Beck (J. E. Bailh Hamilton) F. A. & W. N. Fairlie (G. F	. Henfold ar Regulas I.	570	·)	8 18
Callander) .	Conon	a and 676	i	971
Sumatravale Estates Co Ltd The Dimbula Valley Te	., . Maria		-	
Co., Ltd. The Ceylon Estates Invest	. Lippakele			
ment Association, Ltd Ceylon Tea Plantation Company, Limited (Co	s L			
J. A. S. Agar) . The Vellekellie Tea Co The Dimbula Valley Te	 Tangakelle Ouvahkelli 	910 e 593	$ \ldots $	37 352
Company .		$\begin{array}{ccc} \dots & 291 \\ \dots & 158 \end{array}$	··· 4	4 18 2 27
		Total	56	34
N.B. —Private contributio	n		Rs.	с. 543
Excess expenditure	, 1934–35		0	

Which sums the proprietors, managers, or agents of the several estates are hereby required to pay into the General Treasury, Colombo, on or before May 31, 1936.

T. A. HODSON,

Provincial Road Committee's Office, .Chairman. Kandy, March 16, 1936.

Railway Gorge Branch Road.

(Between Caledonie Gap and the Railway Gorge.) (Kowlahena Bridge.)

NOTICE is hereby given that the Governor, with the advice and consent of the State Council, having agreed to grant the under-mentioned sum for maintenance of the above bridge for the year ending September 30, 1936, the Provincial Road Committee, acting under the provisions of "The Branch Roads Ordinance, 1896," have assessed the proportion due by each estate in the district interested in the said bridge at the rate of '01546c. per acre :-

Total acreage, 3,354.

Government moiety Private contributions		. Rs. . Rs.		
Proprietors or Agents.	Estates.	Acros	Amo	
F. A. & W. N. Fairlie (G. H.		1101048	50. 108	• •
Callander)	\mathbf{K} owlahena	_		
	Conon a			
Sumartravale Estates Co.,	Waltrim	67	$3\frac{1}{2}$. 10) 45
Limited	Maria	29	74	4 59
The Dimbula Valley Tea				
Co., Ltd.	Lippakele	20	3 8	3 22
The Ceylon Estates Invest-				
ment Association, Ltd Ceylon Tea Plantations	Macdun	22	L 2	341
Company, Limited (Col.				
J. A. S. Agar)	Tangakelle	910) 14	L 7
The Vellekelle Tea Co	Ouvahkellie	593	3 9) 17
The Dimbula Valley Tea				
Company Do	Elgin	293	4	l 50
Do	Kellyhill	158	3 2	44
		Total	51	85
Private contribution		••	50	94
Excess expenditure, 1934–34	5	•• •	. 0	91
	Amount due	e	51	85

Which sums the proprietors, managers, or agents of the several estates are hereby required to pay into the General Treasury, Colombo, on or before May 31, 1936.

T. A. HODSON. Provincial Road Committee's Office, Chairman. Kandy, March 16, 1936.

Railway Gorge Branch Road.

(Between Caledonia Gap and the Railway Gorge.) NOTICE is hereby given that the Governor, with the advice and consent of the State Council, having agreed to grant the under-mentioned sum for maintenance of the above road for the year ending September 30, 1936, the Provincial Road Committee, acting under the provisions of "The Branch Roads Ordinance, 1896," have assessed the proportion due by each estate in the district interested in the repair of the said road, as follows :---

in the repair of the said	road, as ionov	ws :-				
Government moiety Private contribution		••			$0.00 \\ 2.25$	
From 1st to er	nd of 2nd sect	ion,	l m	ile.		
Total acreage, 4,179 Sectional rate, • 0	—Moiety of co 7165c.—Total	ost, l rate	Rs. 1 , • 0	299 7165	24— ie.	
					Amou	int.
Proprietors or Agents.	Estates.	Æ	lcrea	age.	Rs.	C,
Heirs of J. M. Smith (G. M. Smith) Admiral Sir Thomas Jackson, K.C.B. (J. E	. Caledonia	••	255	•••	18	25
Baillie Hamilton)	Henfold and Regulas		570	••	40	82
F. A. & W. N. Fairlie (G. H. Callander)						
	\mathbf{trim}	••	676	$\frac{1}{2}$	48	42
From 1st to end						
Total acreage, 2,678- Sectional rate, •05	5587c.—Total	st, I rate	Rs. 1 , • 12	49 2752	62— c.	
Sumatravale Estates Co., Limited	Maria	•••	297	••	37	85
The Dimbula Valley Tea Co., Ltd.	Lippakele	••	208	••	2 6	50
From 1st to end	of the 6th sect	tion,	3 m	iles.		
Total acreage, 2,173– Sectional rate, •26	-Moiety of co 0657cTotal	st, F rate	ks. 4 , ∙ 3	48•8 3409	37 Ie.	
The Ceylon Estates						
Ceylon Tea Plantations	Macduff	••	221	••	73	81
Company, Limited (Col. J. A. S. Agar)			910	•••	304	0
	Ouvakelle		593	••	198	10
The Dimbulla Valley	Florin		106		07	6 0
Tea Company Do.	Kellyhill		$\frac{291}{158}$		$\begin{array}{c} 97 \\ 52 \end{array}$	
			al		897	
Which sums the proprie	etors manage	re o	n ao	ente	of +	ha
several estates are hereby	required to p	ay ii	nto f	the (Gener	al

several estates are hereby required to pay into the General Treasury, Colombo, on or before May 31, 1936. Rs. c.

			•••
N. B.—Private contributions	••	902	25
Unexpended balance, 1934–35	••	4	52

Amount to be recovered on account 1935-36 .. 897 73

Provincial Road Committee's Office, Kandy, March 16, 1936.

Glenlyon Junction-Agra Branch Road.

(Between Glenlyon Junction and end of Agra Road.) NOTICE is hereby given that the Governor, with the advice and consent of the State Council, having agreed to grant the under-mentioned sumfor the maintenance of the above road for the year ending September 30, 1936, the Provincial Road Committee, acting under the provisions of "The Branch Roads Ordinance, 1896," have assessed the under-mentioned estates to make the private contributions :--

Government moiety	 Rs. 1,500.00
Private contributions	 Rs. 1,503.75

1st section, $\cdot 35$ miles.

Total acreage,	8,952-Moiety of cost, Rs. 114.16	3
	te. · 01275c.—Total rate. · 01275c.	

			Amou	int.
Proprietors or Agents.	Estates.	Acreage.	Rs.	c.
Ceylon Tea Plantation Com-				
pany, Limited	Glenlyon, St			
	and Polm	ont 683	8	71

1st to 3rd section, 1.60.

6	1st to 3rd section, 1.60.
d d	Total acreage, 8,269—Moiety of cost, Rs. 40775—
~	Sectional rate, .04931c.—Total rate, ·06206c. Amount.
	Proprietors or Agents Estates. Acreage. Rs. c.
	Portmore Tea Estates Co.,
	Ltd Aldourie 269 16 69
	Agra Ouvah Estate Co Agra Ouvah . 331 20 55 Do Fankerton 193 12 0
	Anglo-Ceylon and General
	Estates Co., Ltd Holmwood 391 24 27
	lat to the mation O. 10 with
_	lst to 4th section 2 · 10 miles. Total acreage, 7,085—Moiety of cost, Rs. 163 · 10—
5	Sectional rate, ·02302c.—Total rate, ·08508c.
	Galaha Ceylon Tea Estates
	and Agency Co Hauteville 320
2	Do Woodlake 162 Do Freshwater 251 84 75
	Do St. George 263
2	
<u>-</u>	1st to 5th section, $2 \cdot 60$ miles.
	Total acreage, 6,089—Moiety of cost, Rs. 163·10— Sectional rate, . ·02679c.—Total rate, ·11187c.
	John K. Gilliat & Co.
	(Cumberbatch & Co.) Sutton 277 31 0
ť	Glasgow Estates Company, LtdGlasgow 472 52 80
,	Ltd Glasgow 472 52 80
)	1st to 6th section, 3.10 miles.
	Total acreage, 5,340-Moiety of cost, Rs. 163.10-
	Sectional rate, 03054c Total rate, 14241c.
	Ceylon Tea Plantation Co., Limited Waverly 157 22 36
	Englised Waveriy 157 22 30
	lst to 7th section, 3.60 miles.
	Total acreage, 5,183—Moiety of cost, Rs. 163·10— Sectional rate, ·03147c.—Total rate, ·17388c.
	Glasgow Estates Company,
	Ltd Nithsdale 242 42 10
	1st to 8th section, 3.85 miles.
	Total acreage, 4,941—Moiety of cost, Rs. 81.56
	Sectional rate, '0165cTotal rate, '19038c.
	Portmore Tea Estates Co.,
	Ltd Portmore 311 59 21 Balmore Ceylon Estates
	Co., Ltd Sandringham
	and Yarra- vale 542 103 20
	Heirs of T. Mackie & P.
	Moir Lot 112,364
	Powys land 165 31 41
	1st to 9th section, 4.10 miles.
	Total acreage, 3,923—Moiety of cost, Rs. 81.56—
	Sectional rate, '02078c.—Total rate, '21117c.
	Lutyens Bros Mornington 417 88 6
	Ceylon Tea Plantations Co., Ltd Ardallie 209 44 12
	1st to 10th section, 4.60 miles.
	Total acreage, 3,297-Moiety of cost, Rs. 163.10-
	Sectional rate, 04945c.—Total rate, 26062c.
-	New Dimbula Company, LtdDiyagama3,125814 45
]	Ltd Diyagama 3,125 814 45 Heirs of J. M. Sayres Nutbourne 172 44 85
	Total 1,500 53

Which sums the proprietors, managers, or agents, of the several estates are hereby required to pay into the General, Treasury, Colombo, on or before May 31, 1936.

N.B.—Private co Unexpend	ontributions led balance, 1934–35	•••	$\begin{array}{rrrr} 1,503&75\\ &3&22 \end{array}$
Amount to be 1935-36	recovered on accou	nt of	1,500 53

Provincial Road Committee's Office, Kandy, March 16, 1936. T. A. HODSON, Chairman.

Glenlyon Junction-Agra Branch Road.

(Waverly Bridge.)

NOTICE is hereby given that the Governor, with the advice and consent of the State Council, having agreed to grant the under-mentioned sum for maintenance of the above bridge for the year ending September 30, 1936, the Provincial Road Committee, acting under the provisions of "The Branch Roads Ordinance, 1896," have assessed the under-mentioned estate to make up the private contributions at the rate of $\cdot 008c$. per acre :

Total acreage, 5,609.

	0.,					
Government moiety			Rs.			
Private contribution		••	$\mathbf{Rs.}$	44.	00	
				A	mo	unt
Proprietors or Agents.	Estates	5.	Acrea	ige.	dı	ıe.
					Rs.	с.
Glasgow Estate Compan	v.					
Ltd			242	:	1	93
Portmore Tea Estates C	D.,					
Ltd	Portmore		311		2	49
Ltd Lutyens Bros.	Morningto:	n	417	· • •	3	34
Ceylon Tea Plantation	ns					
Co., Ltd.	. Ardallie		209	••	1	67
Heirs of T. Mackie and						
Moir	. Lot 112	,364				
	Powysla	nd	165	••	1	32
Balmore Ceylon Estate						
Co., Ltd.	. Sandringha					
	and Yar	vale	542	••	4	34
New Dimbula Company	7 ,					
Ltd	. Diyagama	••	3,125	••	25	0
Heirs of J. M. Sayres .	• Nutbourne	••	172	••	1	37
		п	1. / . 1		43	
	•	.1	otal	••	41	46
				-		
				F	₹s.	c.
N.BPrivate contributio	n				44	A
Unexpended balan					2	-
e non ponded balan				•••	~	

Which sums the proprietors, managers, or agents of the several estates are hereby required to pay into the General Treasury, Colombo, on or before May 31, 1936.

Amount due .. 41 46

	T. A. HODSON,
Provincial Road Committe's Office,	Chairman.
Kandy, March 16, 1936.	

Maskeliya-Moray Branch Road.

(Laxapana Bridge.)

NOTICE is hereby given that the Governor, with the advice and consent of the State Council, having agreed to grant the under-mentioned sum for the maintenance of the Laxapana bridge on the above road for the year ending September 30, 1936, the Provincial Road Com-mittee acting under the provisions of "The Branch Road Ordinance, No. 14 of 1896," have assessed the proportion due by each estate in the district interested in the bridge at the rate of 03186c. per acre, as follows :-

Total ac	reage,	3,458.
----------	--------	--------

		0				
Government moiet	y	••	\mathbf{R}	s. 14	16·00	Э
Private contribution	n	••	\mathbf{R}	s. 14	16·36	3
					\mathbf{Am}	ount.
Proprietors or Agents.		Estates.	Acre	age.	Rs	. с.
Ceylon and Indian Plan	ters	,,				
Association, Ltd.		Laxapana, Y	ork,			
		and John's l		866	2	27 59
Do.		Blantyre		239		7 61
Do.		St. Andrews				10 23
C. Johnson	••	Dalhousie	••	289		9 21
Do.	۰.	Situluganga	••	143		4 56
A. N. Greig		Suluganga	••	155		4 93
Ceylon Proprietary	Tea	•				
Estates Co., Ltd.		Forres	••	387]	2 33
Uplands Tea Estates Co			alla-			
		dolid	••	461]	l 4 70
Do.		Geddes	••	198	••	6 31
Do.		Corfu		187	••	$5 \ 96$
Do.	••	Rajamalle	••	212	••	6 76
					11	0 19

Which sums the proprietors, managers, or agents of the several estates are hereby required to pay into the General Treasury, Colombo, on or before May 31, 1936.

			\mathbf{ns} .	U.
Private contributions	••	••	146	
Unexpended balance, 1934–35	•	• •	36	17
A 1 1		3	110	10

Amount to be recovered 110 19 . .

T. A. HODSON,

Provincial Road Committee's Office, Chairman. Kandy, March 17, 1936.

Branch Road from Maskeliya to Moray.

(Situla-ganga Bridge.)

NOTICE is hereby given that the Governor, with the advice and consent of the State Council, having agreed to grant the under-mentioned sum for the maintenance of the Situla-ganga bridge on the 35th mile of the above road for the year ending September 30, 1936, the Provincial Road Committee, acting under the provisions of "The Branch Roads Ordinances, 1896," have assessed the undermentioned estates to make up the private contributions at the rate of .04738c. per acre, as follows :---

	Total acreage, 1,4	445.
Governm	ent moiety	\ldots Rs. $42 \cdot 00$
Private c	ontributions	Rs. 42·11
Proprietors or	Agents. Estates.	Amount, Acreage. Rs. c.
Ceylon Propr	0	
Tea Estates	s, Co.,	
	Forres	387 18 34
Uplands Tea 1	Estates	
Co.	Moray and Val	ladolid 461 21 84
Do.	Geddes	198 9 38
Do.	Corfu	187 8 86
Do.	Rajamalle	$\dots 212 \dots 10 4$
		6 8 46

Which sums the proprietors, managers, or agents of the several estates are hereby required to pay to the General Treasury, Colombo, on or before May 31, 1936. Rs. c

	10. 0.
Private contribution	42 11
Excess expenditure, 1934–35	
	Amount due 68 46
	T. A. Hodson,
Provincial Road Committee's Of Kandy, March 17, 1936.	

Branch Road from Maskeliya to Moray.

NOTICE is hereby given that the Governor, with the advice and consent of the State Council, having agreed to grant the under-mentioned sum for the maintenance of the above road for the year ending September 30, 1936, the Provincial Road Committee, acting under the provisions of "The Branch Roads Ordinance, 1896," have assessed the proportion due by each estate in the district interested in the repair of the said roads, as follows :-

Government moiety		$\mathbf{Rs.}$	900·00
Private contributions	••	Rs.	$902 \cdot 25$

1st to 2nd section, 47.46 lines.

Total acreage, 4,511-Moiety of cost, Rs. 269.70-Sectional rate, ·05978c.—Total rate, ·05978c.

	0.00. 100	ar 10	,	50100	•	
				A	mou	nt.
Proprietors or Agents.	Estates.	A	creag	e.	$\mathbf{Rs}.$. с.
Geo. Steuart & Co					17	22
Do			169	••	10	10 ⁻
Glen Taaffe Tea Co., Ltd.					~~	~ ~
	Leaston	••	596	••	35	63

1st to 3rd section, 64.88 lines.

Total acreage, 3,458-Moiety of cost, Rs. 99.00-Sectional rate, '02863c.-Total rate, '08841c.

Ceylon and Indian Plant-

Laxapana rs' Association, Ltd.

Q1.9	110000000000000000000000000000000000000	00.	Lanapana,				
			York, and				
			John's Land	866		76 56	
	Do.	••	Blantyre	239	••	$21 \ 13$	
	Do.	••	St. Andrew's	321		$28 \ 38$	

Proprietors or Agent	s.]	Estates.	А	creag		Amou Rs.	
-		lhousie		289	·	•	55
C. Johnson Do.		ulagang	•	143			64
A. N. Greig		luga n ga		155	••		70
A. N. Oldg		rugungu	••	100	••		
\mathbf{lst}	to 4th s	ection,	117.0	38 lin	es.		
Total acreage, 1,4 Sectional rate,							
Ceylon Proprietary T				0 0 7			60
Estates Co., Ltd.	Fo:	rres	••	387	••	114	60
1st to 5	th section	on, 158 \cdot	40 li	nes.			
Total acreage, 1,0	58—Mc	iety of	cost,	Rs. 2	$31 \cdot 4$	1	
Sectional rate,	$\cdot 21882c$	e.—Tota	l rate	ə, •51	. 49 5c		
Uplands Tea Estates	Co. Mo	rav a	\mathbf{n} d				
- T .		Valladol	id.	461		237	39
Do.	Geo	ddes		198		101	96 e
Do.	Cor	fu		187		96	$\frac{30}{t}$
Do.	Ra	jamalle	••	212	•••	109	10 6
			$\mathbf{T}_{\mathbf{c}}$	otal		900	26 f
Which sums the proprietors, managers, or agents of the t several estates are hereby required to pay into the General b Treasury, Colombo, on or before May 31, 1936.							
						$\mathbf{Rs.}$	c.
	ibutions	s on 1	maint	tenan	ce		
estimate		••			••	902	
Unexpended ba	lance	••			••	1	99
						900	26
Provincial Road Comn Kandy, March 23,		Office,	т.	А. Н С		on, man.	— I J

Maskeliya-Cruden Branch Road.

NOTICE is hereby given that the Governor, with the advice and consent of the State Council, having agreed to grant the under-mentioned sum for the maintenance of the above road for the year ending September 30, 1936, the Provincial Road Committee, acting under the provisions of "The Branch Roads Ordinance, 1896," have assessed the proportion due by each estate in the district interested in the repair of the said road, as follows :-

Government moiety Private contributions			$1,000 \cdot 00$ $1,002 \cdot 50$		
1st section, $27 \cdot 63$	8 miles	•			
Total acreage, 5,887—Moiety of cost, Rs. 138.77— Sectional rate, .02357c.—Total rate, .02357c.					

				,			
						Amou	
Proprietors or Agen	ts.	Estates.	Α	creage	e.	$\mathbf{Rs.}$	c.
Gartmore Ceylon Tea	Co.	,					
Ltd.		Gartmore					
		Group		848		20	0
J. M. Robertson & Co.		Glentilt		448		10	56
Lipton, Ltd.		Bunyan		298		7	2
Do.		Ovoca		255		6	1
G. B. de Mowbray		Dotala		108		2	55
Shaw Wallace & Co.	• •	Adam's Pea	ık	625	• •	14	73
1st to	2nc	d section, 80	·84	lines.			
Total acreage, 3,3(05	-Moiety of e	ost	Rg	88	00	
Sectional rate,	· 08	048c.—Total	l rat	te, ·10)405	с.	
Bois Bros. & Co.	••	Queensland	••	281	• •	29	24
lst to 4th	ı se	ction, 159.7() lin	les.			
Total acreage, 3,02	24	-Moiety of c	ost.	Rs. 3	99·	11—	
Sectional rate, ·							
Whittall & Co.	••	Bloomfield		262		61	84
Do.		Mottingham	ı	258		60	90
Do.		Dunnottar		187	••	44	
Do.		Brunswick		256	••	60	
Do.		Caskieben		206	••	4 8	
J. M. Robertson & Co.			••	244	••	57	
Do.	••	Mocha	••	588	••	138	80
lst to 6th	h s	ection, 190.0)8 li	nes.			
Total acreage, 1,02	23-	-Moiety of co	ost.	Rs. 1	54 · ·	18	
Sectional rate, ·							
J. M. Robertson & Co.		Deeside		441	• •	170	55
Geo. Steuart & Co.		Glenugie .		377		145	80
Do.	••	Bargrove .	••	205	••	79	28
			\mathbf{T}	otal		958	6
					· –		•

Which sums the proprietors, managers, or agents of the several estates are hereby required to pay into the General Treasury, Colombo, on or before May 31, 1936.

		ns.	с.
N.B.—Private contributions]	1,002	50
Unexpended balances, 1934–35	••	44	44
		·	
Amount to be recovered on account, 1935-36		958	6

Provincial Road Committee's Office, T. A. Hodson, Kandy, March 21, 1936. Chairman.

Maskeliya-Cruden Branch Road. (Maskeliya Bridge.)

NOTICE is hereby given that the Governor, with the advice and consent of the State Council, having agreed to grant the under-mentioned sum for the maintenance of the Maskeliya bridge on the 1st mile of the above road for the year ending September 30, 1936, the Provincial Road Committee, acting under the provisions of "The Branch Roads Ordinance, 1896," have assessed the propor-tion due by each estate in the district interested in the bridge at the rate of \cdot 00977c. per acre, as follows :-

Total acreage	e , 4,834.			
Government moiety		Rs.	$72 \cdot 00$	
Private contributions		Rs.	72.18	

				\mathbf{A}	mοι	int.
Proprietors or Agents.	Estates.	Acre	eage.		du	e.
					$\mathbf{Rs.}$	c.
Lipton, Ltd.	Bunyan		298		2	91
Do	Ovoca		255		2	49
J. M. Robertson & Co	Mocha		588		5	74
Bois Bros. & Co	Queensland	••	281		2	75
Whittall & Co	Bloomfield		262	••	2	56
Do	Mottingham		258		2	52
Do	Dunnottar	• •	187		1	83
Do	Brunswich	••	256		2	50
Do	Caskieben	••	206		2	1
J. M. Robertson & Co	Midlothian	••	244		2	38
Do	Deeside		441	• •	4	31
Geo. Steuart & Co	Glenguie -		382		3	73
Do	Bargrove	••	220	• •	2	15
G. B. de Mowbray	Dotala	••	108		1	6
Gartmore Ceylon Tea Co.,						
Ltd.	Gartmore Gro	up	848	••	8	30
		Tota	l		47	24

Which sums the proprietors, managers, or agents of the everal estates are hereby required to pay into the Colonial Treasury, Colombo, on or before May 31, 1936. Rs c

N.B.—Private contribution		. 72	· ···
Unexpended balance,	1934–35	24	
-	Amount due	47	24

T. A. HODSON. Provincial Road Committee's Office, Kandy, March 17, 1936.

Wallaha Branch Road.

(Between Tillicoultry and Eildon Hall Estates.)

Chairman.

NOTICE is hereby given that the Governor, with the advice and consent of the State Council, having agreed to grant the under-mentioned sum for the maintenance of the above road for the year ending September 30, 1936, the Provincial Road Committee, acting under the provisions of "The Branch Roads Ordinance, 1896," have assessed the proportion due by each estate in the district interested in the repair of the said road, as follows :-

Government moiety		$\mathbf{Rs.}$	$675 \cdot 00$
Private contributions	••	Rs.	676·69

1st section, \cdot 91 mile.

Total acreage, 4,170—Moiety of costs, Rs. 321·19—

Sectional rate, 07702	zc.—Totai	rate, •07702	ю.		
Proprietors or Agents.	Estates.	Acreage.	Amount due.		
The Dimbula Valley Com-			Rs.	c.	

.. Tillicoultry . 401 .. 30 90 pany ...

Proprietors or Agents. The Ceylon Tea Pla ations Company, Li	int-	Estates.	Acı	reage	ð.	Amo du Rs.	θ.
ted		Wallaha	••	290		22	35
A. V. & J. H. Renton	!	Talankande		268			65
E. Temple	••]	Diyanilakele	Э	267	••	20	56
From 1st to en	ld of	2nd section	, l·	91 n	nile		
Total acreage, 2,94 Sectional rate, •							
The Dimbula Valley	Гea						
Co., Ltd.	I	Mousaella	••	550	••	108	33
Eildon Hall Tea a Rubber Co., Ltd.]			413		81	27
Bambarakele Estate	Геа						
Co., Ltd.]	Bambarakel	. O	486		95	70
Do.]	Dell .	•	100			
T. Fairhurst and W.	С.						
Oswald	(Oddington .		100		19	70
Oswald D. J. Maitland	I	Melton .		207		40	76
J. Fairhurst (W. C. Osw.				273			76
Scottish Tea and Lar							
Co., Ltd.	I	Rahanwatta	,	306		60	26
Co., Ltd. Do.	(Queenwood.		233		45	90
Eildon Hall Tea a		·					
Rubber Co., Ltd.	••• A	Agra .	•	276	••	54	35
			Tot	al	•••	674	19

Which sums the proprietors, managers, or agents of the several estates are hereby required to pay into the General Treasury, Colombo, on or before May 31, 1936.

		Rs.	c.
Private contribution		676	69
Unexpended balance, 1934–35	••	2	50
		674	19
			~

T. A. HODSON,

Ba 2500.00

Chairman.

Provincial Road Committee's Office, Kandy, March 16, 1936.

Government mojety

Norwood-Upcot Branch Road.

NOTICE is hereby given that the Governor, with the advice and consent of the State Council, having agreed to grant the under-mentioned sum for the maintenance of the above road for the year ending September 30, 1936, the Provincial Road Committee, acting under the provisions of "The Branch Roads Ordinance, 1896", have assessed the proportion due by each estate in the district interested in the repair of the said road, as follows :---

Private contribution	s	Rs. $2,500$ Rs. $2,506$		
lst and 2n	d sections, $1\frac{1}{4}$	mile.		
Total acreage, 6,818– Sectional rate, •05				
Proprietors on Agents	Thetates		Amount.	
Proprietors or Agents.	Estates.	Acreage.	Rs. c.	
M. Elton Lane l	Haloowella	$\dots 244\dots$	14 16	•
1st to 5th	section, $3\frac{3}{4}$ n	niles.		
Total acreage, 6,574- Sectional rate, •119				
J. M. Robertson & Co I	anka and Cra hill	nig- 204	36 31	
lst to 6th	section, 4 m	iles.		
Total acreage, 6,370– Sectional rate, •012				
R. Cotesworth S	to ckholm	283	$53 \ 90$	
	ower Cruden		$36 \ 95$	
Whittall & Co E	lmilina	205	39 3	
lst to 7th	section, $4\frac{3}{4}$ m	iles.		
Total acreage, 5,688- Sectional rate, •041				
Geo. Steuart & Co M	lahagala	290	67 33	
1st to 8th	section, $5\frac{1}{2}$ m	iles.		
Total acreage, 5,398				
Geo. Steuart & Co M	ahanilu	290	80 8	

1st to 9th section, 6 miles.

130 00	om 500000, 0	11110.5+		
Total acreage, 5,108 Sectional rate, • (—Moiety of co 31c.—Total ra	ost, Rs. 158 .te, • 30715c	•	
-	-		Amou	
Proprietors or Agents				
Harrisons and Crossfield	l Kincora	245	75	25
lst to 10	th section, $6\frac{3}{4}$:	miles.		
Total acreage, 4,863 Sectional rate, •0	Moiety of co 4884c.—Total	ost, Rs. 237 rate, •3559	50— 9c.	
Geo. Steuart & Co Ceylon Tea Plantations			250	97
		230	81	88
Company Do	Alton Beaconsfield	. 168	59	81
Do Geo. Steuart & Co	Minna	$ 282\frac{1}{2}$	100	40
lst to 12th	1 section, 79/10) miles.		
Total acreage, 3,478 Sectional rate, ·1	-Moiety of co	ost, Rs. 369.	22— 5c.	
Mackwoods, Ltd Geo. Steuart & Co	Strathspey Gr (including O dale, Anand Cleveland, a	coup Drmi- ale, and		
Beschaugh Mas Ca	Strathspey)		572	60
Rosehaugh Tea Co	Meeriacotta		100	9
Fairlawn Estates Co			189	
Do	Fainlarm	221	102	19
Do	Fairlawn Blencoe(Barga	. 297	137	20
Scortish Ceylon Tea	Diencoe(Barga	$any) 208 \ldots$	96	13
Company			93	
George Steuart & Co.	mineing iane	205	95 8	82
Agents (R. J. Austin) Ceylon Tea Plantations	Ladbroke	208	96	13
Company	$\mathbf{U}\mathbf{pcot}$	$\ldots 236 \ldots$	109 1	10
Scottish Ceylon Tea Co.	Blairavon	181		
		Tata)		

Total .. 2,503 48

Which sums the proprietors, managers, or agents of the several estates are hereby required to pay into the General Treasury, Colombo, on or before May 31, 1936.

	Rs. c.
$N.B.$ —Private contributions \ldots	2,506 25
. Unexpended balances, 1934-35	277
	······································
	2,503 48

Provincial Road Committee's Office, T. A. HODSON, Kandy, March 23, 1936. Chairman.

Darrawella-Annfield Branch Road.

NOTICE is hereby given that the Governor, with the advice and consent of the State Council, having agreed to grant the under-mentioned sum for the maintenance of the above road for the year ending September 30, 1936, the Provincial Road Committee, acting under the provisions of "The Branch Roads Ordinance, 1896," have assessed the proportion due by each estate in the district interested, as follows :-

Government moi Private contribu			Rs. 1,00 Rs. 1,00	
1st se	ction, 32.85	lines.		
Total acreage, 2,9 Sectional rate,				9c.
Proprietors or Agen	nts. Esta	ates. A	creage.	Amount. Rs. c.
Anglo-Ceylon and Ger Estates Co., Ltd.		vella	697	41 90
lst to 2nd	section, 1 m	ile 17·6	5 lines.	
Total acreage, 2,2 Sectional rate,				
Battalagalla Estates (Jo.,			
Ltd.	Hadley	••	228	34 18
lst to 3 rd s	section, 1 m	ile $32 \cdot 56$	6 lines.	
Total acreage, 2,0 Sectional rate,				
M. L. Wilkins	Invery		~-0	AF AA
R. C. Scott	Wate Ottery,		$513 \ldots 242 \ldots$	$\begin{array}{c} 97 & 22 \\ 45 & 86 \end{array}$

Total acreage,		ion, 2 mile –Mojety (· 00	
Sectional r	ate, $\cdot 16$	64c.—To	tal rai	te, ·35	592	c.	
Proprietors or A	gents.	Estate	s.	Acrea	ge.	Amou Rs.	int c
R. C. Scott		Ottery (Stam	-			
		ford		-			~
		Divisio	on)	140	••	49	83
1st to 5	th secti	ion, 2 mil	es $31 \cdot$	$84 \lim$	es.		
Total acreage Sectional ra							
A. G. Johnstone	••	St. Ley's	• • •	130	••	54	1'
-							
1st	to $6th$	section, 3	$\cdot 50 \text{ m}$	iles.			
lst Total acreage, Sectional ra	1,004-	-Moiety d	of cost	, Rs. 2			
Total acreage,	1,004- te, ·25	-Moiety d	of cost	, Rs. 2			
Total acreage, Sectional ra Scottish Tea and Company of Cey	1,004– ite, •25 Lands lon, Lto	–Moiety c 418c.—Tc 1.	of cost otal ra	, Rs. 2 te, •67	7080	Be.	
Total acreage, Sectional ra Scottish Tea and Company of Cey (Agent)	1,004– ite, •25 Lands lon, Lto	–Moiety o 418c.—To 1. Annfield	of cost otal ra	, Rs. 2 te, •67	7080	Be.	52
Total acreage, Sectional ra Sectish Tea and Company of Cey (Agent)	1,004– ite, •25 Lands lon, Lto	–Moiety o 418c.—To 1. Annfield	of cost otal ra	, Rs. 2 te, •67 284	7080	Be.	52
Total acreage, Sectional ra Cottish Tea and Company of Cey (Agent) George Steuart &	1,004– tte, •25 Lands lon, Lto Co	-Moiety o 418c.—To 1. Annfield Roscrea Doroth	of cost otal ra and nea	, Rs. 2 te, •67 284 213		3c. 190	
Total acreage, Sectional ra Cottish Tea and Company of Cey (Agent) George Steuart &	1,004– tte, •25 Lands lon, Lto Co	-Moiety o 418c.—To 1. Annfield Roscrea Doroth	of cost otal ra and nea	, Rs. 2 te, •67 284 213	708(3e. 190 142	89
Total acreage, Sectional ra Contrish Tea and Company of Cey (Agent)	1,004– tte, ·25 Lands lon, Lto Co	-Moiety of 418c.—To 1. Annfield Roscrea Doroth Erlsmere	of cost otal ra and nea	, Rs. 2 te, •67 284 213	708(3e. 190 142	89
Total acreage, Sectional ra Company of Cey (Agent) George Steuart & 1 Vogan Tea Co., Lt	1,004– tte, ·25 Lands lon, Lto Co rd ny (Lee	-Moiety of 418c.—To I. Annfield Roscrea Doroth Erlsmere	of cost otal ra and nea	, Rs. 2 te, •6 284 213 170	708(3c. 190 142 114	89 4
Total acreage, Sectional ra Contish Tea and Company of Cey (Agent) deorge Steuart & Vogan Tea Co., Lt	1,004– tte, ·25 Lands lon, Lto Co ny (Lee gents)	-Moiety of 418c.—To J. Annfield Roscrea Doroth Erlsmere Stamford	of cost ptal ra and nea I Hill	, Rs. 2 te, •67 284 213 170 135	7080 	3c. 190 142 114 90	89 1 5
Total acreage, Sectional ra Company of Cey (Agent) Keorge Steuart & Vogan Tea Co., Lt Vogan Tea Compan Hedges & Co., A Do.	1,004– tte, ·25 Lands lon, Lto Co ny (Lee gents)	-Moiety of 418c.—To I. Annfield Roscrea Doroth Erlsmere	of cost ptal ra and nea I Hill	, Rs. 2 te, •67 284 213 170 135	7080 	3c. 190 142 114 90	89 1 5
Total acreage, Sectional ra Company of Cey (Agent) George Steuart & Vogan Tea Co., Lt Vogan Tea Compar Hedges & Co., A Do.	1,004– tte, ·25 Lands lon, Lto Co cd ny (Lee gents) Lands	-Moiety of 418c.—To 4. Annfield Roscrea Doroth Erlsmere Stamford Barkinda	of cost ptal ra and nea I Hill	, Rs. 2 te, •67 284 213 170 135	7080 	3c. 190 142 114 90	89 1 5
Total acreage, Sectional ra Company of Cey (Agent) George Steuart & 1 Vogan Tea Co., Lt Vogan Tea Compas Hedges & Co., A	1,004- tte, •25 Lands lon, Lto Co cd gents) Lands lon,Ltd	-Moiety of 418c.—To 4. Annfield Roscrea Doroth Erlsmere Stamford Barkinda	of cost tal ra and nea I Hill ble	, Rs. 2 te, 6 284 213 170 135 81	7080 	3c. 190 142 114 90	89 57 34

Which sums the proprietors, managers, or agents of the several estates are hereby required to pay into the General Treasury, Colombo, on or before May 31, 1936.

	Rs. c.
N.B.—Private contributions	1,002 50
Unexpended balances, 1934–35	.: 5 80
Amount to be recovered in 1935–36	996 70

Provincial Road Committee's Office, T. A. HODSON, Kandy, March 21, 1936. Chairman.

Wanarajah Branch Road (between Wanarajah Bridge and Claverton Store).

NOTICE is hereby given that the Governor, with the advice and consent of the State Council, having agreed to grant the under-mentioned sum for the maintenance of the above road, for the year ending September 30, 1936, the Provincial Road Committee, acting under the provisions of "The Branch Roads Ordinance, 1896," have assessed the proportion due by each estate interested in the repair of the said road to make up the private contributions, as follows :-

Government n	noiety	Rs	. 1,50	0.00	
Private contri	butions	\dots Rs	. 1,50	3.75	
	1st section,				
Total acreage, Sectional rat	4,595—Moiet te, ·07271c.—		$\cdot 07271$		ınt.
Proprietors or Ag	gents. Est	ates. Acre		Rs.	c.
Wanarajah Tea Cor of Ceylon, Ltd.	npany Wanar	ajah3	45	25	8
e e		v			
lst	and 2nd secti	on, 2 miles.			
Total acreage, « Sectional rat	4,250—Moiety e, ∙07861c.—				
South Wanarajah Estates Company			55	38	59
lst	t to 4th sectio	n, 4 miles.			
Total acreage, 3	995-Moietv	of cost. Bs	$.668 \cdot 2$	20	
Sectional rat	e, ·16726c.—	Fotal rate,	318580	3.	
Ceylon Proprietary					
	<u>а</u>	rville 24	42	77	10
pany R. C. Scott	Blair A		06	97	
The Public Trustee			99	95	
K. Rollo and Mrs. M)8	98	
Whittall & Co.	Dunkel	d 23	37	75	50
Castlereagh Estate				105	~~~
pany	Castlere		26	167	
Whittall & Co.				61 = 2	
Do.	Elstree	16	57	53	20

Proprietors or Agents.	Estates.	Acreage.	Amount. Rs. c.
Lethenty Tea Estates Association	Lethenty a		101 95
	Marlborough Blairgowrie		
1st to 5 th s	section, $4 \cdot 50$	miles.	
Total acreage, 1,026– Sectional rate, •162	-Moiety of co	st, Rs. 167	
Lathenty Tea Estates Association Uplands Tea Estates of	Claverton	198	95 33
	Osbourne	522	$251 \ 31$
Association	Broad Oak	306	$147\ 32$
		Total	1,503 50
N.B.—Private contributio Unexpended balan			$\begin{array}{c} 1,503 75 \\ 0 25 \end{array}$
Amount to be recovered	d on account	1935–36	1,503 50
Which sums the propri	atora manag	070 07 0000	ta of the

Which sums the proprietors, managers, or agents of the several estates are hereby required to pay into the General Treasury, Colombo, on or before May 31, 1936.

Provincial Road Committee's Office, T. A. Hopson, Kandy, March 21, 1936. Chairman.

Bathford Valley Branch Road.

(Between Dikoya Post Office and Tillyrie Stores.)

NOTICE is hereby given that the Governor, with the advice and consent of the State Council, having agreed to grant the under-mentioned sum for the maintenance of the above road for the year ending September 30, 1936, the Provincial Road Committee, acting under the provisions of "The Branch Roads Ordinance, No. 14 of 1896," have assessed the proportion due by each estate interested in the road, as follows :---

•							
Government con	tribu	tion	· F	Rs. 2,	200	00	
Private contribu	tions	• ••	ł	Rs. 2,	205	50	
1	st se	ction, 1 mile.					
Total acreage, 8,5	543—	Moiety of co	st,	Rs. 3	334.	00	
Sectional rate	$, \cdot 03$	91c.—Total	rate	e, •03	391c	•	
						Amou	
Proprietors or Ager	its.	Estates.	1	Acrea	ige.	Rs.	e.
Anglo-Ceylon and Ge							
Estates Co.	• •	Darawella		697		27	25
Battalgalla Tea Estat	es						
Company		Hadley	• •	228		8	91
Scottish Ceylon	Tea						
Company, Limited		Invery a	ınd				
1 0		Waterloo		513	••	20	6
Vogan Teà Company		Stamford H	ill	135	• •	5	28
H. B. Daniell		Annfield		284	• •	11	10
Do.		Kinloch		121		4	73
R. C. Scott		Ottery		382		14	94

Vogan Tea Co. of Ceyl	on,					
Ľtd.		Erlsmere	170	••	6	65
George Steuart & Co.		Roscrea and	1			
0		Dorothea	213		8	33
A. G. Johnstone		St. Ley's	130		5	8

1st to 2nd section, 2 miles.

Total acreage, 5,670-Moiety of cost, Rs. 334.00-Sectional rate, 0589c.--Total rate, 098c.

Wannarajah Tea Company of Ceylon, Ltd. .. Menikwatta .. 478 .. 46 84

1st to 3rd section, 3 miles.

Total acreage, 5,192-Moiety of cost, Rs. 334.00-

Sectional rate, '06433c.-Total rate, '16233c.

Battalgalla Tea Estates

Co. Lanka Tea Estates (Vogan Tea Estates	Battalgalla 444 72 Co Fordyce Group 954 154	7 86
pany	Barkindale 81 13	15
	to 4th section, 4 miles. ,713—Moiety of cost, Rs. 334.00—	

Sectional rate, ·08995c.-Total rate, ·25228c. .. Bathford .. 220 .. 55 50 Estates Mackwoods, Ltd.

	TOO T33					~~	
Company,	Limited		Hornsev	 251	••	63	32
оол-раш <i>у</i> ,		•••	110111009				

lst to 5th section, 5 miles.		
Total acreage, 3,242—Moiety of cost, Rs. 334 Sectional rate, 10302c.—Total rate, 355		
	Amou	int.
Proprietors or Agents. Estates. Acreage.		
Whittall & Co Ingestre 732 . Hornsey Tea Estates	. 260	8
Company, Limited Abercairney 222.	. 78	88
Mackwoods, Ltd Berat 227.	. 80	65
Mrs. C. L. Davis Blickbonnie 223 .	. 79	23
1st to 7th section, 6.60 miles.		
Total acreage, 1,838—Moiety of cost, Rs. 534 Sectional rate, •2909c.—Total rate, •6462		
The Ceylon Tea Plantation Company, Limited Tillyrie 772 .South Wanarajah Co Poystone 322 .The Robgill Tea Co., Ltd.Bon Accord	498 208	87 10
Robgill and Singarawatta 744	480	77
Total	2,204	65
N.B.—Private contribution	2,205	50
	0	85
	2,204	
Which sums the proprietors, managers, or agen	nts of t	he

several estates are hereby required to pay into the General Treasury, Colombo, on or before May 31, 1936.

Provincial Road Committee's Office, T. A. Hodson, Kandy, March 21, 1936. Chairman.

Deniyaya-Hayes Branch Road, 1935-36.

NOTICE is hereby given that the Governor, with the advice and consent of the State Council, having agreed to grant the under-mentioned sum for the maintenance of the Deniyaya-Hayes Branch road during the year 1935-36, the Provincial Road Committee of the Southern Province, acting under the provisions of the Branch Roads Ordinance,

(Estimate No. D 215 for 1935-36.)

Maintenance of Deniyaya-Hayes Branch road.

Government moiety Rs. 3,500.00 Rs. 3,508.75 Private contributions

Less unexpended balance

from 1934-35 Rs.

Amount to be recovered .. Rs. 3,475.92

32.83

Assess-

1st section, 1 mile.

Total acreage, 6,220-Moiety of cost, Rs. 344 · 1505-Sectional rate, 5 · 5329c.-Total rate, 5 · 5329c.

Proprietors or Agents.]	Estates.	A		mer	
					Rs.	c.
The Deniyaya Tea an	nd					
Rubber Estates Co).,					
Ltd. (Messrs. Cumbe	r-					
batch & Co.)	D	eniyaya		592.75	32	80
D. T. Weerakoon .	.E	riyamalla	-			
		hena	••	23	1	27
a. 'a.	<u> </u>	. , .	•	•1		
Ist and	zna	l sections,	2 n	ules.		
Total acreage, 5,604 2						
Sectional rate, 6.	14	09cToti	al ra	ate 11.673	Sc.	
W. A. Sandiris de Silva.	.K	ekunahen	a	17	1	98
W. A. Akolis Silva (W. A	A .					
Sandiris de Silva)		do.	••	17	1	98
W. A. Thepanis Silv	7 a					
(W. A. Kovis Appu)		do.		10 5/6 .	1	25
R. K. P. de Silva		do.		$8\frac{1}{2}$	1	0
V. Carolis de Silva .		do.	• •	19 3	2	25
D. M. Rajapaksa .		do.		5	0	60
D. K. Dias Appu		do.	••	$2\frac{1}{3}$	0	28
D. Asirwathan	т	enepitiya	••	49	5	72
let to s	P.d	antion 9	mil	0.0		

1st to 3rd section, 3 miles.

Total acreage, 5,475.25-Moiety of cost, Rs. 344.1505-Sectional rate. 6.2856c.-Total rate, 17.9594c.

he Deniyaya Tea & Rubber Estates Co., The

Ltd. (Messrs.	Cumber-				
batch & Co.)	Downside	••	202	••	36 28

1st to 4th section, 4 miles.	
Total acreage, 5,273·25—Moiety of cost, Rs. 344· Sectional rate, 6·5263c.—Total rate, 24·4857	7e.
Proprietors or Agents. Estates. Acreage.	Assess- ment. Rs. c.
Hanford Estates Co., Ltd. (Messrs. George, Steuart & Co.)Hanford 765	
1st to 6th section, 6 miles.	
Total acreage, 4,508.25-Moiety of cost, Rs. 688. Sectional rate, 15.2676cTotal rate, 39.753	
The Diviture Tea & Rubber Estates Co., Ltd. (Messrs. George, Steuart & Co.) Anningkanda 789.5	313 85
lst to 7th section, 7 miles.	
Total acreage, 3,718.75—Moiety of cost, Rs. 344. Sectional rate, 9.2545c.—Total rate, 49.0078	
H. L. Martenis de Silva Marahena No. 2A 17.5 H. W. Denoris de Silva Marahena No. 2B 17.5	8 5 7 8 57
1st to 8th section, 8 miles.	
Total acreage, 3,683.75—Moiety of cost, Rs. 344.1 Sectional rate, 9.3424c.—Total rate, 58.3502	l505—- с.
Lipton, Ltd Panilkanda . 844 Edmund Jayaweera Sirisena 25	$\begin{array}{rrr} 492 & 48 \\ 14 & 59 \end{array}$
1st to 10.1 section, 10.1 miles.	
Total acreage, 2,814.75-Moiety of cost, Rs. 722.7 Sectional rate, 25.6760cTotal rate, 84.02(7160 32c.
K. C. A. de Silva Upton 193 Haydella Tea & Rubber Co., Ltd. (Messrs.	162 17
	,388 95 482 31
The Deniyaya Tea & Rubber Estates Co., Ltd. (Messrs. Cumber-	

Ltd. (Messrs. Cu	mber-		
batch & Co.)	Longford	257	215 9 5
M. S. Furlong	Dambahena .	137.75.	$115 \ 75$
		Total 3	.475 92

Which sums the proprietors, managers, and agents of the everal estates are hereby required to pay into the General Treasury, Colombo, on or before April 30, 1936.

C. HARRISON JONES,

Provincial Road Committee Office, Chairman. Galle, March 12, 1936.

Rambadagalla-Keppitigala Estate Road.

THE report of the Local Committee of the Rambadagalla-Keppitigala estate road having been received, notice is hereby given in accordance with the provisions of section 19 of "The Estate Roads Ordinance, 1902," that the Pro-vincial Road Committee will, after considering objections, if any, adopt, alter, modify, or confirm such report and will proceed to assess in the manner prescribed the proportion due by each estate on account of the moiety of the cost of maintenance of the above road during 1935–36. The Chairman, Provincial Road Committee, Kurunegala, will receive objections till April 15, 1936. The Local Committee have recommended that the

following estates should be assessed for the sections and on the acreage stated opposite to each :--

Government moiety	Rs.	$385 \cdot 00$
Private contributions	Rs.	$385 \cdot 00$

1st to 2nd sec	tion, 2 miles.		
Proprietors or Agents.	Estates.	Aer	eage.
Messrs. James Finlay &			-
(Messrs. Gordon Frazer & Co	o.). Ogodapola	••	132
1st to 4th sect	ion, $3\frac{1}{4}$ miles.		
Mr. E. L. Ebrahim Lebbe Mar	ikar Nella Oola	• •	300
Messrs. Gordon Frazer & Co.	Marlbe	••	586
Do	Keppitigala	• •	708
Mr. J. L. Kotalawala	Field View	• •	200
Mr. A. C. G. Wijekoon	Lower Wood	lsley	73
	C. H. W. KANN	JANGAT	RA.
Provincial Road Committae's			

Provincial Road Committee's Office, for Chairman. Kurunegala, March 23, 1936.

Pilikada-Handurukkanda Estate Road.

THE report of the Local Committee of the Pilikada-Handurukkanda estate road having been received, notice is hereby given in accordance with the provisions of section 19 of "The Estate Roads Ordinance, 1902," that the Provincial Road Committee will, after considering objection, if any, adopt, alter, modify, or confirm such report, and will proceed to assess in the manner prescribed the proportion due by each estate on account of the moiety of the cost of maintenance of the above road during 1935–36. The Chairman, Provincial Road Committee, Kurunegala, will receive objections till April 15, 1936.

The Local Committee have recommended that the following estates should be assessed for the sections and on the acreage stated opposite to each :---

Government moiety Private contributions	••	Rs. 450.00 Rs. 450.00

lst to 2nd section	ı, 1 mile.		
Proprietors or Agents.	Estates.	Acr	eage.
Heirs of Mr. C. P. Markus (The Public Trustee)	Hewapola	••	47
1st to 3rd section,	$1\frac{1}{2}$ miles.		
Mr. S. P. A. V. A. N. Dharmalin- gam Pillai and others	_	•••	200
1st to 4th section,	2 miles.		
Mr. G. E. G. Weerasingha The Urban District Council		••	$\begin{array}{c} 90 \\ 155 \end{array}$
1st to 5th section,	21 miles.		
Mr. D. S. C. Pedris	Sylvakanda	••	176
1st to 6th section,	3 miles.		
Mr. S. P. A. V. A. N. Dharmalin- gam Pillai and others Mr. K. M. P. R. Kumarappa	Bellagalakanda	r •	60
	Walpolakanda	••	125
1st to 7th section,	34 miles.		
	Handurukkand	a	542

C. H. W. KANNANGARA, Provincial Road Committee's Office, for Chairman. Kurunegala, March 23, 1936.

Tuntota-Mandakondana Estate Road.

THE report of the Local Committee of the Tuntota-Mandakondana estate road having been received, notice is hereby given in accordance with the provisions of section 19 of "The Estate Roads Ordinance, 1902," that the Provincial Road Committee, Kurunegala, will after considering objections, if any, adopt, alter, modify, or confirm such report and will proceed to assess in the manner prescribed the proportion due by each estate on account of the moiety of the cost of maintenance of the above road during 1935–36. The Chairman, Provincial Road Committee, Kurunegala, will receive objections till April 15, 1936.

The Local Committee have recommended that the following estates should be assessed for the sections and on the acreage stated opposite to each :---

Government moiety		Rs. 875.00
Private contributions	••	Rs. 875.00

1st section	n, ½ mile.		
Proprietors or Agents.	Estates.	Acre	eage.
Mrs. A. M. F. Dias Abeyasingh	a Tuntota	••	44
1st to 2nd sec	tion, 1 mile.		
Mr. J. A. Kriekenbeck	Kohombagahamul	a-	
	watta	• •	60
Mr. W. M. Fernando	Kabalegasagare	• •	60
Mr. R. M. W. Annamalay			
Chettiar	Watuheragamawat	ta	120
Mrs. M. H. de Silva	Horagasagare	••	25
Dr. A. M. de Silva	Watuwatta a	ind	
	$\mathbf{Millicent}$	••	228
Mr. P. M. Ukku Banda Appu-			
hamy	Madangahamulawa	itta	
	and Palugahamu	ıla-	
	watta	••	40
Sarah Cornella Randeni, Albert			
Herat Randeni, and Mary			
Nona	Mahawatta	••	30
A 5			

Proprietors or Agents.	Estates.	Acreage	э.
	Ennawatta	2	5
	Manaweriya	• 7	7
Mr. Peter Wickramanayaka	Mukalana and	Kina- 🏾 🍍	
v	kele	2'	7
Dingiri Menika and Roti			
Ethana	Kahatagahawat	ta 21	L
Mr. P. M. Appusingho Appu-			
hamy and Tikirala Appu-			
	Rajasanthakawa	itta 40)
Mr. Aloysius Fernando	Dorabeywatta	60)
1st to 3rd section	n, 1½ miles.		

Mr. K. P. A. P. S. Supp	ora-	
maniam Chettiar	Thalgahamulawatta .	30
Mr. E. A. Salgado	Dampitiya	30
Mrs. M. Soysa	Siyambalagaharuppe	350
Mr. D. M. W. Senanayaka	Budankandamukalana	95

1st to 4th section, 2 miles.

R. Singho Naide and Arachchi Naide .. Bakmigahamulawatta 21 . . 1st to 5th section, $2\frac{1}{2}$ miles. Mr. M. A. Ahamadu Lebbe ... Madurasathur Rahu-50 mania . . Mr. R. M. S. Gopalakrishnapillai Mrs. C. A. Lambert Silva Mrs. N. C. Peiris Diurunpolawatta 100 • • Yaganwila 65 . . 64 do. . . Miss Shanmugam Sundrammal Habarawewa Mr. Mohamed Cassim & Bros. Polgahawelawatta 130 30 Mr. E. Peer Lebbe and Uduma Lebbe Etungahakottuwatta 21 Messrs. Mohamed Cassim & Bros. do. 50 H. M. Bandappuhamy, Kapuruhamy, and Podi Nona .. Karandawila $\mathbf{25}$ Thambilebbe Gurunnehelage Ahamadu Lebbe . Kosgahamulawatta.. 20 Pana Uduma Lebbe and Kasi ~ .

Lebbe	Innawatta	24
Mr. S. Adusamadu Mowlana	Padinchiwatta	24
P. L. Don Migel Appuhamy		
and Bastian Appuhamy	Beliwetiyawatta	25
H. M. Ukku Banda, Korala		
	Lindapitiyawatta .	20
Messrs. A. and P. Fernando		22
H. M. Cownihamy	Kongahahenyaya	20
R. A. Juiappuhamy, Manel-	0 00	
hamy and Kanohamy	Atamgahawatta	29
Ena Meera Lebbe, Sannisi	0	
Lebbe, and Sara Ammal	Ennawatta	20
Mr. A. P. Jayawardena		50

1st to 6th section, 3 miles.

Yahapathamy... Paragahawatta...21Ist to 7th section, $3\frac{1}{2}$ miles.M. P. P. R. Arunasalam Chet-
tiar... Buriyaya...97Mr. Lionel Fonseka... Kowlwewa...300Mrs. Lionel de Silva... Gorokgasagare...275

1st to 8th section, 4 miles.

Mr. Leo Fernando .. Nugagahamulawatta 50 Ist to 9th section, 4½ miles.

Mr. Frie		Thimbirigaspitiya		350
Mr. T. E. Wagner		TD 1 0	••	210
Mr. V. M. de Mel		Heemmeliagare		700
Messrs. P. D. A. Mack & So	ns	Beliwetiya		98
Mr. T. W. N. Gunasekera		Thangahamulawat	ta	22
Mr. H. M. Ukku Banda, Kor	ala	Innawatta	••	20
Mr. S. M. Banda, Vidane	••	do.	••	20
Dr. Charles Fernando	••	Kabalegasagare		45
Mr. J. A. de Silva		do.		90
Mrs. H. J. Peiris		Madugasagare	••	150
Mrs. J. L. D. Peiris		Horagasagare	••	100
Mr. A. E. de Silva	••	Rukattana		491
Mr. C. A. Lambert de Silva	••	Himbutuwala	••	42
Mr. W. W. M. Fernando		Kadigamuwa		150
Mrs. W. G. Fernando		Barampola		73
	nd	î		
Roland C. Senaviratna	• •	Thalgashena	••	30
Mr. M. J. Appuhamy	••	Horagasagare	••	30
_				

Provincial Road Committee's Office, Kurunegala, March 23, 1936.

C. H. W. KANNANGARA,

for Chairman.

Branch Road from Kegalla-Polgahawela road to Lowlands Estate.

NOTICE is hereby given that His Excellency the Governor, with the advice and consent of the State Council, having agreed to grant the under-mentioned sum for the maintenance of the above road during 1935-36, the Provincial Road Committee, North-Western Province, acting under the provisions of section 19 of "The Branch Roads Ordinance, 1896," have assessed the proportion due by each estate interested in the said road as follows :-

Government moiety		• •	$\mathbf{Rs.}$	320.00
Private contributions	$\mathbf{Rs.}$	$320 \cdot 80$		
Less unexpended balance.	$\mathbf{Rs.}$	64.33		
-			Rs.	256.47

1st to 2nd section, $\frac{1}{2}$ mile.

Total acreage, 829-Moiety of cost, Rs. 109.60-Sectional rate, ·13221.

Proprietors or Agents. Estates. Acreage. Amount.

		ns.	с.
Mr. P. Martinsz (attorney			
of Mrs. M. Peiris) Serapis	 60 .	. 7	93

1st to 3rd section, 1.17 miles.

Total acreage 769—Moiety of cost, Rs. 146.87– Sectional rate, .19099—Total rate, .3232.

Messrs. Lipton, I	Ltd Cairnhill	132	• •	42	66
Do.	Lower Eadella	20	••	6	46
Do.	Lowlands	65	• •	21	1
Do.	Upper Eadella	438	• •	141	56
Do.	Lesmoir	114	••	36	85

Which sums the proprietors, managers or agents of the several estates are hereby required to pay to the Controller of Finance and Supply, Colombo, on or before April 15, 1936.

	C. H. W.	Kannangara,
Provincial Road	Committee's Office,	for Chairman.
. Kurunegala.	March 19, 1936.	

MUNICIPAL COUNCIL NOTICES.

COLOMBO MUNICIPAL COUNCIL.

Auction Sale of Articles.

NOTICE is hereby given that the under-mentioned movable property seized by virtue of a warrant issued by the Chairman of the Municipal Council of Colombo, in terms of section 137A of the Ordinance No. 6 of 1910, for arrears of rent due on premises and for the period mentioned in the subjoined schedule, will be sold by public auction at the place and time therein mentioned, unless in the meantime the amount of the rent and costs be duly paid.

The movable property is on view at the Municipal Stores, Darley road, between the hours of 9 A.M. and 4.30 P.M. and will be sold there at 8 A.M. on Monday, April 6, 1936.

March 24, 1936.

G. H. N. SAUNDERS, Municipal Treasurer.

SCHEDULE.

Non-payment of rent from November (balance) 1935, to February, 1936. M. C. boutique No. 138, Kochchikade street :-

1 shaving saloon table with four stands and drawers, 4 glass almirahs (damaged), 1 deal wood almirah (without glass panes), 4 mirrors, 4 chairs (2 damaged), 13 picture frames, 1 clock damaged), 1 coat hanger, 1 table (damaged), 2 pankah planks.

Sale of Movables.

NOTICE is hereby given that the under-mentioned movable property seized by virtue of a warrant issued by the Chairman of the Municipal Council of Colombo, in terms of section 137A of the Ordinance No. 6 of 1910, for arrears of rents due on premises and for the period mentioned in the subjoined schedule, will be sold by public auction at the place and at the time therein mentioned, unless in the meantime the amount of the rents and costs be duly paid.

The movable property is on view at the Municipal Stores, Darley road, between the hours of 9 A.M. and 4 P.M.

> G. H. N. SAUNDERS, Municipal Treasurer.

SCHEDULE.

Premises No. and Street: 23, Wekanda Laundry; Quarter and Year: September to November, 1935; Property seized: 1 smoothing iron; Place of Sale: Municipal Stores, Darley road ; Time of Sale : 8 A.M. on Monday

Premises No. and Street: 14, Wekanda Laundry; Quarter and Year: October, 1935, to January, 1936; Property seized: 1 clothes press marked No. 1 Bradford & Co., Manchester and London, 2 weights; Place of Sale: Municipal Stores, Darley road; Time of Sale: 8 A.M. on Monday, April 6, 1936.

Sale of Immovable Property.

NOTICE is hereby given that in the absence of movable property liable to seizure, (1) rents and profits from 1 to 10 years, (2) timber and produce, (3) materials of house, and (4) the under-mentioned properties themselves, seized in virtue of a warrant issued by the Chairman of the Municipal Council of Colombo, in terms of the 140th clause of the Ordinance No. 6 of 1910, for arrears of rates due on the premises, and for the period mentioned in the subjoined schedule, will be sold by public auction on the spot on the dates therein mentioned sale commencing at 8 A.M., unless in the meantime the amount of the rates and costs be duly paid.

The Municipal Office,	G. H. N. SAUNDERS,
Colombo, March 25, 1936.	for Chairman.

Schedule.

For 1st, 2nd, 3rd, and 4th quarters, 1935.-On April 23, 1936: Premises Nos. 186 and 190, Mutwal street. For 2nd 1936 : Premises Nos. 186 and 190, Mutwal street. For 2nd and 3rd quarters, 1935.—On April 23, 1936 : Premises Nos. 35 and 35/10, Whist Passage. For 3rd quarter, 1935.— On April 23, 1936 : Premises No. 55, Whist Passage. For 2nd, 3rd, and 4th quarters, 1935.—On April 24, 1936 : Premises Nos. 16, 18, 20, 22, and 24, Ingham street and Nos. 2 and 4 (1-2), Java lane on April 23, 1936 : Nos. 104/ 5-8, Chapel place. For 3rd and 4th quarters, 1935.—On April 23, 1936 : Premises No. 380/1, Ferguson's road, No. 96, Chapel place, and No. 18 Layard's Broadway.

Auction Sale of Articles.

NOTICE is hereby given that the under-mentioned movable property seized by virtue of a warrant issued by the Chairman of the Municipal Council of Colombo, in terms of section 137 of the Ordinance No. 6 of 1910, for arrears of rates due on premises and for the period mentioned in the subjoined schedule, will be sold by public auction at the place and time therein mentioned, unless in the meantime the amount of the rates and costs be duly paid.

The movable property is on view at the Municipal Stores, Darley road, between the hours of 9 A.M. and 4.30 P.M., and will be sold there at 8 A.M. on Monday, April 6, 1936, and the jewellery will be made available for inspection at the Town Hall, between the same hours and will be sold at 2 P.M. at the Town Hall, on the same day.

March 25, 1936.

G. H. N. SAUNDERS, Municipal Treasurer.

SCHEDULE. For 2nd quarter, 1934, to 4th quarter, 1935.—Premises No. 3, Anderson road : 1 gold ring set with brilliants. For 4th quarter, 1934, to 4th quarter, 1935.—Premises No. 9, Macleod road : 6 chairs and 1 table. For 3rd quarter, 1935.—Premises Nos. 41 and 41 (1-3), Mutwal street : 2 spittoons, I betel-tray, and I bowl. Premises Nos. 122/1 and 122 (2-5), Elie House road: I couch. Premises No. 219, Alutmawatte : 1 mattress, 1 bench, and 1 chair.

Sale of Immovable Property.

NOTICE is hereby given that in the absence of movable property liable to seizure, (1) rents and profits from 1 to 10 years, (2) timber and produce, (3) materials of house, and (4) the under-mentioned properties themselves, seized in virtue of a warrant issued by the Chairman of the Municipal Council of Colombo, in terms of the 140th clause of the Ordinance No. 6 of 1910, for arrears of drainage instalments due on the premises, and for the period mentioned in the subjoined schedule, will be sold by public auction on the spot on the date therein mentioned, sale commencing at 8 A.M., unless in the meantime the amount of the instalments and costs be duly paid.

G. H. N. SAUNDERS, The Municipal Office, Colombo, March 25, 1936. for Chairman.

SCHEDULE.

For 3rd and 4th quarters, 1935.- On April 28, 1936; Premises No. 125, Barber street.

March 25, 1936.

KANDY MUNICIPAL COUNCIL

The Minutes of Proceedings of a Meeting of the Municipal Council of Kandy held in the Town Hall, Kandy, on February 15, 1936, at 8.45 a.m. in accordance with the notice dated February 11, 1936.

Present : Mr. W. J. L. Rogerson, Chairman ; Ratwatte Adigar ; Mr. Geo. E. de Silva ; Mr. S. A. Wijayatilake ; Mr. W. A. B. Soysa ; Mr. Haji M. S. Usoof Ismail ; Mr. W. Beven ; Mr. O. T. Nettelton ; Dr. D. T. de Kretser ; Mr. M. A. S. Marikar.

1. The minutes of proceedings of the meeting held on January 25, 1936, having been previously submitted to the Chairman for his approval, and a copy thereof furnished to each member, were taken as read and confirmed by the Chairman.

The following documents were submitted :----2.

- (a) Statement of receipts and disbursements from close of 1935, to January 31, 1936, on account of the Municipal Fund.
- (b) Progress report of works brought up to the same date.
 (c) Health Officer's report for January, 1936.
 (d) Statement of cases instituted by the several inspectors and of work done by the Municipal Magistrate during the month of January, 1936.
- (e) The reservoir readings for the week ending February 15, 1936.

Resolved that the statement (a), together with the minutes of proceedings of this meeting, as required by section 83 of the Municipal Councils Ordinance, No. 6 of 1910, be forwarded to the Commissioner of Local Government for publication in the Government Gazette.

3. The following papers were laid on the table :-

- (a) Reports by the several inspectors on laundries, bakeries, dairies, standpipes, and house-service taps inspected during January, 1936.
 (b) Report from the Municipal Engineer on the condition of the various Drives in Kandy.

Petitions :--Mr. de Silva presented--(1) Petition dated February 12, 1936, signed by Mr. J. L. de Silva and several other residents of Kandy praying for the abolition of rents on water meters installed in private houses. Mr. Wijayatilake presented—(2) Copy of the petition presented by Mr. de Silva under item (1). Mr. de Silva presented—(3) Letter dated February 13, 1936, from Mr. A. S. P. N. Annamalay Chettiar addressed to

Mr. de Silva asking him to recommend to Council the re-sale to the Chettiar of a piece of a land behind premises No. 322,

Mr. de Silva asking him to recommend to Council the re-sale to the Chettar of a piece of a land behind premises No. 322,
Peradeniya road, which the Council had acquired from his predecessors-in-title but not put into use.
(4) Letter from Bus owners addressed to Mr. de Silva asking that a permit be obtained from the Chairman to enable Mr. Mohamed Ali of No. 15, Cemetery road who is keeping a tea cart at the Bus stand to continue his trade.
Mr. Marikar presented—(5) Petition from Mr. D. M. Abeygoonesekera objecting to the site of the new latrine now in course of construction at premises No. 155, Trincomalee street.
Mr. Wijayatilake presented—(6) Petition dated February 13, 1936, from occupants of the Katukelle Model Tenements asking that the footpath leading towards the Railway, Post Office, &c., and which was closed sometime ago be recommend. reopened.

(7) Petition dated January 27, 1936, from Mr. J. Abdul Wahab asking that the public drain adjoining premises No. 330A, Peradeniya road be built at Council's expense.

(8) Petition dated February 5, 1936, from Bus owners asking that Mr. Mohamed Ali of No. 15, Cemetery road be allowed to keep his tea cart and carry on trade in the Bus stand. The Chairman agreed to look into the matters referred to in the petitions.

Correspondence :---(1) Copy of letter No. J 40/34 of February 5, 1936, from the Ghief Secretary to Mr. T. A. Hodson, Government Agent, Central Province, stating that the Governor has been pleased to appoint him to be Chairman of the Municipal Council of Kandy in addition to his own duties for a short period from March 14, 1936, till about the end of April next when it is proposed to appoint Mr. Gimson to the post.--Tabled.
 (2) Letter dated February 4, 1936, from the Secretary to His Excellency the Governor conveying the appreciation of His Excellency the Governor conveying the appreciation.

of His Excellency the Governor of the vote of condolence passed by the Council in connection with the death of His Majesty King George the Vth.-Tabled.

6. Extract from the Minutes of the Meeting of the Standing Committee on Markets and Sanitation held on December

21, 1935.

(Item deferred from last meeting)

To consider Medical Officer of Health's recommendation that a by-law should be enacted for the purpose of prohi-biting the storage of rice in the stalls in the public market.—Recommended. Resolved that the draft amendment to By-law No. 82 as approved by the Council's Legal Adviser in his memo dated February 12, 1936, be adopted.

Recommendations of Standing Committees :- Extracts from the Minutes of the Meeting of the Standing Committee on Law and General Subjects held on January 25, 1936.

(1) Draft by-law framed by the Council's Lawyer for the purpose of establishing a silent zone within the centre of the business part of the town between 11 P.M. and 5.30 A.M.—Recommended.
(2) Papers re suggested purchase of 4 volumes of "Coloured Plates of Birds of Ceylon" for the Municipal Free Library. Not recommended.

Library.---Not recommended.

Extracts from the Minutes of the Meeting of the Standing Committee on Markets and Sanitation held on January 25, 1936.

(3) Papers re suggestion made by the Chief Revenue Inspector that the time limit for hawking fish for sale in the streets be fixed from 6 A.M. to 9 P.M.—Recommended removal of restriction as to time.

Extracts from the Minutes of the Meeting of the Standing Committee on Finance and Assessment held on January 25, 1936.

(4) Papers re the proposal to revise the rent of plot of land in Lady Blake's Drive, 4 acres in extent, leased to Pin .—Recommended an annual rent of Rs. 50, rent to be revised again at the end of 3 years. (5) Papers *re* treatment of patients from outside Municipal limits at the Municipal Free Ayurvedic Dispensary.— Banda.

(b) reprise to the intervence particular from the matrix of the intervence particular processing.
 Recommended application for a grant of Rs. 750 from Malaria Relief Fund.
 (6) Estimate from the Municipal Engineer for Rs. 163.50 for providing notice boards for the various back lanes with the words "Vehicular Traffic Prohibited."—Recommended.

(7) Application from Pallaie, widow of Kitnen, No. 12, late latrine labourer for a gratuity.--Recommended payment

of a gratuity of Rs. 41.06. (8) To obtain a vote for Rs. 60 to meet the wages of a temporary midwife during the absence on sick leave of Mrs. Lucy Tennekoon.—Recommended.

(9) To obtain sanction for the outright sale by public auction of the under-mentioned properties purchased by Council for default in payment of rates and vested in the Council :—Colombo road, 16-19; Peradeniya road, 226, 227, 228, 229, 290, 330, 485B; Siyambalagastenne, 55; Trincomalee street, 155.—Recommended.

Extracts from the Minutes of the Meeting of the Standing Committee on Municipal Works held on January 25, 1936.

(10) Revised schedule of charges for private water services.—Recommended charges as follows :--

Material and labour-at cost.

Supervision and tools-

Where material and labour costs does not exceed Rs. 25, 25 per cent. of cost.

Where material and labour cost exceeds Rs. 25 but does not exceed Rs. 50, 20 per cent, of cost.

Where material and labour cost exceeds Rs. 50, 15 per cent. of cost.

Tapping fee $\frac{1}{2}$ in. connection, Rs. 10. Tapping fee $\frac{3}{4}$ in. connection, Rs. 12. Tapping fee 1 in. connection, Rs. 15.

Surface box for stop cock, Rs. 10.

Resurfacing and tarring at measured rates.

(11) Letter dated January 8, 1936, from the Manager, Hotel Suisse, asking the Council to withdraw the previous

objection re use of sail on their rowing boat.—Removal of objection recommended. (12) To approve of the change of the bill of quantities in the contract originally entered into for the construction of the storage tank for the Minor (River) Pumping Scheme.—Recommended.

Resolution of Council on the recommendations of the Standing Committees.

Resolved that the recommendations be adopted, subject to premises No. 330, Peradeniya road, which had since been redeemed by the owners, being deleted from the list under item 7 (9).
8. Report dated February 11, 1936, from the Superintendent of Police, Central Province, on the resolution passed

at the last meeting of Council to permit buses using the new stand in Railway Approach road to halt at the Market street stand for fifteen minutes at a time.-Tabled.

9. Memo from the Municipal Engineer dated February 20, 1936, asking for Council's approval to call for tenders for—(a) Erection of Mechanic's and Watcher's quarters; (b) supply and erection of Filter Plant and for purchasing the full way water meter for the Minor (River) Pumping Scheme.

Resolved that -(a) the erecting of Mechanic's and Watcher's quarters be approved and tenders be invited therefor, Mr. Ismail dissenting; (b) the Filter Plant and house are not required for the present; and that (c) the purchase of the full way meter be approved.

 List of Revotes required for 1936.—Deferred for next meeting.
 Ratwatte Adigar expressed the Council's appreciation of Mr. Rogerson's services during the short period in which he was Chairman of the Council, and Mr. Rogerson thanked the Adigar and Members of Council.

Confirmed this 21st day of March, 1936:

T. A. HODSON,

Chairman, Municipal Council, Kandy.

A.--GENERAL REVENUE ACCOUNT.

Revenue Account for the Two Months, January 1 to February 29, 1936

	Revenue Account for the	e i wo monins	, January	110	re	oruary 29, 198	50.	
	Expenditure.		Estima for 19			Incurred fro January to		Incurred from January to
			D -			February, 19	30.	February, 1935.
יו	o Administrative—Personal emoluments .		Rs.			Rs. c.		Rs. c.
		••	140,466		••	23,227 54	••	21,474 80
	AdministrativeOther charges	••	29,722	0	••	4,422 95	••	5,678 20
2	Rice Allowance to labourers	••			••		• •	
3	Collectors	••	1,150		• •	$97 \ 46$	• •	215 91
4	Infectious diseases prevention		9,413		••	1,113 87	۰.	932 44
5	Scavenging street and removal of house and tr	ade refuse .	36,517			6,266 55	• •	6,058 49
6	Conservancy of latrines	••	44,884	48		6,252 54		6,102 66
7	Minor Sanitary Services		16,774	2		2,191 1		2,222 39
8	Roads, buildings, parks, &c.—Maintenance		46,021	35	۰.	7,248 87		4,980 52
9	Public lighting	• •	62,765	0		9,989 61		10,181 29
10	Water services		18,396	57		1,602 11		3,830 90
11	Town improvements							
12	Markets		9,355	55		1,515 25	•••	1,527 71
13	Slaughter house		2,870			422 44	•••	411 90
14	Cemetery		3,693			603 3	•••	607 46
15	Municipal court		4,047			583 25	••	520 98
15A	Fire Brigade	••	5,332			1,218 6		
16	Polico	••	0,004	90	••	1,218 0	••	1,315 54
17	Education	••	200	0	••		••	100 0
18	Ence Tilmone	••	3,491		••		••	100 0
19	Deem Delief and Dublie Demostics	• •			••	445 91	••	614 78
20	Pensions	••	24,955		••	5,289 57	••	6,887 46
$\frac{20}{21}$		••	18,636		• •	3,103 14	••	3,057 74
21	Loan Repayments and Interests	••	65,253		••	13,300 0	••	13,750 0
42	Miscellaneous Services.		9,567	64	••	1,448 74	••	1,462 31
23	Conital amounditure (anomidal frames)		553,514			90,341 90		91,933 48
4J	Capital expenditure (provided from revenue)		16,625	63		1,432 24		3,978 91
			570,139	74		91,774 14	••	95,912 39

Cr.

50,984 31

95,912 39

	REVENU	Έ .			Estimate 1936.	d fo		Accrued fi January February,	r to		ccrued fr January ebruary,	7 to
1 B	y Consolidated rate	••			290,500	0		275	93		995	78
2	Taxes	••	••		36,600	0	• •	16,185	25		14.398	
3	Tolls		••		3,669	0		611	50		713	36
4	Licence Fees and Stan	np duties										
	(a) Licence fees	. .	••		4,600			1,466	0	••	1,730	50
	(b) Stamp duties	••	••		15,890	0		407	75		520	25
5	Slaughter-house fees	••	••		9,712	0	••	1,611		••	1,666	28
6.	Conservancy fees	••	••		5,370	0		958		• •	874	78
7	Rents	••	••		100,886	0	••	16,228		• •	15,558	93
8	Judicial fines	••	••		6,000		•••	1,260	77	••	811	80
9	Water services	••	••		5,725	0	••	783	1		343	32
10	Government Grants	••	••		42,611	80	••			••		
11	Education account	••	••	••		_	••			••		
12	Miscellaneous receipts	••	•••	••	16,110	0	••	6,123	91	••	7,314	15
					537,673	80		45,912	36		44,928	8

Balance being excess of expenditure over revenue

91,774 14 E. B. PEIRIS,

45,861 78

. .

32,465 94

570,139 74

Municipal Office, Kandy, March 19, 1936.

Accountant and Secretary, Kandy Municipal Council.

574

Dr.

	Balance S	heet, Februar	y 29, 1936.			
	LIABILITIES.				Amount.	Total
Loans outstanding :	LIADIMILES.				Rs. c	. Rs. c.
Local Loans Commissioners on D Less repayment in 1936	ecember 31, 1935	·	••	•	. 316,531 3 . 10,000	
ness repayment in 1000	••	••	••	• ·		- 306,531 31
Loans redeemed account on Dece Redeemed in 1936	mber 31, 1935 	•••	 	• •	793,656 6 10,000	4)
Contributions to capital outlay-						- 803,656 64
General reserve funds on Decen	ber 31, 1935				1,167,604 9;)
Electricity Department Funds :		••	••	••	1,107,004 98)
Half profits for 1935 appropriat		erve purpose	s		31 ,221 46	5
Government contributions for cap Private donations for capital servi		31, 1935				- 1,198,826 39 158,978 0 3,900 0
Minor River Pumping Scheme :		,			••	0,000 0
Revenue contributions, Decemb Loan from Electricity Departme	ent, December 31	, 1935	. . 	60,000 0		•
Received in 1936	••		••	40,000 0	100,000 0	- 150,000 0
						2,621,892 34
Capital account, balance in hand	••	••	••	••		27,626 13
Rates and Taxes paid in advance	••	••	••			980 64
Sundry creditors :					3,490 92	
Outstanding wages	••	••	••	••	6,364 8	
Grain shed rent securities					1,586 0	
Market stall rent securities					2,450 25	
Market space rent securities	••				1,688 66	
Model tenement securities	••				2,177 50	
Temporary boutique securities					42 63	
Sundry securities	••				7,805 69	
Free library members' deposit ad					489 50	
Miscellaneous deposits	count -		••		8,822 4	
Upkeep of graves in perpetuity			••		5,250 0	
Municipal Court fines awards					174 50	
Tools and stores lost account					1 40	
Collectors' securities	••			••	2,500 0	
Times book club account					45 77	
Board of improvement deposit a					2,413 75	
Kandy flood relief fund	, could	••			25 44	
Malaria relief fund	••			••	62 35	
Vested properties, income account	t.		••		394 38	
Motor workshops			••		73 32	
weeter wormprope	••	••	••	••-		45,858 18
Back lane schemecontributions		••	••			53,575 26
Revenue account, balance from 193					238,277 79	00,0,0 ±0
Less expenditure in excess of reve			arv 29, 19			
revenue account		••		···	45,861 78	
					·····	192,416 1
						320 456 22

320,456 22

Assets. Capital outlay :		Expended December 1935. Rs.			Expend during 1 Rs.	936.			Unexpended Balance in Hand. Rs. c.		To Asse	ets.
					ns.	c.			Rs, c.		Rs.	e.
Town Hall and Municipal offices	• •			۰.						••		
Motor lorries				۰.								
Markets		91,707	52	• •			. 91,707 52					
Rice granaries and depots		64,489	11	••			. 64,489 11					
School buildings		10,156	51	• •			. 10,156 51			••		
Model dwellings, loan funds		512,860	19		36 9	90.	. 512,897 9		12,102 91	۰.		
Revenue contributions		532	63	• •		•	. 532 63		· · · · · · · · · · · · · · · · · · ·			
Ayurvedic dispensary		2,900	0	• •			2,900 0					
Do. lighting		357	56	• •			. 357 56		<u>. </u>			
Other Municipal buildings		176,377	30				. 176,377 30					
Free library buildings		·							1,000 0			
Roads, pavements, &c		204,807	71				904 905 51					
Drainage			9	• •		•	000 mor 0					
Public latrines, trenching grounds		63,410	74				69 410 74					
Motor, carriage, and rickshaw stands		14,337		••			1100- 10					
Concrete block making machine		3,626		••			9,000 19					
Recreation grounds, sports pavilion		60,626					00 000 FD					
Waterworks		520,517		•••			F00 F1 = 10		_			
Investigations into water schemes		27,237		••			07 004 00			•••		
Waterworks, new schemes		133,353					100 0 00 00					
River pumping scheme		119,204		••	16,272 2		105 480 80	•••	14,523 22			
Steam road roller		20,973					90 070 40					
Conservancy hand carts		3,260 4				• •	9 000 44					
Incinerator		7,169					7 100 00	••		••		
Fire extinguishing apparatus	••	40,834					10 001 01			•••		
Burial grounds and cemeteries imp		10,001		••		••	10,001 21	•••		••		
frame 1095		12,382	76				12,382 76					
Road scarifier		1,748		•••			1 840 18	••		•••		
Public notice boards		4,292 7		•••			4,292 71	••		••		
Dredger		8,905 8		•••			8,905 82	••		••		
		14,308 3		•••			14,308 36	••	•=	••		
Darring Mada al-	••	119,799 3	0				119,799 32	••		••		
	••	5,398 5		•••		• •		••		••		
Fumigators	• •	5,395 6		•••		• •	5,398 54	• •		••		
	••		0	•••		••		••		••		
Double canoe for Halloluwa	••		-	••		••	450 0	• •		••		
Improvement to rural areas		6,172 9	_	•••			6,172 90	••-		••		·
	:	2,577,957	8		16,309 13	3	2,594,266 21		27,626 13	2	2,621,892	34

Assets.							Unexpended Balance in Hand.	
T I THILL IN TO I	_				Rs.	c.	Rs. c.	Rs. c.
Loan to Electricity Department of Less repayments		935	••		137,440	0		
	••	••	••	••	17,510	U		110.020 0
Vested properties capital account	••	• •	••		······································			$ \begin{array}{r} 119,930 & 0 \\ 4,177 & 45 \end{array} $
Stock and stores :								
Stores							19,354 77	
Workshop tools	••	••	••	••			407 61	
Sundry debtors :							· · · · · · · · · · · · · · · · · · ·	19,762 38
Rates, taxes, &c.							55,016 45	
Cheques returned by bank	••						156 3	
Advance of pay, &c.	••	••				•	1,762 40	
Investments State Manter D. J.								56,934 88
Investments-State Mortgage Bank of Loans to Municipal Officers for purch	lebentures .		••	••	•	٠		5,000 0
Cash in Mercantile Bank, fixed deposi	ase of cars, Mr. L		••	••	•	٠	00.000 0	1,250 0
Cash in Mercantile Bank, current acc	oun t	••	••	••		•	80,200 0	
Cash in final deposit Co-operative Cer	otrol Benk Kond	••	••	••	•	•	20,815 7	
Petty cash in hand of shroff, Februar	101 al Dalle, Mallu	-	••	••	•	•	8,100 0	
Cash in bank, February 29, 1936	•	••	••		•	•	428 66	
5000 In Sami, 2001001 July 20, 1000	••	••	••	••	•	•	3,857 78	113,401 51
						_		113,401 51
							-	320,456 22
Municipal Office,								
Kandy, March 19, 1936.					F	2. 1	3. PEIRIS, A	ecountant.

B.-ELECTRICITY DEPARTMENT.

Revenue Account for the Two Months, January 1 to February 29, 1936.

	Expenditure.			Estin for 1	936	•	Incurred Januar Februa 1936	l from ry to ry,		То	tal.	Janua Febru 19	
Generation of e	lectricity :			Rs.	с	•	Rs.	с.		$\mathbf{Rs.}$	c.	Rs.	c.
Fuel	•			00 40				61					
	d engine room stor	* •	••	,					••				8 67
	wages at works		••	$13,69 \\ 14,51$					••				9 68
	-	••	• •	11,01	0 90	· ·	. 2,11	01	••			2,00	8 22
Repairs and ma	intenance :—												
(a) Buildings	••	••	• •	1,800) ()).	. 220	35				17	5 20
(b) Engines, h	ooilers, machinery a	nd plant		1,50) ().		45					1 2
	ts for machinery		• •					-					
(d) Reconstru	etion of No. 1 Engi	ne	۰.	2,500) ()).	. –	-	••				
Distantion of a	.)									7,599	9 24		
Distribution of e	•												
Salaries and w	0												
	and maintenance o		••	5,471			. 833					64	572
	ment of consumer's			300) 0	•	. 12	23				ł	541
	and maintenance of	meters, switche					- 20	10				5.0	
	r apparatus ting distribution s	··	1:00	3,783	40	• •	. 529	10	••			522	2 62
	ce of Katukelle Lak				25			_					
BOLVI	CO OI INAVURCIIO MAR	01040	••	104	20	••			•				•
Materials :													
(a) Repairs an	nd maintenance of n	nains	••	1,131	0		223	70 .				28	67
(b) Replaceme	ent of consumer's se	rvice mains	• •	300	0		2	35 .					36
	d maintenance of a	meters, switches	and										
	pparatus	•• • • •	••	325	0	• •	8	24.	•			28	25
	g distribution syste Katukelle Lake road			607	n =								
VICE OF 1	IZALUKONG LIAKO IOA		••	007	15	••		•	•	1.609	47	·	
Public lamps :										1,000			
Salaries and wa	ROTAS	••		7.376	90		1,090	15				1,122	45
Repairs and m		••		3,223			280					1,144	40
				-,		-				1,370	20	312	95
Works executed t	for customers :—												
Labour	••	• •		6,755	20		1,009	96.				869	43
Materials	••	• •		9,400	0		1,483						
						-				2,493	10	1,299	72
Management and	general expenses :-	-											
Salaries	••	••	••	45,276	2		7,384					6,771	
	velling allowances		••	2,760	0	••	390 3		•			450	
	ing of Engineer's bu		••	1,428	0	••	230 3		•			200	-
Printing and st	v	••	••	1,800	0	••	230					86	
Fire insurance	••	••	••	572	3	••	95 8					210	
Legal expenses Telephone		••	••	$\begin{array}{c} 500 \\ 610 \end{array}$	0	••	69 6	~				70	
Audit fees	••	••	••	850	0	••	485	0				485	0
	ection of Power Stat	tion by an Engir	neer	560		••	_	• •					
	nment Electrical De		••	400	0								
Tools	••			300	0		22 5	i0				21	19
Sundry charges	••	••	••		0	••	$100 \ 7$	1.				161	4
Pension	••	• •	••	107	44	••	17 9	4	-				
									ç	9,026	75	17	90
Tetal amount of r	working expenses		1	52,407	97					2,098	76 -	21,050	69
Cross profit carrie	ed to nett revenue a	ccount		u≁,∓01 : 						2,098),486 (21,050 20,155	
Gross prone conne			••							,100		-0,100	
									42	,585	13	41,206	58
												·	

INCOME.			stimate 1936.		Accrued January to February, 1936.			Total.	Accrued January to February, 1935.
Sale of electricity :			Rs.	c.		Rs.	c.	Rs. c.	Rs. c.
Private lighting Power and heating Public lighting Municipal Departments [Lighting] ,, [Power]	••• •• ••	 	144,315 14,700 55,665 1,020 3,972	0	 	23,045 (3,110 (9,177 5 90 4 34 4	87 . 15 . 19 .		23,301 4 1,809 90 8,994 46 147 37
Public lamps :								00,100 00	
Attendance and maintenance	••	••	10,600	0	••-	1,370 2	20	1,370 20	1,435 40
Works executed for customers and go	ods sold :—								
From customers ,, Municipal Departments	••	••	20,180 120		 	3,320 9 47 5		0.040 40	2,880 21
Rent of meters :								3,368 49	
Recoveries from customers "Municipal Departm	ients	•••	14,462 138		 	2,297 1 31			2,192 28
Sundry revenue :								-,020 20	
Stand by charges Miscellaneous receipts	••	••	194 555		··· •·	32 4 26 9			373 56 72 36
	Tota	- 1	265,922	0				42,585 13	41,206 58
		-						42,585 13	41,206 58

Municipal Office, Kandy, March 19, 1936.

E. B. PEIRIS, Accountant.

Electricity Department, Nett	Revenue Accourt	nt for Jan	uary 1	to Feb	ruary 29,	1936	•	
					Rs.	c.	Rs.	с.
To Principal and interest on loans from	General Revenu	ie Fund						
Assessment rates	••	••		••		•		
Depreciation on plant, &c.		• •		••	~~~~		. 5,000	0
Nett profit unappropriated on Decer	mber 31, 1935	••		••	85,339	15		
			Rs.	c.				
Nett profit up to January, 1936			4,435	59				
Nett profit for February, 1936	••	••	4,256		8,691	70		
							94,030	85
							105,825	52
							Rs.	<u>с.</u>
By Balance from 1935		••					85,339	15
Gross profit up to February, 1936	••	••		••			20,486	37
							105,825	52

Kandy, March 19, 1936.

E. B. PEIRIS, Accountant.

Electricity Department, Balance Sheet, February 29, 1936.

		•	-	• •	Amount.	Total.
	•				Amount.	rotar.
	LIABILITIES.				Dr. 1	Da a
					Rs. c.	Rs. c.
Loans outstanding :						
Loans from General Reven	ue Fund on December	31, 1935	••		137,440 0	
Less repayments in 1936		••	••		17,510 0	
1000 10 p 00 p 00 p 00 p 00 p 00 p 00 p						119,930 0
Loans redeemed account or	n December 31, 1935	••	••		186,160 0	
Redeemed in 1936	••	••			17,510 0	
					<u> </u>	203,670 0
Revenue contribution to ca	pital outlay up to De	cember 31, 1	935			542,870 90
Reserve for depreciation up	o to December 31, 193	5	••	• •	236,683 6	
Reserve for depreciation fo	r 1936	••	••		6,125 0	
Reserve for depreciation ag	ainst stores	••	••	• •	11,788 73	
	-				·····	254,596 79
Sundry Creditors		••	••	• •		. 6,525 24
Deposits-customers'		••	••	• •	8,728 48	
Deposits-sundry	••	••	••	••	1,266 36	
1						9,994 84
Outstanding wages		••	••	••	•	
Unpaid wages		· ·	· ·	••	• •	
Principal and interest accru	ied on loans from Gen	eral Revenu	e Fund	••	•	
Nett revenue account	• •	••	••	••	•	. 94,030 85

•

		Assets ANI Expended u					ided	in 1936.	
		From Loan Funds.	ls	om Reve Contribu and Res	ition	From Loan Funds.	_	rom Revenue Contribution and Reserves.	Total.
		Rs. c.		Rs.	c.	Rs. c.		Rs. c.	Rs. c.
Acquisition of undertakings Land for transformer station Buildings Engines, boiler, and other machinery Tools and sundry plant Mains, services, lamp-stands, and Terminal boxe. Meters Storage battery		810 0 5,147 15 173,966 56 143,676 29	 	150,000	84 . 36 . 89 . 89 . 92 .	· · · · · · · · · · · · · · · · · · ·	 	99 41 99 41 4,730 0 279 59	$\begin{array}{rrrrr} 150,000 & 0\\ 810 & 0\\ 44,351 & 40\\ 269,270 & 92\\ 3,749 & 89\\ 377,366 & 18\\ 26,031 & 51\\ 48,955 & 14 \end{array}$
	-	323,600 0	-	591,826	4		-	5,109 0	920,535 4
Less value of unserviceable plant written off			•••				••		48,955 14
Depreciation Fund Investments-									011,010 00
Loan to General Revenue for Water Scheme Fixed deposits, Mercantile Bank Stores on hand Dues from hire purchasers Sundry debtors Insurance premium paid in advance Advances Cash with Shroff, petty cash account Cash with Municipal Electrical Engineer, petty account	 cash		· · · · · · · · · · ·		· · · · · · · · · · ·			$ \begin{array}{cccccccccccccccccccccccccccccccccccc$	$\begin{array}{ccccccc}$
Cash in Mercantile Bank, fixed deposits Cash in Mercantile Bank, current account	••		••	_	•••		··· ··	57,191 94 22,437 78	79,777 80

1,244,645 80

Kandy, March 19, 1936.

578

E. B. PEIRIS, Accountant.

÷