

# GOVERNMENT GAZETTE THE CEYLON

9,536 - FRIDAY,MARCH 29. 1946. No.

Published by Authority.

PART I.-GENERAL.

#### (Separate paging is given to each Part in order that it may be filed separately.)

				PAGE	ſ					PAGE
Minute by the Governor	••	••			Miscellaneous Departmental Notices	••		••	••	524
Proclamations by the Governor	••	••		495	Municipal Council Notices	••		••	••	
Appointments by the Governor	••	••	••	495	Road Committee Notices	••		••	••	
Appointments, &c., of Registrars	••	`	••	-	Local Government Notices	••	,	••	••	545
. Government Notifications	••	••	••	496	Trade Mark Notifications	••		••	••	545
<sup>+</sup> Currency Commissioners Notices	••				Patents Notifications	••		••	••	548
Revenue and Expenditure Returns	••	••	••		"Excise Ordinance" Notices	••	•	••	••	
Notices calling for Tenders	••		••	522	Sale of Tolls and other Rents	••		••	••	-
Unofficial Announcements	••	••	••	523	Notices to Mariners	••		••	••	-

Part VIII. published with this Issue contains Price Orders.

#### PROCLAMATIONS BY THE GOVERNOR.

M. L. A.-D. 107.-L. D. O. 38/43.

BY HIS EXCELLENCY THE GOVERNOR.

#### A PROCLAMATION.

KNOW Ye that by virtue of the powers vested in me by section 1 of the Local Government Service Ordinance, No. 43 of 1945, I, Henry Monck-Mason Moore, Governor of Ceylon, do by this Proclamation appoint the first day of April, 1946, as the date on which Parts II., III. and IV. of that Ordinance shall come into operation.

> By His Excellency's command, C. H. HARTWELL,

Acting Secretary to the Governor.

Colombo, March 25, 1946.

GOD SAVE THE KING.

L. D.---B. 47/46

BY HIS EXCELLENCY THE GOVERNOR.

A PROCLAMATION.

HENRY MOORE.

HENRY MOORE.

KNOW Ye that by virtue of the powers vested in me by section 2 of the National Museums Ordinance, No. 31 of 1942, I, Henry Monck-Mason Moore, Governor of Ceylon do hereby, upon the recommendation of the Executive Committee of Education, establish a National Museum at Ratnapura.

By His Excellency's command,

C. H. HARTWELL Acting Secretary to the Governor.

Colombo, 26 March, 1946.

GOD SAVE THE KING.

#### APPOINTMENTS, &c., BY THE GOVERNOR,

# No. 229 of 1946.

#### I. 312/45

Chief Secretary.

HIS EXCELLENCY THE GOVERNOR has been pleased, with the approval of the SECRETARY OF STATE FOR THE COLONIES to order the appointment of Mr. W. B. CHANMUGAM as Government Analyst with effect from October 20, 1945.

#### By His Excellency's command.

ROBERT H. DRAYTON, . Chief Secretary's Office,

Colombo, March 20, 1946. 495\_ . X. & 60523-2,150 (3/46)

#### No. 230 of 1946.

HIS EXCELLENCY THE GOVERNOE has been pleased to make the following appointments :-

J 3/46

Mr. H. C. GOONEWARDENE to act, in Addition to his duties, as Assistant at Nuwara Eliya to the Government Agent, Central Province; Deputy Fiscal for the District of Nuwara Eliya; and Local Authority under the Petroleum Ordinance for the District of Nuwara Eliya with effect from March 22, 1946, until further orders.

#### J 3/46

Mr. J. V. FONSEKA to be Office Assistant to the Government Agent, Central Province, and Additional Assistant Provincial Registrar of Marriages, Births and Deaths for the Kandy District with effect from March 25, 1946, until further orders.

#### By His Excellency's command,

Chief Secretary's Office, Colombo, March 27, 1946. ROBERT H. DRAYTON, Chief Secretary.

#### No. 231 of 1946.

N 154/38

HIS EXCELLENCY THE GOVERNOR has been pleased, in terms of Ceylon Defence Force Regulation, 38, to grant an extension of Command for a period of one year with effect from February 1, 1946, to the under-mentioned officer :-

Lt.-Col. R. J. F. MENDIS, E.D., Officer Commanding Ceylon Cadet Battalion.

### By His Excellency's command,

Chief Secretary's Office, ROBERT H. DRAYTON, Colombo, March 16, 1946. Chief Secretary.

#### No. 232 of 1946.

N 20/45

C. D. F .-- POSTING TO RESERVE APPROVED BY HIS EXCELLENCY THE GOVERNOR.

Captain S. J. A. DORAY, Ceylon Cadet Battalion, with effect from March 1, 1946.

By His Excellency's command,

Chief Secretary's Office. ROBERT H. DRAYTON, Colombo, March 18, 1946. Chief Secretary.

# No. 233 of 1946.

-D 31/46.

HIS EXCELLENCY THE GOVERNOR has been pleased torecognize Mr. F. J. FRISBY, provisionally, as acting Consul of Bolivia at Colombo, with effect from March 12, 1946, until the resumption of duties by Mr. F. A. W. MITCHELL.

#### By His Excellency's command,

ROBERT H. DRAYTON, Chief Secretary's Office, Chief Secretary. Colombo, March 26, 1946. . . .

### No. 234 of 1946.

D 21/36

IT is hereby notified for general information that Mr. H. L. KNÜDSEN, having returned to the Island, has resumed charge of the Danish Consulate at Colombo as from March 20, 1946.

Chief Secretary's Office, Colomba, March 22, 1946. ROBERT H. DRAYTON Chief Secretary 2 ~

#### No. 235 of 1946.

HIS EXCELLENCY THE GOVERNOE has been pleased to make the following appointments :-

No. J. 57/40.

Mr. E. A. V. DE SILVA to be Additional District Judge Avissawella, and Additional Magistrate and Additional Commissioner of Requests, Avissawella, from the 15th to the 17th April, 1946, during the absence of Mr. C. X. MARTYN.

No. J. 20/44.

Mr. E. F. C. MODDER to be Additional Magistrate and Additional Commissioner of Requests, Kurunegala, and Additional District Judge, Kurunegala, on the 22nd March, 1946, during the absecace of Mr. W. E. ABAYAKOON.

By His Excellency's command,

Legal Secretary's Office, C. NAGALINGAM, Acting Legal Secretary. Colombo, 25th March, 1946.

# No. 236 of 1946.

No. J. 29/41.

NOTIFICATION No. 190 of 1946 appearing in Gazett No. 9,531 of March 15, 1946, is cancelled in so far as it relate<sup>6</sup> to the appointment of Mr. P. M. JAYAWARDHANA to be Additional Magistrate and Additional Commissioner of Requests, Galle, Additional Municipal Magistrate, Galle, and Additional District Judge, Galle, on the 9th March, 1946, during the absence of Mr. V. MANICAVASAGAR.

By His Excellency's command,

Legal Secretary's Office, Colombo, 20th March, 1946.

C. NAGALINGAM, Acting Legal Secretary.

#### No. 237 of 1946.

No. G. 30/43/17.

IN pursuance of the powers delegated by HIS EXCELLENCY THE GOVERNOR to the Legal Secretary in that behalf, Mr. M. C. EVANS has been appointed to be a Justice of the Peace and an Unofficial Magistrate for the judicial district of Kandy, with effect from the 20th March, 1946.

Legal Secretary's Office C. NAGALINGAM. Colombo, 20th March, 1946. Acting Legal Secretary.

# No. 238 of 1946.

No. G. 11/43/6.

IN pursuance of the powers delegated by HIS EXCELLENCY THE GOVERNOR to the Legal Secretary in that behalf, Mr.S. NALLAMAPPANAR has been appointed, under section 120 of the Criminal Procedure Code, to be an Inquirer for the Ten-maradchi Division, Jaffna District, with effect from the 25th March, 1946, while acting in the office of Maniagar of the said Division.

Legal Secretary's Office Colombo, 23rd March, 1946.

C. NAGALINGAM, Acting Legal Secretary.

# No. 239 of 1946.

#### No. G. 4/43/4.

IN pursuance of the powers delegated by HIS EXCELLENCY THE GOVERNOR to the Legal Secretary in that behalf, Mr. R. B. WILESUNDARA has been appointed, under section 120 of the Common Excedure Code to be an Incurrer for of the Criminal Procedure Code, to be an Inquirer for Negampaha Korale in Kalagam Palata, Anuradhapura District, with effect from the 26th March, 1946.

Legal Secretary's Office, C. NAGALINGAM, Colombo, 26th March, 1946. Acting Legal Secretary.

#### No. 240 of 1946.

#### No. G. 22/43/1.

'IN pursuance of the powers delegated by HIS EXCELLENCY THE GOVERNOR to the Legal Secretary in that behalf, Mr. D. M. T. WIJESUNDERA has been appointed, under section 120 of the Criminal Procedure Code, to act as an Inquirer for Uda and Meda Pattus of Kukul Korale, Ratnapura District, with effect from the 21st March, 1946, until further orders.

Legal Secretary's Office Colombo, 21st March, 1946.

C. NAGALINGAM. Acting Legal Secretary.

# No. 241 of 1946.

No. V. 190/36.

IN pursuance of the powers delegated by HIS EXCELLENCY THE GOVERNOR to the Legal Secretary in that behalf, Mr. M. R. SOMASUNDRAM, Proctor, S. C., has been appointed temporarily, under section 65 of the Village Communities Ordinance (Cap. 198), as President, Village Tribunals, Kotmale and Nuwara Eliya Gravets, Nuwara Eliya District, during the absence of Mr. E. D. I. ABEYSINGHE, from the 25th March to the 11th April 1946 to the 11th April, 1946.

Legal Secretary's Office, Colombo, 25th March, 1946.

C. NAGALINGAM, Acting Legal Secretary.

# No. 242 of 1946.

C/G. 95

IN pursuance of the powers delegated by HIS EXCELLENCY THE GOVERNOR to me in that behalf, Mr. S. SITHAMPARAPILLAI, Clerk, Batticaloa Kachcheri, has been appointed temporarily, under section 67 of the Villago Communities Ordinance (Cap. 198), as Additional President, Village Tribunals, Manmunai, Eruvil and Porativu Pattus, Batticaloa District, to try Araipattai, V. T. Criminal Case No. 4,960 on April 9, 1946.

The Kachcheri, Batticaloa, March 25, 1946.

P. J. HUDSON, Government Agent.

#### No. 243 of 1946.

IN pursuance of the powers delegated by HIS EXCELLENCY THE GOVERNOR to me in that behalf, Mr. P. B. HETTIPOLA has been appointed temporarily under section 65 of the Village Communities Ordinance (Cap. 198), as President, Village Tribunals, Hiriyala hatpattu, during the absence of Mr. G. M. UDALAGAMA, on March 29, 1946.

The Kachcheri Kurunegala, March 26, 1946.

B. F. PERERA, Government Agent.

#### GOVERNMENT NOTIFICATIONS.

L. D.-B. 90/38

G. O.-C 8/81

HENRY MOORE.

Governor.

THE CEYLON (STATE COUNCIL) ORDER IN COUNCIL, 1931.

Order under Article 94. BY virtue of the powers conferred by Article 94 of the Ceylon (State Council) Order in Council, 1931, I, Henry Monck-Mason Moore, Governor of Ceylon, do by this Order delegate to the Executive Committee of Communications and Works the power vested in the Governor by section 32 (1) of the Railways Ordinance (Chapter 153).

Colombo, 21st March, 1946.

L. D.-CF. 8K/39.

THE DEFENCE (MISCELLANEOUS) REGULATIONS.

ORDER made by the Governor under regulation 25 of the Defence (Miscellaneous) Regulations, which continues in force by virtue of the Emergency Laws (Transitional Provisions) Order, 1946.

By His Excellency's command,

C. H. HARTWELL

Acting Secretary to the Governor.

Colombo, 23 March, 1946.

#### Order.

The Order relating to the Colombo Airport (Protected Place No. 9), published in *Gazette* No. 8,836 of December 23, 1941, is hereby revoked, with effect from April 1, 1946.

L. D.-CF. 8K/39.

THE DEFENCE (MISCELLANEOUS) REGULATIONS.

ORDER made by the Governor under regulation 35A of the Defence (Miscellaneous) Regulations, which continues in force by virtue of the Emergency Laws (Transitional Provisions) Order, 1946.

By His Excellency's command,

C. H. HARTWELL Acting Secretary to the Governor.

Colombo, 23 March, 1946.

Order. The Order relating to certain highways leading to, or passing through, the Ratmalana Aerodrome and dated June 9, 1943, is hereby revoked, with effect from April 1, 1946.

496

#### L. D.--CF. 26A2/39.

THE DEFENCE (CONTROL OF IMPORTS) REGULATIONS. ORDER made by the Governor under regulation 3 of the Defence (Control of Imports) Regulations, which, in accordance with the Supplies and Services (Transitional Powers) Order, 1946, has effect by virtue of the Supplies and Services (Transitional Powers) Act, 1945, of the Imperial Parliament.

> By His Excellency's command, C. H. HARTWELL, Acting Secretary to the Governor.

Colombo, 23 March, 1946.

Order.

The Order made under regulation 3 of the Defence (Control of Imports) Regulations and published at page 3 of the Supplement to Gazette No. 8,776 of August 1, 1941 (as amended by any subsequent Order), is hereby further amended, in the Schedule thereto, by the omission of item 38 relating to artificial flowers.

L. D.-CF. 26A2/39.

THE DEFENCE (CONTROL OF IMPORTS) REGULATIONS.

ORDER made by the Governor under regulation 4 of the Defence (Control of Imports) Regulations, which, in accordance with the Supplies and Services (Transitional Powers) Order, 1946, has effect by virtue of the Supplies and Services (Transitional Powers) Act, 1945, of the Imperial Parliament.

By His Excellency's command,

C. H. HARTWELL,

Acting Secretary to the Governor.

в";

Colombo, 23 March, 1946.

Order.

The Order made under regulation 4 of the Defence (Control of Imports) Regulations, and published at page 2 of the Supplement to Gazette No. 8,855 of January 30, 1942 (as amended by any subsequent Order), is hereby further amended, in the Schedule thereto, as follows :-

(1) by the substitution, for item 39, of the following new

	item :		
	" 39.	Glass and glassware (other	
		than plate glass, optical	
•		lenses, tumblers, bottles,	
		lamp chimneys and globe f )III.	• •

(2) by the insertion, immediately after item 39, of the following new item :---

"39A. Glass and glassware of the		
<ul> <li>following description :</li> </ul>		
Optical lenses, tumblers,		
bottles, lamp chimneys		
and globes III.	• •	В";
Ç,		

"104 All apparel of artificial silk

101.	All apparer of arement sing	
	wool, cotton, leather or any	
•	material other than silk or	
•	satin (including banians,	
	hosiery, haberdashery, hats,	
	millinery and artificial	
	flowers, but excluding boots,	
	shoes and leather belts) III N";	
and	1	

(4) by the insertion, immediately after item 104, of the following new item :---

.. III. .. N". "104A. Leather belts

L. D.-CF. 26A2/39.

THE DEFENCE (CONTROL OF IMPORTS) REGULATIONS.

BY virtue of the powers vested in me by regulation 5A BY virtue of the powers vested in me by regulation ba of the Defence (Control of Imports) Regulations (which in accordance with the Supplies and Services (Transitional Powers) Order, 1946, has effect by virtue of the Supplies and Services (Transitional Powers) Act, 1945, of the Imperial Paliament), I, Harry James Leigh Leigh-Clare, Controller of Imports, do hereby amend the Schedule to Open General Licence No. 4 dated August 1, 1941, and published at page 19 of the Supplement to Gazette No. 8,776 of that date (as amended by any subsequent Notification) by the addition, immediately by any subsequent Notification), by the addition, immediately after item 159, of the following new items :-

"160. All apparel of artificial silk, wool, cotton, leather or any material other than silk or satin (including

	banians, hosiery, haberdashery, hats, millinery and artificial flowers, but excluding boots,		
	shoes and leather belts) III.	••	N
161.	All apparel of silk or satin (includ-		`•
	ing hosiery, hats and ties, but		
	excluding mufflers) III.	• •	N
162.	Parts and accessories of all small	-	
	arms III.	••	U
163.	Glass and glassware (other than		
	plate glass, optical lenses, tumb- lers, bottles, lamp chimneys and	•	
	globes III.		в".
λ.	H. J. L. Leigh-Cla	RE,	-

Colombo, 23rd March, 1946. Controller of Imports.

L. D.--CF. 4/39.

#### NOTIFICATION.

IT is hereby notified for general information that the following announcement by the foreign office appears in the London Gazette of Friday, January 4, 1946.

ROBERT H. DRAYTÓN, Chief Secretary.

Colombo, 23rd March, 1946.

#### Announcement.

Termination of a State of War with Siam formerly known as Thailand.

An agreement was concluded at Singapore at 8.30 A.M. Greenwich Mean Time on 1st January with the Stamese Government, with the object of terminating the state of war which had existed with Stam since 25th January, 1942, as a result of the Siamese declaration of war on Great Britain of that date.

In consequence of this agreement the state of war ceased as from the time of signature.

Treasury No. PN. 1272/SCH. L. D.-B. 58/42 THE PUBLIC SERVICE PROVIDENT FUND ORDINANCE,

ORDER made by the Governor-under section 23 of the Public Service Provident Fund Ordinance, No. 18 of 1942.

By His Excellency's command, .

C. E. Jones,

Acting Financial Secretary.

Colombo, 21st March, 1946.

Order.

The Schedule to the Public Service Provident Fund Ordinance, No. 18 of 1942, is hereby amended, with effect from October 1, 1945, in the manner specified hereunder :-

- (i) in item 9 (as amended by Order published in Gazette No. 9,380 of March 16, 1945) there shall be added in Column II immediately after "Male Night Tele-phonists (Temporary)", the following :---
  - "News Officer (Temporary)".
- (ii) in item 10 (as amended by Order published in Gazette No. 9,296 of July 28, 1944) there shall be added in Column II immediately after "Overseers (Tem-porary)" the following :---

"Sub-Overseers, Class I (Temporary)".

 (iii) in item 20 (as amended by Order published in Gazette No. 9,485 of November 15, 1945) by the addition in Column II immediately after "Draughtsman (one post)", of the following :

- "Radio Technician (one post) Cinema Operators (two posts) Assistant Cinema Operators (two posts) ".
- (iv) in item 46 (as inserted by Order published in Gazette No. 9,240 of February 25, 1944) by the substitution in Column I for the words "War Savings Movement ", of the words "National Savings Movement ".

2. The Schedule to the Public Service Provident Fund Ordinance, No. 18 of 1942, as last amended by Order published in Gazette No. 9,485 of November 15, 1945, is hereby further amended with effect from November 1, 1945, by the addition in the respective columns, immediately after item 60, of the following new item :-

"61-Chief Officer, Malayan Ceylonese Enquiry Office, Department of the Enquiry Officer ".

3. The Schedule to the Public Service Provident Fund Ordinance, No. 18 of 1942, is hereby amonded with effect from November 6, 1945, in item 58 (as amended by Order published in *Gazette* No. 9,485 of November 15, 1945) by the addition in Column II immediately after "Lecturer in Indu-trial Engineering", of the following :--

" Lecturer in Commerce ".

The Schedule to the Public Service Provident Fund Ordinance, No. 18 of 1942, is hereby amended with effect from July 22, 1945, in item 42 (as amended by Order published in Gazette No. 9,485 of November 15, 1945) by the addition in Column II immediately after "Housecraft Instructress" of the following :--

"Agricultural Engineer".

5. The Schedule to the Public Service Provident Fund Ordinance, No. 18 of 1942, as amended by this Order, is hereby further amended with effect from November 15, 1945, in item 46 (as last amended by Order published in Gazette No. 9,416 of June 8, 1945) by the addition in Column II immediately after "Binder (Tomporary)" of the following :—

"Translators (2 posts) Publicity Assistant ".

6. The Schedule to the Public Service Provident Fund Ordinance, No. 18 of 1942, is hereby amended with effect from June 11, 1945, in item 37 (as amended by Order published in *Gazette* No. 9,380 of March 16, 1945) by the addition in Column II immediately after "Office Assistant", of the following :-

" Chief Demonstrator

Demonstrators "

The Schedule to the Public Service Provident Fund Ordinance, No. 18 of 1942, as amended by this Order is hereby amended with effect from June 4, 1945, by the addition in the respective columns immediately after item 61, of the following new item :

" 62-Superintendent of Census,

Department of the Deputy Superintendent of Census (one post)

Assistant Superintendents of Census (3 posts) Statistical Assistant ".

8. The Schedule to the Public Service Provident Fund Ordinance, No. 18 of 1942, is hereby amended with effect from March 1, 1944, in item 48 (as amended by Order published in Gazette No. 9,485 of November 15, 1945) by the addition in Column II immediately after "Propaganda Officer", of the following:

"Sinhalese Translator".

9. The Schedule to the Public Service Provident Fund Ordinance, No. 18 of 1942, is hereby amended with effect from May 1, 1945, in item 60 (inserted by Order published in *Gazette* No. 9,485 of November 15, 1945) by the addition in Column II immediately after "Propaganda Officer", of the following :--

"Sinhalese Translator ".

10. The Schedule to the Public Service Provident Fund Ordinance, No. 18 of 1942, is hereby amended with effect from March 1, 1945, in item 11 (as amended by Order published in Gazette No. 9,416 of June 8, 1945) by the substitution for the words "Food Production Field Assistant (Temporary)" under the heading "Government Agent, Eastern Province, Batti-caloa" of the words "Food Production Field Assistants (Temporary)".

11. The Schedule to the Public Service Provident Fund Ordinance, No. 18 of 1942, is hereby amended with effect from September 14, 1945, in item 8 (as amended with energy and in *Gazette* No. 9,416 of June 8, 1945) by the addition in column II immediately after "Assistant Preventive Officers Temporary)", of the following :---

"Deputy Chairman, Colombo Port Commission".

12. The Schedule to the Public Service Provident Fund Ordinance, No. 18 of 1942, as amended by this Order, is hereby further amended with effect from October 1, 1945, by the addition in the respective columns immediately after item 62 of the following new item :

or the rone mang ment
"63-Every Government
Department specified
Departimonite spectrum
in any other item of
brook and a set of the
this Schedule and
every other Govern-
ment Department
(whether permanent
or temporary)

temporary Food Every Production Officer, Irrigation Field Assistant and Manager, State Farm (other than a temporary Food Production Officer, Irrigation Field Assistant or Manager, State Farm whose Post is specified in any other item of this Schedule) employed on a monthly rate of pay ". Assistant or Manager,

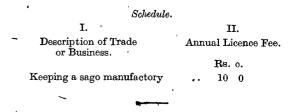
L. D.-B. 80/31/L. G. D.-BA. 162.

# THE MUNICIPAL COUNCILS ORDINANCE.

IT is hereby notified that, with effect from the date on which this notification is published in the *Gazette*, the Municipal Council of Kandy has, under section 265 of the Municipal Councils Ordinance (Chapter 193) and with the sanction of the Governor given by virtue of the powers vested in him by that section, determined that a fee at the rate set out in the Schedule hereto shall be charged for a licence for the use of any place in the town of Kandy for the trade or business described in that Schedule.

S. W. R. D. BANDARANAIKE, Minister for Local Administration.

Colombo, March 26, 1946.



L. D.-B. 70/44/M. L. A.-AD. 394

THE HOUSING AND TOWN IMPROVEMENT ORDINANCE (CHAPTER 199).

THE following resolution passed by the State Council at a meeting held on March 1, 1946, is published for general information :-

This Council resolves under the provisions of section 3 ( $\delta$ ) of the Housing and Town Improvement Ordinance (Chapter 199), that on and after the first day of March, 1946, the aforesaid Ordinance shall be in force within each of the areas described in the Schedule hereto.

#### Schedule.

1. All that area of land situated in the villages of Tekiluttu (F. V. P. 16), Kavaddikkuda (F. V. P. 17), Chinanvadi (F. V. P. 18), Nedunkuda (F. V. P. 19), Tirukkaikuda (F. V. P. 20), Nachchikuda (F. V. P. 21), Veppankuda (F. V. P. 22), Karimalaiuttu (F. V. P. 23), Makkiluttu (F. V. P. 24), Vellaimanal (F. V. P. 25) and Niroddumunai (F. V. P. 26) in Tampalakamam pattu. Trincomalee District Faster Tampalakamam pattu, Trinconden District, Eastern Province (inclusive of lot 39 in F. V. P. 16, lot 77 in F. V. P. 21, lot 30 in F. V. P. 22, lot 9 in F. V. P. 23 and lots 51 and 58 in F. V. P. 26), and bounded as follows:—

North by the village limit of Andankulam.

- East by the village limit of Palaiyuttu (F. V. P. 15), Cod
   <sup>/</sup> Bay, China Bay, Malay Cove, French Pass, Snug Cove, Clappenberg Bay, Dead Man's Cove, Periya-malaikuda and Talaiaddikuda.
- South by Erikillamundelkuda, Kokativukuda and Tamblegam Bay.
- West by Tamblegam Bay, village limit of Tamblegam and lot 1 in Final Topo Plan 5.

2. All that area of land situated in the villages of Sinnakiniya, Alankerni, Kandalkadu, Tampalakamam patu, Tin Upparu and Periyakinniya in Tampalakamam patu, Trin-comalee District, Eastern Province, and bounded as follows :

North by the Tamblegam Bay.

East by Koddiyar Bay and Mahaweli Ganga.

South by lot 15 in Final Topo Plan 6.

West by the village limits of Tamblegam, Kakkaimunai, Munaichchenai and Kernu Aru.

> S. W. R. D. BANDARANAIKE. Minister for Local Administration.

Colombo, March 14, 1946.

#### L. D.-B. 17/46/L. G. D.-BA. 672.

### THE VEHICLES ORDINANCE.

IT is hereby notified that the Governor has, by virtue of the powers vested in him by section 5 (1) of the Vehicles Ordinance (Chapter 155), directed that, with effect from the date on which this Notification is published in the Gazette, the stamp to be affixed to the counterfoil of a licence issued for the year 1946 or any subsequent year in respect of a hand-cart used for hire or reward within the administrative limits of the Municipal Council of Kandy shall be of the value of five rupees.

> S. W. R. D. BADNARANAIKE, Minister for Local Administration.

#### Colombo, March 26, 1946.

L. D.-B. 31/46.

M. L. A.-T. 43.

THE TOWN COUNCILS ORDINANCE, No. 3 of 1946. ORDER made by the Governor under sections 5 and 6 of the Town Councils Ordinance, No. 3 of 1946.

By His Excellency's command.

S. W. R. D. BANDARANAIKE,

Minister for Local Administration.

# Colombo, March 23, 1946.

Order.

The Kochchikade Town Council shall consist of three members, and accordingly the town for which the aforesaid Town Council is to be constituted under the Town Councils Ordinance, No. 3 of 1946, is hereby divided into the three electoral divisions defined in the Schedule hereto.

#### SCHEDULE.

# Electoral Divisions of the Town of Kochchikade.

Electoral Division No. 1-Pallansena North.

North : By a line drawn from the western extremity of the northern limit of the Town Council area eastwards, northwards, north-eastwards and south-eastwards along the said limit to the eastern limit of the Town Council area.

East: By a line drawn from the last-mentioned point south-eastwards and southwards along the eastern limit of the Town Council area to the centre of the bridge on the Negombo-Chilaw main road over the Toppu Ela, thence by a line drawn south-westwards along the centre of the said road to the centre of the junction with the Pallansena-Kochchikade minor road,

South: By a line drawn from the last-mentioned point westwards along the centre of the said minor road till it meets the western limit of the Town Council area, thence by a line drawn northwards and westwards along the said limit till it meets the eastern boundary of the road leading to the Church.

West: By a line drawn from the last-mentioned point northwards along the western limit of the Town Council area to the starting point of the northern limit of the division.

#### Electoral Division No. 2-Muhandiram Pittaniya

North : By a line drawn from the western limit of the Town Council area at the centre of the Pallansena-Kochchikade minor road eastwards along the centre of the said road to the centre of the junction with the Negombo-Chilaw main road.

East : By a line drawn from the last-mentioned point south-westwards along the centre of the Negombo-Chilaw main road till it meets the southern limit of the Town Council area.

South: By a line drawn from the last-mentioned point westwards along the southern limit of the Town Council area to the western limit of the Town Council area.

West: By a line drawn from the last-mentioned point north-westwards along the western limit of the Town Council area to the starting point of the northern limit of the division.

#### Electoral Division No. 3.-Kochchikade East.

North : By a line drawn from the southern extremity of the eastern limit of electoral division No. 1 north-eastwards along the said limit till it meets the eastern limit of the Town Council area.

East : By a line drawn from the last-mentioned point south-eastwards along the eastern limit of the Town Council area to the southern limit of the Town Council area.

South: By a line drawn from the last-mentioned point south-westwards and westwards along the southern limit of the Town Council area to the centre of the Negombo-Chilaw main road.

West: By a line drawn north-eastwards along the centre of the Negombo-Chilaw main road to the starting point of the northern limit of the division.

#### L. D.—B. 45/46.

THE TOWN COUNCILS ORDINANCE, NO. 3 OF 1946. ORDER made by the Governor under sections 5 and 6 of the Town Councils Ordinance, No. 3 of 1946.

### By His Excellency's command,

S. W. R. D. BANDARANAIKE

M. L. A.-T. 48.

Minister for Local Administration.

#### Colombo, March 23, 1946.

Order.

The Mullaittivu Town Council shall consist of four members and accordingly the town for which the aforesaid Town Council is to be constituted under the Town Councils Ordinance, No. 3 of 1946, is hereby divided into the four electoral divisions defined in the Schedule hereto.

#### SCHEDULE.

## Electoral Divisions of the Town of Mullaittivu.

Electoral Division No. 1-Temple.

North : By a line drawn from the western limit of the Town Council area at the southern boundary of Kulentaikudditaraivali eastwards to the entre of Vadduvakallu road, thence by a line drawn south-eastwards and eastwards along the centre line of the said road to the centre of the junction with the main road.

East: By a line drawn from the last-mentioned point south-westwards along the centre of the main road to the centre of the junction with the Rawulkulan road, thence by a line drawn south-eastwards and southwards along the centre line of the said road to the southern limit of the Town Council area.

South: By a line drawn from the last-mentioned point westwards along the southern limit of the Town Council area to its western extremity.

West: By a line drawn from the last-mentioned point north-westwards and northwards along the western limit of the Town Council area to the starting point of the northern limit of the division.

#### Electoral Division No. 2-Bazaar.

North: By a line drawn from the eastern extremity of the northern limit of electoral division No. 1 eastwards along the centre of the main road to its extremity, thence by a line drawn eastwards passing the Customs to the eastern limit of the Town Council area.

East: By a line drawn south-eastwards along the eastern limit of the Town Council area to its southern extremity.

South: By a line drawn from the last-mentioned point south-westwards along the southern limit of the Town Council area to the eastern limit of electoral division No. 1.

West: By a line drawn from the last-mentioned point north-westwards and north-eastwards along the eastern limit of electoral division No. 1 to the starting point of the northern limit of the division.

#### · Electoral Division No. 3-Customs.

North: By a line drawn from the eastern extremity of the northern limit of electoral division No. 1 north-eastwards along the centre of the Lighthouse road to its extremity, thence by a line drawn eastwards passing the lighthouse to the eastern limit of the Town Council area.

East: By a line drawn from the last-mentioned point south-eastwards along the eastern limit of the Town Council area to the northern limit of electoral division No. 2. South: By a line drawn from the last-mentioned point westwards along the northern limit of electoral division No. 2

to the centre of the Alady junction.

West: By a line drawn from the last-mentioned point north-westwards and westwards along the northern limit of electoral division No. 2 to the starting point of the northern limit of the division.

#### Electoral Division No. 4-Church.

North: By a line drawn from the western extremity of the northern limit of the Town Council area north-eastwards along the said limit so its eastern extremity.

East : By a line drawn from the last-mentioned point southeastwards along the eastern limit of the Town Council area to the northern limit of electoral division No. 3. South: By a line drawn from the last-mentioned point south-westwards along the northern limit of electoral division

No. 3 to the northern limit of electoral division No. 1, thence by a line drawn westwards along the said limit as far as the point where the said limit takes a northerly direction.

West: By a line drawn from the last-mentioned point north-westwards along the northern limit of electoral division No. 1 to the western limit of the Town Council area, thence by a line drawn north-westwards along the said limit to the starting point of the northern limit of the division.

#### L. D.-B. 29/46.

M. L. A.-T. 40.

THE TOWN COUNCILS ORDINANCE, No. 3 OF 1946. ORDER made by the Governor under sections 5 and 6 of the Town Councils Ordinance, No. 3 of 1946.

#### By His Excellency's command,

S. W. R. D. BANDARANAIKE,

# Minister for Local Administration.

#### Colombo, March 23, 1946.

Order.

The Kattankudy Town Council shall consist of seven members, and accordingly the town for which the aforesaid Town Council is to be constituted under the Town Councils Ordinance, No. 3 of 1946, is hereby divided into the seven electoral divisions defined in the Schedule hereto.

#### SCHEDULE.

# Electoral Divisions of the Town of Kattankudy,

#### Electoral Division No. 1-Market.

North: By a line drawn from the western extremity of the northern limit of the Town Council area eastwards, northwards and north-eastwards along the said limit to its eastern extremity.

East: By a line drawn from the last mentioned point south-eastwards along the eastern limit of the Town Council area to a point in prolongation of the southern boundary of Saceab Mowlanawalawu promises. South: By a line drawn from the last mentioned point

South : By a line drawn from the last mentioned point westwards to the southern boundary of Saccab Mowlanawalawu premises, thence by a line drawn westwards along the southern boundary of the said premises to the northern boundary of Bawatupumi elaimed by the Trustees of the Meerapalli Mesque, thence by a line drawn westwards along the northern boundary of the said premises to the centre of the Batticaloa-Kalmunai Public Works Department road, thence by a line drawn southeastwards along the centre of the said road to the centre of the junction of the minor road about 1 chain south of  $2\frac{1}{2}$  Mile Stone, thence by a line drawn westwards along the centre of the said minor road and sandy lane near the boutique belonging to A. J. H. Mohammadu Ismail to the centre of the oulvert No. 3/7 on the old Kattankudy Public Works Department road, thence by a line drawn westwards along the centre of the said culvert and Odaikarai lane to the Western limit of the Town Council area.

West: By a line drawn from the last mentioned point north-westwards along the western limit of the Town Council area to the starting point of the northern limit of the division.

# Electoral Division No. 2-Mawlana Kaburadi.

North: By a line drawn from a point on the centre of the Old Kattankudy Public Works Department road near the eastern side of the culvert No. 3/7 eastwards, north-westwards and again eastwards along the southern limit of electoral division No. 1 to the eastern limit of the Town Council area.

East: By a line drawn from the last mentioned point south-eastwards along the eastern limit of the Town Council area to a point in prolongation of the southern boundary of the premises claimed by Mohammedu Thamby Adambawa and Meera Saibo Asanar.

South: By a line drawn from the last mentioned point westwards along the southern boundaries of the premises claimed by Mohammedu Thamby Adambawa, Meera Saibo Asanar and M. C. Abdul Cador to the centre of the Batticaloa-Kalmunai Public Works Department road, thence by a line drawn north-westwards along the centre of the said road to the centre of the junction with the Methaipalli minor road, thence by a line drawn westwards along the centre of the said minor road to the centre of the junction with the Old Kattankudy Public Works Department road.

West: By a line drawn from the last mentioned point northwards along the centre of the Old Kattankudy Public Works Department road to the starting point of the northern limit of the division.

#### Electoral Division No. 3-Mohideen Pallivasal.

North: By a line drawn from the western extremity of the southern limit of electoral division No. 2 eastwards along the said limit to the eastern limit of the Town Council area.

East: By a line drawn from the last mentioned point south-eastwards along the eastern limit of the Town Council area to the centre of the causoway on the Kattankudy Puthu road.

South: By a line drawn from the last mentioned point westwards along the centre of the causeway and Kattankudy Puthu road and crossing the Batticaloa-Kalmunai Public Works Department road and along the centre of the Government Girls' School road to the centre of the junction with the Old Kattanhudy Public Works Department road.

Old Kattankudy Public Works Department road. West: By a line drawn from the last mentioned point north-westwards along the centre of the Old Kattankudy Public Works Department road to the starting point of the northern limit of the division.

#### Electoral Division No. 4.-Madarissa.

North: By a line drawn from the western extremity of the southern limit of electoral division No. 3 eastwards along the said limit to the eastern limit of the Town Council area.

East: By a line drawn from the last mentioned point south-eastwards along the eastern limit of the Town Council area to a point in prolongation of the centre line of the lane north of Mavadivalawu claimed by S. M. Sahul Hameed. South: By a line drawn from the last mentioned point

South: By a line drawn from the last mentioned point westwards to the centre of the Sandy lane north of Mavadiwalawu claimed by S. M. Sahul Hameed, thence by a line drawn westwards along the centre of the said lane and crossing the Batticaloa-Kalmunai Public Works 'Department road, and along the centre of the Minor road to the centre of the junction with the Sandy lane near the office of M. Adam Lebbe, Village Headman of division No. 4, thence by a line drawn south-westwards along the centre of the said Sandy lane to the centre of the junction with the Sandy lane near the market, thence by a line drawn westwards along the centre of the said lane to the centre of the junction with the Old Kattankudy Public Works Department road. West: By a line drawn from the last mentioned point

West: By a line drawn from the last mentioned point north-westwards along the centre of the Old Kattankudy Public Works Department road to the starting point of the northern limit of the division.

#### Electoral Division No. 5-Meera Pallivasal.

North: By a line drawn from the western extremity of the southern limit of electoral division No. 4 eastwards and northeastwards and again eastwards along the said limit to the centre of the junction of the Minor road with the Sandy lane east of the coconut garden claimed by M. I. M. Mohideen.

the coconut garden claimed by M. I. M. Mohideen. East: By a lino drawn from the last mentioned point southwards along the centre of the Sandy lane cast of the coconut garden claimed by M. I. Mohideen to the southern limit of the Town Council area.

South: By a line drawn from the last-mentioned point westwards along the southern limit of the Town Council area to the centre of the Old Kattankudy Public Works Department road.

West: By a line drawn from the last mentioned point northwards along the centre of the Old Kattankudy Public Works Department road to the starting point of the northern limit of the division.

#### Electoral Division No. 6-Thaikka Pallivasal.

North : By a line drawn from the eastern extremity of the northern limit of electoral division No. 5 eastwards along the southern limit of electoral division No. 4 to the eastern limit of the Town Council area.

East: By a line drawn from the last mentioned point south-eastwards along the eastern limit of the Town Council area to its southern extremity. South: By a line drawn from the last-mentioned point

South: By a line drawn from the last-mentioned point south-westwards, southwards and westwards along the southern limit of the Town Council area to the eastern limit of electoral division No. 5. West: By a line drawn from the last mentioned point

West: By a line drawn from the last mentioned point northwards along the eastern limit of electoral division No. 5 to the starting point of the northern limit of the division.

#### Electoral Division No. 7.—Athangharai.

North : By a line drawn from the western extremity of the southern limit of electoral division No. 1 eastwards along the said limit to the western limit of electoral division No. 2.

East : By a line drawn from the last mentioned point southeastwards along the western limits of electoral divisions Nos. 2, 3, 4, and 5 to the southern limit of the Town Council area.

South: By a line drawn from the last-mentioned point westwards along the southern limit of the Town Council area to its western extremity. West: By a line drawn from the last mentioned point

West: By a line drawn from the last mentioned point north-westwards along the western limit of the Town Council area to the starting point of the northern limit of the division.

L. D.-B. 25/46.

M. L. A.-T. 34.

THE TOWN COUNCILS ORDINANCE, No. 3 of 1946. ORDER made by the Governor under sections 5 and 6 of the Town Councils Ordinance, No. 3 of 1946.

By His Excellency's command,

S. W. R. D. BANDARANAIKE,

Minister for Local Administration. Colombo, March 23, 1946.

#### Order.

The Erayur Town Council shall consist of five members, and accordingly the town for which the aforesaid Town Council is to be constituted under the Town Councils Ordinance, No. 3 of .1946, is hereby divided into the five electoral divisions defined in the Schedule hereto.

#### SCHEDULE.

# Electoral Divisions of the Town of Eravur.

Electoral Division No. 1-Navatkerni.

North: By a line drawn from the western extremity of the northern limit of the Town Council area north-eastwards and south-eastwards along the said limit to the centre of the New Market road.

East: By a line drawn from the last-mentioned point southwards along the centre of the New Market road to the centre of the junction with the Trincomalee-Batticaloa Public Works Department road, thence by a line drawn westwards along the centre of the said road to the centre of the junction with the Village Tribunal Court road, thence by a line drawn southwards along the centre of the said road to the point where it takes an easterly direction, thence by a line drawn southwards crossing the said road to the centre of the well  $1\frac{1}{2}$  chains south of Veera Patira Pillayar temple, thence by a line drawn southwards to the southern limit of the Town Council area.

Council area. South: By a line drawn from the last-mentioned point westwards along the southern limit of the Town Council area to its western extremity.

-West: By a line drawn from the last-mentioned point northwards, westwards and north-eastwards along the western limit of the Town Council area to the starting point of the northern limit of the division.

#### Electoral Division No. 2-New Market.

North: By a line drawn from the eastern extremity of the northern limit of electoral division No. 1 south-eastwards along the northern limit of the Town Council area to the centre of the Punnaikudah road.

East: By a line drawn from the last-mentioned point southwards along the centre of the said road, south-eastwards along the centre of the Old Market-Kaatu Mosque lane and southwards along the centre of the old Market lane to the centre of the said Trincomalee-Batticaloa road, thence by a line drawn westwards along the centre of the said road to the centre of the culvert No. 9/3 over the Arapattai, thence by a line drawn south-westwards and southwards along the centre of the said Arapattai and crossing the Village Tribunal Court road to the southern limit of the Town Council area.

South: By a line drawn from the last-mentioned point westwards along the southern limit of the Town Council area to the eastern limit of electoral division No. 1.

West: By a line drawn from the last-mentioned point northwards, eastwards and again northwards along the eastern limit of electoral division No. 1 to the starting point of the northern limit of the division.

#### Electoral Division No. 3-Old Market.

North: By a line drawn from the eastern extremity of the northern limit of electoral division No. 2 south-eastwards along the northern limit of the Town Council area to the centre of the Kastu Mosque road.

East: By a line drawn from the last-mentioned point south-westwards along the centre of the Kaatu Mosque road and the Government Girl's School lane crossing the said Trincomalee-Batticaloa road and along the centre of the Osta Olungai to the centre of the junction with the said Court road, thence by a line drawn westwards along the centre of the said road to the centre of the junction with the Urutampillai lane, thence by a line drawn southwards along the centre of the said lane to the southern limit of the Town Council area.

South: By a line drawn from the last-mentioned point north-westwards along the southern limit of the Town Council area to the eastern limit of electoral division No. 2.

West: By a line drawn from the last-mentioned point northwards **nor**th-eastwards and again northwards along the eastern limit of electoral division No. 2 to the starting point of the northern limit of the division.

#### Electoral Division No. 4-Mosques.

North: By a line drawn from the eastern extremity of the northern limit of electoral division No. 3 south-eastwards along the northern limit of the Town Council area to its eastern extremity.

East: By a line drawn from the last-mentioned point south-westwards along the castern limit of the Town Council area to the centre of the said Trincomalee-Batticaloa road.

South: By a line drawn from the last-mentioned point north-westwards along the centre of the said Trincomalee-Batticaloa road to the centre of the junction with the Government Girl's School lane.

West: By a line drawn from the last-mentioned point northeastwards along the centre of the Government Girl's School lane and the Kaatu Mosque road to the starting point of the northern limit of the division.

#### Electoral Division No. 5-Lagoon.

North: By a line drawn from the western extremity of the southern limit of electoral division No. 4 south-eastwards along the said limit to the eastern limit of the Town Council area. East: By a line drawn from the last-mentioned point

East: By a line drawn from the last-mentioned point south-westwards along the eastern limit of the Town Council area to its southern extremity.

South: By a line drawn from the last-mentioned point westwards and north-westwards along the southern limit of the Town Council area to the eastern limit of electoral division No. 3.

West: By a line drawn from the last-mentioned point northwards, eastwards and north-eastwards along the eastern limit of electoral division No. 3 to the starting point of the northern limit of the division.

### L. D.-B. 23/46. M. L. A.-T. 32.

THE TOWN COUNCILS ORDINANCE, No. 3 OF 1946.

ORDER made by the Governor under sections 5 and 6 of the Town Councils Ordinance, No. 3 of 1946.

# By His Excellency's command,

S. W. R. D. BANDARANAIKE,

Minister for Local Administration.

# Colombo, March 23, 1946.

The Alutgama Town Council shall consist of five members, and accordingly the town for which the aforesaid Town Council is to be constituted under the Town Councils Ordinance, No. 3 of 1946, is hereby divided into the five electoral divisions defined in the Schedule hereto.

Order.

SCHEDULE.

# Electoral Divisions of the Town of Alutgama.

# Electoral Division No. 1-Seenawatta West.

North: By a line drawn from the western extremity of the northern limit of the Town Council area eastwards along the said limit till it meets the eastern boundary of Pamburagahaliyaddewatta claimed by A. H. Haniffa and others.

gahalyaddewatta claimed by A. H. Hanna and others. 'East: By a line drawn from the last-mentioned point south-eastwards along the eastern boundaries of Pamburagahaliyaddewatta claimed by A. H. Haniffa and others, Kodagodayawatta claimed by B. L. Ismail Lebbe and others, Desikadapitiyewatta claimed by B. L. Ismail Lebbe and others, Lebbegewatta claimed by S. L. M. Abdul Azcez and others, Lebbegewatta claimed by A. L. Yakubulebbe and lot A in Partition Plan No. 3177 in Case No. 20498 D. C. Kalutara to the centre of the Cemetery road, thence by a line drawn westwards along the centre of the said road to the centre of the junction with the centre road, thence by a line drawn southwards along the centre of the said road to the centre of the junction with the Goods Shed road, thence by a line drawn westwards along the centre of the said road to a point in prolongation of the eastern boundary of Badugodayawatta claimed by W. Nininona Silva, thence by a line drawn southwards crossing the said road and along the eastern boundaries of Badugodayawatta claimed by W. Nininona Silva, Telgewatta claimed by K. T. de Silva and others, northern and eastern boundaries alternately of Thembiligahawatta claimed by T. Odiris Silva and others and of Wellagewatta claimed by D. Pedruck Silva as far as the south-eastern corner of the latter premises. South : By a line drawn from the last-mentioned point

South: By a line drawn from the last-mentioned point westwards along the southern boundary of Wellagewatta claimed by D. Pedrick Silva, southwards along the eastern boundary of Pelawatta claimed by M. Wilohami and others, southwards and westwards along the eastern and southern boundaries of Delgahawatta claimed by K. P. S. Goonawardena and westwards along the southern boundary of Pelapokunawatta claimed by T. V. Fernando till it meets the eastern boundary of the railway land.

West: By a line drawn from the last-mentioned point northwards along the eastern boundary of the railway land and crossing the New Road to the western limit of the Town Council area, thence by a line drawn north-westwards along the said limit to the starting point of the northern limit of the division.

#### Electoral Division No. 2-Seenawatta East.

North: By a line drawn from the eastern extremity of the northern limit of electoral division No. 1 north-eastwards, eastwards and south-eastwards along the northern limit of the Town Council area to its eastern extremity.

East: By a line drawn from the last-mentioned point south-eastwards along the eastern limit of the Town Council area as far as a point in prolongation of the northern boundary of Palliyawatta olaimed by the Roman Catholic Archbishop of Colombo.

South: By a line drawn from the last-mentioned point westwards across the Bentota Ganga to the north-eastern corner of Palliyawatta claimed by the Roman Catholic Archbishop of Colombo, thence by a line drawn westwards along the northern boundary of the said premises to the centre of the juntion of the Goods Shed road and Welipenna, road, thence by a line drawn westwards along the centre of the Goods Shed road to the centre of the junction with the centre road.

West: By a line drawn from the last-mentioned point northwards, castwards and north-westwards along the eastern limit of electoral division No. 1 to the starting point of the northern limit of the division.

#### Electoral Division No. 3-Alutgama East.

North: By a line drawn from a point at the centre of the Good Shed road in prolongation of the eastern boundary of Badugodayawatta claimed by W. Ninunoną Silva eastwards along the centre of the said road to the southern limit of electoral division No. 2, thence by a line drawn eastwards along the said limit to the eastern limit of the Town Council area.

East and South: By a line drawn from the last-mentioned point south-westwards along the eastern and southern limits of the Town Council area to a point in prolongation of the eastern boundary of the railway land (lot X 557 in P. P. 9276).

West: By a line drawn from the last-mentioned point northwards across the Bentota Ganga to the eastern boundary of the railway land (lot X 557 in P. P. 9276), thence by a line drawn along the eastern boundary of the railway land to the southern limit of electorial division No. 1, thence by a line drawn eastwards and northwards along the southern and eastern limits of electorial division No. 1 to the starting point of the northern limit of the division.

#### Electoral Division No. 4-Bazaar.

North: By a line drawn from a point on the western limit of the Town Council area at the centre of the Colombo-Galle road eastwards along the said limit to the western limit of electoral division No. 1.

East: By a line drawn from the last-mentioned point southwards along the western limits of electoral divisions Nos. I and 3 to the southern limit of the Town Council area. South: By a line drawn from the last-mentioned point westwards along the southern limit of the Town Council area to the centre of the bridge on the Colombo-Galle road over the Bentota Ganga.

over the Bentota Ganga. West: By a line drawn from the last-mentioned point north-eastwards along the centre of the Colombo-Galle road and the railway line to the centre of the Railway Level Crossing across the Welipenna road, thence by a line drawn north-westwards along the centre of the said road and the Colombo-Galle road to the starting point of the northern limit of the division.

#### Electoral Division No. 5-Alutgama West.

North: By a line drawn from a point at the centre of the Bentota Ganga where it meets the village limit between Ganegama and Alutgama West eastwards along the western limit of the Town Council area to the western limit of electoral division No. 4.

East: By a line drawn from the last-mentioned point south-eastwards and south-westwards along the western limit of electoral division No. 4 as far as the centre of the Bailway Level Crossing across the Colombo-Calle road.

Railway Level Crossing across the Colombo-Galle road. South: By a line drawn from the last-mentioned point south-westwards along the wostern limit of electoral division No. 4 to the centre of the bridge on the Colombo-Galle road over the Bentota Ganga.

over the Bentota Ganga. West: By a line drawn from the last-mentioned point north-westwards along the western limit of the Town Council area to the starting point of the northern limit of the division.

L. D.--B. 24/46. M. L. A.-T. 33.

THE TOWN COUNCILS ORDINANCE, No. 3 OF 1946. ORDER made by the Governor under sections 5 and 6 of the Town Councils Ordinance, No. 3 of 1946.

# By His Excellency's command,

S. W. R. D. BANDARANAIKE,

Minister for Local Administration. Colombo, March 23, 1946.

#### Order:

The Dondra Town Council shall consist of seven members, and accordingly the town for which the aforesaid Town Council is to be constituted under the Town Councils Ordinance; No. 3 of, 1946, is hereby divided into the seven electoral divisions defined in the Schedule hereto.

#### SCHEDULE.

# Electoral Divisions of the Town of Dondra.

# Electoral Division No. 1-Nugégoda, Galgane.

North: By a line drawn from the western extremity of the northern limit of the Town Council area eastwards and southeastwards along the said limit to the eastern boundary of the road leading to Talpawila.

East: By a line drawn from the last-mentioned point southeastwards along the northern limit of the Town Council area to the centre of the Matara Tangalla main road.

South: By a line drawn from the last-mentioned point south-westwards and westwards along the centre of the Matara-Tangalla main road to the point where the said road takes a north-westerly direction.

West : By a line drawn from the last-mentioned point northwestwards along the centre of the Matara-Tangalla main road to the western limit of the Town Council area, thence by a line drawn north-eastwards, south-eastwards and north-westwards along the said limit to the starting point of the northern limit of the division. •

#### Electoral Division No. 2-Kandapahala.

North: By a line drawn from the centre of the junction of the Matara-Tangalla main road and the road leading to Angahawatta eastwards along the southern limit of electoral division No. 1 to its eastern extremity, thence by a line drawn northwards to the northern limit of the Town Council area, thence by a line drawn north-eastwards along the said limit to its eastern extremity.

East: By a line drawn from the last-mentioned point southwards and south-westwards along the eastern limit of the Town Council area to the centre of the Karadeliya foot-bridge at the confluence of the Pallewela Ela and the sea.

South: By a line drawn from the last-mentioned point westwards along the centre of the Karadeliya foot-bridge and the footpath to the centre of the Wijetunga Lane, thence by a

line drawn westwards along the centre of the said lane and the Kiralawella Road to the centre of the junction with the Lighthouse road. West: By a line drawn from the last-mentioned point

West: By a line drawn from the last-mentioned point northwards along the centre of the Lighthouse road to the centre of the junction with the Matara-Tangalla Main road, thence by a line drawn north-eastwards along the centre of the said road to the starting point of the northern limit of the division.

#### Electoral Division No. 3-Kiralawella, Hummane.

North: By a line drawn from the western extremity of the southern limit of electoral division No. 2 eastwards along the said limit to the eastern limit of the Town Council area.

East: By a line drawn from the last mentioned point southwestwards and south-eastwards along the eastern limit of the Town Council area to a distance of 23 chains.

South : By a line drawn from the last-mentioned point south-westwards along the eastern limit of the Town Council area to a distance of  $9\frac{1}{2}$  chains, thence by a line drawn westwards till it meets a point at the centre of the Kaisawella footpath  $7\frac{1}{7}$ chains measured south-eastwards along the centre of the said footpath from its northern extremity, thence by a line drawn north-westwards along the centre of the said footpath to the centre of the Kaisawella Lane, thence by a line drawn westwards and northwards along the centre of the said lane to the centre of the junction with the Hummane road, thence by a line drawn westwards along the centre of the said road to the centre of the junction with the Lighthouse road.

West: By a line drawn from the last-mentioned point northwards along the centre of the Lighthouse road to the starting point of the northern limit of the division.

#### Electoral Division No. 4—Madånwella, Maharamba, Kaisawella, Ampitiya.

North: By a line drawn from the western extremity of the southern limit of electoral division No. 3 to the eastern limit of the Town Council area.

East: By a line drawn from the last-mentioned point southeastwards and south-westwards along the eastern limit of the Town Council area to its southern extremity.

Town Council area to its southern extremity. South: By a line drawn from the last-mentioned point westwards along the southern limit of the Town Council area to a point in prolongation of the centre line of the Sinhasana road.

West: By a line drawn from the last-mentioned point north-eastwards to the centre of the Sinhasana road, thence by a line drawn north-eastwards along the centre of the Sinhasana road and Ampitiya road and northwards along the centre of the Lighthouse road to the starting point of the northern limit of the division.

#### Electoral Division No. 5—Medaweediya, Sinhasanaweediya otherwise known as Paranakadeweediya.

North: By a line drawn from the centre of the junction of the Matara Tangalla Main road and Sri Vishnu Maha Devala road eastwards along the centre of the said Main road to the western limit of electoral division No. 2.

East: By a line drawn from the last-mentioned point southwards along the western limits of electoral divisions Nos. 2, 3 and 4 as far as the centre of the junction of the Lighthouse road and Ampitiya road.

South: By a line drawn from the last-mentioned point south-westwards along the centre of the Ampitya road to the centre of the junction with the Sinhasana road.

West: By a line drawn from the last-mentioned point northwards along the centre of the Sinhasana road, Devale Approach road and Sri Vishnu Maha Devale road to the starting point of the northern limit of the division.

# Electoral Division No. 6-Polhengoda, Nugegoda.

North: By a line drawn from the centre of the eastern end of the bridge on the Matara-Tangalla main road over the Dondra Lagoon south-eastwards along the western and southern limits of electoral division No. 1 to the western limit of electoral division No. 5. East: By a line drawn from the last-mentioned point

East: By a line 'drawn from the last-mentioned point southwards along the western limit of electoral division No. 5 as far as the centre of the junction of the Sinhasana road and the Welegoda road.

South: By a line drawn from the last-mentioned point westwards along the centre of the Welegoda road to the centre of the footpath at the western extremity of the said road, thence by a line drawn westwards along the centre of the said footpath to the western limit of the Town Council area.

West: By a line drawn from the last-mentioned point north-westwards along the western limit of the Town Council area to the starting point of the northern limit of the division.

#### Electoral Division No. 7-Welegoda, Panansilla.

North: By a line drawn from the western extremity of the southern limit of electoral division No. 6 eastwards along the said'limit to the western limit of electoral division No. 5.

1

)

East: By a line drawn from the last-mentioned point southwards and south-westwards along the western limits of electoral divisions Nos. 5 and 4 to the southern limit of the Town Council area.

South: By a line drawn from the last-mentioned point westwards along the southern limit of the Town Council area to its western extremity.

West: By a line drawn from the last-mentioned point north-eastwards and northwards along the western limit of the Town Council, area to the starting point of the northern limit of the division.

#### L. D.-B. 26/46.

# M. L. A.-T. 36.

THE TOWN COUNCILS ORDINANCE, No. 3 OF 1946.

ORDER made by the Governor under sections 5 and 6 of the Town Councils Ordinance, No. 3 of 1946.

#### By His Excellency's command,

S. W. R. D. BANDARANAIKE, Minister for Local Administration.

#### Colombo, March 23, 1946.

#### Order.

The Hikkaduwa-Dodanduwa Town Council shall consist of six members, and accordingly the town for which the aforesaid Town Council is to be constituted under the Town Councils Ordinance, No. 3 of 1946, is hereby divided into the six electoral divisions defined in the Schedule hereto.

#### SCHEDULE.

# Electoral Divisions of the Town of Hikkaduwa-Dodanduwa.

Electoral Division No. 1-Wellawatta.

North: By a line drawn from the western extremity of the northern limit of the Town Council area north-eastwards along the northern limit of the said area to its eastern extremity. East: By'a line drawn from the last-mentioned point

East: By a line drawn from the last-mentioned point south-eastwards and south-westwards along the eastern limit of the Town Council area as far as the southern boundary of the Egodagoda-Wellawatta road.

South: By a line drawn from the last-mentioned point north-westwards, south-westwards and southwards along the eastern limit of the Town Council area to the centre of the Hikkaduwa-Baddegama road, thence by a line drawn westwards along the centre of the said road to the centre of its junction with Kurunduwatta road.

West: By a line drawn from the last-mentioned point northwestwards along the centre of the Kurunduwatta road to the centre of its junction with the Colombo-Galle road, thence by a line drawn north-westwards along the centre of the Colombo-Galle road as far as the centre of culvert No. 61/2, thence by a line drawn westwards at right angles to he centre line of the said road to the western limit of the Town Council area, thence by a line drawn northwards along the said limit to the starting point of the northern limit of the division.

#### Electoral Division No. 2-Hikkaduwa.

North: By a line drawn from a point on the western limit of the Town Council area where it meets a line drawn westwards from the centre of culvert No. 61/2 on Colombo-Galle road at right angles to the centre line of the said road eastwards and south-eastwards along the western and southern limits of electoral division No. 1 till it meets the eastern limit of the Town Council area.

East: By a line drawn from the last-mentioned point southwards along the eastern limit of the Town Council area to its southern extremity.

South: By a line drawn from the last-mentioned point south-westwards and north-westwards along the southern -limit of the Town Council area to its western extremity.

West: By aline drawn from the last-mentioned point northeastwards and northwards along the western limit of the Town Council area to the starting point of the northern limit of the division.

#### Electoral Division No. 3-Kumarakanda.

North: By a line drawn from the western extremity of the northern limit of the Town Council area eastwards along the said limit to its eastern extremity.

said limit to its eastern extremity. East: By a line drawn from the last-mentioned point southwards along the eastern limit of the Town Council area till it meets the centre of the Agathuduwa load, thence by a line drawn south-westwards along the centre of the said road to the centre of the junction with the Walamulla road, thence by aline drawn northwards, north-westwards, south-westwards and southwards along the centre of the said road to the centre of the junction with the Gangaramaya footpath.

South: By a line drawn from the last-mentioned point westwards along the centre of the Gangaramaya footpath crossing the railway line and the Colombo-Galle main road to the western limit of the Town Council area.

West: By a line drawn from the last-mentioned point northwestwards and north-eastwards along the western limit of the Town Council area to the starting point of the northern limit of the division.

#### Electoral Division No. 4-Modera Patuwata

North: By a line drawn from a point on the eastern limit of electoral division No. 3 at the centre of the Walamulla road at its bend south-east of Kurunduwatta claimed by D. M. G. Sehamy and others north-eastwards, south-eastwards, southwards and again north-eastwards along the said limit to the eastern limit of the Town Council area. East: By a line drawn from the last-mentioned point

East: By a line drawn from the last-mentioned point southwards and south-westwards along the eastern limit of the Town Council area as far as a point 9 chains north east of the eastern side of the railway tridge over the outlet of the Ratgama lake.

South: By a line drawn from the last-mentioned point south-westwards along the eastern limit of the Town Council area to the centre of the eastern side of the lailway bridge over the outlet of the Ratgama lake, thence by a line drawn westwards along the centre of the said outlet to the western limit of the Town Council area.

West: By a line drawn from the last-mentioned point northwards along the western limit of the Town Council area to the southern limit of electoral division No. 3, thence by a line drawn eastwards and northwards along the southern and eastern limits of electoral division No. 3 to the starting point of the northern limit of the division.

#### Electoral Division No. 5-Dodanduwa

North: By a line drawn from the western extremity of the southern limit of electoral division No. 4 eastwards along the said limit as far as the centre of the eastern side of the ralway bridge over the outlet of the Ratgame lake, thence by a line drawn southwards along the eastern side of the said bridge and north-eastwards along the southern boundary of the said outlet to the western boundary of the Ratgama lake.

East: By a line drawn from the last-mentioned point southwards along the western boundary of the Ratgama lake to the centre of the Godabedda soad, thence south-westwards along the centre of the said road to the centre of the junction with the Degalla road, thence by a line drawn south-eastwards and southwards along the centre of the said road to the point where the said road takes a south-westerly direction.

where the said road takes a south-westerly direction. South : By a line drawn from the last-mentioned point south-westwards along the centre of the Degalla road to the centre of the junction with the Colombo-Galleroad, thence by a line drawn north-westwards along the centre of the Colombo-Galle road to the centre of the junction with the Welladdara footpath, thence by a line drawn south-westwards along the centre of the said footpath to the western limit of the Town Council area.

West: By a line drawn from the last-mentioned point north-westwards and northwards along the western limit of the Town Council area to the starting point of the northern limit of the division.

#### Electoral Division No. 6-Udugalpitiya.

North: By a line drawn from the centre of the junction of the Godabedda road and Degalla road north-eastwards along the castern limit of electoral divi ion No. 5 to the eastern limit of the Town Council area, thence by a line drawn northeastwards along the said limit to a distance of 6 chains.

East: By a line drawn from the last-mentioned point southwards and south-eastwards along the castern limit of the Town Council area to its southern extremity.

South: By a line drawn from the last-mentioned point south-westwards and north-westwards along the southern limit of the Town Council area to the southern limit of electoral division No. 5.

West: By a line drawn from the last-mentioned point northeastwards, south-eastwards and again north-eastwards along the southern limit of electoral division No. 5, northwards and north-westwards along the eastern limit of the said division to the starting point of the northern limit of the division.

L. D.-B. 33/46.

M. L. A.-T. 47.

THE TOWN COUNCILS ORDINANCE, No. 3 OF 1946. ORDER made by the Governor under sections 5 and 6 of the Town Councils Ordinance, No. 3 of 1946.

By His Excellency's command,

S. W. R. D. BANDARANAIKE, Minister for Local Administration.

#### Colombo, March 23, 1946.

### Order.

The Minuwangoda Town Council shall consist of six members, and accordingly the town for which the aforesaid Town Council is to be constituted under the Town Councils Ordinance, No. 3 of 1946, is hereby divided into the six electoral divisions defined in the Schedule hereto.

#### SCHEDULE

# Electoral Divisions of the Town of Minuwangoda.

. Articles

Electoral Division No. 1.-Minuwangoda.

North : By a line drawn from a point on the western limit of the Town Council area at the centre of the Negombo road eastwards along the centre of the said road and Veyangoda road to the centre of the junction of the latter road with the Mosque road.

East: By a line drawn from the last-mentioned point south-westwards along the centre of the Mosque road to the centre of the junction with the Colombo road, thence by a line drawn southwards along the centre of the Colombo road till it meets the southern limit of the Town Council area.

South: By a line drawn from the last-mentioned point westwards along the southern limit of the Town Council area to its western extremity.

West: By a line drawn from the last-mentioned point north-westwards and north-eastwards along the western limit of the Town Council area to the starting point of the northern limit of the division.

#### Electoral Division No. 2-Church.

North: By a line drawn from the north-eastern corner of lot 1 in Town Survey Sheet L 2/9/4 east, eastwards along the northern limit of the Town Council area to the centre of the path leading from Medamulla west of lot 38 in Town Survey Sheet L 2/10/3 west.

Shorth Lading from Medamulla west of lot 38 in Town Survey Sheet L 2/10/3 west. East: By a line drawn from the last mentioned point southwards along the centre of the said path to the centre of the Divulapitiya road, thence by a line drawn westwards along the centre of the said road as far as the centre of the junction with Fraser road, thence by a line drawn southwards along the centre of Fraser road to the centre of the junction with Samarakkody way.

South: By a line drawn from the last-mentioned point westwards along the centre of Samarakkody way to the centre of the junction with Divulapitiya road, thence by a line drawn south-westwards along the centre of Divulapitiya road to the centre of the junction with Nogombo road, thence by a line drawn westwards along the centre of Negombo road to the western limit of the Town Council area.

West: By a line drawn from the last mentioned point northwards crossing Negombo road to the northern limit of the Town Council area, thenco by a line drawn south-eastwards and north-eastwards along the said limit to the starting point of the northern limit of the division.

#### Electoral Division No. 3-Bazaar.

North: By a line drawn from the centre of the junction of Divulapitiya road and Samarakkody way eastwards along the centre of Samarakkody way to the centre of the junction with Fraser road.

East : By a line drawn from the last-mentioned point southwards along the centre of Fraser road to the centre of the junction with Veyangoda road, thence by a line drawn southwestwards across the said road to the north-western corner of lot 58 in Town Survey Sheet L 2/10/3 west, thence by a line drawn southwards along the western boundary of the said lot 58 to the southern limit of the Town Council area.

South: By a line drawn from the last-mentioned point westwards and south-westwards along the southern limit of the Town Council area till it\_meets the eastern limit of electoral division No. 1.

West: By a line drawn from the last mentioned point north-eastwards along the eastern limit of electoral division No. 1 to its northern extremity, thence by a line drawn westwards along the northern limit of electoral division No. 1 till it meets the southern limit of electoral division No. 2, thence by a line drawn north-eastwards along the said limit to the starting point of the northern limit of the division.

#### Electoral Division No. 4-School.

North: By a line drawn from the eastern extremity of the northern limit of electoral division No. 2 north-eastwards along the northern limit of the Town Council area till it meets the village limit between Minuwangoda and Medamulla.

East : By a line drawn from the last mentioned point south eastwards along the village limit between Mmuwangoda and Medamulla and crossing Divulapitiya road to the northeastern corner of lot 31 in Town Survey Sheet L 2/10/3 west, thence by a line drawn south-eastwards along the eastern boundary of lot 31 westwards and south-eastwards along the northern and western boundaries of lot 29 in Town Survey Sheet L 2/10/3 west to the centre of the junction of Veyangoda road and the path leading to Wattegedara, thence by a line drawn south-eastwards along the centre of the said path to the southern limit of the Town Council area.

South: By a line drawn from the last-mentioned point south-westwards along the said limit till it meets the eastern limit of electoral division No. 3.

West: By a line drawn from the last mentioned point northwards along the eastern limits of electoral divisions Nos. 3 and 2 to the starting point of the northern limit of the division.

### Electoral Division No. 5-Old Resthouse.

North: By a line drawn from the north-western corner of lot 29 in Town Survey Sheet L 2/10/3 west, eastwards and north-eastwards along the northFren boundary of the said lot 29 and the southern village limit of Medamulla to the eastern limit of the Town Council area.

East: By a line drawn from the last-mentioned point south-eastwards, south-westwards, southwards and again south-westwards along the eastern limit of the Town Council area to its southern extremity.

South: By a line drawn from the last-mentioned point south-westwards along the southern limit of the Town Council area till it meets the eastern limit of electoral division No. 4.

West: By a line drawn from the last-mentroned point north-westwards along the eastern limit of electoral division No. 4 to the starting point of the northern limit of the division.

#### Electoral Division No. 6-Medamulla.

North: By a line drawn from a point on the northern limit of the Town Council area in prolongation of the northern boundary of lot 1 in Town Survey Sheet L 2/10/1 west, southeastwards along the said limit to the northern limit of electoral division No. 5.

East: By a line drawn from the last mentioned point south-westwards and south-eastwards along the northern limit of electoral division No. 5 as far as the south-eastern corner of lot 9 in Town Survey Sheet L 2/10/1 west.

South: By a line drawn from the last-mentioned point south-westwards along the northern limit of electoral division No. 5 till it meets the eastern limit of electoral division No. 4.

West: By a line drawn from the last montioned point north-westwards along the eastern limit of electoral division No. 4 to the northern limit of the Town Council area, thence by a line drawn north-eastwards along the northern limit of the Town Council area to the starting point of the northern limit of the division.

L. D.—B. 32/46.

M. L. A.-T. 44.

THE TOWN COUNCILS ORDINANCE, No. 3 OF 1946.

ORDER made by the Governor under sections 5 and 6 of the Town Councils Ordinance, No. 3 of 1946.

By His Excellency's command, S. W. R. D. BANDARANAIKE,

Minister for Local Administration.

Colombo, March 23, 1946.

#### Order.

The Madampe Town Council shall consist of six members, and accordingly the town for which the aforesaid Town Council is to be constituted under the Town Councils Ordinance, No. 3 of 1946, is hereby divided into the six electoral divisions defined in the Schedule hereto.

#### SCHEDULE.

# Electoral Divisions of the Town of Madampe.

#### Electoral Division No. 1-Uraliya-Agare.

North: By a line drawn from a point at the centre of the Kurunegala road in prolongation of the eastern boundary of lot 473 in Town Survey Plan 12 north-eastwards along the centre of the said road to the centre of the railway level crossing, thence by a line drawn northwards along the centre of the railway line to the northern limit of the Town Council area, thence by a line drawn eastwards along the said limit to the north-eastern corner of lot 559 in Town Survey Plan 12.

East: By a line drawn from the last-mentioned point south-eastwards, southwards and south-westwards along the northern and eastern limits of the Town Council area as far as a point 2 chains 65 links east of the south-eastern corner of lót 518 in Town Survey Plan 12 measured along the Agara.

South: By a line drawn from the last-mentioned point south-westwards along the eastern limit of the Town Council area till it meets the northern boundary of lot 53 in P. P. A273, thence by a line drawn westwards along the northern boundaries of lot 53 in P. P. A273 and lot 433A (T. P. 404501) in Town Survey Plan 12 and southwards along the western boundary of the said lot 433A to the centre of the road leading from the labourers lines, thence by a line drawn westwards along the centre of the said road to the centre of the junction with the Kurunegala road.

West: By a line drawn from the last-mentioned point northwards along the centre of the Kurunegala road to the starting point of the northern limit of the division.

#### Electoral Division No. 2-Ihalagama.

North: By a line drawn from the landmark on the northern limit of the Town Council area at the north-western corner of lot 396 (Karukkuwa road) in Town Survey Plan 12, east> wards, north-eastwards, south-eastwards and again northeastwards along the said limit to the centre of the railway line.

East: By a line, drawn from the last-mentioned point southwards along the centre of the railway line to the centre of the railway level crossing across the Kurunegala road.

South: By a line drawn from the last-mentioned point south-westwards and southwards along the centre of the Kurunegala road to the centre of the junction with the Karukkuwa road, thence by a line drawn north-westwards along the centre of the said road to a point in line with the southern boundary of lot 398 in Town Survey Plan 12. West: By a line drawn from the last-mentioned point northwards along the centre of the Karukkuwa road to a point in line with the northern boundary of lot 389 in Town Survey Plan 12, thence by a line drawn westwards to the north-eastern corner of the said lot 389, thence by a line drawn north-eastwards along the northern limit of the Town Council area to the starting point of the northern limit of the division.

#### Electoral Division No. 3-Pattiyagama.

North : By a line drawn from the western extremity of the northern limit of the Town Council area eastwards along the said limit to the western limit of electoral division No. 2.

East: By a line drawn from the last-montioned point southwards and south-eastwards along the western and southern limits of electoral division No. 2 to the centre of the junction of Karukkuwa road with Kurunegala road, thence by a line drawn south-westwards along the centre of the Kurunegala road to the centre of the junction with the Mellawaagara road.

South: By a line drawn from the last-mentioned point westwards along the centre of the Kurunegala road and . crossing the Colombo road and the channel to the western lumit of the Town Council area.

West: By a line drawn from the last-mentioned point north-westwards, north-eastwards and northwards along the western limit of the Town Council area to the starting point of the northern limit of the division.

#### Electoral Division No. 4-Tinipitigama.

North: By a line drawn from the western extremity of the southern limit of electoral division No. 1 castwards along the said limit to the eastern limit of the Town Council area.

East: By a line drawn from the last-mentioned point south-westwards along the eastern limit of the Town Council area till it meets the centre of the footpath south of lot 131 in P. P. A273.

South: By a line drawn from the last-mentioned point westwards along the centre of the footpath south of lot 131 in P. P. A273 to the centre of the junction with the Duragama road (Tinipitgama road), thence by a line drawn southwards and westwards along the centre of the said road to the centro of the junction with the New road that connects the Kurunegala road with the Duragama road (Tinipitgama road). West: By a line drawn from the last-mentioned point

West: By a line drawn from the last-mentioned point northwards along the centre of the New road that connects the Kurunegala road with the Duragama road (Tinipitigama road) to the centre of the junction with the Mahabeddegama road, thence by a line drawn westwards along the centre of the said road to the centre of the junction with the Bazaar street, thence by a line drawn northwards along the centre of the said street to the centre of the junction with the Kurunogala road, thence by a line drawn castwards and north-east wards along the centre of the said road to the starting point of the northern limit of the division.

#### Electoral Division No. 5-Mahabeddegama.

North: By a line drawn from the western extremity of the southern limit of electoral division No. 3 eastwards along the said limit till it meets the western limit of electoral division No. 4, thence by a line drawn southwards and eastwards along the said limit to the centre of the junction of the Mahabeddegama road and the New road.

gama road and the New road. East: By a line drawn from the last-mentioned point southwards along the western limit of electoral division No. 4 to its southern extremity.

South: By a line drawn from the last-mentioned point westwards along the centre of the 2nd New road to the centre of the junction with the Colombo road, thence by a line drawn westwards crossing the said road and the Irrigation channel to the south-eastern corner of lot 197 in Town Survey Plan 12, thence by a line drawn westwards along the southern boundary of the said lot 197 to the western limit of the Town Council area.

West: By a line drawn from the last-mentioned point northwards, south-westwards and north-westwards along the western limit of the Town Council area to the starting point of the northern limit of the division.

#### Electoral Division No. 6-Marakkalagama.

North: By a line drawn from the western extremity of the southern limit of electoral division No. 5 eastwards, northwards and again eastwards along the southern limits of electoral divisions Nos. 5 and 4 to the eastern limit of the Town Council area.

East: By a line drawn from the last-mentioned point south-westwards along the eastern limit of the Town Council area to its southern extremity. South: By a line drawn from the last-mentioned point

South: By a line drawn from the last-mentioned point south-westwards, westwards and north-westwards along the southern limit of the Town Council area to its western extremity.

West By a line drawn from the last-mentioned point north-westwards along the western limit of the Town Council area to the starting point of the northern limit of the division. L. D.-B. 44/46.

# M. L. A.-T. 45.

THE TOWN COUNCILS ORDINANCE, No. 3 OF 1946. ORDER made by the Governor under sections 5 and 6 of the Town Councils Ordinance, No. 3 of 1946.

By His Excellency's command,

S. W. R. D. BANDARANAIKE,

#### Minister for Local Administration.

Colombo, March 23, 1946.

#### Order.

The Mannar Town Council shall consist of seven members, and accordingly the town for which the aforesaid Town Council is to be constituted under the Town Councils Ordinance, No. 3 of 1946, is hereby divided into the seven electoral divisions defined in the Schedule hereto.

#### SCHEDULE.

# Electoral Divisions of the Town of Mannar.

Electoral Division No. 1—Pallimunai.

North: By a line drawn from a point on the eastern limit of the Town Council area in prolongation of the western boundary of lot 93 in Final Town Survey Plan 15 (Pallimunai) south-eastwards along the said limit to a point in prolongation of the eastern boundary of the said lot 93.

East: By a line drawn from the last-mentioned point south-eastwards, southwards and south-westwards along the eastern limit of the Town Council area to its southern extremity.

extremity. South: By a line drawn from the last-mentioned point westwards along the southern limit of the Town Council area to a point in prolongation of the western boundary of lot 82 in Final Town Survey Plan 15 (Pallmunai). West: By a line drawn from the last-mentioned point

West: By a line drawn from the last-mentioned point northwards along the western boundaries of lots 82, 92, 85, 89, 89r, 89a, 13 (road), 9AO, 9BF, 9BC, 9BA, 9BB, 9AW, 9, 9 $\sigma$ , 9s, 9R, 9 and north-eastwards along the western boundaries of lots 83 $\frac{1}{3}$  and 93 in Final Town Survey Plan 15 (Pallimunai) to the starting point of the northern limit of the division.

#### Electoral Division No. 2-Uppukulam.

North: By a line drawn from a point on the eastern limit of the Town Council area in prolongation of the centre of the road leading to the sea (lot 1 in Final Town Survey Plan 15 Fort and Uppukulam) south-eastwards along the said limit to the western limit of electoral division No. 1.

East: By a line drawn from the last-mentioned point southwestwards and southwards along the western limit of electoral division No. 1 to the southern limit of the Town Councilarea.

South: By a line drawn from the last-mentioned point westwards along the southern limit of the Town Council area to the centre of the Mcdawachiya-Talaimannar road, thence by a line drawn north-westwards along the centre of the said road to the centre of the junction with the Pallmunai road. West: By a line drawn from the last-mentioned point northwards through lot 14 in Final Town Survey Plan 15

West: By a line drawn from the last mentioned point northwards through lot 14 in Final Town Survey Plan 15 (Esplanade) to the north-castcrn corner of lot 17, thence by a line drawn north-castwards through lot 15 to the landmark at the south-western corner of lot 16A in Final Town Survey Plan 15 (Fort and Uppukulam), thence by a line drawn north-eastwards along the western boundaries of lots 16A and 15A to the centre of the Uppukulam-Moor street road (lot 14), thence by a line drawn castwards along the centre of the said road to the centre of the junction with the road leading to the sea (lot 1 in Final Town Survey Plan 15 Fort and Uppukulam), thence by a line drawn north-eastwards along the centre of the said road to the starting point of the northern limit of the division.

#### Electoral Division No. 3-Moor street.

North: By a line drawn from a point at the centre of the Kurusukovil path near the north-western corner of lot 4 in Final Town Survey Plan 15 (Moor street) north-eastwards along the centre of the said path to the northern limit of the Town Council area, thence by a line drawn south-eastwards along the northern and eastern limits of the Town Council area to the western limit of electoral division No. 2. East: By a line drawn from the last-mentioned point

East: By a line drawn from the last-mentioned point south-westwards and southwards along the western limit of electoral division No. 2 to its southern extremity.

South: By a line drawn from the last-mentioned point westwards along the centre of the Medawachchiya-Talaimannar to the centre of the junction with the road (lot 47 in Final Town Survey Plan 15—Grand Bazaar). West: By a line drawn from the last-mentioned point

West: By a line drawn from the last-mentioned point north-westwards along the centre of the Medawachchi-Talamannar road to the centre of Esplanade road, thence by a line drawn northwards along the centre of the said road to the centre of the junction with School lane, thence by a line drawn westwards along the centre of the said lane to the centre of the junction with the lane (lot 215 in Final Town Survey Plan 15—Sinnakadai), thence by a line drawn north-

٩

westwards along the centre of the said lane (lot 215) crossing Moor street and along the centre of the lane (lot 101) to the centre of the junction with the lane leading to New Moor street, thence by a line drawn eastwards along the centre of the said lane to the centre of the said New Moor street, thence by a line drawn northwards along the centre of the said street (lot 10 in Final Town Survey Plan 15—Moor street) to a point in prolongation of the southern boundary of lot 1 (Nedunkulam); thence by a line drawn north-westwards along the southern boundaries of lots 1 (Nedunkulam) and 1c and western boundaries of lots 1b, 1A and 1 (Nedunkulam) in Final Town Survey Plan 15 (Moor street) to the centre of Kurusukovil path, thence by a line drawn north-eastwards along the centre of the said path to the starting point of the northern limit of the division.

#### Electoral Division No. 4-Periyagkadai.

North: By a line drawn from a point at the centre of Station road in prolongation of the western boundary of lot 33 in P. P. 3710 north-castwards along the centre of the said road to the centre of the junction with St. Sebastian's road.

East : By a line drawn from the last-mentioned point south-eastwards along the centre of St. Sebastian's road to the centre of the junction with Bus-Stand road, thence by a line drawn, northwards along the centre of the said road to the centre of the junction with the Talaimannar-Medawachchiya road, thence by a line drawn south-eastwards along the centre of the said road to the southern limit of the Town Council area.

South: By a line drawn from the last-mentioned point south-westwards along the southern limit of the Town Council area to the south-western corner of lot 33 in P. P. 3710.

West: By a line drawn from the last-mentioned point north-westwards and northwards along the western boundary or lot 33 in P. P. 3710 to the starting point of the northern limit of the division.

# Electoral Division No. 5.—Sinnakadai.

North: By a line drawn from a point on the northern limit of the Town Council area at the centre of the Talamannar-Medawachchiya road near the 2nd mile post north-eastwards and south-eastwards along the said limit to the northern limit of electoral division No. 3.

East : By a line drawn from the last-mentioned point southwestwards and southwards along the northern and western limits of electoral division No. 3 to the centre of School lane, thence by a line drawn westwards along the centre of the said lane to the centre of the junction with the Talaimannar-Medawachchiya road, thence by a line drawn southwards along the centre of the said road to the centre of the junction with 3rd Cross street, thence by a line drawn westwards along the centre of the said street to the centre of the junction with Field street, thence by a line drawn northwards along the centre of the said street to a point in prolongation of the southern boundary of lot 189 in Final Town Survey Plan 15 (Sinnakadai), thence by a line drawn westwards along the eastern boundary of lot 189, southwards along the eastern boundary of lot 187 to its south-eastern corner.

South: By a line drawn from the last-mentioned point westwards along the southern boundaries of lots 187 and 186 in Final Town Survey Plan 15 (Sinnakadai) to the centre of Desland's road, thence by a line drawn southwards along the centre of the said road to the centre of the junction with St. Sebastian's road, thence by a line drawn westwards along the centre of the said road and Thalvupadu road to the centre of the junction with Hospital road.

West: By a line drawn from the last-mentioned point north-eastwards along the centre of Hcspital road to the centre of the junction with the road (lot 128 in Final Town Survey Plan 15—Sinnakadai) west of the old cemetery, thence by a line drawn northwards along the centre of the said road (lot 128) to the centre of the junction with the road lot 130 in Final Town Survey Plan 15—Sinnakadai), thence by a line drawn north-eastwards along the centre of the said road (lot 130) to the centre of the junction with the road lot 130 in Final Town Survey Plan 15—Sinnakadai), thence by a line drawn north-eastwards along the centre of the said road (lot 130) to the centre of the junction with the Talaimannar-Medawachchiya road, thence by a line drawn northwestwards along the centre of the said road to the starting point of the northern limit of the division.

#### Electoral Division No. 6-Chavalkaddu Painters street and Pettah/Chavalkaddu and Painters street.

North: By a line drawn from a point on the northern limit of the Town Council area at the centre of Thalvupadu road north-eastwards along the said limit to the western limit of electoral division No. 5.

East: By a line drawn from the last-mentioned point southeastwards along the western limit of electoral division No. 5 to the centre of the junction of the road (lot 128 in Final Town Survey Plan 15—Sinnakadai) and Hospital road.

South: By a line drawn from the last-mentioned point south-westwards along the western limit of electoral division No. 5 to the centre of the junction of Hospital road and Thalvupadu road.

West: By a line drawn from the last-mentioned point north-westwards along the centre of Thalyupadu road to the starting point of the northern limit of the division.

#### Pettah.

North: By a line drawn from a point on the castern limit of electoral division No. 5 at the south-western corner of lot 189 in Final. Town Survey Plan 15 (Sinnakadai) eastwards, northwards and again eastwards along the said limit till it meets the western limit of electoral division No. 3, thence by a line drawn eastwards along the said limit to the centre of the junction of school lane and Esplanado road.

East: By a line drawn from the last-mentioned point southwards along the western limit of electoral division No. 3 and the eastern limit of electoral division No. 4 to the centre of the junction of Bus-Stand road and St. Sebastian's road.

South: By a line drawn from the last-mentioned point north-westwards along the eastern limit of electoral division No. 4 to its northern extremuty.

No. 4 to its northern extremity. West: By a line drawn from the last-mentioned point north-westwards crossing St. Sebastian's read to the centre of the lane (lot 49 in Final Town Survey Plan 15—Panankaddikoddil), thence by a line drawn northwards along the centre of 'the said lane (lot 49) to the southern limit of electoral division No. 5, thence by a line drawn castwards and northwards along the southern and eastern limits of electoral division. 5 to the starting point of the northern limit of the division.

#### Electoral Division No. 7-Panankaddikoddu.

North: By a line drawn from the western extremity of the northern limit of the Town Council area north-eastwards along the said limit to the western limit of electoral division No. 6, thence by a line drawn south-eastwards along the said limit to a point in line with the southern boundary of lot 29 m P. P. 3710.

East: By a line drawn from the last-mentioned point south-eastwards along the western limit of electoral division No. 6 and southern limit of electoral division No. 5 till it meets the western limit of electoral division No. 6, thence by a line drawn southwards along the said limit to the northern limit of electoral division No. 4.

South: By a line drawn from the last-mentioned point south-wostwards and southwards along the northern and western limit of electoral division No. 4 to the southern limit of the Town Council area, thence by a line drawn westwards along the said limit to its west-rn extremity.

West: By a line drawn from the last-mentioned point north-westwards along the western limit of the Town Council area to the starting point of the northern limit of the division.

L. D.-B. 28/46.

M. L. A.-T. 38.

THE TOWN COUNCILS ORDINANCE, No. 3 of 1946.

ORDER made by the Governor under sections 5 and 6 of the Town Councils Ordinance, No. 3 of 1946.

By His Excellency's command,

S. W. R. D. BANDARANAIKE,

Minister for Local Administration.

Colombo, March 23, 1946.

Order.

The Kalmunai Town Council shall consist of seven members and accordingly the town for which the aforesaid Town Council is to be constituted under the Town Councils Ordinance, No. 3 of 1946, is hereby divided into the seven electoral divisions defined in the Schedule hereto.

#### SCHEDULE.

#### Electoral Divisions of the Town of Kalmunai.

### Electoral Division No. 1-Bazaar.

North: By a line drawn from a point at the western extremity of the northern limit of the Town Ccuncil area north-eastwards along the said limit to its eastern extremity.

East: By a line drawn from the last-mentioned point south, eastwards a long the eastorn limit of the Town Council area to a point on the said limit in prolongation of the centre line of Sastri Arumugam lane.

South: By a line drawn from the last-mentioned point north-westwards and south-westwards along the said prolongation and along the centre line of Sastri Arumugam lane, Amman Kovil road and Udayar road to the eastern boundary of the main road (Coast road) and across the said road to its western boundary, thence by aline drawn south-westwards to centre of the bund separating Thalayadi and Kalladi tanks and thence along the centre of the said bund to the western limit of the Town Council area.

West: By a line drawn from the last-mentioned point north-westwards, north-eastwards and along the western limit of the Town Council area to the starting point of the northern limit of the division.

# Electoral Division No. 2-Pillayar Kovil.

<sup>1</sup> North : By a line drawn from the western extremity of the southern limit of division No. 1 north-eastwards and south-eastwards along the said limit to its eastern extremity.

East: By a line drawn from the last-mentioned point south-eastwards along the eastern limit of the Town Council area to a point in prolongation of the centre line of Mariar lane.

South : By a line drawn from the last-mentioned points outhwestwards along the said prolongation till it meets the centre line of Manar lane and thence along the centre line of the said lane to the eastern boundary of the main road (Coast road), thence by a line drawn south-westwards in prolongation of the centre line of the said lane across the said road to its western boundary and to the western limit of the Town Council are

boundary and to the western limit of the Town Council arca. West: By a line drawn from the last-mentioned point north-westwards along the said limit to the starting point of the northern limit of the division.

#### Electoral Division No. 3-Kadarkarapalli.

North: By a line drawn from the western extremity of the southern limit of division No. 2 north-eastwards along the said limit to its eastern extremity. East: By a line drawn from the last-mentioned point

East: By a line drawn from the last-mentioned point south-eastwards along the eastern limit of the Town Council area to a point in prolongation of the centre line of Seylan road.

South: By a line drawn from the last-mentioned point south-westwards along the said prolongation till it meets the centre line of Seylan road and along the centre line of the said road to the eastern boundary of the main road (Coast road), thence by a line drawn south-westwards in prolongation of the centre line of Seylan road across the said main road (Coast road) to the western limit of the Town Council area.

the centre line of Seylan road across the said main road (Coast road) to the western limit of the Town Council area. West: By a line drawn from the last-mentioned point north-westwards along the said limit to the starting point of the northern limit of the division.

#### Electoral Division No. 4-Adampodi.

North: By a line drawn from the western extremity of the southern limit of division No. 3 north-eastwards along the said limit to its eastern extremity.

said limit to its eastern extremity. East: By a line drawn from the last-mentioned point south-eastwards along the eastern limit of the Town Council area till it meets a point in the said limit in prolongation of the centre line of Cassim's lane. South: By a line drawn from the last-mentioned point

South: By a line drawn from the last-mentioned point south-westwards along the said prolongation and along the centre line of Cassim's lane and Vella Veddiar lane to the centre of Beach road, thence by a line drawn south-westwards along the centre line of the said Beach road till it meets the centre line of Mosque lane, thence by a line drawn westwardš along the centre line of the said Mosque lane to the eastern boundary of the main road (Coast road) thence by a line drawn westwards in prolongation of the centre line of the said Mosque lane and across the said main road (Coast road) to the western limit of the Town Council area.

West: By a line drawn from the last-mentioned point north-eastwards and north-westwards along the said limit to the starting point of the northern limit of the division.

#### Electoral Division No. 5-Neina.

North: By a line drawn from a point on the southern limit of division No. 4 at the junction of the Beach road and Vella Veddiar lane north-eastwards along the said limit to its eastern extremity.

East: By a line drawn from the last-mentioned point south-eastwards along the eastern limit of the Town Council area to a point on the said limit in prolongation of the centre line of Mosque lane.

South: By a line drawn from the last-mentioned point north-westwards along the said prolongation till it meets the centre line of Mosque lane, thence by a line drawn northwestwards along the centre line of the said lane to the point where it meets the centre line of Beach road.

West: By a line drawn from the last-mentioned point north-eastwards along the centre of the said Beach road to the starting point of the northern limit of the division.

#### Electoral Division No. 6-Kariappar.

North: By a line drawn from the western extremity of the southern limit of division No. 4 south-eastwards along the said limit to the southern limit of division No. 5 and thence along the southern limit of the said division No. 5 to the eastern limit of the Town Council area.

ern limit of the Town Council area. East: By a line drawn from the last-mentioned point south-eastwards along the limit of the Town Council area to a point on the said limit in prolongation of the centre line of Aliyar road.

South: By a line drawn from the last-mentioned point north-westwards along the said prolongation and along the centre of Alıyar road to the eastern boundary of the man road (Coast road), thence by a line drawn north-westwards in prolongation of the centre line of the Aliyar road across the said main road to the western limit of the Town Council area.

West: By a line drawn north-westwards from the lastmentioned point along the said limit to the starting point of the northern limit of the division.

### Electoral Division No. 7-Aliyarpody.

North: By a line drawn from the western extremity of the southern limit of division No. 6 south-eastwards along the said limit to its eastern extremity.

East: By a line drawn from the last-mentioned point southeastwards along the eastern limit of the Town Council area to its southern extremity. South: By a line drawn from the last-mentioned point

South: By a line drawn from the last-mentioned point south-westwards along the southern limit of the Town Council area to its western extremity.

area to its western extremity. West: By a line drawn from the last-mentioned point north-westwards along the western limit of the Town Council area to the starting point of the northern limit of the division.

L. D.---B, 30/46.

M. L. A.--T. 41.

THE TOWN COUNCILS ORDINANCE, NO. 3 OF 1946.

ORDER made by the Governor under sections 5 and 6 of the Town Councils Ordinance, No. 3 of 1946.

By His Excellency's command,

S. W. R. D. BANDARANAIKE,

#### Minister for Local Administration.

Colombo, March 23, 1946.

#### Order.

The Kayts Town Council shall consist of five membersl and accordingly the town for which the aforesaid Town Counci, is to be constituted under the Town Councils Ordinance, No. 3 of 1946, is horeby divided into the five electoral divisions defined in the Schedule hereto.

#### SCHEDULE.

# Electoral Divisions of the Town of Kayts.

Electoral Division No: 1—Bazaar. North : By a line drawn from a point on the northern limit

of the Town Council area at the Kayts Jetty in line with the centre of the Kayts-Suruvil main road south eastwards along the said limit to its eastern extremity.

East: By a line drawn from the last-mentioned point southwards along the eastern limit of the Town Council area as far as a point in line with the centre line of the Kothikulam Channel which is also used as a lane.

Channel which is also used as a lane. South: By a line drawn from the last-mentioned point north-westwards across the Kayts-Olluvil minor road and along the centre of the Kothikulam Channel which is also used as a lane, Kothikulam lane and School lane and southwards and westwards along the centre of St. Mary's lane to the centre of the junction with the Kayts-Suruvil main road.

West: By a line drawn from the last-mentioned point north-eastwards along the centre of the Kayts-Suruvil Ma'n road to the starting point of the northern limit of the division.

# Electoral Division No. 2-St. James.

North: By a line drawn from a point on the northern limit of the Town Council area in line with the centre of the Nochchaddavalavu lane eastwards along the said limit to a point at the Kayts Jetty in line with the centre of the Kayts-Suruvil main road. East: By a line drawn from the last-mentioned point

East: By a line drawn from the last-mentioned point south-westwards to the centre of the Kayts-Suruvil main road, thence by a line drawn south-westwards along the centre of the said road to the centre of the junction with the Uppukulam lane.

South: By a line drawn from the last-mentioned point south-westwards along the centre of the Uppukulam lane to the centre of the junction with the Pulyadi lane.

West: By a line drawn from the last-mentioned point northwards along the centre of the Pulyadi lane to the centre of the junction with the Quarantine Camp munor road, thence by a line drawn westwards along the centre of the said minor road to the centre of the junction with St. James lane, thence by a line drawn northwards along the centre of the said lane and Nechchaddavalavu lane to the starting point of the northern limit of the division.

# Electoral Division No. 3-Paruthiadyappu.

North: By a line drawn from the western extremity of the northern limit of the Town Council area eastwards along the said limit to the western limit of electors division No. 2

said limit to the western limit of electoral division No. 2. East: By a line drawn from the last-mentioned point: southwards along the western limit of electoral division No. 2 to its southern extremity.

South: By a line drawn from the last-mentioned point north-westwards along the centre of Uppukulam, lane to the western limit of the Town Council area.

West: By a line drawn from the last-mentioned point north-westwards along the western limit of the Town Council area to the starting point of the northern limit of the division.

#### Electoral Division No. 4-Aythampulam.

North: By a line drawn from the western extremity of the southern limit of electoral division No. 3 south-eastwards

and north-eastwards along the southern limits of electoral divisions Nos. 3 and 2 to the centre of the junction of the Uppukulam lane and Kayts-Suruvil main road.

East: By a line drawn from the last-montioned point southwards along the contre of the Kayts-Suruvil main road to the southern limit of the Town Council area.

South: By a line drawn from the last-mentioned point westwards along the southern limit of the Town Council area to its western extremity.

West: By a line drawn from the last-mentioned point northwards and north-eastwards along the western limit of the Town Council area to the starting point of the northern limit of the division.

#### Electoral Division No. 5-Palavi.

North: By a line drawn from the western extremity of the southern limit of electoral division No. 1 eastwards, northwards and south-eastwards along the said limit to the eastern limit of the Town Council area.

East: By a line drawn from the last-mentioned point southwards along the eastern limit of the Town Council area to its southern extremity.

South: By a line drawn from the last-montioned point westwards along the southern limit of the Town Council area to the centre of the Kayts-Suruvil main road. West: By a line drawn from the last montioned point

West: By a line drawn from the last-mentioned point northwards along the contro of the Kayts-Suruvil main road to the starting point of the northern limit of the division.

L. D.—B. 40/46.

M. L. A.-T. 59.

THE TOWN COUNCILS ORDINANCE, NO. 3 OF 1946.

ORDER made by the Governor under sections 5 and 6 of the Town Councils Ordinance, No. 3 of 1946.

By His Excellency's command, S. W. R. D. BANDARANAIKE, Minister for Local Administration.

Colombo, March 23, 1946.

#### Order.

The Wadduwa Town Council shall consist of eight mombers, and accordingly the town for which the aforosaid Town Council is to be constituted under the Town Councils Ordinance, No. 3 of 1946, is hereby divided into the eight electoral divisions defined in the Schedule hereto.

#### SCHEDULE.

# Electoral Divisions of the Town of Wadduwa.

Electoral Division No. 1-Pinwatta-Talpitiya North.

North: By a line drawn from the western extremity of the northern limit of the Town Council area eastwards along the said limit till it meets the eastern limit of the Town Council area.

East : By a line drawn from the last-mentioned point south-eastwards, eastwards and again south-eastwards along the eastern limit of the Town Council area to the centre of the Polkandawila bridge over Talpitiya canal on the road to Dibbedda, thence by a line drawn south-westwards along the centre of the said road to a point where the said road takes a westerly direction.

South : By a line drawn from the last-mentioned point westwards along the centre of the Dibbedda road and crossing the Colombo-Galle road to the village limit between Talpitiya north and Talpitiya south, thence by a line drawn westwards along the said village limit crossing the railway line to the western limit of the Town Council area. West : By a line drawn from the last-mentioned point

West: By a line drawn from the last-mentioned point north-westwards along the western limit of the Town Council area to the starting point of the northern limit of the division.

#### Electoral Division No. 2—Talpitiya South A.

North: By a line drawn from the western extremity of the southern limit of electoral division No. 1 eastwards along the said limit and north-eastwards along the eastern limit of the said division to the eastern limit of the Town Council area, thence by a line drawn south-eastwards along the said limit to the centre of the confluence of the Talpitiya canal with Rada Ela

East: By a line drawn from the last-mentioned point southwards across the Talpitiya canal and along the centre of the Bade Ele to the centre of Udugalla road.

the Rada Ela to the centre of Udugalla road. South: By a line drawn from the last-mentioned point westwards along the centre of Udugalla road and Daladawatta road to the eentre of the junction of the Colombo-Galle road and the cart road leading to the railway line, thence by a line drawn westwards along the centre of the said cart road to the eentre of the railway line, thence by a line drawn northwards along the centre of the railway line to a distance of 93 feet, thence by a line drawn westwards perpendicular to the railway line till it meets the western limit of the Town Council area.

West: By a line drawn from the last-mentioned point north-westwards along the western limit of the Town Council area to the starting point of the northern limit of the division.

#### Electoral Division No. 3-Talpitiya South B.

North: By a line drawn from the western extremity of the southern limit of electoral division No. 2 eastwards and northwards along the southern and castern limits of the said division to the centre of the Talpitiya canal, thence by a line drawn castwards along the centre of the said canal as far as the point where the said canal takes a north-casterly direction north of T. P. 52552.

East: By a line drawn from the last-mentioned point south-eastwards along the eastern limit of the Town Council area to the centre of Weragama road.

area to the centre of Werngama road. South: By a line drawn from the last-mentioned point wostwards along the centre of Weragama road and the cemetery lane till it meets the Colombo-Galle road, thence by a line drawn westwards across the said road and along the village limit between Talpitiya South and Wadduwa west crossing the railway line to the western limit of the Town Council area.

Wost: By a line drawn from the last-mentioned point north-westwards along the western limit of the Town Council area to the starting point of the northern limit of the division.

#### Electoral Division No. 4-Wadduwa East.

North: By a line drawn from the centre of the junction of the Golombo-Galle road and the cometery lane eastwards along the southern limit of electoral division No. 3 to the centre of the junction of Woragama road and the new cometery road.

East: By a line drawn from the last-mentioned point southwards along the centre of the new cenetery road to the centre of the junction with Vivekarama path, thence by a line drawn westwards and southwards along the centre of the said path to the contre of the junction with Walekade road.

South : By a line drawn from the last-mentioned point westwards along the centre of Walckade road to the centre of the junction with the Colombo-Galle road.

 $\ddot{W}$ est: By a line drawn from the last-mentioned point north-westwards along the centre of the Colombo-Galle road to the starting point of the northern limit of the division.

#### Electoral Division No. 5-Kuda Wadduwa East.

North: By a line drawn from the eastern extremity of the northern limit of electoral division No. 4 eastwards along the southern limit of electoral division No. 3 to the castern limit of the Town Council area.

East: By a line drawn from the last-mentioned point southwards along the eastern limit of the Town Council area till it meets the village limit between Kuda Wadduwa and Molligoda.

South: By a line drawn from the last-mentioned point south-westwards along the eastern limit of the Town Council area to the centre of Kurunduwatta road. West: By a line drawn from the last-mentioned point northwards along the centre of Kurunduwatta road to the

West: By a line drawn from the last-mentioned point northwards along the centre of Kurunduwatta road to the centre of the junction with Morontuduwa road, thence by a line drawn south-westwards along the centre of Morontuduwa road to the centre of the junction with the road leading to the Galpoththa junction, thence by a line drawn north-westwards along the centre of the said road to the oastern limit of electoral division No. 4, thence by a line drawn northwards, north-eastwards and again northwards along the said limit to the starting point of the northern limit of the division.

#### Electoral Division No. 6-Kuda Wadduwa.

North: By a line drawn from the western extremity of the southern limit of electoral division No. 4 castwards along the said limit to the western limit of electoral division No. 5.

East: By/a line drawn from the last-mentioned point south-eastwards, north-eastwards and southwards along the western limit of electoral division No. 5 to the eastern limit of the Town Council area.

South: By a line drawn from the last-mentioned point south-westwards along the eastern limit of the Town Council area and the village limit between Kuda Wadduwa and Molligoda to the centre of the Colombo-Galle road.

West: By a line drawn from the last-mentioned point north-westwards along the centre of the Colombo-Galle road to the starting point of the northern limit of the division.

#### Electoral Division No. 7.-Wadduwa West.

North: By a line drawn from the western extremity of the southern limit of electoral division No. 3 eastwards along the said limit to the western limit of electoral division No. 4.

- East: By a line drawn from the last-ment:oned point south-eastwards along the western limits of electoral divisions Nos. 4 and 6 to the centre of the junction of the Colombo-Galle road and the railway station road.

South: By a line drawn from the last-mentioned point westwards along the centre of the railway station road to a point where it meets a line drawn southwards from a point 285 links east of the north-eastern corner of the land called Samuddraramaya, thence by a line drawn northwards to the said point, thence by a line drawn westwards to the northeastern corner of the said land and along the southern boundary of Midellagahawatta claimed by Mr. B. F. F. de Mel to the western limit of the Town Council area. West: By a line drawn from the last-mentioned point north-westwards along the western limit of the Town Council area to the starting point of the northern limit of the division.

#### Electoral Division No. 8-Molligoda.

North : By a line drawn from the western extremity of the southern limit of electoral division No. 7 eastwards along the said limit to the western limit of electoral division No. 6.

East: By a line drawn from the last-mentioned point southeastwards and eastwards along the western and southern limits of electoral division No. 6 till it meets the castern limit of the Town Council area, thence by a line drawn south-eastwards along the said limit to the southern limit of the Town Council area.

South: By a line drawn from the last-mentioned point westwards along the southern limit of the Town Council area to the western limit of the Town Council area.

West: By a line drawn from the last-mentioned point north-westwards along the western limit of the Town Council area to the starting point of the northern limit of the division.

L. D.—B. 37/46. M. L. A.—T. 55.

THE TOWN COUNCILS ORDINANCE, No. 3 of 1946.

ORDER made by the Governor under sections 5 and 6 of the Town Councils Ordi ance, No. 3 of 1946.

By His Excellency's command,

S. W. R. D. BANDARANAIKE,

Minister for Local Administration.

Colombo, March 23, 1946.

#### Order.

The Sammanturai Town Council shall consist of five members and accordingly the town for which the aforcsaid Town Council is to be const tuted under the Town Councils Ordinance, No. 3 of 1946, is hereby divided into the five electoral divisions defined in the Schedule hereto.

#### SCHEDULE.

#### Electoral Divisions of the Town of Sammanturai.

Electoral Division No. 1-Veeramunai.

North: By a line drawn from the western extremity of the northern limit of the Town Council area eastwards along the said limit to a point in line with the centre of Periyapalli lane.

East: By a line drawn from the last-mentioned point southwards and along the centre of Periyapalli lane to the centre of the junction with Amparai road, thence by a line drawn westwards along the centre of the said road to the centre of the junction with Ussan Mankar lane, thence by a line drawn southwards along the centre of the said lane to the centre of the junction with Vecramunai New road, thence by a line drawn westwards along the centre of the said road to the centre of the junction with Saliah road, thence by a line drawn southwards along the centre of the said road to the centre of the junction with Saliah road, thence by a line drawn southwards along the centre of the said road to the southern limit of the Town Council area.

South: By a line drawn from the last-mentioned point westwards along the southern limit of the Town Council area to its western extremity.

to its western extremity. West : By a line drawn from the last-mentioned point north-eastwards along the western limit of the Town Council area to the starting point of the northern limit of the division.

#### Electoral Division No. 2-Mosque.

North: By a line drawn from the eastern extremity of the northern limit of electoral division No. 1 eastwards along the northern limit of the Town Council area to a point in line with the centre of Sinnapalli lane.

East: By a line drawn from the last-mentioned point southwards and along the centre of Sinnapalli lane to the centre of the junction with Amparai road, thence by a line drawn eastwards along the said road to the centre of the junction with Gali Hadjiar lane, thence by a line drawn south-westwards along the centre of the said lane to the southern limit of the Town Council area.

South: By a line drawn from the last-mentioned point westwards along the southern limit of the Town Council area to the ostern limit of electoral division No. 1.

westwards along the southern limit of the rown could area to the eastern limit of electoral division No. 1. West: By a line drawn from the last-mentioned point northwards' and eastwards alternately along the eastern limit of electoral division No. 1 to the starting point of the northern limit of the division.

### Electoral Division No. 3-Central.

North: By a line drawn from the eastern extremity of the northern limit of electoral division No. 2 eastwards along the northern limit of the Town Council areato a point in line with the centre of Dhoby's lane.

East: By a line drawn from the last-mentioned point southwards and along the centre of Dhoby's lane and Thembuthor lane to the centre of the junction with Perichaddiyar lane, thence by a line drawn westwards along the centre of the said lane to the centre of the junction with Uppude lane thence by a line drawn soutwards along the centre of the said lane and Sappathar lane to the southern limit of the Town Council area.

South: By a line drawn from the last-mentioned point westwards along the southern limit of the Town Council area to the eastern limit of electoral division No. 2.

West: By a line drawn from the last-mentioned point north-eastwards and northwards along the eastern limit of Electoral Division No. 2 to the starting point of the northern limit of the division.

### Electoral Division No. 4-Market.

North: By a line drawn from the eastern extremity of the northern limit of electoral division No. 3 eastwards along the northern limit of the Town Council area to a point in line with the centre of Puthupalli land.

East: By a line drawn from the last-mentioned point southwards and along the centre of Puthupalli lane to the centre of the junction with Amparai road, thence by a line drawn eastwards along the centre of the said road to the centre of the junction with Irrekkamam road, thence by a line drawn southwards along the centre of the said road to the centre of the junction with Kalarichal road, thence by a line drawn westwards along the centre of the said road to the centre of the junction with Pakir Ali lane, thence by a line drawn southwards along the centre of the said lane and Akku Vathiyar Lane to the centre of the junction with the Pilawadi olungai, thence by a line drawn westwards along the centre of the said lane to the centre of the junction with Uraddiyar lane, thence by a line drawn southwards along the centre of the said lane to the southern limit of the Town. Council area.

South: By a line drawn from the last-mentioned point westwards along the southern limit of the Town Council area to the eastern limit of electoral division No. 3.

West: Bý a line drawn from the last-mentioned point northwards along the castern limit of electoral division No. 3 to the starting point of the northern limit of the division.

#### Electoral Division No. 5-Court.

North: By a line drawn from the eastern extremity of the northern limit of electoral division No. 4  $\epsilon$ astwards and south-eastwards along the northern limit of the Town Council area to its eastern extremity.

area to its eastern extremity. East: By a line drawn from the last-mentioned point south-eastwards and southwards along the eastern limit of the Town Council area to its southern extremity.

South: By a line drawn from the last-mentioned point north-westwards, south-westwards, northwards and westwards along the southern limit of the Town Council area to the eastern limit of electoral division No. 4.

West: By a line drawn from the last-mentioned point northwards along the castorn limit of electoral division No. 4 to the starting point of the northern limit of the division.

L. D.--B. 34/46. • M. L. A.-T. 51.

THE TOWN COUNCILS ORDINANCE, No. 3 OF 1946.

ORDER made by the Governor under sections 5 and 6 of the Town Councils Ordinance, No. 3 of 1946.

By His Excellency's command,

S. W. R. D. BANDARANAIKE,

· Mmister for Local Administration.

Colombo, March 23, 1946.

#### Order.

The Point Pedro Town Council shall consist of six members, and accordingly the twon for which the aforesaid Town Council is to be constituted under the Town Council's Ordinance, No. 3 of 1946, is hereby divided into the six electoral divisions defined in the Schedule hereto.

#### SCHEDULE.

#### Electoral Divisions of the Town of Point Pedro.

#### Electoral Division No. 1—Thambasetty.

North: By a line drawn from the western extremity of the northern limit of the Town Council area eastwards along the said limits to a point in prolongation of the centre line of the Drainage Channel road.

East: By a line drawn from the last-mentioned point southwards to the centre of the junction of the Kankesanturai-Point Pedro Main road and Drainage Channel road, thence by a line drawn southwards along the centre of the Drainage Channel road to the centre of the junction of Thambasettyroad and the by-lane leading to the house of Kanapathipillai Thambirajah, thence by a line drawn southwards along the centre of the said lane till it meets the southern limit of the Town Council area.

South: By a line drawn from the last-mentioned point westwards along the southern limit of the Town Council area to its western extremity.

West: By a line drawn from the last-mentioned point north-eastwards along the western limit of the Town Council area to the starting point of the northern limit of the division.

#### Electoral Division No. 2-Arthiady.

North : By a line drawn from the eastern extremity of the northern limit of electoral division No. 1 eastwards along the northern limit of the Town Council area to a point in prolonga-East: By a line drawn from the last-mentioned point.

southwards to the centre of the junction of the Kankesanturai-Point Pedro road and the Vinayaga-Mudaliyar road, thence by a line drawn southwards along the centre of the Vinayaga Mudaliyar road to the centre of the junction with Thambasetty road, thence by a line drawn wes wards along the centre of Thambasetty road to the centre of the junction with Konandi-kaladdy lane, thence by a line drawn southwards along the centre of the said lane till it meets the southern limit of the Town Council area.

South: By a line drawn from the last-mentioned point westwards along the southern limit of the Town Council area to the eastern extremity of the southern limit of electoral division No. 1.

West: By a line drawn from the last-mentioned point northwards along the eastern limit of electoral division No. 1 to the starting point of the northern limit of the division.

#### Electoral Division No. 3-Customs.

North: By a line drawn from the eastern extremity of the northern limit of electoral division No. 2 eastwards along the northern limit of the Town Council area to a point in prolonga tion of the eastern boundary of Thillaininratheni claimed by S. V. Gunanayagam.

East : By a line drawn from the last-mentioned point southwards and along the eastern boundary of Thillaininratheni claimed by S. V. Gunanayagam to the centre of Beach road, thence by a line drawn westwards along the centre of Beach road to the centre of the junction with First Cross street, thence by a line drawn southwards along the centre of the said street to the centre of the junction with the Point Pedro-Jaffna main road, thence by a line drawn southwards along the centre of the said road to the centre of the junction with Southern Marketroad.

South: By a line drawn from the last-mentioned point westwards along the centre of Southern Market road and Pathirakali Kovil lane to the centre of the junction with the Vinayaga-Mudaliyar road.

West: By a line drawn from the last-mentioned point northwards along the eastern boundary of electoral division No. 2 to the starting point of the northern limit of the division

#### Electoral Division No. 4-Ayanarkaladdy.

North: By a line drawn from the centre of the junction of the Vinayaga-Mudaliyar road and Pathirakali Kovil lane east-wards along the centre of the said lane to the centre of the junction with Nagalinga Mudaliyar lane, thence by a line drawn southwards along the centre of Nagalinga Mudaliyar lane to the centre of the junction with Pootharakoil lane, thence by a line drawn eastwards along the centre of Pootharakoil lane to the centre of the junction with the Point Pedro-Jaffna main road.

East: By a line drawn from the last-mentioned point southwards along the centre of the Point Pedro-Jaffna main

road till it meets the southern limit of the Town Council area. South : By a line drawn from the last-mentioned point westwards along the southern limit of the Town Council area to the eastern extremity of the southern limit of electoral division No. 2.

West.: By a line drawn from the last-mentioned point northwards, eastwards and again northwards along the eastern limit of electoral division No. 2 to the starting point of the northern limit of the division.

# Electoral Division No. 5-Theni.

1

North: By a line drawn from the eastern extremity of the North : By a line drawn from the eastern extremity of the northern limit of electoral division No. 3 eastwards along the northern limit of the Town Council area to a point in prolonga-tion of the centre line of 3rd Cross street. East : By a line drawn from the last-mentioned point southwards and along the centre of 3rd Cross street to the centre of the junction with the Point Pedro-Tumpalai road.

South : By a line drawn from the last-mentioned point westwards along the centre of the Point Pedro-Tumpalai road to the centre of the junction with the Point Pedro-Jaffna main road, thence by a line drawn southwards along the centre of the said road to the centre of the junction with Pootharakoil lane, thence by a line drawn westwards along the centre of the said lane to the centre of the junction with Nagalinga Mudaliyar lane.

West: By a line drawn from the last-mentioned point northwards along the centre of Nagalinga Mudaliyar lane to the centre of the junction with Pathirakali kovil lane, thence by a line drawn'eastwards and northwards along the southern and eastern limits of electoral division No. 3 to the starting point of the northern limit of the division.

#### Electoral Division No. 6-Temple.

North : By a line drawn from the eastern extremity of the northern limit of electoral division No. 5 eastwards along the

northern limit of the Town Council area to its castern extremity. East : By a line drawn from the last-meationed point southwards along the eastern limit of the Town Council area to its southern extromity.

South: By a line drawn from the last-mentioned point westwards and southwards along the southern limit of the Town Council area to the centre of the Point Pedro-Jaffna main road.

Council area to the centre of the Point Pedro-Jatina main road. West: By a line drawn from the last-mentioned point northwards along the contre of the Point Pedro-Jaffna main road to the centre of the junction with the Point Pedro-Tumpalai road, thence by a line drawn eastwards along the centre of the said road to the centre of the junction with 3rd Cross street, thence by a line drawn northwards along the eastern limit of electoral division No. 5 to the starting point of the northward mint of the division of the northern limit of the division.

#### L. D.-B. 42/46.

M. L. A.-T. 61.

THE TOWN COUNCILS ORDINANCE, NO. 3 OF 1946. ORDER made by the Governor under sections 5 and 6 of the Town Councils Ordinance, No. 3 of 1946.

By His Excellency's command,

S. W. R. D. BANDARANATKE,

Minister for Local Administration.

Colombo, March 23, 1946.

#### Order.

The Rambukkana Town Council shall consist of seven members, and accordingly the town for which the aforesaid Town Council is to be constituted under the Town Councils Ordinance, No. 3 of 1946, is hereby divided into the seven electoral divisions defined in the Schedule hereto.

#### SCHEDULE.

# Electoral Divisions of the Town of Rambukkana.

Electoral Division No. 1-Hurimaluwa.

North: By a line drawn from the western extremity of the northern limit of the Town Council area north-eastwards along the said limit to the centre of the iron bridge over the

Rambukkana Oya on the Rambukkana-Katupitiya road. East: By a line drawn from the last-mentioned point south-eastwards along the centre of the Rembukkana-Katupitiya road to the centre of the junction of the footrath with the said road near the Post Office, thence by a line drawn south-westwards along the centre of the footpath to the centre of the railway line.

South's By a line drawn from the last-mentioned point westwards along the centre of the railway line till it meets the western extremity of the southern limit of the Town Council area.

. West: By a line drawn from the last-mentioned point northwards along the western limit of the Town Council area to the starting point of the northern limit of the division.

#### Electoral Division No. 2-Mottappuliya.

North : By a line drawn from a point on the centre of the katupitiya road eastwards and south-eastwards along the village limit between Mottarpuliya (F. V. P. 110) and Diyasunnata (F. V. P. 108) till it meets the north-western corner of lot 32 in F. V. P. 108 (Diyasunnata Village).

conter of for 32 in F. V. F. too (Diyasimitata vinege). East: By a line drawn from the last-mentioned point southwards and eastwards along the said village limit to the centre of the Rambukkana-Karandupone road, thence by a line drawn south-westwards along the centre of the said road to the southern limit of the Town Council area.

South: By a line drawn from the last-mentioned point nor h-westwards along the southern limit of the Town Council area till it meets the centre of the footpath running through lot 8 in F. V. P. 112 (Kudagama).

West: By a line drawn from the last-mentioned point northwards along the southern limit of the Town Council area to the southern limit of electoral division No. 1, thence by a line drawn eastwards and northwards along the southern and eastern limits of electoral division 1 to the starting point of the northern limit of the division.

#### Electoral Division No. 3-Bazaar.

North : By a line drawn from a point on the village limit between Diyasunnata (F. V. P. 108) and Mottappuliya (F. V. P. 110) where the Rambukkana Ela meets it south-eastwards along the centre of the said Ela to the centre of eastwards along the centre of the said Ela on the Rambukkana-Karandupone road. East: By a line drawn from the last-mentioned point

south-westwards along the centre of the Rambukkana-Karandupone road till it meets the eastern limit of electoral division No. 2.

.

South: By a line drawn form the last-mentioned point westwards, northwards and again westwards along the eastern and northern limits of electoral division No. 2 to the southwestern corner of lot 37 (railway reservation) in F. V. P. 108 (Dıyasunnata Village).

West: By a line drawn from the last-mentioned point north-westwards along the northern limit of electoral division No. 2 to the starting point of the northern limit of the division.

#### Electoral Division No. 4-Eriyawa.

North : By a line drawn from the centre of the iron bridge over the Rambukkana Oya on the Rambukkana-Katupitiya road north-eastwards and south-eastwards along the northern limit of the Town Council area till it meets the centre of Dispensary road.

East: By a line drawn from the last-mentioned point southwards along the centre of the said road to the centre of the junction of the said road with Temple road. South : By a line drawn from the last-mentioned point.

vestwards and southwards along the centre of the dispensary road to the northern limit of electoral division No. 3, thence by a line drawn north-westwards along the said limit to its western extremity. West : By a line drawn from the last-mentioned point north-

westwards and north-eastwards along the northern limit of electoral division No. 2 and the eastern limit of electoral division No. 1 to the starting point of the northern limit of the division.

### Electoral Division No. 5-Diyasunnata.

North: By a line drawn from a point on the southern limit of electoral division No. 4 where the dispensary road takes a north-easterly turn near the dispensary eastwards along the said limit to the centre of the junction of the said road with Temple road.

East : By a line drawn from the last-mentioned point southeastwards along the centre of Temple road to the centre of the junction of the said road with the Rambukkana-Mawanella road.

South: By a line drawn from the last-mentioned point south-westwards along the centre of the Rambukkana-Mawanella road and the Rambukkana-Karandupone road to the northern limit of electoral division No. 3, thence by a line drawn north-westwards along the said limit till it meets the southern limit of electoral division No. 4. West: By a line drawn from the last-mentioned point

northwards along the southern limit of electoral division No. 4 to the starting point of the northern limit of the division.

#### Electoral Division No. 6-Kamburadeniya.

North : By a line drawn from a point on the north-eastern corner of lot 42 in F. V. P. 105 (Werellapota Village) eastwards along the northern limit of the Town Council area to its eastern extremity.

East: By a line drawn from the last-mentioned point south-eastwards along the eastern limit of the Town Council area till it meets the centre of the railway line.

South: By a line drawn from the last-mentioned point south-westwards along the eastern lmit of the Town Council area till it meets the village limit between Kamburadeniya (F. V. P. 109) and Diyasunnata (F. V. P. 108), thence by a line drawn south-westwards along the centre of the railway line to a point on the centre of the said railway line south-east of the centre of the junction of Temple road and the Rambukkana-Mawanella road.

West: By a line drawn from the last-mentioned point north-westwards to the centre of the said junction, thence by a line drawn north-westwards and northwards along the eastern limits of electoral divisions Nos. 5 and 4 to the northern limit of the Town Council area, thence by a line drawn northwards along the said limit to the starting point of the northern limit of the division.

#### Electoral Division No. 7-Madawala.

North: By a line drawn from a point on the centre of the junction of the Rambukkana-Mawanella road and the Rambukkana-Karandupone road north-eastwards along the southern limit of electoral division No. 5 to its eastern extremity, thence by a line drawn south-eastwards and north-eastwards along the western and southern limits of electoral division No. 6 to the eastern limit of the Town Council area, thence by a line drawn south-eastwards along the said limit to a distance of 5 chains.

• East; By a line drawn from the last-mentioned point southwards along the eastern limit of the Town Council area to its southern extremity.

South: By a line drawn from the last-mentioned point south-westwards along the southern limit of the Town Council area to the eastern limit of electoral division No. 2.

West: By a line drawn from the last-mentioned point north-eastwards along the eastern limits of electoral divisions Nos. 2 and 3 and the southern limit of electoral division No. 5 to the starting point of the northern limit of the division.

A 3

L. D.-B. 46/46. M. L. A.-T. 50.

THE TOWN COUNCILS ORDINANCE, No. 3 OF 1946. ORDER made by the Governor under sections 5 and 6 of the Town Councils Ordinance, No. 3 of 1946.

. By His Excellency's command, 🧹

# S. W. R. D. BANDARANAIKE,

# Minister for Local Administration.

Colombo, March 23, 1946.

#### Order.

The Passara Town Council shall consist of five members, and accordingly the town for which the aforesaid Town Council is to be constituted under the Town Councils Ordinance, No. 3 of 1946, is hereby divided into the five electoral divisions defined in the Schedule hereto.

### SCHEDULE.

#### Electoral Divisions of the Town of Passara.

Electoral Division No. 1-Weliwatta.

North : By a line drawn from the western extremity of the not thern limit of the Town Council area north-eastwards and eastwards along the said limit till it meets the centre of the

East: By a line drawn from the last-mentioned point southwards along the centre of the Uihele Kandura till it meets a point in line with the southern boundary of lot 245 in T. S. P. 39.

South: By a line drawn from the last-mentioned point westwards to the southern limit of the Town Council area, thence by a line drawn westwards and south-westwards along the said limit to its western extremity. West: By a line drawn from the last-mentioned point north-

westwards along the western limit of the Town Council area to the starting point of the northern limit of the division.

#### Electoral Division No. 2-Upper Bazaar South.

North : By a line drawn from the centre of the culvert over the Ulhele Kandura on the Badulla-Batticalca Public Works Department road eastwards along the centre of the said road to the centre of the culvert over the Galwatte Kandura.

East: By a line drawn from the last-mentioned point southwards and south-eastwards along the centre of the Galwatte Kandura till it meets the southern limit of the Town Council area.

South: By a line drawn from the last-mentioned point

westwards along the southern limit of the Town Council area till it meets the western boundary of the Ulhele Kandura. West: By a line drawn from the last-mentioned point northwards along the western boundary of the Ulhele Kandura till it meets the south-eastern corner of lot 245 in T. S. P. 39, thence by a line drawn eastwards to the centre of Ulhele Kandura thence by a line drawn northwards along the centre of the said Kandura to the starting point of the northern limit of the division.

### Electoral Division No. 3-Upper Bazaar North.

North: By a line drawn from the centre of the Ulhele Kandura on the northern limit of the Town Council area eastwards along the said limit till it meets the centre of Galwatte Kandura.

East: By a line drawn from the last-mentioned point southwards along the centre of the Galwatte Kandura to the centre of the culvert on the Badulla-Batticaloa Public Works Department road.

South: By a line drawn from the last-mentioned point westwards along the centre of the said Badulla-Batticaloa road till it meets the centre of the culvert over the Ulhele Kandura.

West: By a line drawn from the last-mentioned point northwards along the centre of the Ulhele Kandura to the starting point of the northern limit of the division.

#### Electoral Division No. 4-Lower Bazaar South.

North : By a line drawn from the centre of the culvert over the Galwatte Kandura on the said Badulla-Batticaloa road north-eastwards, south-eastwards and again north-eastwards along the centre of the said road till it meets the eastern limit of the Town Council area.

East: By a line drawn from the last-mentioned point south-eastwards, and southwards along the eastern limit of the Town Council area to its southern extremity.

South: By a line drawn from the last-mentioned point south-westwards, north-westwards, and again south-westwards along the southern limit of the Town Council area till it meets the centre of the Galwatte Kandura.

West: By a line drawn from the last-mentioned point north-westwards and northwards along the centre of the Galwatte Kandura to the starting point of the northern limit of the division.

#### Electoral Division No. 5-Lower Bazaar North.

North : By a line drawn from the centre of the Galwatte Kandura on the northern limit of the Town Council area north-eastwards, south-eastwards and again north-castwards along the said limit to its eastern extremity.

East : By a line drawn from the last-mentioned point southeastwards along the eastern limit of the Town Council area till it meets the centre of the said Badulla-Batticalea read.

South: By a line drawn from the last-mentioned point south-westwards, north-westwards and again south-west-wards along the centre of the said Badulla-Batticaloa road till it meets the centre of the culvert over the Galwatte Kandura.

West: By a line drawn from the last-mentioned point northwards along the centre of the Galwatte Kandura to the starting point of the northern limit of the division.

### L. D.-B. 36/46.

#### M. L. A.-T. 53.

THE TOWN COUNCILS ORDINANCE, No. 3 OF 1946. ORDER made by the Governor under sections 5 and 6 of the Town Councils Ordinance, No. 3 of 1946.

> By His Excellency's command, S. W. R. D. BANDARANAIKE, Minister for Local Administration.

Colombo, March 23, 1946.

#### Order.

The Rakwana Town Council shall consist of five members, and accordingly the town for which the aforesaid Town Council is to be constituted under the Town Councils Ordinance, No. 3 of 1946, is hereby divided into the five electoral divisions defined in the Schedule hereto.

#### SCHEDULE

#### Electoral Divisions of the Town of Rakwana.

Electoral Division No. 1---Alutparagoda.

North : By a line drawn from the western extremity of the northern limit of the Town Council area castwards along the Bulutota main road and thence in prolongation of the southern boundary of lot 20 in Villago Plan 699 to the centre of the said road.

East : By a line drawn from the last-mentioned point south-westwards along the centre of the Ratnapura-Bulutota main road to the centre of the junction with Collin's road and thence south-westwards along the centre of the said Ratnapura-Bulutota main road to a distance of 2 chains.

South: By a line drawn from the last-mentioned point south-westwards along the centre of the Rainapura-Bulutota main road as far as the southern limit of the Town Council area, thence by a line drawn north-westwards along the said limit to its western extremity. West: By a line drawn from the last-mentioned point

north-eastwards and north-westwards along the western limit of the Town Council area to the starting point of the northern limit of the division.

# Electoral Division No. 2-Rakwana North.

North : By a line drawn from the northern limit of the Town Council area at the southern corner of lot 20 in Village Plan 699 north-eastwards, south-eastwards and eastwards along the said limit as far as the eastern bank of the Ela (lot 261 in Village Plan 699),

East : By a line drawn from the last-mentioned point south-eastwards along the northern limit of the Town Council area as far as the centre of the Village Committee road to Godakawela, thence by a line drawn south-westwards along the centre of the said road to a distance of  $7\frac{1}{2}$  chains.

South: By a line drawn from the last-mentioned point south-westwards along the centre of the Village Committee road to Godakawela to the centre of its junction with the Hospital road, thence by a line drawn north-westwards along the centre of the Hospital road to a distance of 8 chains.

West : By a line drawn from the last-mentioned point northwestwards along the centre of the Hospital road to the centre of its junction with the Ratnapura-Bulutota mam road, thence by a line drawn north-eastwards along the centre of the said main road to a point in prolongation of the southern boundary of lot 20 m  $\hat{V}$ . P. 699, thence by a line drawn northwestwards along the said prolongation to the starting point of the northern limit of the division.

# Electoral Division No. 3.-Bazaar.

North : By a line drawn from a point on the eastern limit North: By a fine drawn from a point on the eastern limit of electoral division No. 1 in line with the western boundary of lot B 177 in P. P. 4955A north-eastwards along the said limit till it meets the western limit of electoral division No. 2. thence south-eastwards along the western and southern limits of electoral division No. 2 to the centre of the junction of Hospital road and the Village Committee road to Godakawela.

East: By a line drawn from the last-mentioned point south-westwards along the centre of Hospital road to the centre of its junction with Collin's road, thence by a line drawn north-westwards along the centre of Collin's road to the centre of its junction with the path leading to Rakwana Ganga, thence southwards along the centre of the said path to the southern limit of the Town Council area.

South : By a line drawn from the last-mentioned point north-westwards and south-westwards along the said limit till it mosts the southern limit of electoral division No. 1

West: By a line drawn from the last-mentioned point north-castwards along the southern and castorn limits of electoral division No. 1 to the starting point of the northern limit of the division

# Electoral Division No. 4 .--- Udahakadamundiya.

North : By a line drawn from the eastern limit of electoral North: By a fine drawn from the eastern finite of electoral division No. 3 at the centre of the junction of Collin's road with the path leading to Rakwana Ganga south-castwards along the said limit to the centre of the junction of Collin's road with Hospital road, thence by a line drawn southcastwards along the centre of the Hospital road and crossing Rakwana Ganga till it meets the wire fence at the eastern extremity of the said road, thence by a line drawn northeastwards along the said wire fence to the eastern limit of the Town Council area.

East: By a line drawn from the last-mentioned point south-castwards and southwards along the eastern limit of the Town Council area to its southern extremity

South : By a line drawn westwards and north-westwards along the southern limit of the Town Council area till it meets the eastern limit of electoral division No. 3.

West: By a line drawn from the last-mentioned point northwards along the eastern limit of electoral division No. 3 to the starting point of the northern limit of the division.

#### Electoral Division No 5.-Panagoda.

North : By a line drawn from the eastern extremity of the northern limit of electoral division No. 3 north-eastwards along the southern and eastern limits of electoral division No. 2 as far as the northern limit of the Town Council area, thence by a line drawn south-castwards along the northern limit of the Town Council area to its eastern extremity. East: By a line drawn from the last-mentioned

point south-westwards along the eastern lunit of the Town Council

area as far as the northern limit of electoral division No. 4. South : By a line drawn from the last-mentioned point south-westwards, north-eastwards and north-westwards along the northern limit of electoral division No. 4 as far as a point on the said limit 4 chains south of the centre of the junction of Collin's road and Hospital road.

West: By a line drawn from the last-mentioned point north-westwards along the northern limit of electoral division No. 4 to the eastern limit of clectoral division No 3, thence by a line drawn north-eastwards along the castern limit of electoral division No. 3 to the starting point of the northern limit of the division.

L. D.-B. 48/46. M. L. A.-T. 58. THE TOWN COUNCILS ORDINANCE, No. 3 OF 1946.

ORDER made by the Governor under sections 5 and 6 of the Town Councils Ordinance, No. 3 of 1946.

> By His Excellency's command, S. W. R. D. BANDARANAIKE. Minister for Local Administration.

> > 1

Colombo, March 23, 1946. e.

#### Order.

The Veyangoda Town Council shall consist of four members, and accordingly the town for which the aforesaid Town Council is to be constituted under the Town Councils Ordinance, No. 3 of 1946, is hereby divided into the four electoral divisions defined in the Schedule hereto.

#### SCHEDULE.

# Electoral Divisions of the Town of Veyangoda.

Electoral Division No. 1-Hiripitiya North.

North : By a line drawn from the western extremity of the northern limit of the Town Council area north-eastwards 7 chains north of the source of the Madakada Ela.

East: By a line drawn from the last-mentioned point south-eastwards along the northern limit of the Town Council area to the centre of the railway line, thence by a line drawn south-westwards along the centre of the railway line to the centre of the railway level crossing over the Negombo-Yatıyantota Public Works Department road.

South : By a line drawn from the last-mentioned point north-westwards along the centre line of the said Negombo-Yatiyantota road to the western limit of the Town Council area.

West: By a line drawn from the last-mentioned point north-westwards along the western limit of the Town Council area to the starting 'point of the northern limit of the division.

#### Electoral Division No. 2-Huripitiya South.

North : By a line drawn from the western extremity of the southern limit of electoral division No. 1 south-eastwards along the said limit to the centre of the rai way line.

East: By a line drawn from the last-mentioned point south-westwards along the centre of the railway line to the southern limit of the Town Council area. South: By a line drawn from the last-mentioned point

north-wostwards along the southern limit of the Town Council area to its western extremity. West: By a line drawn from the last-mentioned point

north-westwards along the western limit of the Town Council area to the starting point of the northern limit of the division.

# Electoral Division No. 3-Talgasmote.

North : By a line drawn from a point on the northern limit of the Town Council area at the centre of the railway line over the bridge eastwards along the said limit to its eastern extremity.

East: By a line drawn from the last-mentioned point southwards along the castern limit of the Town Council area to the centre of the said Negombo-Yatiyantota road.

South : By a line drawn from the last-mentioned point westwards along the centre of the said Negombo-Yatiyantota road to the centre of the railway level crossing.

West: By a line drawn from the last-mentioned point north-eastwards along the centre of the railway line to the starting point of the northern limit of the division.

#### Electoral Division No. 4-Pattalagedara.

North : By a line drawn from the western extremity of the southern limit of electoral division No. 3 eastwards along the said limit to the eastern limit of the Town Council area.

East: By a line drawn from the last-mentioned point southwards along the eastern limit of the Town Council area to its southern extremity.

South: By a line drawn from the last-mentioned point north-westwards and south-westwards along the southern limit of the Town Council area to the centre of the railway line.

West: By a line drawn from the last-mentioned point north-eastwards along the centre of the railway line to the starting point of the northern limit of the division.

L. D.-B. 35/46.

### M. L. A.-T. 52. THE TOWN COUNCILS ORDINANCE, No. 3 OF 1946.

ORDER made by the Governor under sections 5 and 6 of the Town Councils Ordinance, No. 3 of 1946.

## By His Excellency's command,

S. W. R. D. BANDARANAIKE,

Minister for Local Administration.

#### Colombo, March 23, 1946. Order.

The Polgahawela Town Council shall consist of seven members, and accordingly the town for which the aforesaid Town Council is to be constituted under the Town Councils Ordinance, No. 3 of 1946, is hereby divided into the seven electoral divisions defined in the Schedule hercto.

#### SCHEDULE.

#### Electoral Divisions of the Town of Polgahawela.

#### Electoral Division No. 1-Kulipitiya.

North: By a line drawn from a point at the centre of the railway line to Kandy at the railway level crossing on the main road to Kegalla eastwards along the centre of the said railway line to the eastern limit of the Town Council area.

East: By a line drawn from the last-mentioned point southwards along the eastern limit of the Town Council area to its southern extremity.

South and West: By a line drawn from the last-mentioned point north-westwards along the centre of the Polgahawela-Kegalla main road to the starting point of the northern limit of the division.

#### Electoral Division No 2-Polgahawela South.

North : By a line drawn from a point at the centre of the Polgahawela-Puhuriya cart road 12 chains north east from the point where the said road crosses the southern limit of the Town Council area north-eastwards along the centre of the said road to the centre of the junction with the Polgahawela-Kegalla road, thence by a line drawn south-castwards along the centre of the said road to the centre of the junction with the old road to Kegalla.

East: By a line drawn from the last-mentioned point south-eastwards along the centre of the Polgahawela-Kegalla road to the eastern extremity of the southern limit of the Town Council area.

South : By a line drawn from the last-mentioned point westwards along the southern limit of the Town Council area till it meets the centre of the Polgahawela-Puhuriya cart road,

West : By a line drawn from the last-mentioned point north-eastwards along the centre of the Polgahawela-Puhuriya cart road to the starting point of the northern limit of the division.

#### Electoral Division No. 3-Galbodagama.

North · By a line drawn from the landmark on the western limit of the Town Council area 4 chains 70 links north of the western extremity of the southern limit of the Town Council area north-eastwards along the western limit of the Town Council area to the centre of the foot-path which runs along the cdge of Dimbulepillewa bearing assessment No. 478 claimed by J. A. Kiribanda, thence by a line drawn southeastwards along the centre of the said foot-path to the centre of the junction with the Polgahawela-Alawwa main road, thence by a line drawn south-castwards along the centre of the foot-path which runs along the ridge of the paddy field called Andawalakotuwa bearing 'Assessment No. 3 claimed by H. P. Siyatuwa and others and through Asseddumepillewa bearing Assessment No. 615 claimed by D. T. Punchikira to the centre of the junction with the Polgahawela-Kurunegala mam road opposite the Police Station.

East : By a line drawn southwards and south-eastwards along the centre of the Polgahawcla-Kurunegala main road and the Polgahawcla-Kegalla main road crossing the railway line to the northern limit of electoral division No. 2.

South: By a line drawn from the last-mentioned point south-westwards along the northern and western limits of electoral division No. 2 to the southern limit of the Town Council area, thence by a line drawn westwards along the

said limit to its western extremity. West: By a line drawn from the last-mentioned point northwards along the western limit of the Town Council area to the starting point of the northern limit of the division.

#### Electoral Division No. 4-Polgahawela.

North : By a line drawn from a point on the western limit of the Town Council area in prolongation of the centre line of the cart road (dispensary road) eastwards through Udahawatta bearing Assessment No. 459A claimed by K. H. Siman Appuhami and Pittalakadewatta bearing Assessment No. 459 claimed by P. J. A. Karunaratne and others to the centre of the junction of the Polgahawela-Kurunegala main drawn eastwards along the centre of the said cart road to the centre of the railway line to Kurunegala. East: By a line drawn from the last-mentioned point

southwards and south-westwards along the centre of the railway line from Kurunegala to the centre of the Railway

line to Kandy at the junction of the said railway lines. South: By a line drawn from the last-mentioned point westwards along the centre of the railway line from Kandy as far as the centre of the railway level crossing on the main road to Kegalla, thence by a line drawn westwards along the centre of the said road as far as a point where the said road takes a turn towards the north.

West: By a line drawn from the last-mentioned point northwards and north-westwards along the eastern and northern limits of electoral division No. 3 to the western limit of the Town Council area, thence by a line drawn northeastwards along the said limit to the starting point of the northern limit of the division.

# Electoral Division No. 5-Polgahawela North.

North : By a line drawn from a point on the western limit of the Town Council area in prolongation of the centre line of the Village Committee road leading from Madalagama east wards through Guruwanadeniyewatta bearing Assessment No. 443 claimed by N. S. Sokkalingam Chettiyar to the centre of the junction of the Polgahawela-Kurunegala road and the said Village Committee road, thence by a line drawn eastwards along the centre of the said Village Committee road to the eastern limit of the Town Council area.

East: By a line drawn from the last-mentioned point southwards along the eastern limit of the Town Council area to the northern limit of the electoral division No. 1.

South: By a line drawn from the last-mentioned point westwards along the northern limit of electoral division No. 1 to the eastern limit of electoral division No. 4.

West: By a line drawn from the last-mentioned point north-castwards, northwards and westwards along the eastern and northern limits of electoral division No. 4 to the western limit of the Town Council area, thence by a line drawn northeastwards and northwards along the said limit to the starting point of the northern limit of the division.

#### Electoral Division No. 6-Godawela.

North : By a line drawn from a point on the western limit of the Town Council area at the centre of the Ela which runs along the edge of Hewanewatta bearing Assessment No. 3 claimed by M. L. M. Thajudeen eastwards along the centre of the said Ela and crossing the Polgahawela-Kurunegala road through culvert No. 11/3 to the ridge of Ihalawelckumbura

No. 4

.

bearing Assessment No. 116 claimed by P. Punchi Appuhami thence by a line drawn castwards along the ridge of the said kumbura and through Madugastennowatta bearing Assessment No. 113 claimed by A. Abraham Kangany to the castorn limit of the Town Council area.

East: By a line drawn from the last-mentioned point southwards along the eastern limit of the Town Council area till it meets the northern limit of electoral division No. 5.

South : By a line drawn from the last-mentioned point westwards along the northern limit of electoral division No. 5 till it meets the western limit of the Town Council area.

West: By a line drawn from the last-mentioned point northwards along the western limit of the Town Council area to the starting point of the northern limit of the division.

#### Electoral Division No. 7-Bandawa.

North : By a line drawn from the western extremity of the northern limit of the Town Council area south-eastwards along the said limit to the eastern limit of the Town Council area

East: By a line drawn from the last-mentioned point southwards along the eastern limit of the Town Council area till it meets the northern limit of electoral division No. 6.

South : By a line drawn from the last mentioned point westwards along the northern limit of electoral division No. 6 to the western limit of the Town Council area.

West: By a line drawn from the last-mentioned point northwards along the western limit of the Town Council area to the starting point of the northern limit of the division.

#### L. D.-B. 41/46.

M. L. A.-T. 60.

THE TOWN COUNCILS ORDINANCE, NO. 3 OF 1946. ORDER made by the Governor under sections 5 and 6 of the Town Councils Ordinance, No. 3 of 1946.

By His Excellency's command,

S. W. R. D. BANDARANAIKE, Minister for Local Administration.

Colombo, March 23, 1946.

#### Order.

The Welimada Town Council shall consist of five members, and accordingly the town for which the aforesaid Town Councilis to be constituted undor the Town Councils Ordinance, No. 3 of 1946, is hereby divided into the five electoral divisions defined in the Schedule hereto.

#### SCHEDULE.

### Electoral Divisions of the Town of Welimada.

Electoral Division No. 1-Wellawatta.

North : By a line drawn from the western extremity of the northern limit of the Town Council area eastwards and southeastwards and north-eastwards along the said limit to its eastern extremity.

East: By a line drawn from the last-mentioned point area to the centre of the cart road leading to Braughing Estate, thence by a line drawn southwards, westwards and again southwards along the centre of the said road to the centre of the junction with the Welimada-Kirklees road, thence by a line drawn south-eastwards along the centre of the said road to the centre of the eastern end of the bridge over the Doolgolle Oya, thence by a line drawn south-west-wards along the centre of the said bridge-to the centre of the main road to Badulla.

South: By a line drawn from the last-mentioned point westwards and southwards along the centre of the main road to Badulla to the centre of the junction with the road leading to Uva Benhead Estate, thence by a line drawn southwards to the edge of the said main road, thence by a line drawn west-wards, northwards, north-westwards and south-westwards along the southern limit of the Town Council area to its western extremity.

West: By a line drawn from the last-mentioned point northwards along the western limit of the Town Council Area to the starting point of the northern limit of the division.

#### Electoral Division No. 2—Pattiyamedawatta.

North : By a line drawn from a point at the centre of the road leading to Braughing Estate in prolongation of the eastern boundary of lot 406 in Supplement No. 1 to F. V. P. 388 eastwards and northwards along the centre of the said road to the eastern limit of the Town Council area, thence by a line drawn south-eastwards along the said limit to the centre of the Doolgolle Oya. East: By a line drawn from the last-mentioned point

southwards along the eastern limit of the Town Council area to a point 3 chains east of the centre of the confluence of the Doolgolle Oya with the Galpotte Kandura. South: By a line drawn from the last-mentioned point westwards and north-westwards along the centre of the Dool-

golle Oya to the centre of the bridge on the Welimada-Kirklees road over the said Oya.

. -

West: By a line drawn from the last-mentioned point northwards and north-westwards along the eastern limit of the electoral division No. 1 to the starving point of the northern limit of the division.

#### Electoral Division No. 3-Welimada East.

North : By a line drawn from the wostern extremity of the southern limit of electoral division No. 2 south-castwards along the said limit till it meets the eastern limit of the Town Council area.

East: By a line drawn from the last mentioned point southwards along the eastern limit of the Town Council area to its southern extremity.

South: By a line drawn from the last-mentioned point south-westwards along the southern limit of the Town Council area to the landmark at the south-western corner of lot 41 in T. S. P. P. 38 (Bus Stand). West: By a line drawn from the last-mentioned point

northwards, north-eastwards and again northwards along the southern limit of the Town Council area to the centre of the Southern limit of the fown council area to the centre of the Gansabhawa path loading from Kalangomuwa near the north-western corner of lot 61 in T. S. P. P. 38, thence by a line drawn castwards along the centre of the said path to the centre of the junction with the main road to Badulla, thence by a line drawn north-westwards along the centre of the said road to a point in line with the western end of the bridge over the Doolgolle Oya on the Welmada-Kirklees road, thence by a line drawn north-westwards along the centre of the said bridge to the starting point of the northern limit of the division.

#### Electoral Division No. 4-Bazaar.

North: By a line drawn from a point in the centre of the Nuwara Eliya-Badulla road in prolongation of the western boundary of lot 80 in T. S. P. P. 38 (mosque) south-castwards along the centre of the said road to the centre of the junction with the Gansabhawa path leading from Kelangomuwa.

East : By a line drawn from the last-mentioned point southwestwards along the centre of the Gansabhawa path leading from Kelangomuwa to the southern limit of the Town Council area near the north-western corner of lot 61 in T. S. P. P. 38, thence by a line drawn south-westwards along the said limit as far as a point in line with the outer boundary of lot 65 in T. S. P. P. 38. South: By a line drawn from the last-mentioned point

area to the south-western corner of lot 80 in T. S. P. P. 38

(mosque). West: By a line drawn from the last-mentioned point north-eastwards along the western boundary of lot 80 in T. S. P. P. 38 (mosque) to the starting point of the northern limit of the division.

# Electoral Division No. 5-Welimada West.

North : By a line drawn from a point at the centre of the Nuwara Eliya-Badulla road east of the south-western corner of lot 2 in T. S. P. P. 38 eastwards along the centre of the said road to the northern extremity of the western limit of electoral division No. 4.

East: By a line drawn from the last-mentioned point south-westwards along the western limit of the electoral

division No. 4 to the southern limit of the Town Council area. South : By a line drawn from the last-mentioned point westwards and southwards along the southern limit of the Town Council area to the southern limit of electoral division No. 1.

West: By a line drawn from the last-mentioned point northwards along the southern limit of electoral division No. 1 to the starting point of the northern limit of the division.

L. D.-B. 39/46. M. L. A.-T. 57.

THE TOWN COUNCILS ORDINANCE, No. 3 OF 1946.

ORDER made by the Governor under sections 5 and 6 of the Town Councils Ordinance, No. 3 of 1946.

By His Excellency's command,

S. W. R. D. BANDARANAIKE,

Minister for Local Administration. Colombo, March 23, 1946.

Order.

....

The Vavuniya Town Council shall consist of six members, and accordingly the town for which the aforesaid Town Council is to be constituted under the Town Councils Ordi-nance, No. 3 of 1946, is hereby divided into the six electoral divisions defined in the Schedule hereto.

#### SCHEDULE.

# Electoral Divisions of the Town of Vavuniya.

# Electoral Division No. 1-Kudiyiruppu.

North : By a line drawn from the western extremity of the northern limit of the Town Council area south-eastwards along the said limit to its eastern extremity.

East: By a line drawn from the last-mentioned point south-eastwards and southwards along the eastern limit of

the Town Council area till it meets the northern boundary of Madukande Ela, thence by a line drawn westwards and southwards along the eastern boundary of Vavuniyakulam Tank (lot 163 in V. P. 66) till it meets the northern village limit of Sinnapputukkulam villago (V. P. 68). South: By a line drawn from the last-mentioned point westwards southwards north-westwards and again west.

westwards, southwards, north-westwards and again west wards along the southern boundary of Vavuniyakkulam Tank (lot 163 in V. P. 66) till it meets the Vavuniya-Trincomalee road at the north western corner of lot 457 in V. P. 66, thence by a line drawn westwards to the centre of the said road, thence by a line drawn north-westwards along the centre of the said road to the centre of the junction with Kudiyiruppu road, thence by a line drawn northwards along the centre of Kudiyuruppu road to the centre of the junction with the tank road, thence by a line drawn northwestwards along the centre of the tank road, thence by a line drawn north-westwards along the centre of the junction with the Jaffna-Vavuniya road, thence by a line drawn north-westwards along the centre of the said road to the centre of the junction with Mannar road, thence by a line drawn westwards along the centre of Mannar road till it meets the centre of the railway line.

West: By a line drawn from the last-mentioned point north-westwards along the centre of the railway line till it meets the western limit of the Town Council area, thence by a line drawn northwards and north-eastwards along the said limit to the starting point of the northern limit of the division.

#### Electoral Division No. 2-Bazaar

North : By a line drawn from the western extremity of the southern limit of the electoral division No. 1 eastwards and south-eastwards along the said limit till it meets the centre of the junction of Tank road and Kudiyiruppu road.

East: By a line drawn from the last-mentioned point southwards and south-eastwards along the southern limit of electoral division No. 1 and along the centre of the Vavuniya-Trincomalec road to the centre of the junction with Bazaar road, thence by a line drawn south-westwards along the centre of Bazaar road to the centre of the junction with Kandaswamy Kovil road.

South : By a line drawn from the last-mentioned point westwards along the centre of the Kandaswamy Kovil road and the Railway Approach road to the centre of the railway line

West: By a line drawn from the last-mentioned point northwards along the centre of the railway line to the starting point of the northern limit of the division:

#### Electoral Division No. 3-Irampaikkulam.

North: By a line drawn from a point on the southern limit of electoral division No. l at the centre of the Vavuniya-Truncomalee road near the north-western corner of lot 457 in V. P. 66 eastwards, south-eastwards, northwards and again eastwards along the said limit as far as the landmark at the north-eastern corner of lot 470 (reservation for path) in V. P. 66.

East: By a line drawn from the last-mentioned point southwards along the eastern boundary of lot 470 (reservation for path) in V. P. 66 to the northern village limit of Sinnapputukkulam V. P. 68, thence by a line drawn westwards and southwards along the northern and western limits of the said village crossing the Vavuniya-Trincomalee road as far as a point on the eastern boundary of the Marudankulam-Irampaikulam road east of the northern corner of lot 51 P. 67, thence by a line drawn westwards across the said road to the northern corner of the said lot, thence by a line drawn south-westwards along the southern limit of the Town Council area till it meets the eastern boundary of Irampaikkulam tank (lot 54 in V. P. 67).

South: By a line drawn from the last-mentioned point westwards, northwards and again westwards along the southern limit of the Town Council area as far as the south-eastern corner of lot 421 in V. P. 66. West: By a line drawn from the last-mentioned point north-eastwards along the eastern boundary of lot 421 in

V. P. 66 and along the centre of Susappillayarkulam Aru as far as the northern boundary of the bund of Susappillayar-kulam Tank (abandoned), thence by a line drawn eastwards to the centre of the toe of cemetery road, thence by a line to the centre of the toe of centerey road, there by a fine drawn north-eastwards along the centre of centery road and Bazaar road to the centre of the junction with the Vavuniya-Trincomalee road, thence by a line drawn north-westwards along the centre of the Vavuniya-Trincomalee road to the starting point of the northern limit of the division.

#### Electoral Division No. 4-Susappillayarkulam.

North : By a line drawn from the western extremity of the southern limit of the electoral division No. 2 eastwards along the said limit till it meets the western limit of electoral division No. 3.

East: By a line drawn from the last-mentioned point south-westwards along the western limit of electoral division No. 3 as far as the southern limit of the Town Council area.

South : By a line drawn from the last-mentioned point westwards and north-westwards along the southern limit of the Town Council area till it meets the centre of the railway line.

West: By a line drawn from the last-mentioned point northwards along the centre of the railway line to the starting point of the northern limit of the division.

#### Electoral Division No. 5—Vayiravar Puliyankulam.

North : By a line drawn from a point on the western limit of the Town Council area where it crosses the railway line south-eastwards along the centre of the railway line till it meets the centre of Mannar road.

East: By a line drawn from the last-mentioned point southwards along the centre of the railway line to the southern limit of the Town Council area. South : By a line drawn from the last-mentioned point

westwards along the southern limit of the Town Council

area to its western extremity. West: By a line drawn from the last-mentioned point northwards along the western limit of the Town Council area to the starting point of the northern limit of the division.

#### Electoral Division No. 6.—Sinnapputukkulam.

North: By a line drawn from the north-western corner of Sinnapputukulam Village (V. P. 68) eastwards along the northern limit of the said village till it meets the eastern limit of electoral division No. 1, thence by a line drawn northwards and eastwards along the said limit till it meets the eastern limit of the Town Council area, thence by a line drawn eastwards and north-eastwards along the said limit as far as the eastern boundary of the Vavuniya-Mamaduwa road. East: By a line from the last-mentioned point southwards

along the eastern limit of the Town Council area to its southern

along the castorn many extremity. South: By a line drawn from the last-mentioned point westwards along the southern limit of the Town Council area till it meets the Marudankulam-Irampaikulam road. West: By a line drawn from the last-mentioned point area till it meets the eastern limit of electoral division No. 3, thence by a line drawn northwards along the said limit to the starting point of the northern limit of the division.

#### L. D.-B. 27/46. M. L. A.-T. 37.

THE TOWN COUNCILS ORDINANCE, No. 3 of 1946.

ORDER made by the Governor under sections 5 and 6 of the Town Councils Ordinance, No. 3 of 1946.

> By His Excellency's command, S. W. R. D. BANDARANAIKE,

Minister for Local Administration.

#### Colombo, March 23, 1946

Order.

The Beliatta Town Council shall consist of three members, and accordingly the town for which the aforesaid Town Council is to be constituted under the Town Councils Ordinance; No. 3 of 1946, is hereby divided into the three electoral divisions defined in the Schedule hereto.

#### SCHEDULE.

Electoral Divisions of the Town of Beliatta.

#### Electoral Division No. 1-Beliatta East.

North; By a line drawn from a point on the western boundary of Walasmulla-Dickwella road about one cl:sin north of the north-eastern corner of lot 157 in Final Village Plan No. 291 eastwards, south-eastwards and again eastwards along the northern limit of the Town Council area to its

eastern extremity. East: By a line drawn from the last-mentioned point southwards along the eastern limit of the Town Council area till it meets the centre of the road leading to Tangalla.

South: By a line drawn from the last-mentioned point north-westwards along the centre of the road leading to Tangalla to the centre of the junction with the road leading to Walasmulla (Beliatta junction).

West: By a line drawn from the last-mentioned point northwards along the centre of the road leading to Walasmulla to a point in line with the northern boundary of the path running through lot 158 in Final Village Plan. 291, thence by a line drawn westwards across the road to the western boundary of the said road, thence by a line drawn northwards along the western boundary of the said road to the starting point of the northern limit of the division.

#### Electoral Division No. 2-Beliatta West.

North : By a line drawn from the western extremity of the northern limit of the Town Council area eastwards along the said limit till it meets the western boundary of the road leading to to Walasmulla, thence by a line drawn eastwards to the centre of the said road.

East: By a line drawn from the last-mentioned point southwards along the western limit of electoral division No. 1 to the centre of the Beliatta junction, thence by a line drawn southwards along the centre of the road leading to Dickwella to the centre of the junction with the road leading to Getamanna.

البر

. 11.

South: By a line drawn from the last-mentioned point westwards along the centre of the road leading to Gotamanna to the western limit of the Town Council area

West: By a line drawn from the last-mentioned point northwards along the western limit of the Town Council area to the starting point of the northern limit of the division.

#### Electoral Division No. 3-Kahatagahawela.

North : By a line drawn from the western extremity of the southern limit of electoral division No. 2 castwards and northwards along the southern and eastern limits of the said division and south-castwards along the southern limit of electoral division No. 1 to the castern limit of the Town Council area.

East: By a line drawn from the last-mentioned point southwards along the eastern limit of the Town Council area to its southern extremity.

South: By a line drawn from the last-montioned point westwards along the southern limit of the Town Council area to its western extremity.

West: By a line drawn from the last-mentioned point northwards along the western limit of the Town Council area  $\mathbf{t}$  o the starting point of the northern limit of the division.

L. D.--B. 38/46.

M. L. A.-T. 56.

THE TOWN COUNCILS ORDINANCE, No. 3 OF 1946.

ORDER made by the Governor under sections 5 and 6 of the Town Councils Ordinance, No. 3 of 1946.

> By His Excellency's command, S. W. R. D. BANDARANAIRE, Minister for Local Administration.

Colombo, March 23, 1946.

#### Order.

The Valvettitural Town Council shall consist of five members, and accordingly the town for which the aforesaid Town Council is to be constituted under the Town Councils Ordinance, No. 3 of 1946, is hereby divided into the five electoral divisions defined in the Schedule hereto.

#### SCHEDULE.

### Electoral Divisions of the Town of Valvettiturai.

Electoral Division No. 1-Koiladivadi

North : By a line drawn from the western extremity of the northern limit of the Town Council area eastwards along the said limit to a point in line with the centre of Junction lane.

East: By a line drawn from the last-montioned point southwards to the centre of Junction lane, thence by a line drawn southwards along the centre of the said lane to the centre of the junction with the Kankesanturai-Point Pedro main road.

South: By a line drawn from the last-mentioned point westwards along the centre of the Kankesanturai-Point Pedro main road to the western limit of the Town Council

West: By a line drawn from the last-mentioned point northwards along the western limit of the Town Council area to the starting point of the northern limit of the division.

#### Electoral Division No. 2-Customs.

North : By a line drawn from the eastern extremity of the northern limit of electoral division No. 1 eastwards along the northern limit of the Town Council area to its castern extremity.

East: By a line drawn from the last-mentioned point southwards along the eastern extremity of the Town Council area to the centre of the Kankesanturai-Point Pedro main road.

South: By a line drawn from the last-mentioned point south-westwards and westwards along the centre of the Kankesanturai-Point Pedro main road to the eastern limit of electoral division No. 1.

West: By a line drawn from the last-mentioned point northwards along the eastern limit of electoral division No. 1 to the starting point of the northern limit of the division.

#### Electoral Division No. 3-Bazaar.

North : By a line drawn from the western extremity of the southern limit of electoral division No. 2 eastwards and northeastwards along the said limit to the eastern limit of the Town Council area.

East: By a line drawn from the last-mentioned point southwards and south-westwards along the eastern limit of the Town Council area till it meets the village limit of Valvetti.

the Town Council area till it meets the village limit of valueti. South : By a line drawn from the last-mentioned point south-westwards along the village limit of Valuetti to the centre of the Valuettiturai.Jaffna road. West : By a line drawn from the last-mentioned point north-westwards along the centre of the Valuettiturai.Jaffna road to the starting point of the northern limit of the division.

#### Electoral Division No. 4--Temple.

North : By a line drawn from a point at the centre of the Kankesanturai-Point Pedro main road where it meets the southern village limit of Valvettiturai about 24 chains east of the western limit of the Town Council area, castwards along the centre of the Kankesantural-Point Pedro main road to the western limit of electoral division No. 3.

East. By a line drawn from the last-mentioned point south-eastwards along the western limit of electoral division No. 3 to its southern extremity.

South and West: By a line drawn from the last mentioned point westwards and north-westwards along the southern village limit of Valvottitural to the starting point of the northern limit of the division.

#### Electoral Division No. 5-Veril.

North : By a line drawn from the western extremity of the southern limit of electoral division No. 1 castwards along the said limit, south-eastwards and eastwards along the western and southern limits of cleetoral division No. 4 and north-eastwards along the southern limit of electoral division No. 3 to the eastern limit of the Town Council area.

East: By a line drawn from the last-mentioned point south-westwards along the eastern limit of the Town Council area to its southern extremity, thence by a line drawn west-wards and south-westwards along the southern limit of the Town Council area as far as a point on the eastern boundary of Sekandy lane in line with the southern boundary of Arasady lane.

South · By a line drawn from the last-mentioned point north-westwards along the southern limit of the Town Council

area to its western extremity. West  $\cdot$  By a line drawn from the last-mentioned point north-castwards along the western limit of the Town Council area to the starting point of the northern limit of the division.

#### L. D.-B. 11/46. M. L. A.-BA. 583/13. THE URBAN COUNCILS ORDINANCE.

#### Property Rate for 1946.

IT is hereby notified that the Anuradhapura Urban Council has, under section 173 (1) of the Urban Councils Ordinance, No. 61 of 1939, and with the approval of the Governor given by virtue of the powers vested in him by that section, imposed for the year 1946, a rate of 18 per centum on the annual value of all immovable property situated within the town of Anuradhapura, payable in four equal instalments on March 31, June 30, September 30, and December 31, respectively.

> S. W. R. D. BANDARANAIKE, Minister for Local Administration.

Colombo, March 23, 1946.

AV 2/46. L. D.-B. 69/43.

· THE EDUCATION ORDINANCE.

REGULATION made by the Executive Committee of Education under section 32 of the Education Ordinance, No. 31 of 1939, approved by the State Council and ratified by the Governor

C. W. W. KANNANGARA, Minister for Education.

Colombo, 20th March, 1946.

#### Regulation.

The Code of Regulations for Assisted Vernacular and Bilingual Schools published in the Supplement to Gazette No. 7,722 of July 12, 1929, is hereby amended in Regulation 67c (inserted by regulation published in Gazette No. 9,264 of April 28, 1944) by the addition at the end thereof, of the following paragraph :---

"For initial expenses in the purchase of equipment a rant of an amount not exceeding Rs. 100 and not exceeding the sum actually spent for the purpose may be paid to a school of Kandyan Dancing.".

L. D.-B. 69/43.

AV 3/46.

THE EDUCATION ORDINANCE. REGULATION made by the Executive Committee of Education under section 32 of the Education Ordinance, No. 31 of 1939, approved by the State Council and ratified by the Governor.

C. W. W. KANNANGARA. Minister for Education,

Colombo, 20th March, 1946

#### Regulation.

The Code of Regulations for Assisted Vernacular and Bilingual Schools published in the Supplement to Gazette No. 7,722 of July 12, 1929, is amended in regulation 84, inserted by Regulation published in Gazette No. 9,344 of AV 4/46.

AV 5/46.

December 15, 1944, by the substitution for the words "(b)The Pundit Examination of the Oriental Studics Society; or of the words "(b) The Pundit Examination of the Jaffna Oriental Studies Society or the Madura Tamil Sangam, or ".

L. D --- B. 69/43.

# THE EDUCATION ORDINANCE.

REGULATION made by the Executive Committee of Education under section 32 of the Education Ordinance, No. 31 of 1939, approved by the State Council and ratified by the Governor.

#### C. W. W. KANNANGARA, Minister for Education.

Colombo, 20th March, 1946.

#### . Regulation.

The Code of Regulations for Assisted Vernacular and The Code of Regulations for Assisted Vernatular and Bilingual Schools published in the Supplement to Gazette No. 7,722 of July 12, 1929, as amended by Regulation pub-lished in Gazette No. 9,316 of October 6, 1944, is hereby further amended in Appendices B, C, and D thereof, by the substitu-tion for the words "Teachers holding pre-medical Certificates or Inter Arts, Inter Science, Inter Commerce or Inter Econoor inter Arts, inter Science, inter Commerce or Inter Econo-mics Certificates of the University of London and appointed before October 7, 1944", whorever those words occur collect-ively in any of those Appendices of the words "Teachers who have passed an Intermediate Examination of the University of London".

# L. D.-B 69/43.

#### THE EDUCATION ORDINANCE.

**REGULATION** made by the Executive Committee of Education under section 32 of the Education Ordinance, No. 31 of 1939, approved by the State Council and ratified by the Governor by virtue of the powers vested in him by the said section.

#### C. W. W. KANNANGARA Colombo, 20th March, 1946

#### Minister for Education.

#### Regulation.

The Code of Regulations for Assisted Vernacular and Bilingual Schools published in the Supplement to Gazette No. 7,722 of July 12, 1929, is hereby amended as follows :---

- In regulation 16 (b) as amended by regulation published in *Gazette* No. 9,179 of October 8, 1943, by the substitution for the expression "5 years" wherever (2) in regulation 38A (inserted by regulation published m Gazette No. 7,860 of June 12, 1931, and amended by
- regulation published in Gazette No. 8,082 of October 5, 1934, and erroneously referred to in the last-mentioned regulation as Clause 39A), by the substitution, in condition (1), for all the words and figures from

"(a) Pupils who are under 5 years" to "school year", of the words and figures "(a) Pupils who are under 4 years and 9 months of age, and pupils who on the first day of the school year are over 18 years of age.".

#### AE 3/46.

THE EDUCATION ORDINANCE. REGULATION made by the Executive Committee of Education under section 32 of the Education Ordinance, No. 31 of 1939, approved by the State Council and ratified by the Governor.

C. W. W. KANNANGARA, Minister for Education. Colombo, 20th March, 1946.

### Regulation.

Hegulation. The Code of Regulations for Assisted English Schools published in the Supplement to Gazette No. 7,728 of August 16, 1929, is hereby amended in Appendices<sup>4</sup>A, B and C (as amended by regulation published in Gazette No. 9,316 of October 6, 1944), by the substitution in each of those Appendices, for the words "Teachers holding pre-medical certificates or Inter-Arts, Inter-Science, Inter-Commerce, or Inter-Econo-mics Certificates of the University of London and appointed before October 7, 1944." of the words "Teachers who have passed an Intermediate Examination of the University of London.". London.".

### L. D.-B. 68/43.

L. D.-B. 68/43.

#### THE EDUCATION ORDINANCE.

REGULATION made by the Executive Committee of Education under section 32 of the Education Ordinance, No. 31 of 1939, approved by the State Council and ratified by the Governor by virtue of the powers vested in him by the weid continue. the said section. C. W. W. KANNANGARA,

Colombo, 20th March, 1946. Minister for Education.

#### Regulation.

The Code of Regulations for Assisted English Schools. published in the Supplement to Gazette No. 7,728 of August 16, 1929, is hereby amended as follows :--

- (1) in regulation 14 (b), as amended by regulation published in Gazette No. 9,179 of October 8, 1943, by the substitution, for the expression "5 years" wherever that expression occurs therein, of the expression "4 years and 9 months"; and
  (2) in regulation 30A (inserted by regulation published in Gazette No. 7,860 of June 12, 1931, and amended by regulation published in Gazette No. 8,082 of October 5, 1924, and expression with read to make the procession.
  - 1934, and erroneously referred to in the last-mentioned 1934, and erroneously referred to in the last mentioned regulation as clause 31A), by the substitution, in condition (2) (b), for all the words and figures from "(a) Pupils who are under 5 years" to "school year.", of the words and figures "(a) Pupils who are under 4 years and 9 months of age, and pupils who on the first day of the school year are over 19 years of age.".

# . THE MINES AND MACHINERY PROTECTION ORDINANCE, 1896.

NOTICE is hereby given under the provisions of rule 7 of the rules made under section 4 of the Mines and Machinery Protection Ordinance, 1896, and published in *Gazette* No. 7,553 of October 29, 1926, that licences to issue (a) certificate as to the fitness of boilers and the competency of persons in charge thereof, and (b) certificates as to the compliance of factories with the safeguards set out in rule 1 of the said rules, have been granted to the persons named in the subjoined lists.

Ministry of Labour, Industry and Commerce, I. X. PEREIRA, Colombo, March 20, 1946. Acting Minister for Labour, Industry and Commerce. List A.

List of Persons to whom Licences have been granted under "The Mines and Machinery Protection Ordinance, 1896" for the purpose of issuing Certificates as to the fitness of Boilers and the Competency of Persons in charge thereof.

#### Address. Date of Issue of Licence. Name. Government Factory, Kolonnawa Abeyasekera, W. D. M. January 30, 1941 .. April 10, 1928 May 31, 1927 February 18, 1929 August 22, 1932 Admiralty Overseer Armitage, Norman Baker, D. M. Bonar, James Colombo ... Theresia Estate, Bogawantalawa . . . Messrs. Bonar & Co., Ltd., P. O. Box 41, Colombo Messrs. Bonar & Co., 15, Morgan road, Slave Island ... Inspecting Factory Engineer, Government Factory, Kolonnawa . . ۰. • • Chapman, Q. S. Claessen, J. G. Colm Thome, W. May 24, 1943 • • Government Factory, Kolonnawa Government Factory, Kolonnawa Messrs. Colun Thome & Co., Ltd., Galle Wellawatta Spunning & Weaving Mills, Havelock road, Colombo Colombo Port Commission . . June 14, 1940 . March 27, 1911 Damkevala, A. E. December 11, 1942 • • Deputy Mechanical Superin-February 15, 1945 đent Dick, John Duckworth, C. W. H. Messrs. Bonar & Co., 15, Morgan road, Slave Island . January 3, 1943 86th lane, Thimbirigasyaya, Colombo . February 24, 1903 R. N. Yard, Trincomalee Electrical Engineer . . December 29, 1941 Foreman Boilersmith and Ship Colombo Port Commission February 15, 1945 Repairer Messrs. Walker & Greig, Ltd., Colombo Messrs. H. W. Hammond & Co., P. O. Box 143, Times building, Colombo Forsyth, J. D. Hammond, H. W. February 18, 1929 . . September 23, 1921 Hoare, H. J. Messrs. Hoare & Co., Ltd., Colombo May 31, 1927 • •

· AE 4/46.

Namo		Address.		Date of Issue of Licence.
Keylock, A. G.		Ceylon Government Railway, Ratmalana, Mt. Lavinia		July 19, 1935
Landreth, J.		Messrs. Walker Sons & Co., Ltd., Talawakele		November 29, 1945
Mackay, G. M.		The Coylor Coconut Industries, Ltd., Mirigama		April 21, 1936
Mechanical Superintender	nt.	Colombo Port Commission		February 15, 1945
Novin, W. A.		P. O. Box No. 220, Colombo	• •	Decomber 11, 1945
Norman, J. M.	• •	Messrs. Walker Sons & Co., Ltd., Talawakele		June 19, 1934
Peake, F. O.	• •	Messrs. Walker Sons & Co., Ltd., Galle		- July 14, 1927
Putnam, P. F.	• •	Mossrs. Walker Sons, & Co., Ltd., Colombo		April 18, 1929
Samarawickrema, O. D.		Junior Assistant, Factory Engineer, Kolonnawa		December 18, 1944
Smith, T. E. R.		Messrs. The Colombo Commercial Company, Ltd., Colombo		August 23, 1927
Spilman, B. D.		Messrs. The Colombo Commercial Company, Ltd., Kandy		August 23, 1927
Torpedo Engineer Officer		R. N. Torpedo Depot, Colombo	••	Dccember 29, 1941
Wickramasinghe, M. L.		Colombo Municipality	• •	September 1, 1941
Wyllie, A. T.		Messrs. H. W. Hammond & Co., P. O. Box 143, Times building	, Colombo	April 25, 1927

### $List \ B.$

-

List of Persons to whom Licences have been granted for the purpose of issuing Certificates as to the compliance of Factories with the safeguards sot out in Rule 1 of the Rules under "The Mines and Machinery Protection Ordinance of 1896". Name. Address. Date of Issue of Licence.

Name.	Address.	Date of Issue of Licence.
	Messrs. Rowlands, Ltd., Colombo	January 12, 1942
Abeyasekera, W. D. M.	Government Factory, Kolonnawa	July 10, 1941
Admiralty Overseer	Colombo	Apřil 10, 1928
Amarasuriya, T.	Messrs. The Motor & Estates Engineering Co., Galle	January 18, 1928
Armitage, Norman	Theresia Estate, Bogawantalawa	November 15, 1927
Arnott, D. W.	Messrs. Walker & Greig, Ltd., Colombo	February 28, 1936
Ashton, W. H.	Messrs. Walker & Groig, Ltd., Colombo	June 28, 1934
Baker, D. M.	Mossrs. Davidson & Co., Ltd., P. O. Box 41, Colombo	December 21, 1927
Barlow, F. S Bennet, D. P	Messrs. Brown & Co., Ltd., Colombo	June 4, 1945 May 4, 1940
Bennet, D. P Berenger, Edward H	Messrs. Walker Sons & Co., Ltd., Colombo 431/2, Havelock road, Colombo	Мау 4, 1940 Јапцагу 23, 1942
Black, J.	Messrs. Walker Sons & Co., Ltd., Colombo	May 19, 1930
Blow, C. H.	Messrs. Walker Sons & Co., Ltd., Colombo	. May 10, 1940
Bolt, H. S.	Mossrs. Walker & Greig, Ltd., Badulla	August 6, 1936
Bonar, James	Messrs. Bonar & Co., 15, Morgan road, Slave Island .	April 21, 1939
Boys, L. S.	Messrs. Gordon Fraser & Co., Ltd., Colombo	May 28, 1940
Burden, J. E.	Cote d'Azure, Colpetty	November 4, 1927
Chief Mechanical Engineer .	C. G. R., Ratmalana, Mount Lavinia	November 5, 1938
Claessen, J. G.	Government Factory, Kolonnawa	June 14, 1940
Clews, D. H.	Messrs. Walker & Greig, Ltd., Kandy	. August 22, 1945
Coenraad, Leo I.	771, 2nd Division, Maradána	May 1, 1941
Cooke, A. A.	Messrs. Colin Thome & Co., Ltd., Galle Department of Electrical Undertakings, Colombo	October 17, 1927 August 16, 1940
Cowie, J. L. W.	Messrs. Walker Sons & Co., Ltd., Colombo	. March 10, 1932
Crawford, J. N.	Messrs. Walker & Greig, Ltd., Dikoya	February 16, 1934
Cunningham, A. S.	Messrs. The Colombo Commercial Co., Ltd., Colombo	September 17, 1940
Damkevala, A. E.	Wellawatta Spinning & Weaving Mills, Havelock road, Colo	
De Alwis, D. R. C.	Harbour Engineer's Department, Colombo	. January 30, 1935
De Kretser, H. E. S.	Department of Electrical Undertakings, Colombo	June 4, 1935
De La Mare, E.	Messrs. The Colombo Commercial Co., Ltd., Colombo	September 23, 1927
Deputy Mechanical Superin-	Colombo Port Commission	February 15, 1945
tendent		
De Silva, S. R.	Department of Eelectrical Undertakings, Colombo	. May 23, 1934
Dick, J	Messrs. Bonar & Co., Ltd., Colombo	September 6, 1945
Dickson, P. J. Duckworth, C. W. H.	Messrs. The British Ceylon Corporation, Limited, Colombo 86th lane, Thimbirigasyaya, Colombo	
Duff-Smith, J.	Messrs. Walker Sons & Co., Ltd., Colombo	May 31, 1927 October 17, 1927
Electrical Engineer	R. N. Yard, Trincomalee	October 17, 1927 December 29, 1941
Executive Engineer	Public Works Department, Batticaloa	January 27, 1933
Executive Engineer	Public Works Department, Hambantota	January 27, 1933
Executive Engineer	Public Works Department, Jaffna	May 11, 1931
Executive Engineer	Public Works Department, Mannar	May 11, 1931
Executive Engineer	Public Works Department, Trincomalee	June 29, 1940
Executive Engineer	Public Works Department, Vavuniya	January 27, 1933
Fenton, J. D.	Messrs. The Colombo Electric Tramways & Lighting Co., Lto	
Fernando, C. M. R.	Electrical Superintendent, Urban Council, Negombo	August 19, 1942
Fernando, E. A Fernando, E. C	39, Rajasinghe road, Wellawatta Department of Electrical Undertakings, Colombo	June 4, 1935
Fernando, E. C	Messrs. Walker & Greig, Ltd., Colombo	June 4, 1935
Fowler, A. G.	Messrs. Walker & Greig, Ltd., Colombo	April 27, 1928 June 4, 1945
Girling, A. W.	Messrs. Walker Sons & Co., Ltd., Colombo	June 4, 1945 May 10, 1940
Gordon, H. W.	Morar estate, Bogawantalawa	March 12, 1928
Grant, H.	Messrs. Brown & Co., Ltd., Colombo	May 3, 1932
Grenier, J. R.	"Eirence", 42, Lewis place, Negombo	September 18, 1928
Gribben, P. G.	Messrs. Walker & Greig, Ltd., Haputale	August 22, 1945
Hall, Robert	Hong Kong Bank building, Colombo	November 5, 1940
Hammond, H. W.	Messrs. H. W. Hammond & Co., P. O. Box 143, Times building	g,
Harbottle, H. L.	Messrs. Walker Sons & Co., Ltd., Colombo	July 30, 1945
Harbour, P. L	Messrs. Walker Sons & Co., Ltd., Colombo Messrs. Hoare & Co., Ltd., Colombo	October 17, 1927
Hoare, H. J Howard, H. A	Messrs. Walker Sons & Co., Ltd., Kandy	May 31, 1927 October 17, 1927
Howel, W. P.	Messrs. Hoare & Co., Colombo	
Hunsworth, E.	Mickle Field, Welimada	May 19, 1930 March 15, 1932
Jansen, H. H.	Department of Electrical Undertakings, Colombo	September 3, 1930
Járvis, W. E.	Messrs. Brown & Co., Ltd., Colombo	November 21, 1927
John, B. A., Rev. Fr. O.M.I.	St. Patrick's College, Jaffna	February 21, 1933 (for
• • •		Jaffna District only)
Kennedy, G. C.	Messrs. Kenny & Co., Negris building, Colombo	November 4, 1940
Kenney, W. H.	Kenny & Co., Negris building, Colombo	April 29, 1933
King, C. T.	Messrs. Brown & Co., Ltd., Colombo Messrs. Walker & Greig, Ltd., Colombo	February 5, 1938
Lownie, H.	Magana Wallow Sama & Co. Halamatala	January 25, 1943
Landreth, J Lawton, C. R	Messrs. The Colombo Commercial Co., Ltd., Colombo	June 13, 1945
MacGeegor, D. B.	Messrs. Walker & Greig, Ltd., Colombo	August 1, 1930 December 21, 1927
	Q. 7	··
•		•

-

 $\mathbf{518}$ 

.

Name.	Address.		Date of Issue of Licence.
Mackay, G. M.	The Ceylon Coconut Industrics, Ltd., Mirigama	••	November 13, 1935
Mackenzie, J.	Messrs. Walker Sons & Co., Ltd., Colombo	••	October 17, 1927
Mackenzie, W. F.	Messrs. The Colombo Commercial Co., Ltd., Colombo	••	September 23, 1927
Martin, A. J. H.	Department of Electrical Undertakings, Colombo		August 9, 1938
Mathews, W. K	Messrs. The Colombo Electric Tramways & Lighting Co., Ltd., Color	nbo	November 21, 1931
McIlveen, J. C.	Messrs. Davidson & Co., Ltd., Colombo	• •	April 19, 1932
McQuinn, J.	Messrs. The Colombo Commercial Co., Ltd., Colombo	• •	September 23, 1927
Mechanical Superintendent	Colombo Port Commission	• •	February 15, 1945
Middlemiss, J. W. P.	Messrs. Brown & Co., Ltd., Colombo	••	February 5. 1938
Misso, G. E.	Department of Electrical Undertakings, Colombo	••	May 30, 1934
Mitchell, E. D.	Messrs. Brown & Co., Ltd., Colombo.	••	November 14, 1934
Nagel, L	Department of Electrical Undertakings, Colombo	••	July 14, 1942
Norman, J. B.	Messrs. The Colombo Commercial Co., Ltd., Colombo	••	January 15, 1929
Norman, J. M.	Messrs. Walker Sons & Co., Ltd., Talawakele	••	June 19, 1934
Palmer, A. J. D.	Messrs, The Colombo Commercial Co., Ltd., Colombo	••	December 8, 1939
Parakrama, J. S.	Messrs. Parakrama, Limited, Ceylon Engineering Works, Colombo	••	August 3, 1927
Parsons, G. V.	Messrs. The Colombo Commercial Co., Ltd., Colombo		September 23, 1927
Pattison, Ronald	Messrs. Walker & Greig, Ltd., Colombo		December 19, 1938
Peake, F. O.	Messrs. Walker Sons & Co., Ltd., Galle		October 14, 1927
Pereira, St. John	"Johnsland", Katana		February 16, 1934
Putnam, P. F.	Messrs. Walker Sons & Co., Ltd., Colombo		September 26, 1929
<b>R</b> ay, W. F	Messrs. Walker & Greig, Ltd., Lindula		December 22, 1927
Rose, John Cedric	Messrs. Brown & Co., Ltd., Colombo	••	October 2, 1928
Samarasekera, V. R.	Weniwelgodella Mills, Minuwangoda		February 19, 1935
Simons, C. I.	Messrs. Walker & Greig, Ltd., Colombo		December 27, 1927
Smith, T. E. R	Messrs. The Colombo Commercial Co., Ltd., Colombo		September 23, 1927
Somasunderam, G. D.	Ceylon Technical College, Colombo		August 16, 1940
Swan, D. B. W.	Messrs. Walker & Greig, Ltd., Coonoor, S. India		March 28, 1941
Swain, V.	Messrs. The Colombo Electric Tramways & Lighting Co., Ltd., Colon		November 7, 1936
Spilman, B. D.	Messrs. The Colombo Commercial Co., Ltd., Kandy		September 23, 1927
Starbuck, L. W. G.	Messrs. Walker Sons & Co., Ltd., Colombo		November 13, 1931
Stevens, L. L.	Messrs. The Colombo Commercial Co., Ltd., Colombo		August 25, 1930
Superintending Electrical			January 11, 1940
Engineer (Admiralty), Cey-			0
lon			
Superintending Inspector	Gaffoor's building, Colombo		March 6, 1944
Degaussing			
Taylor, R.	Messrs. The Colombo Commercial Co., Ltd., Ratnapura		September 23, 1927
Thomas, H.	Messrs. The Colombo Commercial Co., Ltd., Kandapola	• •	September 19, 1934
Torpedo Engineer Officer		••	December 29, 1941
Turner, A. S.	Messrs. Walker & Greig, Ltd., Colombo		January 25, 1943
Wenham, E. J.	Messrs. The Colombo Commercial Co., Ltd., Colombo		March 10, 1941
Wickham, K.	Messrs, Brown & Co., Ltd., Nawalapitiya		June 30, 1939
Wickramasinghe, M. L.		••	September 8, 1941
Wilkie, F. F. A.	Messrs. Brown & Co., Ltd., Hatton		February 12, 1935
Wilson, A. McC.	Messrs. The Colombo Commercial Co., Ltd., Badulla	•••	September 17, 1940
Wiltshire, G. R.	Messrs. The Colombo Commercial Co., Ltd., Colombo		August 30, 1930
Womersley, S.	Messrs, Walker Sons & Co., Ltd., Talawakele	••	October 17, 1927
Wyllie, A. T.	Messrs. H. W. Hammond & Co., P. O. Box 143, Times building, Colom	ibo	May 31, 1927
Wynd, D. B.	Messrs: The Colornbo Commercial Co., Ltd., Hatton	•••	August 23, 1930
······································			Ç ,
	-		

#### THE CEYLON (STATE COUNCIL ELECTIONS) ORDER IN COUNCIL, 1931.

No. 1-Colombo North Electoral District.

#### No. 2-Colombo Central Electoral District.

No. 3-Colombo South Electoral District.

NOTICE is hereby given that the revised registers of voters relating to the above-named electoral districts which have been certified, or copies thereof, will from April 1, 1946, be open for inspection during office hours at the Registrar-General's Office, corner of York street, and Lower Chatham street, Fort, Colombo, instead of at the Marriage Registry, Price street, Fort, Colombo, as notified in *Gazette* No. 9,528 of March 8, 1946.

R. B. NAISH, Registering Officer, No. 1—Colombo North, No. 2—Colombo Central, and No. 3— Colombo South Electoral Districts.

Registrar-General's Office Čolombo, March 27, 1946.

#### TEXTILE CONTROL NOTICE NO. 225.

THE trade and the public are hereby informed that until further notice I shall not price mark the articles enumerated below and that articles now in the shops of these classes which have been already price marked may also be sold at competitive prices without reference to the price mark. The articles referred to are :-

> Sweaters made of cotton. Pullovers. Slip-overs

Colombo, March 25, 1946.

E. RODRIGO, Controller of Textiles. TRADE DISPUTE-COLOMEQ OMNIBUS COMPANY, LIMITED, BORELLA

THE Lanka Motor Workers' Union presented a petition to me under section 6 of the Essential Services (Avoidance of Strikes and Lockouts) Order, 1942, with regard to a trade-dispute that had arisen between the said Union and the Colombo Omnibus Co., Ltd., Borella. The petition was referred to a Special Tribunal appointed by His Excellency the Governor under the proviso to section 5 of the said Order for adjudication. for adjudication.

2. The following findings and award dated March 4, 1946, made by the Special Tribunal are published for general information in terms of section 8 (4) of the above-mentioned Order:

This trade dispute arises as the result of certain demands as regards rates of pay and other privileges and conditions of service which the petitioner has claimed as against the re-spondent Company which is a Motor Omnibus Company carrying on business for the transport of passengers along certain defined routes chiefly within the city of Colombo. These demands are set out in detail in the two schedules annexed to the first petition. Certain further demands embodied in a petition by the same Union dated December 1945, have also been referred to this Tribunal for adjudication.

I shall deal with these various demands seriatim.

# Item 1 : Salaries of Bus Drivers, Inspectors, Conductors and Time-keepers.

One of the demands embodied in the Petition of the Lanka Motor Workers' Union dated December 19, 1945, which petition also has been referred to me is that every worker should be made permanent after a period of one month. Bus Company, as would appear from the statement submitted, employs a very large number of drivers. This Bus Company which carries on an organized and regular bus service is bound to employ a large number of permanent employees which in fact it does. Temporary employees are taken on chiefly on

A 4

i 1

account of the absenteeism of permanent employees. In all the circumstances a period of one month appears to be too short a period during which an employee can be tested for permanent employment. If, however, an employee has been continuously employed for a period of 3 months and his work is found to be satisfactory he should then be regarded as a permanent employee. I would, accordingly award that an employee who has worked continuously for a period of 3 months and whose work has been found to be satisfactory should be reckoned as a permanent employee and be entitled to the rights and subject to the liabilities of permanent employment.

A. Bus Drivers.—These bus drivers who are employed to drive heavy buses along crowded thoroughfares must necessarily be skilled workmen. Their rates of pay must therefore be commensurate with the nature of the difficult duties they perform and the amount of skill, care and diligence required of them. By regulations made under the Motor Car Ordinance and published in the Goveriment Gazette dated August 22, 1941, their daily rate of wages was fixed at Rs. 2 60. This was when the cost of Living Index stood at 123. By subsequent notification in the Gazette of July 2, 1943, when the Living Index had gone up to 198 (i.e., an increase of 57 per cent.) the daily wage was fixed at Rs. 3 25. This gave an increased wage of only 25 per cent. The cost of Living Index is now roundabout 220. The workmen have therefore a legitimate case for a proportionate increase in their wage. It is definitely clear that the increased wage in 1943 took into account the increased cost of living and included in the amount fixed an amount on account of Dearness Allowance. Any increase now given must be given expressly as a Special allowance as otherwise the workmen will doubtless claim the wage fixed to be their basic minimum wage.

Wage fixed to be their basic minimum wage. On the basis that a wage of Rs. 2 · 60 was fixed to represent the basic wage and dearness allowance when the Index was at 123 the normal pre-war basic wage would be fixed at Rs. 2.11 a day. On this basis a rise in the cost of living by 120 per cent. would indicate a basic wage and dearness allow wance amounting in the aggregate to Rs. 4 64 a day. The demand of the Union that the salary for a driver should be fixed at Rs. 120 a month which works out at Rs. 4 a day cannot be said to be an unreasonable demand. I find on the evidence that the Company pays most of its drivers Rs. 3.60 per day, an extra 25 cents as dearness allowance and certain drivers are paid an additional allowance for maintaining the drivers are paid an additional allowance for maintaining the buses in good condition. The High Level Road Bus Company pays its drivers Rs. 4 per diem. The South-Western Bus Company pays some of its drivers Rs. 100 per month and 15 per cent. dearness allowance. Considering prevailing rates of wages paid to drivers by most Companies which rates are in excess of the minimum rates fixed by the notification in 1042 under the Meter Can Ordinance. in 1943 under the Motor Car Ordinance, I consider it fair to award that in addition to the minimum wage of Rs. 3.25 fixed by the notification of July, 1943, each driver should be paid as dearness allowance a sum of 75 cents each day. Although I fixed the wages of a driver at a daily rate the Introduct in Accurate wages of a different at a daily face the permanent drivers should be paid on a monthly basis of 30 times this wage for work on 26 days, subject no doubt to deduction for absenteeism without leave or lawful excuse. Counsel for the respondent pressed me to consider the necessity of reducing the salary if payment is made on a monthly basis. Although monthly employment gives security, I have fixed the wage both for monthly-paid employees and temporary daily-paid employees on the same basis as I consider the amount fixed adequate remuneration and a living wage. I find that this Company and certain other Bus Companies pay their drivers a higher wage than the minimum basic wage of Rs. 3.25 fixed by this award. This Company too pays a large number of its drivers at the rate of Rs. 3.60 per day. Such drivers must continue to receive their wages at the rates at which they are now being paid and also any annual

increments that are provided for them by the employer or under any of the regulations under the Motor Car Ordinance. *Conductors and Bus Clerks.*—As regards conductors the demand by the Union is that they be paid a monthly salary of Rs. 75. These men must be regarded as monthly-paid servants and permanent employees after 3 months' continuous service. The respondent-Company is paying its conductors. Rs. 2·50 a day. I find that the other Companies too pay their conductors Rs. 2·50 and in some cases more. I therefore, when the conductors has no id a grant by Tar.

award that conductors be paid a monthly salary of Rs. 75. Inspectors.—The demand is that Inspectors be paid Rs. 100 a month. The respondent Company pays some of its Inspectors Rs. 2.70 a day and the majority of them Rs. 3 a day. The South-Western Bus Company pays the checking Inspectors Rs. 75 a month and Divisional Traffic Inspectors Rs. 100 a.month. The Castle Omnibus Company pays its Inspectors Rs. 90 a month. Considering the fact that these Inspectors Rs. 90 a month. Considering the fact that these Inspectors are recruited from among educated young men I would fix their basic minimum salary at Rs. 90 a month. Any..employer who employs. Divisional Traffic Inspectors can at their option pay such Inspectors a higher rate of salary as fixed by the employer. It should be understood that no Inspector should as a result of this award receive as salary less than what he is receiving at present..

Time-keepers.—The demand is that they should be paid Rs. 75 a month. I find that the salary now paid to Timekeepers varies with the various Companies between Rs. 2 and Rs. 3 a day. The duties performed by Time-keepers are essential to help to maintain a regular bus service according to a Time Schedule. Considering the fact that the Timekeeper should be an educated man, I consider that a fair wage to be fixed for him is Rs. 75 a month.

Dearness Allowance.—When minimum wages were fixed in 1943 by regulation under the Motor Car Ordinance the increased cost of living was certainly a factor which was taken into consideration. Between that period and now the cost of Living Index has risen from 198 to 220. It is not possible to fix the Dearness Allowance with arithmetical precision. The respondent Company is paying to each of its employces a dearness allowance of 25 cents. The South-Western Bus Company is paying its drivers a dearness allowance of 15 per cent. and certain other employees 20 per cent. of their salary. Considering the increased cost of living I would award that a dearness allowance of 75 cents for each employee should be paid until the cost of Living Index comes down to 135, when the question of the dearness allowance can be reconsidered. I find that free medical aid and certain other privileges such as a Special Bonus paid by the respondent Company to certain drivers for maintaining their buses in good condition are given. I have no doubt that these employees will continue these privileges although I make no award relating to thom.

Item 2.—This item as explained by Mr. Advocate Nadesan who appeared for the Union was modified at the inquiry to a demand that the number of hours devoted to work each day (Monday to Saturday inclusive) should be restricted to 74 hours each day so that the number of working hours per week should be only 45 hours. Section 105 of the Motor Car Ordinance fixes the maximum number of hours during which an omnibus driver can be called upon to drive the vehicle at 9 hours in any period of 24 hours. There is also provision that the driver cannot be called upon to drive the vehicle for longer than any continuous period of  $4\frac{1}{2}$  hours at a time. Regard being had to this provision and to the fact that a regular bus service is operated on by this Company for purposes of public utility from an early hour in the morning till 10 P.M., it is difficult to agree to the demand of restricting the number of hours of work of the employees to a maximum period of  $7\frac{1}{2}$  hours each day. In all the circumstances, I consider it fair that all the employees should be called upon to perform their duties during 8 hours each day (exclusive of the hour for the midday meal). If any employee is required to work for any period beyond the 8 hours, he should be paid for each extra hour beyond 8 hours at the rate of  $1\frac{1}{2}$ times the hourly rate calculated at  $\frac{1}{6}$  of the daily wage and special allowance as shall be fixed by this award. I therefore award that a normal working-day shall be

I therefore award that a normal working day shall be 8 hours (exclusive of the hour for the midday meal) and that overtime payment be fixed at the rate specified herein and be paid accordingly. Item 3: Weekly Holiday.—The demand is that each

Item 3: Weekly Holiday.—The demand is that each workman should have 4 days in each month as a holiday. More correctly it should be 52 days in the year. As it is not practicable for a public transport service to fix upon a specified day in the week as the day fixed for the weekly holiday without bringing the transport service to a standstill on that day, it is necessary that certain groups of workmen should by arrangement between the employer and themselves be given this holiday on different specified days in the week as is arranged between the employer and the workmen. For this purpose a scheme should be drawn up beforehand whereby an arrangement is made giving to certain specified persons their weekly holiday on certain specified days. By this arrangement made known to the workmen beforehand, they will know on what day of the week they can avail themselves of the weekly holiday. I therefore award that the employer should draw up a scheme at the end of each week showing the day in the following week when each workman will be entitled to avail himself of his weekly holiday. The scheme so drawn up should be posted up in a notice-board at the office of the Company on the Saturday of each week.

Item 4.—This item relates to a demand for the grant of leave with full pay on the ground of illness of an employee. The employee is in this Company although they receive payment on daily rates of pay are in most cases regarded as permanent employees after a period of continuous service. To such of them, at all events, the grant of full pay leave on the ground of certified illness must be regarded as a privilege ordinarily granted to a workman. It is necessary, however, to provide that this privilege is not abused. I would therefore provide that an employee should furnish a certificate from a qualified medical practitioner employed and paid by the Company to entitle him to this privilege: Item 5.—Relates to a demand for 10 days casual 'leave.

Item 5.—Relates to a demand for  $\overline{10}$  days casual leave. In view of the fact that each workman is given 52 days leave with pay each year, I would restrict the period of casual leave with pay to 7 days in the year. A workman can avail himself by arrangement with the employer of this period of leave either as a continuous period if that can be so arranged or in shorter periods of 1, 2 or more days at a time: If a workman

wishes to obtain this casual leave on any of the statutory holidays given for religious observance such as Wesak, the Sinhalese New Year, Christmas Day, Good Friday, and New Year's Day, or on May Day he should as far as can be arranged be able to take casual leave for any one of those days. It must clearly be understood that the grant of casual leave on a must clearly be understood that the grant or casual near of day of general religious observance such as the Sinhalese New Year or Wesak should not be claimed as of right by each the would cause dislocation of the service. The management should, however, endeavour to grant leave to as many of their workmen as can conveniently be spared on such In order, however, to satisfy the workmen who would like to have a holiday on a day of religious observance, I would recommend that the practice which some of the employers now adopt of giving their workmen pay at double the daily rate should be continued.

Item 6 .- In Schedule 1, which relates to a demand that sleeping accommodation at night for all workers should be provided in the garages. This demand was objected to by the employer on various grounds. I considered the demand and I find that it is neither feasible nor practicable for the employer to provide sleeping accommodation for all workers in the garages. The demand is rejected. Item 7.—In Schedule 2, makes a demand for the inaugura-

Item 7.—In Schedule 2, makes a demand for the inaugura-tion of a Provident Fund Scheme for all employees. Among the list of demands of the subsequent date, item 10 refers to the grant of a pension after 10 years of service. No scheme or porposals have been submitted with regard to such a Pension Scheme. To my mind a Provident Fund Scheme is more easily worked. As has been awarded by me in other Trade Disputes, I would make award that the employer should contribute each month towards a Provident Fund, which should be inaugurated by him,  $7\frac{1}{2}$  per cent. of the salary or wage of each permanent employee and that the workmen should contribute towards the fund 5 per cent. of his monthly earnings. The funds belonging to the Provident Fund should be placed to a separate account and there should be a Combe placed to a separate account and there should be a Committee of management for the purposes of this fund in which Committee representatives of the employer and of the workmen should find a place.

Item 2.—In the second petition makes a demand for pay-ment of batta for outstation work. The employees work along certain defined routes. Any work within a defined route cannot be considered to be work in an outstation entitling the employee to the payment of any batta. If, however, a driver or other employee is required to drive a bus on a special trip outside the defined route and is thereby required to be absent from his home station for a complete day or for a period over 12 hours, they should be paid batta of Rs. 5 per diem and batta at the rate of Rs.  $2 \cdot 50$  a day for a period of 12 hours or less.

As regards item 7 in the second petition which relates to a standby wage for all workmen who report for work, in view of my decision that most employees should be made per-manent after a period of 3 months and be regarded as monthly-paid servants, the question of a standby wage for all workmen who report for work effect only the temporary employees. Such employees are not usually employed every day and I find on the evidence that the South-Western Bus Company pays their temporary employees a much higher rate of wage. A Bus Company like any other employer can employ each day only such number of persons as are required for the service. The demand for a standby wage is thererefore rejected. Item 8 which relates to a demand that all the employees

should be provided with a uniform was not presed in view of the difficulty of obtaining Textile Coupons. I therefore reject this demand.

Demand 3 in the 2nd Petition.—In view of the provision already made by this award for the grant of sick leave with full pay for 14 days or more, this demand for leave on the ground of absence in consequence of an accident can adequately be met by the grant of full pay leave to any employee who has sus-tained injury as a result of an accident in the course of his employment.

As regards demand 7 in the 2nd petition the provision of the Workmen's Compensation Ordinance seem to cover this demand. The employer no doubt will take such steps as may be deemed necessary to cover his liability by means of Insurance. As this involves a question which cannot be decided off-hand without ascertaining the terms upon which an Insurance Company may be prepared to grant a suitable policy of Insurance. I am not prepared to make a specific award regarding this matter without fuller and further investigation.

I shall now make a brief summary of my award.

#### Award.

1. Salaries and conditions of service of Drivers, Inspectors. Conductors and Time-keepers. All these employees should be regarded as monthly pair permanent employees after a period of 3 months continuous service if found satisfactory and receive salaries on a monthly basis—

(a) Drivers' basic minimum salary of Rs. 3.25 a day and such increments as they are being paid ;

- (b) Inspectors' minimum basic salary is fixed at Rs. 90 per month. A higher salary as fixed by the employer can be fixed for Divisional Traffic Inspectors;
- (c) Conductors and Bus-clerks. Their salary is fixed at Rs. 75 per mensem ;
- (d) Time-keepers' salary is fixed at Rs. 75 a month.

Dearness Allowance : All employees who are permanent will be paid dearness allowance at the rate of Rs. 22.50 a month and at the rate of 75 cents a day for temporary workmen.

Provident Fund : A provident fund should be started. he benefit of all employees. The employer should con-3. for the benefit of all employees. tribute  $7\frac{1}{2}$  per cent. of the monthly salary or earnings and the employee contributing 5 per cent. thereof. There should be a Committee of Management to manage this fund consisting of representatives of the employer and employees. The number of representatives of the employees to be determined by the employer and should in no case exceed the number of representatives elected or nominated by the employer.

4. Number of hours of work in a normal working day and overtime: The number of hours during which any employee can be called upon to work is fixed at 8 hours on all working days exclusive of the hour devoted to midday meals. For any work performed beyond this period the workmen should be paid  $1\frac{1}{2}$  times the hourly rate calculated at 1/8 the salary for a normal working day.

5. Weekly holiday: There should be a weekly holiday on any specified day in the week. The employer should draw up a scheme at the end of each week prescribing a day in the following week, when each employee or group of employees can avail himself of the weekly holiday during that week as

can avail himself of the weekly holiday during that week as arranged between the employer and his employees. The scheme so drawn up should be posted up in a notice-board at the office of the Company on the afternoon of each Saturday. 6. Sick Leave : Every employee or every workman should be given leave with full pay for 14 days or such further period on the ground of illness certified by a qualified medical practi-tioner employed by the employer. If an employee is in-capacitated from work as a result of an injury sustained in the course of his employment he should be given full-nay leave course of his employment he should be given full-pay leave during such periods notwithstanding the fact that he has had sick leave during any year on the ground of illness. 7. Casual leave : In view of the fact that the workmen get

7. Casual leave : In view of the fact that the workmen get 52 days during the year on account of their weekly holiday and are also awarded sick leave with pay. I restrict the number of days on which casual leave should be granted with pay to 7 days only in a year. This casual leave can be availed of either on the so-called statutory holidays such as Wesak, Sinhalese New Year Day, Christmas Day or May Day as arranged between the employer and the workmen so that all the workmen should not demand or be allowed casual leave on the same day for purposes of religious observance. In on the same day for purposes of religious observance. In order, however, to satisfy the workmen who would like to have a holiday on a day of religious observance I would recommend that the practice which some of the employers now adopt of giving their workmen pay at double the daily rate should be continued.

Sleeping Accommodation: The demand for sleeping accommodation for all workers on the premises is rejected.
 Batta: If a workman is required to perform a special

trip outside the daily route he should be paid a subsistence allowance at the rate of Rs. 5 for any period of absence from his home station for more than 12 hours and at the rate of Rs. 2.50 for periods of 12 hours or less.

10. Standby wage: This demand which can now only apply to temporary employees is rejected. 11. Uniforms : This demand was not pressed and I there-

fore make no award.

fore make no award. 12. Insurance of workers against accidents: The Work-mens' Compensation Ordinance makes provisions to meet this case. Some of those provisions require amendment. As regards insurance against accidents, without sufficient data as to the extent of the liability which an Insurance Company may be prepared to undertake, I am unable to make

any specific award. 13. Pension : In view of the provision I have made for a Provident Fund Scheme, the demand for a pension scheme is rejected.

No workman should as a result of this award receive as

The grant of free medical aid and of privileges arising from a Distress Fund and other privileges which an employer at present accords to his workmen may be continued although I make no award relating to them.

Colombo, March 20, 1946.

A. E. CHRISTOFFELSZ, Commissioner of Labour.

#### TRADE DISPUTE-MATALE BUS COMPANY, LIMITED, MATALE.

THE Lanka Motor Workers' Union presented a petition to me under section 6 of the Essential Services (Avoidance of Strikes & Lockouts) Order, 1942, with regard to a trade dispute that had arisen between the said Union and the Matale Bus Co., Ltd., Matale. The petition was referred to

a Special Tribunal appointed by His Excellency the Governor under the proviso to section 5 of the said Order for adjudication

2. The following findings dated March 7, 1946, of the Special Tribunal are published for general information in terms of section 8 (4) of the above mentioned Order :---

The parties half sottlod this dispute, but respondent repudiates that because he has since seen this driver frequenting a bar. That bar runs a billiard table and driver Ranaweera is an expert cucist. It is natural table and divert iterativeeral bar, and Mr. Mant's grounds for dropping the sottlement sound to me like a pose after the manner of Mr. Stiggins. • On the other hand, Mr. Mant never definitely promised to reinstate and is not bound to reinstate.

The next issue is whether he had good cause to dismiss Ranaweera. He gives 3 reasons. The first is that he found Ranaweera to be in liquor on the night of the 14th June while driving a bus; but the evidence of this is thin, and I am not sure it is true.

The 2nd reason is that Ranaweera made an hour's un necessary dolay in taking his bus to relieve Wilbert's disabled bus. The delay is admitted. But Ranaweera tries to oxplain it as due to his efforts to phone Matale and get instructions. In fact, he needed no instructions and I find this explanation to be false. Still, there is extenuation of the delay in the fact that Ranawcera did 14 hours' work that day.

The 3rd reason is that Ranaweera halted his bus near his house, an unauthorised spot, in spito of 2 previous warnings in April. That is plainly proved. On the other hand, Ranaweera had had a very long day's work and needed to notify his household of the changed programme for next day. It was not a heinous misdeed on June 14, 1945, and it may well be that his 2 halts in April had specific reason.

Thèse halts involve breach of a regulation of the U. D. C. and disobedience of the firm's order.

In spite of the extenuations, I am not prepared to order reinstatement but he has served these people for 7 years and I award driver Ranaweera 3 months' pay in lieu of notice. He has had one month's pay. 'Let respondent pay him 2 months' further pay.

A. E. Christoffelsz, Commissioner of Labour.

Colombo, March 16/18, 1946.

#### NOTICES CALLING FOR TENDERS. Education Department.

School Works Branch.

TENDERS will be received by the Chairman, Departmental Tender Board, Education Office, Colombo, up to noon on Wednesday, April 10, 1946, for the under-mentioned works :---

** 00	Hiobaa), Lipsin - o, - o - o, - o - o, - o	
1.	C/Eluwapitiya S. M. S.	Extension
2.	Kl/Pantiya S. G. S	Replacement
3.	Kl/Handapangoda Central S.	Extensions
4.	K/Dambarawa S. M. S.	Replacement
5.	K/Pellapitiya S. M. S	Teachers' quarters and
		latrine
6.	K/Kandegama S. M. S.	$\operatorname{Replacement}$
7.	K/Talawatura T. M. S.	Well and latrine
8.		Well
<u>9</u> .	Mr/Dickwella Central School	Water supply
10.	Mr/Dickwella Central S	Improvements .
11.	A/Palugollewa S. M. S.	Completion of work
	G/Katuwila S. M. S.	Repairs
13.	H/Beragama Colony S. M. S.	Extensions
	Bd/Heeloya S. M. S.	Repairs
15.	Ku/Amunugama S. M. S	Replacement
	Abbreviation	8.
	C Colombo District 1 B	I-Kalutara District

CColombo District	Kl—Kalutara District
K—Kandy "	Mr—Matara ,,
A-Anuradhapura,,	G-Galle "
H—Hambantóta "	Bd-Badulla "
Ku—Kurunegala "	

Applications for tender forms and other particulars should be made to

The Chief Superintendent of School Works, Education Office,

#### P. O. Box No. 500, Colombo.

Applications will be entertained only from Contractors who are registered as such with the Education Department. They should quote their registered numbers when applying for Tender forms.

A deposit of Rs. 5 for each work should be made at the nearest Kachcheri, or at the Education Office, Secretariat Buildings, Colombo, and a separate receipt should be obtained for each work and forwarded before any tender form can be issued.

Applications for tender forms will not be accepted after 3 P.M. on Wednesday, April 3, 1946.

'×

TAN SANDEMAN. Director of Education.

Colombo, March 26, 1946.

THE Tender Board, P. W. D. Head Office, Colombo, will receive tenders up to 11 A.M. on Wednesday, April 17, 1946, for constructing overseers' quarters on 4th mile, Pallai-Chempianpattu road.

Chemplanpatta rotat.
 Tenders should be made on form obtainable on application from the Executive Engineer, P. W. D., Jaffna, from whom all particulars on the subject can be obtained.
 Tender forms will be issued up to 4.30 P.M. on Friday,

April 12, 1946, only to those whose names appear in the P. W. D. Register of Contractors registered for such works.

March 26, 1946.

R. G. LEEMBRUGGEN, for Director of Public Works.

THE Tender Board, P. W. D. Head Office, Colombo, will receive tenders up to 11 a.m., on Wedneday, April 24, 1946, for the supply of bricks at any point in the University Site, Peradeniya

Tenders should be made on forms obtainable on applica-2. tion from the Resident Engineer, University Site, Peradeniya,

from whom all particulars on the subject can be obtained. 3. Tendor forms will be issued up to 4.30 P.M. on Wednesday, April 17, 1946.

R. G. LEEMBRUGGEN March 26, 1946. for Director of Public Works.

THE Tender Board, P. W. D. Head Office, Colombo, will

receive tenders up to 11 A.M. on Wednesday, April 17, 1946, for Barbed Wire Fencing, Gates, &c., C. W. E. Stores, Jawatta. Tenders should be made on forms obtainable on application from the Executive Engineer, Buildings, P. W. D., Fort, Colombo, from whom all particulars on the subject can be obtained.

Tender forms will be issued up to 4 P.M. on Friday, April 12, 1946, only to those whose names appearing the P.W.D. Register of Contractors Registered for Building Works.

Public Works Office. R. G. LEEMBRUGGEN. Colombo, March 26, 1946. for Director of Public Works.

THE Tender Board, P. W. D. Head Office, Colombo, will receive fresh tenders up to 11 A.M. on Wednesday, April 17, 1946, for the construction of 1 No. Co-operative Store, 2 No. Overseers' Quarters and 8 No. Labourers' Cottages, Ambawela.

2. Tenders should be made on forms obtainable on applica-Tender's should be made on forms obtainable on application, from the Executive Engineer, P. W. D., Nuwara Eliya, from whom all particulars on the subject can be obtained.
 Tender forms will be issued up to 4 P.M. on Friday, April 12, 1946, only to those whose names appear in the

P. W. D. Register of Contractors registered for Building Works.

March 26, 1946.

R. G. LEEMBRUGGEN for Director of Public Works.

THE Chairman, Tender Board, General Treasury, P. O. Box No. 500, Colombo, will receive tenders up to 12 noon on Tuesday, April 16, 1946, for the supply and delivery of sawn timber to the Government Carpentry Shed at Bellana, Agalawatta, for the Departmental Construction of Houses in colonies in Pasdun korale east.

Tenders should be made on forms obtainable from the Assistant Government Agent, Kalutara, from whom all particulars can be obtained. A cash deposit of Rs. 10 must be made at the General

Treasury, Colombo, or Kalutara Kachcheri, and receipt for same produced before any tender form can be issued.

C. BALASINGAM, for Assistant\_Government Agent, Kalutara, March 26, 1946. Kalutara.

THE Tender Board, P. W. D. Head Office, Colombo, will receive fresh tenders up to 11 A.M.' on Wednesday, April 17, 1946, for constructing buildings for Rural Hospital at Puthu-

kudirruppu.
2. Tenders should be made on forms obtainable on application from the Executive Engineer, P. W. D., Vavuniya,

from whom all particulars on the subject can be obtained. 3. Tender forms will be issued up to 4.30 P.M.<sup>5</sup> on Friday, April 12, 1946, only to those whose names appear in the P. W. D. Register of Contractors registered for Building Works

#### March 26, 1946.

R. G. LEEMBRUGGEN, for Director of Public Works. (Continued on page 548.)

## UNOFFICIAL ANNOUNCEMENTS.

#### The Girindi Ella Tea Company, Limited.

NOTICE is hereby given that the Twenty-second Annual Ordinary General Meeting of the Shareholders of the Company will be held at the Company's registered office, Chartered Bank building, Queen street, Colombo, on Wednesday, April 10, 1946, at 11 A.M.

Business.

# To receive the report of the Directors and statement of

accounts for the year ended December 31, 1945. To declare dividends on the Preference and Ordinary 2. Shares.

To elect a Director. 3. .

To appoint Auditors 4.

5 Any other business that may be duly brought before the Meeting.

The Share Transfer Books of the Company will be closed from March 29 to April 10, 1946 (both days inclusive).

# By order of the Directors,

MACKWOODS LIMITED,

Colombo, March 29, 1946.

Agents and Secretaries.

# ; Ratmalawinna (Balangoda) Estiates Company, Limited.

**COTICE** is hereby given that the Twentieth Annual Ordinary General Meeting of the Shareholders of the Company will be held at the Company's registered office, Chartered Bank building, Queen street, Colombo, on Monday, April 8, 1946. 1946, at noon.

#### Business.

1. To receive the report of the Directors and statement of accounts for the year ended December 31, 1945. 2. To declare a dividend.

3.

2

To elect a Director.

Colombo, March 29, 1946.

Colombo, April 4, 1946

To appoint Auditors. 4.

Any other business that may be duly brought before the 5. Meeting.

The Share Transfer Books of the Company will be closed from March 29\to April 8, 1946 (both days inclusive).

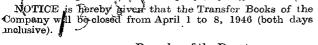
By order of the Directors, MACKWOODS LIMITED, Agents and Secretaries.

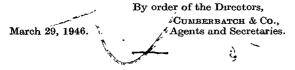
#### Poonagalla Valley Ceylon Company, Limited.

NOTICE is hereby given that the Transfer Books of the Company will be closed from April 4 to 11, 1946, both days inclusive.

By order of the Directors, CARSON & CO., LTD., Agents and Secretaries.

# The Gonagamma Rubber Company (Ceylon), Limited.





#### The Knavesmire Estates Company, Limited. (In voluntary liquidation).

"NOTICE is hereby given pursuant to section 227 of the Companies Ordinance, No. 51 of 1938, that a General Meeting of the Shareholders of the above named Company, will be held at the Office of the Liquidator, Times of Ceylon building, Colombo, on Saturday, May 4, at 11 A.M. for the purpose of :---

1. Receiving the Liquidator's Account of his acts and dealings and of the conduct of the winding-up and how the property of the Company has been disposed of.

2. Determining that the affairs  $\oint f$  the Company have been fully and fairly wound up.

3. Passing an extraordinary resolution that the books and papers of the Company be retained by the Liquidator for a period of five years from the sate of this resolution and thereafter be disposed of at his discretion.

Colombo, March 22, 1946.

M. J. HARDING. Liquidator.

#### The Frocester Estate Rubber Company, Limited.

NOTICE 1s hereby given that the Fortieth Annual General Meeting of the Shareholders of this Company, will be held at the registered office of the Company, 6, Prince street, Fort, Colombo, on Tuesday, April 9, 1946, at 10.30 A.M.

#### Business.

To receive the Report of the Directors and statement of Accounts for the year ended December 31, 1945.

2. To declare a dividend.

3.

4.

To elect a Director. To appoint an Auditor for the current year. To transact such other business as may be duly brought 5. before the Meeting.

The Transfer Books of the Company will be closed from March 27 to April 12, 1945, both days inclusive.

By order of the Directors,

J. M. ROBERTSON & CO., Colombo, March 26, 1946. Agents and Secretaries.

Auction Sale, D. C., Colombo, case No. 2,996 P. In the District Court of Colombo.

# Sikander Batcha Mohamed Ibramsa of Ferry street,

Colombo . . . . . . ۲. ٩. Vs.

 Sami Lebbe Hadjian Mohamed Usoof of Zesima Drapery Stores, Main street, Colombo, (2) Samsi Lebbe Hadjiar Theba Umma of Messenger street, .... Defendants.

UNDER and by virtue of the commission and decree issued to me by the District Court of Colombo, I shall sell by public auction, on Friday, May 17, 1946.

#### At 5.0 p.m., at the Spot.

(1) All that allotment of land with the buildings thereon marked lot " $A^*$  in plan No. 2,215A dated November 16, 1945, made by P. F. Goonesekera, Licensed Surveyor, bearing 1945, made by P. F. Goonesekera, Licensed Surveyor, bearing assessment No. 82, Messenger street, within the Municipality and District of Colombo, Western Province; and bounded on the north by Messenger street, east by premises No. 86, Messenger street, south by the remaining portion of this land marked lot "B" assessment No. 311, Old Moor street, west by premises No. 80, Messenger street; containing in extent ten decimal seventy perches (A 0. R 0. P 10.70) according to plan No. 2 2154 aforesid to plan No. 2,215A aforesaid.

#### At 5.30 p.m., at the Spot.

(2) All that allotment of land with the buildings thereon marked lot "B" in plan No. 2,2155 dated November 16, 1945, made by P. F. Goonesekera, Licensed Surveyor, bearing assessment No. 311, Old Moor street, within the Municipality and District of Colombo, Western Province; and bounded and District of Colombo, Western Province; and bounded on the north by the remaining portion of this land marked lot "A" assessment No. 82, Messenger street, east by, premises No. 315, Old Moor street, south by Old Moor street, west by premises No. 305, Old Moor street, containing in extent seven perches (A 0. R 0. P 7) according to plan No. 2,215 Paforesaid. These properties will be put up for sale separately and after-words of a malo. wards as a whole. The said properties and premises will be put up for sale first among the co-owners, thereof, and if not bidden for and purchased by any one of them, then the same will immediately thereafter be put up for sale among the General Public.

For further particulars and inspection of title deeds, &c., please apply to Mr. H. V. Ram Iswera, Proctor & Notary, 142, Hulftsdorp street, Colombo.

20, Bailie street, Fort, Colombo. 'Phone 4985.

11

J. G. VANDERSMAGT. Auctioneer and Commissioner.

Sale by Auction.
(1) Avell built bungalow standing 1 R. 17 + P. of land being defined lots B and C of Kongahawatta, (2) Property and premises in extent 24 F. being 'defined lot E of Maragahawatta. Both situated at Mirihana, Kotte, in close proximity to the situated of the situated of

UNDER Mortgage Decree in D. C., Colombo, case No. 1,047/ M.B. entered against the defendant, Dharmasena Wanni-arachige Wanigasekera, of Mirihana, for the recovery of the

amount due under the decree, I shall sell af the respective spots on Saturday, May 11, 1946, at 4 P.M. aforementioned property No. D 1, and at 4.30 P.M. aforementioned property No. D 2.

Further particulars from Mr. John Wilson, Crown Prostor, &o., Dam street, Hulftsdorp, or from ne---

CHAS H. PIERES, F.A.L.P.A.

Ferry street, Hulftsdorp. / CHAS. H. PIERES & SON, Auctioneers, &c.

#### Auction Sale.

Valuable Houses and Premises in King street, Matale, within U; C. Timits of Matale, Central Province.

UNDER the commission issued to me an D. C., Kandy, Curatorship-Case No. Q 303 the estate of (1) R. Kumara-kulatungam, (2) W. Kumarakulatungam, (3) Ranee Arun-thuthi Devi, (4) Utiara Devi, and (5) R. Kumarakulatungam, all of Peradeniya pad, Kandy (minors) I shall sell by public auction on Saturday, April 27, 1946, at 3 P.M. at the spot the premises following :premises following :

An allotment of land of thirty-three perches in extent according to survey plan No. 2,855 dated March 9, 1937, made by J. R. Holloway, Licensed Surveyor, with tenements bearing assessment Nos. 63, 63A to 53L and presently bearing assessment Nos. 117, 119, 121, 125, 125, 127, 127/1, 127/2, 127/3, 127/4, 127/5 and 127/6, situate at King street, Matale. For particulars please apply to Messrs. Coomarasamy & Wijeratnam, Proceers, &c., Kandy, or to me.

Castle Stores, 107, Castle Hill street, Kandy. K. EDMUND PERERA. Auctioneer and Broker.

#### Auction Sale.

A, Valuable House and Premises close to Upasika Arama, Girl's High School, Municipal School, Katukelle, &c., Kandy.

UNDER the commission issued to me in D. C., Kandy, 

All that piece of land with the buildings thereon bearing assessment No. 220 (presently No. 409), situate at Katukelle within the town, Municipality and District of Kandy, Central

Forvince ; and containing in extent A0. R0. P12 74/100. For particulars please apply to Messrs. Marikar & Marikar, Proctors, &c., Kandy, or to me.

Castle Stores, / K. EDMUND PERERA, - 107, Castle Hill street, Kandy. Auotioneer and Broker, &c.

#### Auction Sale under Partition Decree in D. C., Galle, case \* ... No. L 1,417.

No. L 1,411. I shall sell by public auction the following property in 4 blocks as per block plan No. 786a dated February 1, 1946, made by Mr. Buultjens, Surveyor, in terms of Partition Ordi-nance, No. 10 of 1863, on Saturday, May 25, 1946, commencing from 3 F.M., at the spot. All that the land called the defined 1/7 portion of Wera-lugahawatta depicted in plan No. 786 and marked figures 1 and 2 therein, situated at Elliothe road in Kumbalwella within the Municipality of Galle, in extent R2 P 18 exclusive of the path

of the path.					¥.		
A STATEMENT	- E	sten	ts of	10	χŚ.		
1 Martin Contraction	•		А.	B	P.		
	1A.		0	ŕ	5		
	lв		0	þ	<b>22</b>		
	10	••	0		16.	5	
	2 1	••	0	<b>}0</b>	13		
. Re	atnagiri,					D. G. RATN	
TInewatung	March	21. 1	946.	¢	A	uctioneer and	<b>DLORE</b>

era Unawatuna. M

# Auction Sale under Partition Decree.

- BY virtue of the commission issued to me in D. C., Galle, case No. L. 1,111, I shall sell by public auction on Saturday, May 18, 1946, at 10 A.M., at the spot the following property, to wit :---
- The land called Hettigewatta, situated at Kitulampitiya within the Four Gravets of Galle, Galle District, Southern Province; in extent 1 rood 07 7 perches, more fully described in plan No. 96 made by Mr. G. H. A. de Silva, Surveyor, Galle, and filed of record in terms of Partition Ordinance, No. 10 of 1863.

" Siri Niwasa," Mawella, Imaduwa.

-

E. K. GOONESEKERA, Auctioneer, Broker and Valuator. Application for Enrolment as a Proctor.

1, Mapalagama Acharige James de Silva Wijeratna of 4. Ebet place, Havelock Town, do hereby give notice that, six weeks hence, I shall apply to the Hon. the Chief Justice and other Judges of the Supreme Court of the Island of Ceylon to be admitted and enrolled as a Proctor of the said court.

M. A. J. DE S. WIJERATNA.

March 27, 1946.

<u>ر</u> ۱

#### Revocation of Power of Attorney.

NOTICE is hereby given that the Power of Attorney No. 4,249 dated April 6, 1936, attested by S. Somasundaram of Colombo, Notary Public, and executed by me in favour of Somasundaram Chettiar, son of Palaniappa Chettiar, has been cancelled and revoked.

, ஆர், எம. எம். எம். சோமசுநதாம் செட்டியார்.

(R. M. M. S. M. SOMASUNDARAM CHETTIAR)

396, Main street, *i* Panadure, February 7/1946.

#### **Cancellation of Power of Attorney.**

POWER of attorney No. 1,038 dated November 11, 1941, attested by K. Namasivayam of Colombo, Notary Publio, and granted by me to Mr. Ahamed Aliar Mohamed Buhari, is repoked and cancelled.

79, Keyzer street, Colombo. M. M. MUTHUWAPPA. A. 2. 4.

# APPLICATIONS FOR RENEWAL OF FOREIGN LIQUOR LICENCES.

WE hereby give notice that we have on March 18, 1946, applied to the Assistant Government Agent, Kalutara, for the licence shown in the schedule hereto annexed, for the licensing period ending September 30, 1946, in compliance with Excise Notification No. 75 of June 15, 1918 :--

# Schedule referred to.

Name and address of applicant : Piskal Kankanamalage Don-Enasi and Biyanvillage Don John Anthony Wijesekera-Rajapaksa, carrying on business in partnership under the name, style and firm of D. J. A., Rajapaksa & Co. Description of licence or licences applied for : Foreign

liquor retail shop.

State whether application is for renewal of existing licence or licences or for a new licence or licences : For renewal of existing licence.

Situation of premises to be licensed : within the Town of Sanitary Board, Alutgama.

D. J. A. RAJAPAKSA & Co.

# MISCELLANEOUS DEPARTMENTAL NOTICES.

#### Change of Management.

UNDER the provisions of section 31 (1) of Ordinance No. 31 of 1939, it is hereby notified for general information that upon the recommendation of the Secretary, American Ceylon Mission, Jaffna, Proprietor of the American Ceylon Mission Schools, Jaffna, Mr. J. V. Chellappah of Uduvil, Manipay, is appointed as the Manager of the American Ceylon Mission Tamil Schools in place of Rev. J. M. Singanayakam, with effect from March 1. 1946. with effect from March 1, 1946.

Education Office, Colombo, March 25, 1946.

IAN SANDEMAN, Director of Education.

#### Change of Management.

UNDER the provisions of section 31 (1) of Ordinance No. 31 of 1939, it is hereby notified for general information that upon on 1939, 10 is nevery notified for general information that upon the recommendation of The Tharuna Abhivurdha Sadhaka Society, 'Limited, Proprietor of Kg/Kandegama S. M. (Private) School, Mr. D. L. F.'Pedris, J.P. of 15, China lane, Colombo, is appointed as the Manager of the said school in place of Mr. H. W. Amarasuriya, M.S.C., with effect from February 1, 1946.

Education Office, Colombo, March 23, 1946.

-IAN SANDEMAN, Director of Education. NOTICE is hereby given that applications have been received for grant-in-aid of the schools given below. Observations will be received not later than April 22, 1946. IAN SANDEMAN, Director of Education

Education Office,	
Colombo, March 22, 1946.	

1. CH/Walowita S. M. School        Roman Catholie Mission        School         2. KU/Hipawwa S. M. School        Salvation Army         Kur         3. J/Chavakachcheri T. G. School        Hindu Board of Education        Jaff         4. KU/Wilbawa S. M. School        Buddhist Theosophical Society        Kur         5. KG/Alapalawela S. M. School        Sasthrodaya Society        Keg         6. R/Panawenna S. M. School        Ratnapura Buddhist Educational Society        Keg         7. J/Kalaveddy Thidal T. M. School        Hindu Board of Education        Jaff         8. C/Maharagama S. G. School (Boralesgamuwa)        Child Protection Society           9. J/Manalkadu T. M. School        Roman Catholic Mission        Jaff         10. BT/Akkaraipattu T. M. School        Rama Krishna Mission        Batt         11. NG/Kurana S. M. School        Roman Catholic Mission        Batt	Difector of Education.
2.       KU/Hipawwa S. M. School       Salvation Army       Kur         3.       J/Chavakachcheri T. G. School       Hindu Board of Education       Jaff         4.       KU/Wilbawa S. M. School       Buddhist Theosophical Society       Kur         5.       KG/Alapalawela S. M. School       Buddhist Theosophical Society       Kur         6.       R/Panawenna S. M. School       Ratnapura Buddhist Educational Society       Keg         7.       J/Kalaveddy Thidal T. M. School       Hindu Board of Education       Jaff         8.       C/Maharagama S. G. School (Boralesgamuwa)       Child Protection Society       Cold         9.       J/Manalkadu T. M. School       Roman Catholic Mission       Jaff         10.       BT/Akkaraipatu T. M. School       Rama Krishna Mission       Batt         11.       NG/Kurana S. M. School       Nochool       Nochool       Nochool	Management. District in which school is situated.
2.       KU/Hipawwa S. M. School       Salvation Army       Kur         3.       J/Chavakachcheri T. G. School       Hindu Board of Education       Jaff         4.       KU/Wilbawa S. M. School       Buddhist Theosophical Society       Kur         5.       KG/Alapalawela S. M. School       Sasthrodaya Society       Keg         6.       R/Panawenna S. M. School       Ratnapura Buddhist Educational Society       Ratr         7.       J/Kalaveddy Thidal T. M. School       Hindu Board of Education       Jaff         8.       C/Maharagama S. G. School (Boralesgamuwa)       Child Protection Society       Cold         9.       J/Manalkadu T. M. School       Roman Catholic Mission       Jaff         10.       BT/Akkaraipattu T. M. School       Rama Krishna Mission       Batt         11.       NG/Kurana S. M. School       Nochool       Nochool       Nochool	Roman Catholic Mission Chilaw
4. KU/Wilbawa S. M. School        Buddhist Theosophical Society        Kur         5. KG/Alapalawela S. M. School        Sasthrodaya Society        Keg         6. R/Panawenna S. M. School        Sasthrodaya Society        Keg         7. J/Kalaveddy Thidal T. M. School        Hindu Board of Educational Society        Ratt         8. C/Maharagama S. G. School (Boralesgamuwa)        Child Protection Society        Column Catholic Mission          9. J/Manalkadu T. M. School        Roman Catholic Mission        Jaffi         10. BT/Akkaraipattu T. M. School        Rama Krishna Mission        Batt         11. NG/Kurana S. M. School        Roman Catholic Mission        Nego	Salvation Army Kurunegala
5. KG/Alapalawela S. M. School        Sasthrodaya Society        Keg         6. R/Panawenna S. M. School        Ratnapura Buddhist Educational Society       Ratnapura Budd	Hindu Board of Education Jaffna
6. R/Panawenna S. M. School        Ratnapura Buddhist Educational Society.       Rat.         7. J/Kalaveddy Thidal T. M. School        Hindu Board of Education        Jaff         8. C/Maharagama S. G. School (Boralesgamuwa)        Child Protection Society        Color         9. J/Manalkadu T. M. School        Roman Catholic Mission        Jaff         10. BT/Akkaraipattu T. M. School        Rama Krishna Mission        Batt         11. NG/Kurana S. M. School        Roman Catholic Mission        Nego	
7. J/Kalaveddy Thidal T. M. School       Hindu Board of Education       Jaffi         8. C/Maharagama S. G. School (Boralesgamuwa)       Child Protection Society       Cold         9. J/Manalkadu T. M. School       Roman Catholic Mission       Jaffi         10. BT/Akkaraipattu T. M. School       Rama Krishna Mission       Batt         11. NG/Kurana S. M. School       Nego       Nogo	Sasthrodaya Society Kegalla
8. C/Maharagama S. G. School (Boralesgamuwa)       Child Protection Society       Colo         9. J/Manalkadu T. M. School       Roman Catholic Mission       Jaffi         10. BT/Akkaraipattu T. M. School       Rama Krishna Mission       Batt         11. NG/Kurana S. M. School       Roman Catholic Mission       Nege	
8. C/Maharagama S. G. School (Boralesgamuwa)       Child Protection Society       Cold         9. J/Manalkadu T. M. School       Roman Catholic Mission       Jaff         10. BT/Akkaraipattu T. M. School       Rama Krishna Mission       Batt         11. NG/Kurana S. M. School       Roman Catholic Mission       Negative	Hindu Board of Education Jaffna
10.       BT/Akkaraipattu T. M. School        Rama Krishna Mission        Batt         11.       NG/Kurana S. M. School        Roman Catholic Mission        Nege	
11. NG/Kurana S. M. School Roman Catholic Mission Neg	
12. BT/Sittandi T. M. School Rama Krishna Mission Batt	
	Rama Krishna Mission Batticaloa
13. C/Rajagiriya S. M. School Roman Catholic Mission Colo	Roman Catholic Mission Colombo

NOTICE is hereby given that applications have been received for grant-in-aid of the schools given below. Observations will be received not later than April 22, 1946.

\*

-. 3. A deposit of at least 25 per cent. at the descretion of the officer conducting the sale is payable immediately after the sale of each item. In the event of a bidder not completing payment within three days of the date of approval of the sale as indicated on the Customs Notice Board the deposit will be liable to forfeiture.

	payment within three days of the date of approval of the sale
Education Office, IAN SANDEMAN,	as indicated on the Customs Notice Board the deposit will be
Colombo, March 22, 1946. Director of Education.	liable to forfeiture.
District in which	Preventive Office.
Name of School. the school is	Serial No. Number and Description.
situated.	-
1. BD/Kumbukkon Estate T. M. School Badulla	1442 8 Osram Electric Bulbs
2. BD/Oliyamondy Estate T. M. School Badulla	1458 39 Lead Printing Blocks (Tamil)
3. BD/Tonacombe Estate T. M. School Badulla	1459 577 Lead Printing Types (Tamil)
4. K/Gallakelle Group Estate T. M. School . Kandy	,, 1,737 do. (Tamil)
5. KG/Ambanpitiya Estate (No. 1) T. M.	,, 55 do. Blocks
School Kegalla	,, 2 do. Small Blocks
6. KG/Ambanpitiya Estate (No. 2) T. M.	50 47 Hair Combs
School Kegalla	,, 9 Shaving Brushes
7. KG/Etanawala Estate T. M. School Kegalla	., 97 Tooth Brushes
	,, 2 Dozen Dressing Combs in boxes
8. KL/Kinneraley Estate T. M. School Kalutara 9. KL/Mohamedi Estate T. M. School Kalutara	,, 2 Nu Lok Padlocks
	,, 7 Gillette Safety Razors
10. N/Wavendon Estate T. M. School Nuwara Eliya	", 1 do."
11. R/Pallawala Estate T. M. School Ratnapura	53 36 Captivator Compacts
12. K/Meddagoda Estate T. M. School Kandy	57 . 1 Radio Set
13. K/Wattakelle Estate T. M. School Kandy	4 Detterior
14. G/Akmimana Citrus Estate T. M. School Galle	89 4 Yards Tweed Palmbeach (Grey)
15. KG/Miyanowita Estate T. M. School Kegalla	
16. MR/Mawaralla Estate T. M. School Matara	
17. K/Tuniagalla Estate T. M. School Kandy	
18. BD/Shawlands Estate T. M. School Badulla	
19. N/Ritnajeriya Estate T. M. School Nuwara Eliya	Needles 
20. N/Warwick Estate T. M. School Nuwara Eliya	07 C llon Student
21. K/Mahakanda Estate T. M. School Kandy	,, 67 Collar Studs
	229 I Bottle Gilbeys Scotch Whisky
	265 1 parcel containing 42 combsNobility
Sale.	,,
NOTICE is hereby given that, subject to the conditions	" 1 Tin Cuticura Powder
NOTACE is hereby given that, subject to the conditions	287 2 Bottles Hudsons Very Old Brandy
governing Customs sale, three catamerans will be offered for	(one open)
stile by public auction at the Custom House, Point Pedro,	307 7 Packets Ever Ready Batteries (36
on Friday, April 12, 1946, at 11 A.M.	batteries in each pkt.)
Prospective bidders are advised to ascertain for themselves	6 Large Ever Ready Batteries
the condition of the catamarans before purchase.	254 4 <sup>3</sup> / <sub>4</sub> yards Tweed (Brown)
Nog To 522 526 and 527 E. J. BALABATNAM.	1384 22 yards Serge
Nos. Jc. 522, 526 and 527, E. J. RAJARATNAM,	1384 22 yards Sorgo
Nos. Jc. 522, 526 and 527, E. J. RAJARATNAM, H. M. Customs, for Collector of Customs, N. P.	1384 22 yards Sorgo No. 15 Warshouse.
Nos. Jc. 522, 526 and 527, E. J. RAJARATNAM, H. M. Customs, For Collector of Customs, N. P. Jaffna, March 21, 1948.	No. 15 Warehouse.
Nos. Jc. 522, 526 and 527, E. J. RAJARATNAM, H. M. Customs, For Collector of Customs, N. P. Jaffna, March 21, 1946.	No. 15 Warehouse. Marks. Nos. Number and Description.
۰	No. 15 Warehouse. Marks. Nos. Number and Description. EMT 1/4 4 bales towels
Sale of confiscated Boat "S' Maria ".	No. 15 Warshouse.         Marks.       Nos.       Number and Description.         EMT       1/4       4 bales towels         EMT       5       1 bale sport shirts
Sale of confiscated Boat "S' Maria ".	No. 15 Warehouse.         Marks.       Nos.       Number and Description.         EMT       .       1/4        4 bales towels         EMT       .       5        1 bale sport shirts         EMT       .       5        1 bale scoloured bed sheets
Sale of confiscated Boat "S' Maria ". NOTICE is hereby given that the under-mentioned boat will be sold by public auction by the Assistant Collector of	No. 15 Warehouse.         Marks.       No.       Number and Description.         EMT       .       1/4        4 bales towels         EMT       .       1/4        4 bales towels         EMT       .       1 bale sport shirts         EMTC        1/2        2 bales coloured bed sheets         EMTC        3/4        2 bales towels and 15 dozen
Sale of confiscated Boat "S' Maria". NOTICE is hereby given that the under-mentioned boat will be sold by public auction by the Assistant Collector of Customs, Mannar, on April 39, 1946, at 4.30 F.M. at the	No. 15 Warehouse.         Marks.       Nos.       Number and Description.         EMT       .       1/4        4 bales towels         EMT       .       5        1 bale sport shirts         EMT       .       5        1 bale scoloured bed sheets
Sale of confiscated Boat "S' Maria ".	No. 15 Warehouse.         Marks.       Nos.       Number and Description.         EMT       .       1/4       .       4 bales towels         EMT       .       5       .       1 bale sport shirts'         EMTC       .       1/2       .       2 bales coloured bed sheets         EMTC       .       3/4       .       2 bales towels and 15 dozen handkerchiefs
Sale of confiscated Boat "S' Maria". NOTICE is hereby given that the under-mentioned boat will be sold by public auction by the Assistant Collector of Customs, Mannar, on April 30, 1946, at 4.30 P.M. at the Customs Jetty, Mannar, where it can be inspected.	No. 15 Warehouse.         Marks.       No.       Number and Description.         EMT       .       1/4        4 bales towels         EMT       .       1/4        4 bales towels         EMT       .       1 bale sport shirts         EMTC        1/2        2 bales coloured bed sheets         EMTC        3/4        2 bales towels and 15 dozen
Sale of confiscated Boat "S' Maria". NOTICE is hereby given that the under-mentioned boat will be sold by public auction by the Assistant Collector of Customs, Mannar, on April 30, 1946, at 4.30 P.M. at the Customs Jetty, Mannar, where it can be inspected. Description of Boat.	No. 15 Warehouse.         Marks.       Nos.       Number and Description.         EMT       .       1/4       .       4 bales towels         EMT       .       5       .       1 bale sport shirts'         EMTC       .       1/2       .       2 bales coloured bed sheets         EMTC       .       3/4       .       2 bales towels and 15 dozen handkerchiefs         Delft Grill.
Sale of confiscated Boat "S' Maria". NOTICE is hereby given that the under-mentioned boat will be sold by public auction by the Assistant Collector of Customs, Mannar, on April 30, 1946, at 4.30 P.M. at the Customs Jetty, Mannar, where it can be inspected. Description of Boat. One boat made of mango wood : length 36 ft., width 4 ft.	No. 15 Warehouse.         Marks.       Nos.       Number and Description.         EMT       .       1/4       .       4 bales towels         EMT       .       5       .       1 bale sport shirts'         EMTC       .       1/2       .       2 bales coloured bed sheets         EMTC       .       3/4       .       2 bales towels and 15 dozen handkerchiefs         Delft Grill.       5 KT       .       4 cases glass Bangles ex ss.
Sale of confiscated Boat "S' Maria". NOTICE is hereby given that the under-mentioned boat will be sold by public auction by the Assistant Collector of Customs, Mannar, on April 30, 1946, at 4.30 P.M. at the Customs Jetty, Mannar, where it can be inspected. Description of Boat. One boat made of mango wood : length 36 ft., width 4 ft.	No. 15 Warehouse.         Marks.       Nos.       Number and Description.         EMT       .       1/4       .       4 bales towels         EMT       .       5       .       1 bale sport shirts'         EMTC       .       1/2       .       2 bales coloured bed sheets         EMTC       .       3/4       .       2 bales towels and 15 dozen handkerchiefs         Delft Grill.
Sale of confiscated Boat "S' Maria". NOTICE is hereby given that the under-mentioned boat will be sold by public auction by the Assistant Collector of Customs, Mannar, on April 30, 1946, at 4.30 P.M. at the Customs Jetty, Mannar, where it can be inspected. Description of Boat. One boat made of mango wood : length 36 ft., width 4 ft. 5 inches, depth 2 ft. 4 in. and rips, 22	No. 15 Warehouse.         Marks.       Nos.       Number and Description.         EMT       .       1/4       4 bales towels         EMT       5       1 bale sport shirts'         EMTC       1/2       2 bales coloured bed sheets         EMTC       3/4       2 bales towels and 15 dozen handkerohiefs         Delft Grill.         5 KT       4 cases glass' Bangles ex ss. "Haiyang" of 29/11/45
Sale of confiscated Boat "S' Maria". NOTICE is hereby given that the under-mentioned boat will be sold by public auction by the Assistant Collector of Customs, Mannar, on April 30, 1946, at 4.30 P.M. at the Customs Jetty, Mannar, where it can be inspected. Description of Boat. One boat made of mango yood : length 36 ft., width 4 ft. 5 inches, depth 2 ft. 4 in. and rips, 22 Articles belonging to the Boat.	No. 15 Warehouse.         Marks.       Nos.       Number and Description.         EMT       .       1/4       4 bales towels         EMT       .       5       1 bale sport shirts'         EMTC       1/2       2 bales coloured bed sheets         EMTC       3/4       2 bales towels and 15 dozen handkerohiefs         Delft Grill.         5 KT       4 cases glass' Bangles ex ss. "Haiyang" of 29/11/45         Baggage Office.
Sale of confiscated Boat "S' Maria". NOTICE is hereby given that the under-mentioned boat will be sold by public auction by the Assistant Collector of Customs, Mannar, on April 30, 1946, at 4.30 P.M. at the Customs Jetty, Mannar, where it can be inspected. Description of Boat. One boat made of mango yood : length 36 ft., width 4 ft. 5 inches, depth 2 ft. 4 in. and rips, 22 Articles belonging to the Boat.	No. 15 Warehouse.         Marks.       Nos.       Number and Description.         EMT       .       1/4        4 bales towels         EMT        5        1 bale sport shirts'         EMTC        1/2        2 bales coloured bed sheets         EMTC        3/4        2 bales towels and 15 dozen handkerchiefs         Delft Grill.       5       KT        4 cases glass' Bangles ex ss. "Haiyang" of 29/11/45         Baggage Office.       Unclaimed Goods.       1000000000000000000000000000000000000
Sale of confiscated Boat "S' Maria". NOTICE is hereby given that the under-mentioned boat will be sold by public auction by the Assistant Collector of Customs, Mannar, on April 30, 1946, at 4.30 P.M. at the Customs Jetty, Mannar, where it can be inspected. Description of Boat. One boat made of mango yood : length 36 ft., width 4 ft. 5 inches, depth 2 ft. 4 in. and rips, 22 Articles beinging to the Boat. One rudder, 2 sails, 2 masts, 4 poles, 4 planks, and one	No. 15 Warehouse.         Marks.       Nos.       Number and Description.         EMT       1/4       4 bales towels         EMT       5       1 bale sport shirts         EMTC       1/2       2 bales coloured bed sheets         EMTC       3/4       2 bales towels and 15 dozen handkerchiefs         Delft Grill.       5 kT       4 cases glass' Bangles ex ss.         "Haiyang" of 29/11/45       Baggage Office.         Unclaimed Goods.       Description.
Sale of confiscated Boat "S' Maria". NOTICE is hereby given that the under-mentioned boat will be sold by public auction by the Assistant Collector of Customs, Mannar, on April 30, 1946, at 4.30 P.M. at the Customs Jetty, Mannar, where it can be inspected. Description of Boat. One boat made of mango wood : length 36 ft., width 4 ft. 5 inches, depth 2 ft. 4 in. and rips, 22 Articles belonging to the Boat. One rudder, 2 sails, 2 masts, 4 poles, 4 planks, and one reacher.	No. 15 Warshouse.         Marks.       Nos.       Number and Description.         EMT       .       1/4       4 bales towels         EMT       .       1 bale sport shirts'         EMTC       1/2       2 bales coloured bed sheets         EMTC       1/2       2 bales coloured bed sheets         EMTC       3/4       2 bales towels and 15 dozen handkerchiefs         Delft Grill.       5 KT       4 cases glass' Bangles ex ss. "Haiyang" of 29/11/45         Baggage Office.       Unclaimed Goods.         Date       Serial No.       Description.         March,       1943       835       One case
Sale of confiscated Boat "S' Maria". NOTICE is hereby given that the under-mentioned boat will be sold by public auction by the Assistant Collector of Customs, Mannar, on April 30, 1946, at 4.30 P.M. at the Customs Jetty, Mannar, where it can be inspected. Description of Boat. One boat made of mango yood : length 36 ft., width 4 ft. 5 inches, depth 2 ft. 4 in. and rips, 22 Articles beinging to the Boat. One rudder, 2 sails, 2 masts, 4 poles, 4 planks, and one eachor. H. M. Customa K. V. RENGANATHAN,	No. 15 Warehouse.         Marks.       Nos.       Number and Description.         EMT       .       1/4       4 bales towels         EMT       .       1 bale sport shirts         EMT       5       1 bales coloured bed sheets         EMTC       1/2       2 bales coloured bed sheets         EMTC       3/4       2 bales towels and 15 dozen handkerohiefs         Delft Grill.       5 KT       4 cases glass Bangles ex ss. "Haiyang" of 29/11/45         Baggage Office.       Unclaimed Goods.         Date       Serial No.       Description.         March,       1943       835       One case
Sale of confiscated Boat "S' Maria". NOTICE is hereby given that the under-mentioned boat will be sold by public auction by the Assistant Collector of Customs, Mannar, on April 30, 1946, at 4.30 P.M. at the Customs Jetty, Mannar, where it can be inspected. Description of Boat. One boat made of mango yood : length 36 ft., width 4 ft. 5 inches, depth 2 ft. 4 in. and rips, 22 Articles beinging to the Boat. One rudder, 2 sails, 2 masts, 4 poles, 4 planks, and one eachor. H. M. Customa K. V. RENGANATHAN,	No. 15 Warehouse.         Marks.       Nos.       Number and Description.         EMT       .       1/4        4 bales towels         EMT        5        1 bale sport shirts         EMT        5        1 bale sport shirts         EMTC        1/2        2 bales coloured bed sheets         EMTC        1/2        2 bales coloured bed sheets         EMTC        1/2        2 bales coloured bed sheets         EMTC        3/4        2 bales coloured bed sheets         EMTC        3/4        2 bales towels and 15 dozen handkerchiefs         Delft Grill.       5       KT        4 cases glass' Bangles ex ss. "Haiyang" of 29/11/45         Baggage Office.       Unclaimed Goods.       Date       Serial No.       Description.         March,       1943        835        One case       Maltamith spiced spirits         October,       1945        3884        One parcel       2       tins
Sale of confiscated Boat "S' Maria". NOTICE is hereby given that the under-mentioned boat will be sold by public auction by the Assistant Collector of Customs, Mannar, on April 30, 1946, at 4.30 P.M. at the Customs Jetty, Mannar, where it can be inspected. Description of Boat. One boat made of mango wood : length 36 ft., width 4 ft. 5 inches, depth 2 ft. 4 in. and rips, 22 Articles belonging to the Boat. One rudder, 2 sails, 2 masts, 4 poles, 4 planks, and one reacher.	No. 15 Warehouse.         Marks.       Nos.       Number and Description.         EMT       .       1/4       4 bales towels         EMT       5       1 bale sport shirts'         EMTC       1/2       2 bales coloured bed sheets         EMTC       1/2       2 bales towels and 15 dozen handkerohiefs         Delft Grill.       5         5 KT       4 cases glass' Bangles ex ss. "Haiyang" of 29/11/45         Baggage Office.       Unclaimed Goods.         Date       Serial No.       Description.         March, 1943       835       One case       Maltamith spiced spirits         October, 1945       3884       One parcel 2 tins cigarettes
Sale of confiscated Boat "S' Maria". NOTICE is hereby given that the under-mentioned boat will be sold by public auction by the Assistant Collector of Customs, Mannar, on April 39, 1946, at 4.30 P.M. at the Customs Jetty, Mannar, where it can be inspected. Description of Boat. One boat made of mango food : length 36 ft., width 4 ft. 5 inches, depth 2 ft. 4 in. and ribs, 22 Articles belonging to the Boat. One rudder, 2 sails, 2 masts, 4 poles, 4 planks, and one anchor. H. M. Customs K. V. RENGANATHAN, Mannar, March 27, 1946. Assistant Collector of Customs.	No. 15 Warshouse.         Marks.       Nos.       Number and Description.         EMT       .       1/4       4 bales towels         EMT       .       1/4       4 bales towels         EMT       .       5       1 bale sport shirts'         EMTC       1/2       2 bales coloured bed sheets         EMTC       3/4       2 bales towels and 15 dozen handkerchiefs         Delft Grill.         5 KT       4 cases glass' Bangles ex ss.         "Haiyang" of 29/11/45          Baggage Office.       Unclaimed Goods.         Date       Serial No.       Description.         March, 1943       835       One case       Maltamith spiced spirits         October, 1945       3884       One parcel 2 tins eigarettes         October, 1945       4486       One Bottle Whisky
Sale of confiscated Boat "S' Maria ". NOTICE is hereby given that the under-mentioned boat will be sold by public auction by the Assistant Collector of Customs, Mannar, on April 30, 1946, at 4.30 P.M. at the Customs Jetty, Mannar, where it can be inspected. Description of Boat. One boat made of mango yood : length 36 ft., width 4 ft. 5 inches, depth 2 ft. 4 in. and rips, 22 Articles beinging to the Boat. One rudder, 2 sails, 2 masts, 4 poles, 4 planks, and one acchor. H. M. Custom, K. V. RENGANATHAN, Mannar, March 27, 1946. Assistant Collector of Customs. NOTICE is hereby given that the under-mentioned packages	No. 15 Warehouse.         Marks.       Nos.       Number and Description.         EMT       .       1/4       4 bales towels         EMT       .       1       bales sport shirts'         EMT       .       5       1 bale sport shirts'         EMT       5       1 bale scoloured bed sheets         EMTC       1/2       2 bales coloured bed sheets         EMTC       3/4       2 bales towels and 15 dozen handkerchiefs         Delft Grill.       5       KT         5 KT       4 cases glass Bangles ex ss. "Haiyang" of 29/11/45         Baggage Office.       Unclaimed Goods.         Date       Serial No.       Description.         March,       1943       835       One case         October,       1945       3884       One parcel 2 tins cigarettes         October,       1945       4486       One Bottle Whisky         October,       1945       4880       Three Cartons cigarettes
Sale of confiscated Boat "S' Maria". NOTICE is hereby given that the under-mentioned boat will be sold by public auction by the Assistant Collector of Customs, Mannar, on April 39, 1946, at 4.30 P.M. at the Customs Jetty, Mannar, where it can be inspected. Description of Boat. One boat made of mango yood : length 36 ft., width 4 ft. 5 inches, depth 2 ft. 4 in. and rips, 22 Articles beinging to the Boat. One rudder, 2 sails, 2 masts, 4 poles, 4 planks, and one Mannar, March 24, 1946. Assistant Collector of Customs. NOTICE is hereby given that the under mentioned packages which have been lying in the Customs premises will be sold by	No. 15 Warehouse.         Marks.       Nos.       Number and Description.         EMT       .       1/4       4 bales towels         EMT       .       5       1 bale sport shirts'         EMT       5       1 bales coloured bed sheets         EMTC       1/2       2 bales coloured bed sheets         EMTC       1/2       2 bales towels and 15 dozen handkerchiefs         Delft Grill.         5 KT       2 bales glass Bangles ex ss. "Haiyang" of 29/11/45         Baggage Office.         Unclaimed Goods.         Date       Serial No.       Description.         March,       1943       835       One case         October,       1945       3884       One parcel       2 tins cigarettes         October,       1945       4890       Three Cartons cigarettes         October,       1945       4890       Three Cartons cigarettes         October,       1945       5388       One tin cigarettes
Sale of confiscated Boat "S' Maria ". NOTICE is hereby given that the under-mentioned boat will be sold by public auction by the Assistant Collector of Customs, Mannar, on April 30, 1946, at 4.30 P.M. at the Customs Jetty, Mannar, where it can be inspected. Description of Boat. One boat made of mango yood : length 36 ft., width 4 ft. 5 inches, depth 2 ft. 4 in. and rips, 22 Articles beinging to the Boat. One rudder, 2 sails, 2 masts, 4 poles, 4 planks, and one Mannar, March 21, 1946. Assistant Collector of Customs. NOTICE is hereby given that the under-mentioned packages which have been lying in the Customs premises will be sold by Public Auction on April 9, 1946, from 1.30 P.M. onwards	No. 15 Warehouse.         Marks.       Nos.       Number and Description.         EMT       .       1/4        4 bales towels         EMT        5        1 bale sport shirts'         EMT        5        1 bales coloured bed sheets         EMTC        1/2        2 bales coloured bed sheets         EMTC        1/2        2 bales towels and 15 dozen handkerohiefs         Delft Grill.       5       KT        4 cases glass' Bangles ex ss. "Haiyang" of 29/11/45         Baggage Office.       Unclaimed Goods.       Description.         March,       1943        835       One case Maltamith spiced spirits         October,       1945        3884       One parcel 2       tins cigarettes         October,       1945        4486       One Bottle Whisky       Ctober, 1945        5388       One tin cigarettes         November,       1945        6112       One used overcoat
Sale of confiscated Boat "S' Maria". NOTICE is hereby given that the under-mentioned boat will be sold by public auction by the Assistant Collector of Customs, Mannar, on April 30, 1946, at 4.30 P.M. at the Customs Jetty, Mannar, where it can be inspected. Description of Boat. One boat made of mango food : length 36 ft., width 4 ft. 5 inches, depth 2 ft. 4 in. and ribs, 22 Articles beinging to the Boat. One rudder, 2 sails, 2 masts, 4 poles, 4 planks, and one auchor. H. M. Customs K. V. RENGANATHAN, Mannar, March 21, 1946. Assistant Collector of Customs. NOTICE is hereby given that the under mentioned packages which have been lying in the Customs premises will be sold by Public Auction on April 9, 1946, from 1.30 P.M. onwards inless previously cleared.	No. 15 Warshouse.         Marks.       Nos.       Number and Description.         EMT       1/4       .4 bales towels         EMT       .5       .1 bale sport shirts         EMT       .5       .1 bales coloured bed sheets         EMTC       .1/2       .2 bales coloured bed sheets         EMTC       .1/2       .2 bales coloured bed sheets         EMTC       .3/4       .2 bales towels and 15 dozen handkerchiefs         Delft Grill.       5 KT       4 cases glass Bangles ex ss.         "Haiyang" of 29/11/45       Baggage Office.         Unclaimed Goods.       Unclaimed Goods.         Date       Serial No.       Description.         March,       1943       .835       One case         October,       1945       .3884       One parcel       2 tins eigarettes         October,       1945       .4486       One Bottle Whisky       2 tins eigarettes         November, 1945       .6112       One used overcoat       November, 1945       .6217
Sale of confiscated Boat "S' Maria ". NOTICE is hereby given that the under-mentioned boat will be sold by public auction by the Assistant Collector of Customs, Mannar, on April 30, 1946, at 4.30 P.M. at the Customs Jetty, Mannar, where it can be inspected. Description of Boat. One boat made of mango food : length 36 ft., width 4 ft. 5 inches, depth 2 ft. 4 in. and rips, 22 Articles beinging to the Boat. One rudder, 2 sails, 2 masts, 4 poles, 4 planks, and one achor. H. M. Customs K. V. RENGANATHAN, Mannar, March 27, 1946. Assistant Collector of Customs. NOTICE is hereby given that the under-mentioned packages which have been lying in the Customs premises will be sold by Public Auction on April 9, 1946, from 1.30 P.M. onwards inless previously cleared. 2. All goods sold by th not cleared within three clear days	No. 15 Warehouse.         Marks.       Nos.       Number and Description.         EMT       .       1/4       4 bales towels         EMT       .       1       bales sport shirts'         EMT       .       5       1 bale sport shirts'         EMT       5       1 bale sport shirts'         EMTC       1/2       2 bales coloured bed sheets         EMTC       3/4       2 bales towels and 15 dozen handkerohiefs         Delft Grill.       5       KT         5 KT       2 bales office.         Unclaimed Goods.       Description.         March,       1943       835         October,       1945       3884         One parcel       2 tins cigarettes         October,       1945       4486         Ore bottle Whisky       6112         October,       1945       6217         November,       1945       6217         November,       1945       6217         November,       1945       6217         One ompty attache case       November, 1945
Sale of confiscated Boat "S' Maria ". NOTICE is hereby given that the under-mentioned boat will be sold by public auction by the Assistant Collector of Customs, Mannar, on April 30, 1946, at 4.30 P.M. at the Customs Jetty, Mannar, where it can be inspected. Description of Boat. One boat made of mango yood : length 36 ft., width 4 ft. 5 inches, depth 2 ft. 4 in. and rips, 22 Articles beinging to the Boat. One rudder, 2 sails, 2 masts, 4 poles, 4 planks, and one achor. H. M. Custom, K. V. RENGANATHAN, Mannar, March 27, 1946. Assistant Collector of Customs. NOTICE is hereby given that the under-mentioned packages which have been lying in the Customs premises will be sold by Public Auction on April 9, 1946, from 1.30 P.M. onwards inless previously cleared. 2. All goods sold but not cleared within three clear days after the date of approval of the sale as indicated in the	No. 15 Warehouse.         Marks.       Nos.       Number and Description.         EMT       1/4       4 bales towels         EMT       5       1 bale sport shirts         EMT       5       1 bales coloured bed sheets         EMTC       1/2       2 bales coloured bed sheets         EMTC       3/4       2 bales towels and 15 dozen handkerchiefs <i>Delft Grill.</i> 4 cases glass' Bangles ex ss. "Haiyang" of 29/11/45         Baggage Office.       Unclaimed Goods.         Date       Serial No.       Description.         March, 1943       835       One case       Maltamith spiced spirits         October, 1945       3884       One parcel 2 tins eigarettes       eigarettes         October, 1945       4486       One Bottle Whisky       eigarettes         October, 1945       588       One tin cigarettes         November, 1945       6217       One used overcoat         November, 1945       7228       One empty attache case         November, 1945       7540       One cycle wheel
Sale of confiscated Boat "S' Maria". NOTICE is hereby given that the under-mentioned boat will be sold by public auction by the Assistant Collector of Customs, Mannar, on April 30, 1946, at 4.30 P.M. at the Customs Jetty, Mannar, where it can be inspected. Description of Boat. One boat made of mango vood : length 36 ft., width 4 ft. 5 inches, depth 2 ft. 4 in. and rips, 22 Articles beinging to the Boat. One rudder, 2 sails, 2 masts, 4 poles, 4 planks, and one achor. H. M. Customs K. V. RENGANATHAN, Mannar, March 22, 1946. Assistant Collector of Customs. NOTICE is hereby given that the under-mentioned packages which have been lying in the Customs premises will be sold by Public Auction on April 9, 1946, from 1.30 P.M. onwards inless previously cleared. 2. All goods sold but not cleared within three clear days after the date, of approval of the sale as indicated in the Customs Notice Board will become liable to the payment of	No. 15 Warehouse.         Marks.       Nos.       Number and Description.         EMT       1/4       4 bales towels         EMT       5       1 bale sport shirts         EMT       5       1 bales coloured bed sheets         EMTC       1/2       2 bales coloured bed sheets         EMTC       3/4       2 bales towels and 15 dozen handkerchiefs <i>Delft Grill.</i> 4 cases glass' Bangles ex ss. "Haiyang" of 29/11/45         Baggage Office.       Unclaimed Goods.         Date       Serial No.       Description.         March, 1943       835       One case       Maltamith spiced spirits         October, 1945       3884       One parcel 2 tins eigarettes       eigarettes         October, 1945       4486       One Bottle Whisky       eigarettes         October, 1945       588       One tin cigarettes         November, 1945       6217       One used overcoat         November, 1945       7228       One empty attache case         November, 1945       7540       One cycle wheel
Sale of confiscated Boat "S' Maria ". NOTICE is hereby given that the under-mentioned boat will be sold by public auction by the Assistant Collector of Customs, Mannar, on April 30, 1946, at 4.30 P.M. at the Customs Jetty, Mannar, where it can be inspected. Description of Boat. One boat made of mango yood : length 36 ft., width 4 ft. 5 inches, depth 2 ft. 4 in. and rips, 22 Articles beinging to the Boat. One rudder, 2 sails, 2 masts, 4 poles, 4 planks, and one achor. H. M. Custom, K. V. RENGANATHAN, Mannar, March 27, 1946. Assistant Collector of Customs. NOTICE is hereby given that the under-mentioned packages which have been lying in the Customs premises will be sold by Public Auction on April 9, 1946, from 1.30 P.M. onwards inless previously cleared. 2. All goods sold but not cleared within three clear days after the date of approval of the sale as indicated in the	No. 15 Warehouse.         Marks.       Nos.       Number and Description.         EMT       .       1/4       4 bales towels         EMT       .       5       1 bale sport shirts'         EMT       5       1 bale scolured bed sheets         EMTC       1/2       2 bales colured bed sheets         EMTC       1/2       2 bales colured bed sheets         EMTC       3/4       2 bales towels and 15 dozen handkerchiefs         Delft Grill.       5 KT       4 cases glass Bangles ex ss. "Haiyang" of 29/11/45         Baggage Office.       Unclaimed Goods.         Date       Serial No.       Description.         March,       1943       835       One case         October,       1945       3884       One parcel 2 tins cigarettes         October,       1945       4890       Three Cartons cigarettes         October,       1945       6112       One used overcoat         November, 1945       6217       One bundle tats         November, 1945       7228       One empty attache case         November, 1945       740       One cycle wheel

		Baggag	e Offi	ice.
		For feite	d Go	ods.
B. O. Case No.		Serial No		Description.
90/45	••	4016	••	One parcel cincina parts
95/45	••	4893		One bag knitting wool
3/46		5582		One bottle gm
15/46	••	9396	••	One parcel (5) pkts. cigarottes
17/46	••	1552	••	One parcel (10) pkts. sigarettes
TMC 15/42/189			••	One Gold Waist Band
MNC 118/42				
No. A 177 H. M. Custor Colombo, March	'ns,	1946.		E. F. DE FONSEKA, for Principal Collector.

AN old tree of Antiaris toxicaria, "Riti Tree", about 100 feet high with a girth measurement of 8 feet 2 inches at 5 feet from ground, will be sold by public auction at 10  $\triangle$ .M. on Saturday, April 20, 1946, at Botanic Gardens, Gampaha.

Full value must be deposited immediately after the sale and the tree must be cut and removed within two weeks so as not to damage the surrounding trees, &c.

The timber is considered useful for making chests and ceiling boards, &c.

For further particulars, please apply to Curator, Botanie Gardens, Gampaha.

> D. M. A. JAYAWEERA Acting Curator, R. B. G.

Peradeniya, March 20, 1946.

# For Sale.

A fair quantity of steel posts for foncing and constructional work available. May be inspected at Government Steel Rolling Factory, Maradana. Offers entertained.

Director of Commerce and Industries.

#### Notarial Preliminary Examination.

AN examination for candidates intending to enter into Articlos of Apprenticeship with a view to becoming Notaries Public practising in the Sinhalese or Tamil languages will be held by the Director of Education in Colombo on Saturday, October 26, 1946, and Monday, October 28, 1946, and the following days.

There are fifteen vacancies for articled clerks. 2.

The examination will be a competitive one. Candidates 3 will be required to reach the under-mentioned minimum standards :

(1) Arithmetic

50 per cent. of the maximum marks for the subject.

(2) Language, comprising-

Writing.

(a) Dictation (Spelling.

(b) Composition.

(c) Reading.

(d) Grammar. 60 per cent. of the maximum

marks for the subject. and 60 per cent. of the total marks obtainable in the aggregate.

The syllabus is-

Arithmetic (Sinhalese and Tamil).-The principles and processes of arithmetic applied to whole numbers and vulgar and decimal fractions; common weights and measures; the metric system; approximations; contracted methods of multiplication and division; division of decimal fractions; ratio and proportion; percentage; profit and loss; averages; simple and compound interest; exchange problems; stocks and shares; mensuration of simple surfaces and solids; problems on practical applications of arithmetic.

Grammar (Sinhalese).—A comprehensive knowledge of Sinhalese grammar with special reference to the modern development of the language. Questions will be put on idiom and syntax. Study of "Sidat Sangarawa" and its later criticism recommended.

(Tamil).-A knowledge of Tamil Grammar. Elementary prosody and rhetóric is expected. The following books are recommended for study :-

(1) Nannool Viruthy (Navalar Edition).

Yapparunkalakkarikai. Nambi Akapporul. (2)

(3) (4) Thandialankaram.

Composition (Sinhalese and Tamil) .- Essay, précis-writing, and paraphrasing.

Dictation (Sinhalese and Tamil) .- An unseen passage from a standard author (marks will be awarded for hand-writing on this paper).

Reading .--Unseen passages from standard authors or journals to be read and explained.

Before applying for admission to the examination every candidate must give at least three months' notice to the Government Agent of the Province in which he or she resides. The notice must state the language and district in which the candidate proposes to practise, and the three months' notice must have expired before the date of making application for admission to the examination. Notice given to the Assistant Government Agent of the District is not sufficient.

5. The application must be addressed to the Registrar-General in Form A in the Second Schedule to the Notarisa Ordinance (Chapter 91), and must be written in the English language and contain the following particulars :-

(i.) The place in which the applicant resides.

- (ii.) His or her ago
- (iii.) The name of the prostor under whom he or she intends to serve Articles. (iv.) The district and the language in which he or she
- proposes to practise.

The application must bear a duly cancelled stamp of Rs. 10 and must be accompanied by (a) an acknowledgment of the notice given by the candidate to the Government Agent, (b) certificates (one at least not more than three months old) to the candidate's character and qualifications (if the candidate has been previously employed a certificate from last employer should also be furnished), and (c) proof of the candidate's age.

(a) If a candidate is rejected owing to his or her not satisfying the conditions for admission to the examination, a refund will be made of 3/5 of the value of the stamps affixed to his or her application.

(b) If a candidate who has been admitted to the examination  $gives notice of with drawal from the examination to the {\bf Registrar-}$ General not less than 7 days before the date of the examination,. or if a candidate who has been admitted to the examination is prevented from sitting for it owing to illness and such illness is supported by a certificate from a qualified medical officer, a refund will be made of one half of the value of the stamps affixed to the candidate's application. (c) A refund will not be granted in any other case.

Every candidate must send the Registrar-General anapplication for admission to the examination, in his or her own hand-writing and in the language in which he or she proposes to practise, in addition to the application in Englishrequired by paragraph 5 above.

9. Applications must reach the office of the Registrar-General not later than Friday, August 30, 1946.

10. An admission card and a signature form will be posted to every candidate who is admitted to the examination at the address given in his or her application. The admission card and the signature form (duly filled up) must be produced at the place and time of the examination.

11. Exemption from dictation, composition, reading, and grammar will be granted to those candidates who have passed the Intermediate or Final Examination of the Oriental Studies Society, or the Sinhalese section or Tamil section of the Bachelor of Arts Examination of the London University, or the Tamil section of the Bachelor of Arts Examination of the Madras University, or the Panditha Examination or the Bala Panditha Examination of the Madura Tamil Sangam. Candidates claiming exemption under this paragraph must furnish, with their applications, proof of possession of the necessary qualifications.

Registrar-General's Office, Colombo, March 21, 1946.	R. B. NAISH, Registrar-General.
	`

## Time Table.

	9 to 11, Anthmetic (Sinhalese and Tamil), 11.10 to 11.40 Dictation (Sinhalese and Tamil).
October 26, 1946	Tamil). 1.00  to  2.00  Composition (Sinhalese and  1.00  to  2.00  Composition (Sinhalese and  1.00  to  1.00  to
	Tamil).
	2.10 to 3.40 Grammar (Sinhalese and Tamil).
	( Tamil).
0.4.1.00.1046	- - nd

Reading (Sinhalese and Tamil).

October 28, 1946, and following days

#### Vacancies for Jailers-Department of Prisons and Probation.

APPLICATIONS are invited for appointment as Jailers, Class II., in the permanent and pensionable establishment of the Department of Prisons and Probation. Salary Rs. 1,260 to Rs. 2,100 per annum by annual increments of Rs. 84 with free uniform and a boot allowance.

2. Applicants should (a) be Ceylonese by nationality and domicile; (b) have on April 27, 1946, attained the age of 20, but not attained the age of 29 except in the case of ex-Service candidates who have been honourably discharged from the Armed Forces where the period of mobilized service will be allowed to be deducted in respect of the upper age limit prescribed; (c) have passed the London Matriculation (S. S. C. English in the case of ex-Service candidates) or conjuglent or bicher avening in English and have a sound equivalent or higher examination in English and have a sound knowledge of either Sinhalese or Tamil; and (d) be of good moral character and sound constitution and physically fit for service in any part of the Island.

3. Applications from persons who are already members of the Public or Local Government Services will not be entertained, unless recommended by and forwarded through the Head of the Department concerned with an endorsement; that the applicant is projected for the property if that the applicant is available for release or transfer, if selected, within one month from the date of selection.

4. Applications which should conform to the pro forma set out below and be accompanied by copies of birth, educational, character and other certificates should be addressed to the undersigned by designation and not by name and should reach this office not later than April 27, 1946. Personal letters, interviews or canvassing in any form by or on behalf of any applicant will be considered a disqualification.

#### C. C. SCHOKMAN,

Commissioner of Prison and Probation Services. Prison and Probation Headquarters,

Colombo, March 26, 1946.

Application for appointment as a Jailer in the Department of Prisons and Probation.

- Name in full : Surname : -1. Christian or other names : ----
- Nationality :
- 3
- Age and date of Birth : ---4.
- Single or Married : -Present Address : -5.
- Home address or place of domicile : -6.
- Father's name and occupation : -
- Are you possessed of immovable property ? If so, where 8 situated, and of what extent ?
- Educational qualifications : -9.
- ----- Tamil : --
- Particulars of civil employments, if any, with dates and 10.
- cause of leaving: \_\_\_\_\_\_.
  11. Particulars of any athletic distinction, if any, and of service, in any Military, Defence Force or Cadet Corps with dates and cause of discharge : -
- Have you undergone a course of physical training or Gymnastics? If so, state standard of proficiency:
- Have-you been engaged in Scouting or Unpaid Social 13 Work ? If so, give particulars :
- Particulars of any other special qualifications 14. or experienco:
- Are you free from debt or pecuniary embarrassment? 15.
- Have you been convicted or bound over by a Court of Law? If so, give date and particulars: 16.
- 17. Have you ever been a candidate for the Prison Service or any other branch of the Public Service ! If so, give particulars and dates of such applications and the nature of the reply received : -

Signature : -

#### Post of District Supervisor of Milk Feeding Centres, Ruwanwella Electoral Area.

APPLICATIONS will be received by me, for the above post up to 4 P.M., on April 12, 1946.

2. Applicants should be Ceylonese resident in the electoral area and should be between the ages of 25 and 40, physically fit and should produce proof of age if called upon to do so. Applicants should have passed the Senior School Certificate equivalent or higher examination and should possess a sound knowledge of Sinhalese.

3. The post is temporary and non-pensionable and carries a salary of Rs. 200 per mensem plus war allowance. Condi-tions of service will be governed by regulations applicable to temporary employees in the Public Service.

4. Applications should be in the applicant's own handwriting and his full name and address given in block letters. All previous employment and nature of work performed should be stated and the reasons for leaving such employment. Copies of recent testimonials not exceeding three should be attached to the application, originals to be produced if and when the applicant is called for interview.

5. Applications from officers in the permanent service of Government or from Government Pensioners will not be entertained.

6. The successful candidate will be required to furnish security either in cash or in immovable property to the value of Rs. 2,000.

7. The successful candidate will also be required to purchase either a motor car or motor cycle immediately, for travelling on official duty for which he will be given a commuted travelling allowance.

8. The selected candidate will be required to take up appointment on May 1, 1946.

K. VAITHIANATHAN, Colombo, March 26, 1946. Food Commissioner (Supplies).

# Recruitment of Special Apprentices for Posts in the Buildings and Permanent Way Branches of the Way and Works Department, Ceylon Government Railway.

APPLICATIONS will be received up to 4.30 P.M. on April 10, 1946, by the Chief Engineer, C. G. R., Colombo, from those who desire to gain admission to the grade of Special Apprentice to undergo training with a view to filling vacancies in the grades of Overseers, Assistant Foremen, and Foremen in the Buildings and Permanent Way Branches of the Way & Works Department of the Ceylon Government Railway.

2. Candidates must furnish proof that they are Ceylonese, i.e.\_\_

- (a) A British subject born in Ceylon, one of whose parents was born in Ceylon ; or
- (b) A British subject who is a descendant of a person falling within stategory (a), or
  (c) A British subject deemed by the Governor, with the advice of the Board of Ministers, in view of special circumstances, to be a Ceylonese.

They must be unmarried, have passed the Senior School Certificate (English) Examination (with "Mathematics") or higher examination and must produce a certificate of good character from the Principal or Headmaster of the School which they last attended.

Candidates must not be less than 16 or more than 21 years of age on April 10, 1946, and must produce satisfactory proof of age. The Chief Engineer may admit candidates above the latter age who have good practical training else-where, or who have special educational qualifications. Other things being equal preference will be given to sons and close relatives of Railway employees.

4. The period of mobilised service with the fighting forces since September 3, 1939, inclusive, may be deducted from the age of any Ceylonese candidate honourably discharged from these forces in computing his age for the purpose of the age limit prescribed.

As regards educational qualifications a pass in the Junior School Certificate (English) Examination (with "Mathematics") will be accepted from such candidates.

5. Candidates must be of good physique and will be required to pass a medical examination (including eyesight) test) before appointment.

6. The programme of practical training will be as under :----

Buildings	Branch-
-----------	---------

First year Second yea	 r <i></i>	Workshops Ratmalana Drawing Office and Surveying (Ele- mentary)
$\mathbf{T}$ hird $\mathbf{y}$ ear	•••	Office and Timekeeping and practical experience
Fourth yea	r	Practical experience

Permanent Way Branch-

Fırst year	Workshops Ratmalana, Drawing Office
Second year	and Surveying (Elementary) Office and Timekeeping and practical
	experience
Thırd year Fourth year	Practical experience

7. During the period of training, Apprentices will be required to study the subjects laid down in Schedule A, attend such classes as may be prescribed at the Ceylon Technical

Such classes as may be presented at the object returns. College and obtain the requisite certificates. Apprentices will be required to pass examinations in Departmental Rules and Timekeeping, Technical subjects appertaning to their Branch and also other subjects as pro-vided for in the syllabus; failure to do so may result in termination of their services. termination of their services.

Date : -

#### Schedule A.

Subject for study before promotion to the grade of Overseer :-

Building Branch.

English Composition,

Arithmetic,

Railway and Sub-departmental Rules and Timekeeping, Building Construction (Elementary),

Estimates and Quantities.

#### Permanent Way Branch.

Elementary Drawing and sketching,

English Composition,

Arithmetic,

Railway and Sub-departmental Rules and Timekeeping,

Permanent Way: Questions to be based on examples in "Cole" or other approved manual on permanent way and simple mathematics of same.

8. Special Apprentices (and their guardians) will be required to sign an indenture binding themselves to serve for the full period of their apprenticeship (four years).

#### 9. Rates of Pav-

During Training :-

		к	s. e.	
$\mathbf{F}$ irst year	••	1	<b>20</b> pe	r diem
Second year	••	1	<b>4</b> 0	"
$\mathbf{T}$ hird year		1	60	,,
Fourth year, a partmental	after passing f Examination		240	,,
Fourth year,	after passing	second		
Department	al Examinatio	n	30	,,

A pass in the first Departmental Examination is compulsory before the end of the third year. After completing both parts of the examination and on completion of training an apprentice will be promoted Overseer on the Fixed Establishment.

Promotion to the grade of Assistant Foreman will be dependent on the occurrence of vacancies and the suitability of the employees concerned.

10. Leave, Free Passes, &c.—Employees under this scheme whilst on daily pay will be eligible for the usual privileges allowed to Special Apprentices under training. On promotion to pensionable status, they will be entitled to the privileges granted to New Entrants to the Public Service.

11. Applications must be made on forms, which can be obtained from the Office of the Chief Engineer, C. G. R., McCallum road, Colombo. When applying for the forms, applicants must state their age and educational qualifications.

General Manager's Office, C. G. R., Colombo, March 25, 1946.

J. E. S. BODGER, Acting General Manager.

#### Department of Medical and Sanitary Services.

Training Class for Sanitary Assistants.

APPLICATIONS from Ceylonese (men). will be received by the Director of Medical and Sanitary Services, P. O. Box 500, Colombo, for an examination for the selection of candi-dates for the Training Class for Sanitary Assistants.

Applicants should be between the ages of 19 and 24 on May 4, 1946, and should have passed the Senior School Certificate (English) or an equivalent or a higher examination.

Applications will also be entertained from ex-servicemen (Ceylonese) or Servicemen (Ceylonese) to be released before July 1, 1946, who have passed the Junior School Certificate (English) or an equivalent or a higher examination. They will also be allowed to deduct from their ages the period of a active service in the recent war, to fall below the upper age limit mentioned above. They will not be required to sit for the Entrance Examination, but will be selected at the interview.

3. Particulars regarding training, &c., and application forms are obtainable from this Office on or before April 9, 1946. Prospective applicants should state date of birth and educational qualifications, and service period if the concessions in paragraph 2 above are applicable, when making requests for application forms, &c. No requests for applica-tion forms, &c., not containing this information will be complied with, and applications will not be acknowledged.

4. Applications close at 12 noon on April, 16, 1946. Applications should not be addressed personally to the undersigned or to any officer of this Department.

> S. F. CHELLAPPAH. Director of Medical and Sanitary Services.

#### Irrigation Department.

APPLICATIONS are invited for the post of Assistant Mechanical Superintendent, Irrigation Department. Salary scalo Rs. 5,400-Rs. 300-Rs. 6,600.

Applicants must be of good educational standard and 2. they should have served a recognized apprenticeship in a mechanical ongineering workshop, and have had subsequent experience of at least five years in the maintenance and major repairs of excavators, trawler tractors and construc-tional plant in general. They should have held positions in charge of workshops and be capable of controlling labour.

3. The posts will be declared pensionable in due course. The appointment will be on probation for a period of two years. The selected candidate, if not already in Government service, will be required to pass a medical examination as to physical fitness. Ho will also be required to furnish security to physical fitness. in a sum of Rs. 3,000.

4. The grant of leave and other conditions of service will in the case of new entrants to the Public Service, be governed by the recommendations contained in Sessional Paper VIII. of 1934.

5. Application with copies of testimonials must be sent addressed to the Director of Irrigation P. O. Box 500, Colombo, and not to the under-signed by name, to reach this office on or before April 6, 1946.

Applications from those already in Government service will be considered only if forwarded through the Heads of their Department.

#### S. G. TAYLOR, Director of Irrigation.

Office of the Director of Irrigation, P. O. Box 500, Colombo.

#### National Savings Movement of Ceylon.

#### Post of Superintendent.

APPLICATIONS are invited from Ceylonese for the post of Superintendent, National Savings Movement. The post of non-pensionable and temporary with Provident Fund benefits and is terminable on one month's notice. The salary attached to the post is Rs. 3,200–250 and 300–Rs. 6,600.

2. Applications on forms which may be obtained from this Department should reach the Commissioner, National Savings Movement, before noon on April 15, 1946.

3. Applicants must hold a degree of a recognized British University or of the University of Ceylon or possess business or administrative experience as a Staff Officer in a Mercantile Firm. They must be less than 30 years of age.

The selected candidate will be required to serve in any part of the Island and will be subject to the Public Service Regulations, Financial Regulations, General Orders and Departmental Orders. The grant of leave and holday warrants will be as applicable to new entrants to the Public Service.

5. Applications from permanent Government Servants will not be entertained.

6. Duties-The selected candidate will be expected to contact people, arrange for meetings, deliver addresses in Sinhalese and English on the aims and objects of the National Savings Movement of Ceylon, form Savings Groups, inspect and check the accounts of such groups and interest people generally in investment, s in National Savings (Ceylon Government Loans, Ceylon Savings Certificates, Ceylon Savings Bank and Post Office vings Bank).

Bible Colon

		K. Y. DANIEL.
House, Unior	чсө,	Commissioner.
nbo, March 21	16.	National Savings Movement.

### Head Draughtsman.

#### Irrigation Department.

APPLICATIONS are invited from Ceylonese for the post of Head Draughtsman in the Irrigation Department, Ceylon. Candidates must have had 10 years' experience in the Drawing Office of a large Civil Engineering establishment and must be capable of preparing detailed designs and quantities for reinforced concrete and masonry bridges, dams sluices, and other hydraulic structures.

2. Appointment will be on agreement for three years. Salary scale Rs. 4,000 to Rs. 5,800 per annum by annual increments of Rs. 180. The selected candidate may be required to contribute to the Public Service Provident Fund.

3. The grant of leave and other conditions of service will, in the case of a now ontrant to the Public Service, be governed by the recommendations in the Sessional Paper VIII. of 1934. Applications from those already in Government Service will be considered only if forwarded through the Heads of their Department.

4. Candidates should apply by letter to the Director of Irrigation, P. O. Box 500, Colombo, before April 15, 1946, stating age, and full particulars of qualifications and experience with copies of recent testimonials in regard to their qualifications and practical experience.

S. G. TAYLOR, Director of Irrigation.

Office of the Director of Irrigation, P. O. Box 500, Colombo.

#### Local Government Department.

WANTED immediately a Temporary Stenographer, male, minimum speed in Shorthand 100 words per minute and in typing 40 words per minute. Salary Rs. 2 50 per diem and war allowance during trial period of six months; thereafter if found suitable Rs. 80 per mensem rising by annual increments of Rs. 5 to Rs. 150 per mensem with Rent Allowance.

Apply stating age, previous and present employment (if any) speed in Shorthand and Typewriting annexing copies of tw, recent testmonials to Commissioner of Local Governmento P. O. Box 500, Colombo, before April 12, 1946.

Colombo, March 21, 1946.

THE Assistant Government Agent, Matale, will receive applications until April 5, 1946, for the under-mentioned posts for the working of Matale and Ovala Estates to be acquired for village expansion :---

		Rs.	c.	
l Manager	Salary	 250	0	per month
l Tea Maker	do.	 75	0	do.
1 Head Conductor	do.	 75	- 0	do.
1 Tapping Conductor	do.	 75	- 0	do.
1 Rubber Maker	do.	 75	0	do.
1 Engine Driver	do.	 35	0	do.
1 Clerk	do.	 38	0	do.
1 Dispenser (part time)	do.	 <b>45</b>	0	do.
1 Food Production Oversed	er do.	 1	25	per day
2 Watchers				

2. The estates are situated 4 miles from Matale and the route is along Matale-Dambulla P. W. D. road turning off to the right near 183 mile post and thence along Totagamuwa-Imbulandanda D. R. C. road.

3. The appointments are temporary and non-pensionable and will be terminated on one month's notice.

4. Except for the posts of Watchers, Dispenser and Engine Driver, for the other posts, applicants with experience of estate work and a Farm School Training will be preferred.

	-	C. SITTAMPALAM,
March 15, 1946.		Assistant Government Agent, Matale.

### The Designs Ordinance (Cap. 124).

IN compliance with the requirements of rule 10 of the rules made under section 32 of the Designs Ordinance (Cap. 124) notice 'is hereby given that the Copyright in the Design No. 782 m Class 3 in the name of CALLENDER'S CABLE & CONSTRUCTION COMPANY, LIMITED (a British company), Hamilton House, Victoria Embankment, London, E.C. 4, England, manufacturers and engineers, was duly extended for a period of five years from May 13, 1946.

Colombo, March 20, 1946.

R. B. NAISH, Registrar of Designs.

# Department of Commerce and Industries.

NOTICE is hereby given that an application has been received for Grant-in-Aid of the following weaving school:---

Name of School. Situation. Polwatta Weaving School - Polwatta, Ambalangoda in Galle District

Observations for or against this application will be accepted not later than April 27, 1946.

D. H. BALFOUR.

Director of Commerce and Industries.

Colombo, March 29, 1946.

Name of School.

# Department of Commerce and Industries.

NOTICE is hereby given that an application has been received for Grant-in-Aid of the following weaving school ;—

Situation.

Beliwatta Weaving School ... Beliwatta in Matara District Observations for or against this application will be accepted not later than April 27, 1946.

D. H. BALFOUR, Director of Commerce and Industries. Colombo, March 29, 1946.

#### Cost of Living Index Number, Working Class, Colombo Town.

(Average Price N Group.	Tovembe	r, 1942=1 Weight	. Nu	ndex Imber 1, 1946
Food		6 <b>3 · 66</b>	••	110
Fuel & Light		7.26	••	109
House Rent	• •	7.06	••	122
Clothing		8.78	••	169
Miscellaneous	• •	13.24	••	157
Tota	,l	100.00	••	122
Index Number, March, November, 1942 = 100)	1946 	(Average	Price .	122
INDEX NUMBER		RCH, MBER,	1946 19 <b>38-</b> -	
(AVERAGE PRICE, APRIL, $1939 = 100$ )	NOVE 	лизек,		223

#### Bearness Allowance payable on Estates to Labourers to whom Wages Boards decisions do not apply.

IT is hereby notified for general information that as the Index Number for estate labourers for the month of March, 1946, is 227, the Dearness Allowance payable for each working day in March, 1946, to labourers to whom minimum wages under the Wages Boards Ordinance are not payable is as follows:--

	Up-co	untry.	. Mid	-country	r. Lo	w-country.
	C	ents.	·	Cents.		Cents.
A male labourer .	•	51	••	<b>5</b> 0	••	48
A female labourer		41	••	40	••	<b>3</b> 8
A child labourer .	•	41	••	40	••	<b>3</b> 8

The classification of an estate as Up, Mid or Low shall be as in Notification No. 281 of December 21, 1940, published in the *Government Gazette* of December 23, 1940.

Colombo, March 25, 1946.

A. E. CHRISTOFFELSZ, Commissioner of Labour.

	530		<b>P</b> .	ART I.	(Gener	(AL) C	EYLON	GOV.	ERNM	ENT	GAZ	JETT.	£ N	LARCH	: 29, 	1946		
یے • •	E, No. 45 OF 1938.		that licence. ed by any other applicant ny reasonable time at the	on. Where the objection	50. ctive number of the motor	ances for lorries in respect cite the serial, numbers of	•	J. N. ARUMUGAM, Commissioner of Motor Transport.	Remarks.	To convert bus into a lorry			1	1	ł	11	In replacement of X 8549	In replacement of D 2499 —
	MOTOR CAR ORDINANCE,	or general information.	ay make objection against the issue of the area of operation which is propos the application for that licence at a	WEDNESDAY, APRIL 17, 1946. med by the person making the objecti	ps (uncancelled) to the value of Rs. [2 licant for the licence and to the distinc	tents will be of no avail. se or are themselves applicants for lice ir vehicles in the area applied for or	uoted.	J Commissio	Purpose for which Lorry will be used.	Transport of salt, paddy and rice Hre and private use	Hire	Transport of green leaf and estate produce. Private use For hire	Private use. Transport of fish, &c., to Admiralty and Mihtary	Prıvate use. Delivery of match labels. Transport of paper, ink, År.	Government contract from Veyan- goda station to stores	Hirng	do. Prıvate use. Propaganda work ın connection with imports	Hırıng · · · · · · · · · · · · · · · · · · ·
	List of Appleations for Licences for Lorries for 1946.	or licences for lorrnes for the rest of the year, $1946$ , is published below for general information. es. &c	ration proposed by any applicant for a licence for a lorry, is stuated, m pplicant for a licence, for a lorry in respect of the whole or any part of ther person.	autorury in respect or the inspectator of any application. maport, Colombo, so as to be received by him not later than 2 P.M. ON do by a writhen statement on good and suitable paper which shall be sig shalf by such body or a partner of the firm, as the case may be.	ction is made by any person other than a licensing authority, bear stam jection is based and shall indicate, by reference to the name of the app	tement of objection. Any objections not conforming to these requirements will be of no avail. entitling them to object, <i>i.e.</i> , whether they are holders of valid hoences or are themselves applicants for licences for lorries in respect bleant. They are also requested for give the registered number of their vehicles in the area applied for or cite the serial numbers of	to the serial number given to the application in the list should be g ${\bf t}$ , ${\bf t}$ , ${\bf t}$ . These for innspection Re. 1.		Proposed Area of Operation.	lawakella	and Ruwars Drys Commits, runspringe and County and Market North-Western Province and Colombo District and Southern Province and route Galle-Colombo, Kelaanya, Hunuputiya southern Province and route Galle-Colombo, Kelaanya, Hunuputiya			Colornbo and Negombo Districts	Colombo-Veyangoda	Kogalla, Avissavella and Colombo Northern Province, Jaffna-Anuradhapura, Puttalam, Colombo Province of Uva	Kurunegala and Colombo Districts Contral Province, Anuradhapura. Jaffna, Trincomalee, Batticaloa, Province of Uva, Nuwara Eliya District, Colombo, Ratnapura	male
		IN terms of section 46 of the Motor Car Ordinance, No. 45 of 1938, a list of applications for li The following extract from the Ordinance applies to objections agamst the issue of licences,	" 46(2). (a) Any licensing authority within whose area any part of the area of operation proposed by any applicant for a licence for a lorry is stuated, may make objection against the issue of that licence. 46(2). (b) Any person who is the holder of a valid licence, or who is himself an applicant for a licence, for a lorry in respect of the whole or any part of the area of operation which is proposed by any other applicant may on payment of the prescribed fee, make objection against the issue of the licence to such other person. 46(4). Any person, who is entitled under sub-section (b) to make objection to the issue of any licence, for a lorry in respect of the prescribed fee, make objection against the issue of the prescribed fee, may on payment of the prescribed fee, make objection against the issue of the reason of any licence, may, on payment of the prescribed fee, make not ender sub-section (b) to make objection to the issue of any licence, may, on payment of the prescribed fee, instended and the reasonable turne at the section by the reasonable turne at the	Office of the Commissioner . Froview, now ver, naw now payaour or payaour or any monthy in respect or ne inspectation. To make a new strate below to the Commissioner of Motor Transport, Colondo, so as to be received by him not later than 2 P.M. ON WEDNESDAY, APRIL 17, 1946. Ujections must be made in the marrow at a papilication for a licence for a lorry shall be made by a written statement on good and suitable paper which shall be signed by the person making the objection. Where the objection is made by stray or protection firm, it shall be signed by a person duty authorised in that behalf by such body or a partner of the firm, as the ease may be.	<ol> <li>Every objection shall be made in duplicate and the original shall, where the objection is made by any person other than a licensing authority, bear stamps (uncancelled) to the value of Rs. [2 50.</li> <li>Every statement of objection shall set out the specific grounds on which the objection is based and shall indicate, by reference to the name of the applicant for the licence and to the distinctive number of the motor car, the application in respect of which the objection is made.</li> </ol>	4. No objection relating to more than one motor car shall be made in any one statement of objection. Any objections not conforming to these requirements will be of no avail. Objectors under section 46 (2) are requested to state clearly in their objections the facts entitling them to object, <i>i.e.</i> , whether they are holders of valid heenes or are themselves applicants for licences for lorries in respect of the value of the area applied for or cite the serial number of the registered number of their vehicles in the area applied for or cite the serial number of the resistered number of the area applied for or cite the serial number of the resistered number of the area applied for or cite the serial number of the resistered number of the factor.	there application is in respect of any application for a licence for a lorry" undern costruction" the serial number given to the application in the list should be quoted. If the objection is in respect of any application for a licence for a lorry" where a series is the series of the application in the list should be quoted.	Office of the Commissioner of Motor Transport, Colombo, March 23, 1946.	Serial Distinctive Carrying Name and Address of Applicant. No. Capacity. Cont.	M. I. M. Sakkaf, Kotuwegoda, Matara C. P. H. Dharmaratno, Kahatagashinne estate, Huri-	kaduwa 3701 G 861 60 D.C. Abeysiriwardena, Colombo road, Chilaw 3798 IC 152 70 P.L. Jmadasa, Andaradeniya Group, Deniyaya	Under W. U. Liyanage, Mahahana Group, Paraduwa, Akuressa construction	3816 Do 60 G. L. E. Ferera, 195, Colombo Streeb, Azaruy 3817 Do 12 J. F. A. Fernando, 2, Sea avenue, Colpetty	3818 Do 20 N. V. G. Amarasena, The Empire Printing and Engraving Works, Waragoda, Kelaniya	3819 Do — S. P. Handrick Appuhamy, Kumbaloluwa, Veyangoda	  ng and		<ul> <li>3832 60 C. Supramaniam, Rambukpitiya, Nawalapıtıya</li> <li>3833 Uner 30 or 40 K. I. L. Abdul Majeed, Bandarawela</li> </ul>

÷

.

Remarks.	In replacement of IC 6	In replacement of IC 12	In replacement of IC 80	In replacement of IC 115	In replacement of IC 145	In replacement of D 1704	ł	In renlacement of U 1062		1	In place of CE 47, requisi-		In place of CE 273, requisi- tioned		In place of X 9775	1	To convert car D 2287	ē	11	11		To convert car X 7783	I		1	Į	1		I	ł	1	In replacement of D 2666	In place of D 2717	•	1		الم
Purpose for which Lorry will be used.	Transport for hire of estate products	do	do. `	do.		Transport for hire	do	Durata usa and hira	Priveate use. Towing breakdown	Service Himing			Private use. Transport of estate	Transport of metal Private use and hiring	Hiring	do	do. Privata use. Transport of conte.	vegetables	Hiring Transport for hire of estate goods	Transport for hire of estate goods Private use. Transport of estate	goods Himm	Private use. Transport of milk	from dairy to consumers Hirng		do.	do.	For use as a caravan	FOR USE AS AN AMDULANCE	do	: : E	Private use. Transport of copra- cocomit oil and rubber	Huring	do. i			Hiring	As an ambulance Mainly for private use but hiring also
Proposed Area of Operation.	Province of Uva, Badulla to Colombo, Kelanıya, Huniupitiya, Kolon-	do	do	do	do	Kandy Nuwaraa, Eliya and Kegalla Districts and Nawalapitiya to $Colombo$	Colombo District and Colombo to Trincomalee via Puttalam and	Anuradhapura, Colombo to Badulla va Ratnapura	Colombo District north of Kelani river and Ratrapura District	Wandr- and Metala Dictionates	ive District and Colombo to Kandanola	OUDITION LIEU, INUMARA LIEUTA LIEUTAN OUDITION OU INAILAPUA	Kandy Distinct and route Kandy to Colombo	Western Provmce Uva and Southern Provmces. Route Wellawaya to Colombo, Kelanıva, Hunupitiya, Kolonnawa <i>vı</i> a Ratnapura and hıgh level		Elutiva-Colombo, Matara, Hambantota			Colombo and Ratnapura Districts Tition factory to Ulapane station, Shamrock, Rambukpitiya,	Aotmate, ec. Mawamella-Colombo and Kekırawa Mawara and Galle Districts		Colombo and Aandy Diskricus	Colombo-Matale via Yatawatta		Colombo-Talawakelle via Ginigathena and Kandy	Western and North Western I for these	Whole Island	do	do		Colombo Dustrict	Ň	radhapura viá Negombo and Fuitslam Kandy District	•		Negombo, Colombo, Kurunegala and Puttalam	All Island To Colombo and anywhere in Central Province
Name and Address of Applicant.	The Ceylon Motor Transit Co., Ltd., Kanatta road,	do	' do:.	do	do.	S. Wickremesooriya & Co., Nawalapitiya	W. A. Silmon, 3, 2nd Fishor's lane, Pettah, Colombo		D. D. MISHURH, GOURGENIN, GEIDFORD S. A. Wijesundara, Meepe Garage, Padukka		od Wolmonius	:	. M. A. Palis Appuhamy, Kurmetuya, Talatuoya	. V. Kandiah, Kadawata M. S. Amarasuriya, Wellawaya	S. M. A. O. M. Cassim Horombarra Narammela	ìĦ	E. Gurusinghe, Katandola estate, Elpitiya	· A. I. WOWMAN INCURSTOLIA, GALAGOUALE	. L. N. Perera, Weragala, Padukka . K. M. A. S. Fareed, Tilton estate, Nawalapitiya	. N. H. Mohamed, Greenfield Tea Factory, Mawanella David Wangasekera, Tippola estate, Akuressa		. C. D. INMITH, 2014, DAUGUSCOUR FORU, DAUGY	Dairy, 531, 2nd Division, Maradana . Ceylon Carriers, Ltd., 754, Naga Buildug, Prince street,	Pettah, Colombo	,	. T. J. Armerssekers. 454. Galle road. Kollunitiva	. W. Eugene Fernando, 162, Regent street, Maradana	do.		do.	. S. Kanapathy Chettiar, Sri Krishna Copra and Rubber	Mills, 282, Grandpass road, Cuonuo . H. D. Siriyardena, 391, Prince of Wales. avenue	Grandpass H M Pinnchi Banda, Kurnda Koswetiya, Geltoya,	Peradeniya	. G. H. Podusingho, c/o G. H. John Singho & Co., Koslanda	. R. A. D. Simon Appuhany, 50, 3rd Tammitta, Negombo	. R. P. Simon, Reliable Motor Works, Matara . S. Gooneratne, Mahawela estate, Mahawela
Distinctive Carrying No. Capacity.	Under 70	Do 70	Do 70	Do. : 70 :	: :	Do	Do 60		Do 50	- Q	: : : :	:	Do 70	Do 70 .	Do 60	: :	:	:	Z 9246 30	Z 3009 30 . A 3479		$\begin{array}{cccccccccccccccccccccccccccccccccccc$	construction 70		•••	Do.	Do. 10	Do.		: :	Do. :: 70 .	. Do 70 .	Do :	•	. Do 60	· Do 60 .	Do.
Serial No.	3834	:	3836	3837	3839	\$842	3843		3846	2047	3850	••• 0000	3851	3852 3853	3854	3880	3881	7000	4002 4056	4130 4136	40 L T	4296	4298		4299	4301	4302	4303	4305	4306	. 4307	4308	4309		4310	4311	4312 4313

## PART I. (GENERAL) - CEYLON GOVERNMENT GAZETTE - MARCH 29, 1946

532	PART I. (GENERAL) -	- CEYLON	GOVERNMENT GAZETTE — MARCH 29, 1946
, Remarks. To licence D 2482 in place of A 1272 To convert car <b>E</b> 645	Proposes to purchase CE 4418 and lecence on this application 	Replacement of D 2206 Replacement of C 6265	To convert car Q 983 To convert car X 3171 To convert car X 3171 To place of Z 9974, requisi- tioned
<sup>†</sup> Purpose for which Lorry will be used. Transport of mails Private use. Carriage of bought green leaf	Private use and for hire Private use. Transport of goods of his stores Previate use. Transport of estate Hiring Hiring Hiring Fivute use. Hiring Hiring	Hiring. Contract with Commodity Purchase Furchase Hiring Furvate use. Carriage of flour, &c., for the bakery	use. Transport of coconuts antract with Government i use. Transport of toldy use to carry vegetable to use. Carrage of estate and produce mapper goods in connection insport goods in connection his wholesale business use. Transport of estate use. Distribution of hread biscuits use. Transport of oggs, sh, &c., in connection with his out of Ggoods in contract buse. Carriage of bought leaf ouse for transport of green e use. Carriage of bought leaf use and hire. Transport of de goods and hire. Transport of de and hire. Transport of e and hire. Transport of the and hire. Transport of the and hire. Transport of a goods
;;;;;;;;;;;;;;;;;;;;;;;;;;;;;;;;;;;;;;	bo via Ramboda and	nd route to Kandy <i>viá</i>   niya, Galle and Matara	<ul> <li>Batticaloa, Kandy,</li> <li>Batticaloa, Kandy,</li> <li>Jolombo and Matara</li> <li>Jaitticaloa</li> <li>Batticaloa</li> <li>and Badulla</li> <li>Colombo, Akuressa-</li> <li>Slombo</li> </ul>
Proposed Area of Operation. icipal limits	Prøvince of Uva Nuwara Eliya Dıstrict and route to Colombo Kegala Central Province Rakwana to Colombo Kandy District Kandy District	Colombo, Kurunegala and Kandy Districts and route to Kandy <i>vid</i> Kegala. Southern Province do. Kandy to Murutulawa. Kalutara District, Colombo, Hunupitiya, Kelaniya, Galle and Matara	Districts Districts Tissamaharama and Province of Uva Central Province and route to Colombo Western Province Kurunegala District to Jaffna, Trincomalee, Batticaloa, Kand, Badulla, Ratnapura, Puttalama, Negombo, Colombo and Matara Colombo to Pellawata estate via high level road. Colombo to Mor Unum and Colombo to Negombo Province of Uva and routes to Colombo and to Batticaloa Western: Province Northern and North-Gentral Province Kurunegala District Kurunegala District Calle, Weligama-Tehijawila Pathicaloa to Moneragala, Haputale Colombo and Badulla Matara-Deniyaya-Hayes, Morawaka-Matara-Colombo, Akures Galle, Weligama-Tehijawila Province of Uva Province of Uva Province of Uva Province State, Panaduro, Kalutara and Colombo, Kandy, Nuwara Eliya and Badulla Districts
Proposed Ar Wıthin Galle Municipal lımits Central Province	Prevince of Uva Nuwara Eliya District and rou Kegalla Central Province Rakwana to Colombo Kandy District Kandy District to Colombo	Colombo, Kurunegala a Kegala Southern Province Go. Kandy to Murutulawa Kalutara District, Colo	Districts Tissamaharama and Province of Uva Central Province and route to Colombo Western Province Kurunegala District to Jaffina, Trinc Badulla, Ratnapura, Puttalana Nego Colombo to Pelawatta estate via high le colombo to Pelawatta estate via high le truva and Colombo to Negombo Province of Uva and routes to Colombo Western Province Kurunegala District Kurunegala District Kurunegala, Haputale Col Batticaloa to Moneragala, Haputale Col Matara-Daniyaya-Hayes, Morawaka. Galle, Weligama. Felujiawila Province of Uva Randy, Nuwara Eliya and Badulla Dis Kandy, Nuwara Eliya and Badulla Dis
rress of Applicant. goda, Galle	d, Badulla uwara Eliya abo street, Kandy watta walapitiya	s road, Grandpass, wella ry, Murutalawa	Tavern. Martulkele Wolfendahl street, la
Adulta and Adultes of Applicant. S. V. A. Karnelis, Ethiligoda, Galle R. Poomalai, Mawatura, Ulapane General Manager, A. & E. Motor Tr Warthorama	<ul> <li>H. A. Jinasena, 3, Coffee Garden road, Badulla</li> <li>S. P. B. Peiris Sulva, Sisira Stores, Nuwara Bliya</li> <li>M. K. Mohamed Muthalib, 132, Colombo street, Kandy</li> <li>W. M. Diyonis Appuhamy, 54, Kahawatta</li> <li>V. Kannappa Chethar, Gimgathena</li> <li>C. Supramaniam, Rambulkpitiya, Nawalapitiya</li> <li>S. L. M. Sharufi, Dambadeniya</li> </ul>	<ul> <li>Pelis Perera, 75/25, Ferguson's road, Grand, Colombo</li> <li>L. A. de Sulva, Dodampahala, Dikwella</li> <li>H. H. Sugathapaka, Belatita</li> <li>N. Meera Lebbe, Godamuduna Bakery, Murutalawa,</li> <li>D. B. S. Sendanayake, Matugama</li> </ul>	<ul> <li>T. Arulis Sılva, Tissamaharama</li> <li>K. Velukututy, Huluganga Toddy essrs. Devar &amp; Co., 106-108, Nolombo</li> <li>A. Paulis Perera, Boptuya, Guriull</li> <li>S. Bulner, 494, 2nd Division, Mar</li> <li>B. Davith Singho, Hali-ela</li> <li>L. M. Mohamoodu, Alutgama Mill.</li> <li>M. Sultan, c/o I. Amajee, Grand J</li> <li>L. de Zylva, Dfullawa estate, Mah</li> <li>E. Perera, New City Stores, Marae</li> <li>James Appuhamy, Valauchenai</li> <li>R. M. Haniffa, Division 4, Kahmu</li> <li>S. Abeygunawardena, Morawaka</li> <li>P. B. Yapa, 2, Main street, Bandé</li> <li>Meyvappan, Manager, S. P. A. A</li> <li>Meyvappan, Manager, S. P. A. A</li> <li>Meyvappan, Manager, S. Shinner's rec</li> </ul>
Districtive Carpetry and No. Carpetry Cart Wider 20 S. Y construction 7 B. J Do 60 Gen	Do 25 . H. Do 70 . 8.1 Do 70 . M. Do 30 . V Do 30 . V Do 70 . 8.1	Do 70 Do 70 2455 6	<sup>1</sup> · · · · · · · · · · · · · · · · · · ·
Serial Dis No. 4314 <sub>co1</sub> 4315 4317	<b>4</b> 318 4319 4320 4322 4322 4329 4330	: :::	$\begin{array}{cccccccccccccccccccccccccccccccccccc$

532

.

## PART I. (GENERAL) --- CEYLON GOVERNMENT GAZETTE --- MARCH 29, 1946

•	PA	RT II. (LEO	GAL) CE	YLON GO				·····	, 
Remarks. 	To licence X 3601	Convert bus Z 1081 into a lorry In place of Z 7776 or CE 502 requisitioned	Bus Z 817 to be converted mto a lorry	11 111		1			. In place of lorry X 4479 . In place of D 3057 . In place of D 3057
Purpose for which Lorry will be used. Hirng?	use i va. use. Delivery va. led water, acıd, &c. i use and hirng	Private use. Transport or estate produce Private use Hiring. Transport of estate produce	Huring Pruvate. Estate transport To be used as a hearse Private use in connection with cigar and toharco business	Private use	Hiring	Private use. <sup>v</sup> copra, &c. Hırıng	H H	<ul> <li>Private and hurng</li> <li>Huring. Transport of timber</li> <li>For hure</li> <li>Private</li> <li>Hiro</li> <li>Hiro</li> </ul>	do. Private and hrre , Private Private Private and hire
Proposed Area of Operation. Kalutara and Gallo Districts and route from Panadure to Colombo	Kurunegala District and route Elabadagama to Colombo Central Province  Western Province  Western Province and route to Chilaw and Colombo	Matale and Kandy Districts Western Province, route to Kurunegala, Kulıyapıtiya and Colombo to Jaffna <i>via</i> Anuradhapura Dolosbage and Kotmale area estates	Colombo to Puttalam, Colombo to Mannar, Jaffina and Kurunegala Colombo-Kurunegala and North-Western Province Southern Province All Island	Waga to Colombo and within Colombo District Colombo, Ratnapura, Kandy, Nuwara Ehya, Badulla, Kurunegala, Galle and Matara Districts	Colombo District north of Kelani river, Colombo City, Colombo- Balangoda via Avissawella and high level road Southern Province and route Matara to Colombo	Matara District and route to Galle and Tissa Trincomalee District	Kalutara District and routes to Matara, Colombo and Humupitiya Western Province and Ratnapura District Western and Sabaragamuwa Provinces Ratnapura District and route Ratnapura to Colombo <i>via</i> Horana and Kesbowa	i beei a	Kegalla Jafina and Vavuniya Districts
Carrying Capacity. Name and Address of Applicant. Owt K. P. Fernando, 8, 6th Cross road, Panadure	<ul> <li>construction</li> <li>CB 3217</li> <li>T. P. N. K. Nadar, Ellabadagama, Pannala</li> <li>Undar</li> <li>W. N. Perera, 54A, Hospital road, Deyannewela road, construction</li> <li>Kandy</li> <li>Kandy</li> <li>Elia Industrial Corporation, Kadawata</li> <li>Do.</li> <li>20</li> <li>A. A. do S. Waityaratno, Ratnagara, Kudawaskaduwa,</li> </ul>	K 517 10 A.S. Perera, Mousakande Group, Gammaduwa Under 60 C. J. A. Fonseka, Welisara, Ragama construction 40 'Y. L. Letchumanan Chettiyar & Co., 75, Gampola road, Do 40 'Y. L. Letchumanan Chettiyar & Co., 75, Gampola road,	am Pulle, Wennappuwa lyugoda, Kelanıya apala, Igala, Elpitıya m, Tennevely North, Jaffina	<ol> <li>40 U. L. M. Samoen, 50 and 51, Kahahena, Waga</li> <li>60 G. D. Edwm Singto, Habarakada, Homagama</li> <li>30 P. M. Nadarajah, 223, Fifth Cross street, Colombo</li> <li>20 P. M. Raman, Bazaar street, Kochchikada</li> <li>30 K. Arunugam, Toddy Tavern, Nawalapitaya</li> </ol>	indiwela, Gampaha, I Engneering Works,	4858 Do 15 Zain Ibrahim, Kotuwegoda, Matara 4873 Do 40 D. E. H. P. Jayatilake, Secretary, Tradesmen's Construc-	<ul> <li>60-70 W. Edwin do Silva, Mahawaskaduwa, Kalutara</li> <li>60 R. S. Siriwansa, Potupitiya, Wadduwa</li> <li>60 G. H. Perera, Wowita Stores, Wowta, Bandaragama</li> <li>30 H. K. Edwin Perera, Mampe, Kesbewa</li> </ul>	<ul> <li>4892 Under 30 P. Chelliah, 2nd mulepost, Nallur, Jaffna</li> <li>4894 V 407 60 A. L. Don Albert, Roxana, Walpola, Angoda</li> <li>4895 CE 4038 60 A. S. Wimalakirti, 51, Lily avenue, Wellawatta</li> <li>4899 Z 9952 43 A. S. Wimalakirti, 51, Lily avenue, Wellawatta</li> <li>4910 CE 1933 344 K. S. Kannankunge, Toddy Taverri, No. 5, Harasbedda, Nurara Eliya</li> <li>4911 Z 4715 60 A. Kannah Kuda-ova, Lablukele</li> </ul>	a (10, 10, 10, 10, 10, 10, 10, 10, 10, 10,

-

i sha

~

.

## PART II. (LEGAL) --- CEYLON GOVERNMENT GAZETTE --- MARCH 29, 1946

Remarks.	11	ſ	In place of F 1316	` '	In place of Z 374	1 `	I	I	11	1	1		I	11	1		[	t	1	<b>I</b> 1	. 1	ł	1	J	1	l	In place of U 1186	I	I	t place of Z 8474	In place of U 1562	I	In place of IC 133		1	1
	::	:	면 :::	:	н Г. Г.	:	:	:	::	::	:	: :	:	:::	::	:	: :	:	<i></i> :	: :	: :	•	÷:	:	:	:	ч . :	:	:	ц : :	Ir	· ·	: :	::	•	
ased.	::	:	:::	:	::	-	:	:	:,:	:	:	: :		::	:	::	::	:	•	: :	: `	x.	•			:	:		:`	::	:	·	::	′. ::	`:	:
will be used.	Government use do.	Private and hire	Hire Hire Hire		. Hire	· ·	Private and hire	Government use	el el	op	9-9	do.	do.	do.	do.	, de	- op	do.	do.	do.		ť	١.			Private	Hire		Private	Private Private	Hire	Hire	Frivate and hire	Government use Private	Government use	do.
r				:	odmolo			:	: :	:	*:	::	:	: :	:	: :	: :	:	:	: ':	:	oragala,	:	de and.	, puna An	Eliya to	:	:	•	: :	:	•	::	ct and	:	:
		Ratnapura District and route Ratnapura to Colombo via Avissawella	W. P. Uva, C. P. and route to Colombo . Kuranegala District and routes Colombo to Giriulla and Kurunegala	to Anuradhapura vva Dambulla NW. P., Kuliyapitiya to Colombo and Kuliyapitiya to Kandy	Colombo and Kurunegala Districts and route Kurunegala to Colombo		Negombo, Uhilaw and Kurunegala Districts and route to Colombo to Kolonnawa and Trincomalee	:	: :	:	:	: :	•	::	<i>:</i>	: :	:	:	: :	: :	Wotano Golla W	Materia, Calle, Moragala, Jistriets	:	do. 	COLORIDO 244 AM	Ragalla to Colombo and Nuwara Eliya District and Nuwara Eliya to	ovia Avissawella	langoda	ıya vid Marawila	Yahalakele Group to Padukka and to Horana and to Colombo Ambagamuwa'korale in Kandy District	:	<u>:</u>	olombo	in Rațnapura District	:	
Proposed Area of Operation.	::	oute Ratnapura to	Jolombo routes Colombo to	ambulla Colombo and Ku	Districts and rout	Kulıyapitiya	irtenegala Districts malee	:	: :	:	:	:	:	::	:	: :	::	:	: :	: :	 Motolo	. F., UVE, Legens, Lendy, Matale, Matare, Kurunegala, Haputale and Galagedera Districts	:	ote and Metals to	ON ARMAN MERCANO	Nuwara Eliya Dis	wenmaus Province of Uva and Haputale to Colombo via Avissawella	W. P. and route Kalutara to Galle and Balangoda	Colombo District and Colombo to Nattandrya vid Marawila	lukka and to Hora Kandy District	:	:	Frownce of Uva	Weligepola	:	
Propose	0.	ra District and ro	W. P. Uva, C. P. and route to Colombo Kurunegala District and routes C	iradhapura <i>ma</i> D , Kuliyapitiya to	and Kurunegala	C. P. and route Kandy to Kuliyapitiya	o, Chilaw and Ku nawa and Trinco	гd	do.	do	do.	do. `	do.	do. : :	lo.		do.	do. :	do.	do.	T	Γ., Uva, Negalia, J urunegala, Haputale	۹.	d Matele Destri	and matale luisuri la	to Colombo and	aada e of Uva and Haj	ad route Kalutar	District and Col	Yahalakele Group to Padukka and to H Ambagamuwa korale in Kandy District	District	S. P. and W. P.	Frovince of UVA N. P. and route to Anura	id da, Kahawatta,	Colombo District I Island	
	All Island do.	Ratnapu	W. P. Uva, C. Kuraneg	to Am N. W. P	Colombo	C. P. and	Negomb Kolon	All Island	סיס	707	סיט	סינ	יסי	סיפ	10	סיפ	יסיו	יסי	5.0	5-0		W. F., Kuru	All Island	do.	Kandy an Kecalla	Ragalla	Province of	W. P. a.	Colombe	Yahalak Ambaga	Colombo	S. P. an	N. P. ar	All Island Balangoda;	Colomb All Island	
	::	:	pitiya amuwa,	:	::	:	:	:	: :	:	:	: :	:	: :	`:	: :	: :	:	:	: :	:	:	Scheme,	:	ing Co.,	:	:	:	:	::	:	:	::	::	:	
tpplicant.	rries, Čolombo 	reet, Ratnapura	ake road, Hunuj wara Eliỳá odapitıya, Ibbag	:	a, Dangamuw adda, Urapola	Kandy	ombo	• :	::	:	;	::	:	: :		:	::	:	:	: :	-	:	wood Supply		nber and Trad	ıra Eliya	ldarawela	place, Kalutara	, Tudella, Ja-el	mbo Maskeliva	:	a, Angoda	a ast, Chankanai	::	:	:
Name and Address of Applicant.	aeree and Indust	Appuhamy & Sons, Main street, Ratnapura	M. Naňayakkara, 111/1, Lake road, Hunupitiya. Seneviratno, Ratnagiri, Nuwara Eliýá Cornelis Appuhanry, Thalgodapituya, Ibbagamuwa	andagamuwa	nda, Kunyapuny nuhamy, Walaliy	ownrigg street,	, Sea street, Neg	er, Colombo	: :	::	:	ں	:		::	:	::	:	:	::	mbo	ioner, Colombo	conut and Fire	i 	T. Pelpola, The Ceylon Timber and Trading Uo.	unt Frost, Nuwa	duhulpotha, Ban	T. Themanis. 33. Seneviratine place, Kalutara	Loganayakı Mills	'lower road, Colo Gartmore Group	sala, Gampaha	Roxana, Walpol	a Group, Halı-el ai. Chankanaı Es	o Balangoda	Kolonnawa	' PARTITICAN C
Name (	Director of Corameroe and Industries, Colombo do.	D. A. Appuhamy	H. I., M. Naňayakkara, 111/1, Lake road, Hunupitiya D. A. Seneviratne, Ratnagírí, Nuwara Ellýá J. H. Cornelis Appuharny, Thalgodapítnya, Ibbagamuwa.	Kurunegala ,M. R. de Silva, Dandagamuwa	A. M. Dingiri Banda, Kuryapuya, Danuaganuwa P. D. Pabilis Appuharny, Walaliyadda, Urapola	K. Rasiah, 43, Brownrigg street, Kandy	P. Selvarajah, 25	Food Commissioner, Colombo	do. do	do.	do.	do. do	do.	do.	do.	do.	do. do	do.	do.	<del>9</del> -8	C. D. A. M., Colombo	Rubber Commissioner, Colombo	Controller of Coconut and Firewood Supply Scheme.	Damourpury	D. T. Pelpola,	Feradeniya road, Aanuy S. D. Filhart, Mount Frost, Nuwara Eliya	P. Basnayake, Uduhulpotha, Bandarawela	A T Themanis.	M. Loganayaki, Loganayakı Mills, Tudella, Ja-ela	J. L. D. Peiris, Flower road, Colombo	L. S. Alwis, Yakkala, Gampaha	A. L. D. Albert, Roxana, Walpola, Angoda	J. Craig, Unugalla Group, Hali-ela P Kananathinillai. Chankanai East, Chankanai	C. C. D., Colombo M. B. Fernando, Balangoda	Flootows Engineer Kolonnaws	ractory mugueo
Capacity. Capacity. Cwt.	·	40 or 60		:	 20 20	263	:	. 60	. 30	. : 909	. 50	. 50	: : 09	. 60 .	. 50 . 50	. 64	63 <u>5</u>	$   \frac{1}{64} \dots $	60	. 50	$. 35^{\frac{1}{2}}$	40	. 50	. 30	:	: 	50	:	. 10	. 50	: : 02	. 60	. 60 40	. 60	•	· 402 · · /
Disunctive No. /	CE 4963		COLUSTICION Do. IC 254' ···	construction Do.	ů Å Å	A 2983	Under	construction CE 178		CE 1503	CE 2281	CE 2233	CE 478		CE 2081		CE 2403 .				CE 2474 . CE 1847 .		CE 2255 .	CE 224) .		CE 2354 .	Thder	construction	Under	CIE 5370 .	Under	construction X 6545 .	CE 5217 .			CE 4403 .
Serial D No.	;;;		త ::	: :	:::	,	: :	రే	::	:	: :	4967	: :	:	:'	: :	:	:	: :	:	:	: :	:		: :	5001	:	2004 Éana	::	° :	::	5	:	: :	::	: E

																							••••	•			`	- ************************************		
Rømarks.		11	ł		ł		1		ł	11	١.				1		I			Replacement A 2623 To licence V 1174	Ì	Replacement Z 6061	In place of X 7291	Keplacement C 7534		Replacement D 1676	Replacement Z 499	ł	Alteration application	, ,
•	: :	: :	:	: :	:	: :	:	: :	:	: :	:	::	:		:	:	:		:	::::	:	:	:	:	::	:	:::	::	:	
Furpose for which Lorry will be used.	• •	• • • •																							``````````````````````````````````````	•	-			
se for which will be used	••	. esn a	·		t use .				•	11	]	•••	11	1	•	·	•		]	 !		· ·	•	•	1	<i>.</i> •		ork .	I	
Purpose w	Hire	Government use Hure	For hire		Government use	do. do	do.	e e	do.		- - F	Private			Private	Private	For hire			Private · Private	Private	Hire	Private	Hire	Private	Hire	Hire Hire Private	do. P. W. D. work	< v *	·=
	a and	iva	negala	:		: :	:	: :	:	: ?	: :	::	:-	: :	:	dy or	ra and	adulla,	Colombo to Colombo to		lombo	:	:	:	::	:	ara d route	::	bo via	
	urunegal	nd Kelan	er, Kuru	,									ł			occasionally to Kandy	to Passa	a, Felm	m Color n Color	Province mbo via	and Co	elaniya					o to Mat duwa an		to Colon	
	a vid K	attala ar	elani nv	::		••••					: :		:	: :	:	aonally	Badulla	tatnapur	tion, fro iya, fro	Western 7 to Cold	Kandv	mada o and K	:	:	:	·: `	a Colomb d Hikka	:	Kandy	
peration	mdadba:	mbo. W	rth of K									·		ta		And occas	Ira and	wella, F	ala junc eenaden	I North- te Kand	niva to	to Weli	upitiya				å Pannal pura and egama vi	nbe	nd route kkana	
krea of O	olombo to Anu	e to Colč	vince, no	:	: •	: 	ł		1	:	: :	::	tricta	e Distric	:		us Ratnapi	o, Avisse	vid Pasy and K	ntral and and rou	Perade	Kirkless Galle to	nud Hum	;	tricts 	:	ratiya wi o Ratna to Badd	7anduraı	istricts a Rambul	`
Proposed Area of Operation.	•, and route Kandy to Colombo • P. and route Colombo to Anuradhapura vid Kurunegala and	lawwa Biland e District and route Galle to Colômbo. Wattala ând Kelaniva	tern Prov megala-F	0									wide avala. Dis	a, Matal		Pussell	olombo	n the towns of Colombo, Avissawella, Katnapura, Felmadulla, Salangoda and Badulla	m Colombo to Girrulla vid Pasyala junct Jirrulla vid Warakapola and Keenademi Jirrulla vid Mirruwarnoda and Durulanitida	rovinces nuwa, Ce Districts	rict. md	where Rive District work Kriteless to Weimada there Province and route Galle to Colombo and Kelaniya	-Colombo and Hunupitiya		pura Dis		ombo District to Nitaweratiya <i>vid</i> Pannala P. and routes Colombo to Ratnapura and Colombo to Matara stern Province and route to Baddegama <i>vid</i> Hikkaduwa and rou	o Gaue le District and Galle to Wandurambe	Eliya D upone to	
Pı	oute Kar route (	et and re	wn, Wes	strict .		:	,			<b>DVINCe</b>	: :	ovince	City and Island wide who and Kurimerala	urunega	C. limits	Morape,		n the towns of Colom Balangoda and Badulla	ubo to vid Wa	id Uva F baragan Matale	iva Dist	Eliya Di	state-C	strict	d Ratna	istrict .	istrict to routes C ovince a	ct and G	Nuwara Karand	
	P., and r C. P. and	Alawwa   Island    e Distri	olo mbo town, Western Province, north of Kelani nver, Kurunegala District, and Kurunegala-Puttalam	Colombo District	sla	do.			P	Western Frovince	do.	southern Frovince Western Province	The City and Island wide Colombo and Kumnevala Districta	Colombo, Kurunegala, Matale Districts	Badulla U. C. limits	Ramboda, Morape, Pussellawa.	Colombo the Dist	in the te Balango	From Colombo to Girrulla vid Pasyala junction, from Girulla vid Warakapola and Reenadeniya, from Giriella vid Minuwarnooda and Duvilanitiya	Southern and Uva Provinces	ucurya Nuwara Fliva District <i>vid</i>	Nuwar Eliya Distruct wid Kirkless to Weimada Southern Province and route Galle to Colombo and Kelaniya	Dumbara estate	Colombo District	Colombo and Ratnapura Districts —	Colombo District	Colombo District to Nikawershiya viá Pannala W. P. and routes Colombo to Ratnapura and Colombo to Matara Western Province and route to Baddegama viá Hikkaduwa and route	to Gaue Ile Distri	Kandy and Nuwara Eliya Districts and route Kandy to Colombo <i>via</i> . Kegalla, Karandupone to Rambukkana	•
			Colo Colo	ିଥି :		:	: ':	: :						-			, oda In t		: 표	KAS KAS		; :	:	ථ :			· : : :	Gall	:	
	The Produce Transport Co., Peradeniya H. D. Surivardana, 331, Prince of Wales avenue, Colombo		itiya	la. recoda	m_9_9_9			-			ehiwala	Fuane Lokuge Junadasa, Andaradanya Group, Deuryaya Cane Furnishers, 50, Shorts road, Slave Island, Colombo	P. A. Edwin Perera, New City Stores, Maradana Mrs. Caviliano Parena, 84, Marris Waliwaniya, Gamaha	ndrano (		MINIT (911	Kirindıgala Mudıyanselage Piyadasa, Ellepola, Balangoda		18	w3.	G. Waarasooniya & Bros., the Restaurant. Nuwara Filiya	Ruwan Purage Seedis, Reliable Motor Works, Matara	-	odmoi	M. William Silva, 7, 4th Cross street, Pettah The Salgala Tea and Rubber Estates, Ltd., 447, Union	ales avenue,	Colomuo T. Dásanaike, Hendala, Wattala Magro Peiris, 451/4, Galle road, Wellawatta B. S. Dharmawardana, 227, Norris road, Colombo B. S. Dharmawardana, 227, Norris road, Colombo	Galle	M. R. Letchiman Retty, Harrow estate, Pundaluoya	
icant.	iya les åvenı	The Director of Irrigation, Colombo A. R. A. Hameed & Bros., Katuroda, Galle	Divulap	The Lotus Garages, 74A, Greenpath, Nugegoda S. P. Velienne Chettier 74A, Greennath Nimemda	iya.		:	: :	do	Lavina	Aloysius Gregory Fernando, Allan avenue, Dehiwala	ya Grouf ave Islan	s, Marade	aha			, Ellepola	,	V. K. K. Subba Roddiar, Kandalama, Mfrigama	D. S. Thenabadu, Dondra T. D. P. Dharmadasa, 52, Molligoda, Wadduwa A. Handrick Fernando, Wattegama	urant. N	or Works	Martin Rozario, Dumbara estate, Ingiriya	street, Co	, Pettah ,es, Ltd.,	place, Colombo M. Weerakoon Banda, 193, Prince of Wales	Vellawat us road, (	G. Jamieson, Lelwala Group, Wandurambe, Galle P. Paramanathan, Negombo	ate, Pun	
Name and Address of Applicant,	Peradeni se of Wal	olombo aturoda	alagalla,	enpath,	Persden	za. Colon				bun, Mt.	Allan av	daradeni road, Sla	ty Stores	a, Gampa	, o 1	anna mr	'iyadasa,		ndalama,	lolligoda, tegama	ne Restau	ble Moto	state, In	iendahl s	ss street, ọr Estat	93, Prin	Vattala e road, V 27, Norr	, Wandu	irrow est	
Address	ort Co., 191, Prme	gation, C Bros. R	hamy, B	74A, Gre	iculture,	i		:	::•	ra, Lum	ernando,	iasa, Ano , Shorts	, New Cit	eliweriy	dulla	kera, uri Ilawa	nselage F		diar, Ka	ondra sa, 52, M ido, Wat	Bros., th	lis, Relia	mbara e	167, Woll	4th Cro	Banda, I	ndala, W  /4, Galle rdana, 2	la Group Vegombo	etty, Ha	
ame and	e Transp ardana, 5	or of Irri amood &	les Appu	Jarages,	or of Agr	ու ոք քայ			f	ston Pere	egory F	uge Juna. shers, 50	n Perera. me Perer	erera, W	U. C., B.	te, Pusse	Mudiya	v	ubba Red	abadu, E harmada k Fernar	oriva &	rage See	ario, Du	dumai, 2	Silva, 7 A Tea ai	lombo rakoon ]	aike, He eiris, 45] armawa	a, Lelwa 1athan, l	himan R	-
А	e Produc D. Suriw	le Directo R. A. H	K. Char	e Lotus (	The Director of Agriculture, Persdeniya	do. The Director of Public Works Colombo	do.	ġ.	do.	oyd Winu	oysius G	lane Loki ne Furni	A. Edwi	Rogus I	airman,	Hill estate, Pussellawa	irindıgala		K.K.S	D. S. Thenabadu, Dondra T. D. P. Dharmadasa, 52, Molligoda A. Handrick Fernando, Wattegama	Woorgs	uvan Pu	urtin Roz	P. M. A	The Salgale Tea and Rubber Estates, Ltd.	olace, Co M. Wee	Colombo T. Dasar Magie P B. S. Dl	G. Jamieson, Lelwala Group P. Paramanathan, Negombo	R. Lete	
ng t≯	::	:	: :	:	::	:	::	:	;	:	::	: :	Ч.Р.	₩ :::	ට්¤ ::	4 : ·	:			QF 4 : : :	て	5 64 :-:		ż :	я́Е́ : :	M	, LAN	ບີ <b>ບ</b> .		,
Carrying Capacity. Cwt.			314	60			423	28 28 29 28	48	 :	} : :	::	40 60	202 ::	30	₩		•	. 60		Ģ	n₂́92 ∶	2 · · ·	60	50 50 50		70 70 70			
Distinctive No.	2966 E 2257		Ľ	2210		E 3125		E 3708 E 2713		9120		CE 5304 Under construction	Å0.	Ď.	Do.		Do.	•	Do.	ÅÅÅ	5	å ž	4581	Under	construction Do. Do.	Do.	. คํคํคํ	CE 2753 Under	construction CE 4939	•
;:	CE CE	EGE : :	(N : :	22	35 :::	98 :	38) : :	95 :	: :	:	: :  N		:	: :	:	:	:		, <b>:</b>	:::	,	ŧ	- E : :	ים; : :	cons	· 1	:::		-: `	
Serial No.		5020 5021	<b>5022</b>	5024 5095	5026	5027 5098	5029	5030	6032	5033	5035	5036 5037	5038 5038	6040 6040	6041	5042	5043		5044	5045 5046 5047		5048 5040	5050	÷ .	5052 5053		5055 5055 5056 5057	5058 5058	5060	ť
																				1 250 334 1	4.5 X	di Xi	ê. Se			te e			. `	

• •

-535

Remarks.		Replacement Z 6864		do 	do.	•••	·· do.	~  :	Alteration application Transcort 7 755		Alteration application	In place of CE 1092		1		In place of C 5463	11 ::	Alteration application	·     :	 Altomation annliation	Alvergutul application	I :	$\therefore$ In place of X 608	Replacement U 1470	) :	1
, Purpose for which Lorry will be used.	Private	P. W. D. work Private Hire	For hire		1.1		Frivate	Hire and private		Hıre	Private and hire	Hire Private	Private and hire	do	For hure	[		Private				Hire	Private Hire	Private and hire	Hire	1
Proposed Area of Operation.	Jaffna, Mannar and Vavuniya Districts and Jaffna to Colombo only	All Island W. P. and route Province of Sabaracanuwa	Kandy District and Kurunegala District	Datutas of Colombo var reatinguus Southern Province Southern Province	Colombo to Anuradhapura via Kagalla, Kandy and Habarana and to Polomatuwa	Frommes of Uva, mapusate to Colombo, maputate to Auwarta Endya, Hatton and Gampola	Uciombo District, Colombo to Trincomalee va Kurunegala and Dam- bulla and Colombo to Galle Colombo Distructiona and Kurunacala District wa Alarwaa	Government and the model of the second secon	Within Jaffna pennsula only Extension route to Tissa	Anuradhapura via Puttalam, Colombo	Depedene to Colombo and Ratnapura. District Kandy District, Kandy to Colombo, Kurunegala District	S. P., and routes Galle to Colombo, Kelanıya and Hunupıtiya	Northern Province and to Colombo via Kurunegala	Northern Province	Nuwara Eliya District	Colombo District and Godakawela in Province of Sabaragamuwa	Colombo and Ratnapura Districts l Colombo District south and route Colombo to Badulla via Ratnapura	and high level road Colombo and Kandy Districts route Pussellawa to Colombo 	ſ	Anuradhapura, Futtalam, Mullauttivu, Talaimannar, Trincomateo, Kalpitiya <i>via</i> Kurunegala, Chilaw, Colombo	Southern Province and Colombo, Jabule wa mgu level 1094 Nuwara Eliya District, route Nuwara Eliya to Colombo wa Kegalla and Kegalla District	Colombo to Jaffna via North-Central Province	All Island Ratnapura Distruct and Colombo via high level road, Kelanıya and		Wellawaya Badulla to Colombo via Ratnapura and high level road, Uva and	Eastern Frovunce Vavuniya to Mannar, Vavuniya to Mullaittivu, Vavuniya to Jaffna, Northern Province
Name and Address of Applicant.	. Saverimuttu Anthonypillai, 3rd channel, Paranthan		adeniya road, Kandy nasgiriya, Urugala		smead place, Colombo			R. Sherman de Silva, 23/31, Skimer's road south,	ellappah Wairsmuttu, Manipay Allis Appu, Station road, Matara	:	&ylon), Ltd., 200, Union place, Colombo , Wattuwa, Oththakade, Meegahahena,	Mawatagama D. A. Nanayakkara Bamunusingho, Walasgalla, Dikwella B. Amarsaurus, Corona Stores, 47, Foster Jane, Union		nar, Valvettı-		tale, Angoda	S. James Perera, Migoda	dware	• :	аћаwеwа,	J. H. Charles de Silva, Dodampahala, Dikwella Alfred Somaratne, Kalapaluwawa, Rajagiriya	. S. M. M. Meeran Sahibo, 61, Vannarponnai, Jaffna	Wijaya Gigar Manufactory, 66, Chilaw road, Negombo W. Mtohael Fonseka, Ellagawa, Ingirya	Selliah Kandasamy, Valvetty, Valvetturai W. M. Kalubanda, Pingarawa, Badulla	M. S. G. Peeris, Sihaguli, Badulla	S. Ramalingam Krishnasarny, 50, Maheswari Stores, <sup>1</sup> Kandy road, Vavuniya
Carrying Capacity. Curt		$\begin{array}{c} 20-30\\ 10\\ 10\\ 70\\ 70\end{array}$	50-60	::: 288 ::::	· 30 · .	 1 1 1	۔ ۔ 90 و بر			. · · · ·	15 47 <u>4</u>		60 · · ·	. 09	543	50	··· 909 •·	: 20 : 20	: :	70	65 68 <u>1</u>	: 1	60	<ul> <li> 40</li> <li> 30</li> <li></li> </ul>	60	40
<sup>t</sup> Distinctive No.	. Under	Do: Do: Do:	Do.		. X 6266		. CE 4927	Under	Do. Z 1324	. Under construction	. CE 4321 . X 8567	. IC 208		construction Do.	CE 4700	Under	. X 3630' Under	construction X 9849	construction	Do.	X 8969	Under	construction. Do.	Do.	. Do.	Do.
Serial No.	2061	5062 5063 5064	5065 5066	5068 5068	5070	- 120 <del>3</del>	5072	5074 5074	5075 . 5076 .	. 5077 .	-5078 5079	- 5080 -	- 1000	5084	RO8K	5086 5086	5087 5088	5089	5091 .	5092	5093 . 5094 .	5095 .	5096 5097	5098 5099	5100	5101

----

. T

				-	PA	ARJ	r 1	. (	łe	NE	RA	L) -		CE	YL	ON	[	GC	OVER	NMI	ΕN		GA	ZET	TE	G (	MA	RC	н 2 —	29,	194	46	•	-		53	37
Remarks.	!	!	ł	::	1	Replacement V 1167		:		1	!	1	1	:	!	!	:	•	Replacement Z 3108 Replacement S 712			Replacement W 1215(re- quisitioned)		Alteration application * do.		::	:	11	Alteration application	!		11	1	Alteration application	:. do.		do.
Purpose for which Lorry will be used.	1	Private	Ш	••• •••	Ι	Hina		Private	Privete	Government use	Private and hire	Government use	do	Private	do	Government use	Private	L'ELVANG	do Hire Hure	 -	Frivate	Hire	Private	: 		Hue Hue		Private do	:` [	For hire	Community 1150	Private	do	: 1			11
Proposed Area of Operation.	Central Province, Kurunegala District and route to Colombo via	atale, the whole of the	t and Nuwara Ellya District	Central Frovince	Jaffna peninsula only	an Distant Colombo to Honore and Colombo to		nd Colombo			Colombo viá Puttalam and Negombo, Anuradhapura	to Jaffna Ali Tsland		Central Province	Colombo District	All Island	and Colombo to Galle	City of Colombo	do. Colombo District	Trincomalee, Ratnapura, Nuwara Eliya, and Colombo District	Kurunegala, Ratnapura Districts, and Colombo	Colombo District and Ratnapura District only	Western Province	Uva and route to 1.1858 Kandy and Nuwara Eliya Districts and route to Colombo ' Kandy District, Kurunesala. Kandy to Colombo route or Kurune-		Tussa to Matara and Tussa to Moneragala and Haputale Nuwara Eliya District, Badulla to Colombo <i>wá</i> Kandy	All Island	Colombo District	Southern Province and route Galle to Badulla and Batticaloa vid	Wellawaya Badulla-Colombo, Badulla to Kalmunai, Badulla to Tissa $vi\dot{a}$ Wella-	0	Western Province and North-Western Province only	Central Province, Province of Uva, route to Colombo viá Kandy	Moragolla to Colombo viá Bandarawela and Ratnapura Central Province, route Hatton to Colombo viá Ginigathena, Avissa-	wella and high and low level road Central Province, route Hatton-Colombo <i>viá</i> Ginigathena, Avissawella	and high and low level road	do.
Carrying Capacity. Name and Address of Applicant.	UWL. . 60–70 Heen Banda Udurawana, 346, Peradeniya road, Kandy .	60 D. H. Ango Annu & Co. Nawalanihiya	:	. 60 S. I. Mohamed Mohideen, 39, Gongawala road, Matale . 50 Mohamed Aboosalihu Alım Saıbo, 242, Trincomalee	.e Phamotherampil	Čhumakam	. 60 Willie Askey, Kesbewa	 V.	:	30 W. Inomas Fierls, Manawewa, Unitaw 63 The Director of Public Works. Colombo	: :	16/rron) The Director of Arminilture Developing	1:	35 <sup>3</sup> / <sub>4</sub> B. Gibbon, Superintendent, Goonambil Group, Watte-	6(van) G. D. Wickramaratne, 213, Udayagiri Bakery, Temple	road, Maradana Director of Irruganon. Colombo	W. A. Don Richard, 100, Alston place, Colombo	8-15 The Virakesari, 185, Grandpass road, Colombo	<ol> <li>Whittall &amp; Go., 14, Queen street, Fort, Colombo</li> <li>70 W. David Silva, 228, Skunner's road south, Colombo</li> <li>70 A. L. Cornelis de Silva. 228, Skinner's road south.</li> </ol>	Colombo K. A. D. Noris Hemachandra, Edinburgh Market,	. 50 Mrs. Chandrawathie Karunaratne, 28, 41st lane, Wellawafta.	70 M. G. Linton de Soysa, 61, Lower street, Andrew's road,	:	264 M. A. Liyanage Fiyaseeti, matawela, Nakulugamuwa 60 P. S. Saloo Adam, Bopitiya Bazaar, Deitota 71. R. Wisherri, Kulurammana, Werellerama	:	. 15 H. M. Haniffa, Yodhakandiya, Tissamaharama 70 K. Muthiah, Mahagastota Junction, Nuwara Eliya	10(van) R. Albin Fernando, Wasala, Kelaniya	:	. 50 P. H. Charles Sulva, Haustenlyauua		: '	63 The Director'of Public Works, Colombo 40 D. J. A. Amarasekara, Hapugoda, Kandana	:	C E	:	. 56ž . ø do.	. 552 . do.
Serial Distinctive C No. O	5102 Under	construction 5103 . Do.	•	5104 Do 5105 Do	5106 Do		··· •0// ··· 1/010	:	1 1 1 1 1	5111 CF 4814		5112 CE 4913		:	5116 : CE 5384	5117 CF 4219	- A 	5119 Under	6120 CONSULUCION 5121 DO.	: `:	5124 Do	5125 Do	.: CE	5127 V 5128 CE	έτα D129 CE 3089	A 5130 . D 2911	5139 60	5133	S 5134 Do.	5136 TTno	: 601	5137 CE 4810 5138 Il'nder	. COI	: :	3 ( :		5143 CE 4915

538				PA	RT I.	(Gen	ERAL) -	-CE	YLON	GC	)VEI	RNME	NT	GAZE	LTE	MARCH 29,	1946	
Remarks.		::	11	Réplacement Z 7128	- 11	· · ·	111	•	`    · :':		::	. :′ :	::	Application for alteration of Application for alteration of area. Area allowed now	. In place of X 2883	In place of D 3248   		 .` :
Purpose for which Lorry will be used.	Hire / ;.	For hire do	Private		Private	Hire Private	, do do Private	‡	Government use /.	do.	do. do.	Hire and private	Government use .: Private	For hire	Hire do.	do do Private Hrre do	do. Government use	1
Proposed Area of Operation.	Province of Uva only I	Districts of Colombo, Anuradhapura and Ratnapura Southern Province, and route Colombo to Monaragala and Badulla <i>via</i>	Galle and Matara Nuwara Eliya and Kandy Districts Kalpitiya and Colombo, Kalpitiya to Puttalam, Colombo to	Mullatitivu, Colombo to Kandy Kandy District	Western Province and Ratnapura District Western Province, North to Negombo, Kalutara, Avissawella	Central Province, Colombo to Kandy Colombo Municipal limits	Colombo District and route Colombo to Kandy .: Colombo District, also from Colombo to Puttalam . Colombo District	do	Western Province	: : : : : : : : !     			ra District and Kalutara to Bibile via Colombo and Badulla .	Nuwara Eliya District, Kandy District, and route Colombo to Kanda- pola <i>via</i> Kagalla	Kurunegala District and routes Kurunegala to Colombo viá Alawwa and Kurunegala to Puttalam Southern Province	Nurwara Ellya Districts and route Kandy to Colombo istrict and Province of Sabaragamuwa low level road o via high level road (.P., N.W. P. and N.C. P iwara. Ellya and Kegalla Districts and Nawalapitya to	Colombo N. P., N.C. P., C. P., Jaffna-Anuradhapura, Colombo and Kandy' Kandy and Matale Districts	Colombo City and within a radius of 10 miles of Colombo, Colombo to Panadure, Buraluketiya estate, Pelanda to Colombo wid Lath- pandura, Agalawatta, Matugama and Kalutara, Dahapalahena estate, Kehelhenawa to Colombo wid Horana, Panadure, and Horana to Pokonuwita, Lunudeniya estate, Ayagama, to Patnapura and
ing Name and Address of Applicant.	A. D. Packir Saibo, P. Packir Saibo & Sons, Badulla	M. L. A. Hamid, Beef Stall, Honemulla, Panadure L. B. W. Gunadasa, Pallimulla, Matara	M. B. Ranhamy, Morapè, Maswela, Pussellawa Patani Ismail, Pallivasalturai, Kalpitiya	K. M. Mohamed Yusuf & Sons, 130, Colombo street,	A. R. D. Dharmagunawardana, Arakawila, Handapangoda W. M. Ramaswami Reddiar, 100, General's Lake road,	<ul> <li>Slave Island</li> <li>K. Abilinu Fernando, Dunagaha</li> <li>Diesel and Motor Engmeering Co., Ltd., 483, Prince of</li> </ul>	Walls' avenue, Colombo B. Hettiarachchige Aron, 127, Grandpass road, Colombo S. D. Robert, 58, St. Sebastian streek, Colombo M. C. Robert, 161, Malıban street, Colombo	G. N. Perera, Messrs. Perera & Munasinghe, 7, 4th Cross street, Colombo (van) W. Arlis Appuhamy, 7 and 9, Paranawadiya road,	Maradana E. D. Billimoria & Co., 60, Wasala road, Kotahena The Director of Public Works, Colombo	、 ::::	do	H. M. GUIBSBERGTS, 201, ANUV, CHIMP PLACE, COLOR OF	The Director of Public Works, Colombo A. L. Fonseka, 35, Old Ferry road, Kalutara North	A. H. Themanis, Wijesekera place, Kalutara L. A. Perera, Weliweriya, Gampaha	M. K. Charles Appuhamy, Balagalla, Divulapitiya A. Gardias Appu, Gandara, Dondra	N. A. James Appuhany, Yakkala, Gampaha D. A. Wijesinghe, Tummodera, Waga Superir tendent, Kergakla stateb, Kuruwita P. D.S. Seneviratne, Senavutatne & Co., Kadugannawa Widremasuriya & Co., Nawalapitiya	<ul> <li>A. Selladurai, c/o S. A. Samugam, Tennevelly North, Jaffna</li> <li>D. Ci I., Colombo</li> <li>B. K. Sawmedis, Motor Stores, Wattegama</li> </ul>	M. C. I. Fernando, Sri Ranya, Galle road, Pattiya South, Panadure
Serial Distinctive Carrying No. No. Capacity: Cwt.	5145 Under ' 30-40	5146 Do 70 5147 Do 70	5148 Do 30 5149 CE 4168 50	5150 Under 50	construction 70 5151 Do 70 5152 Do 62	:.:	цо : : : :	Do( 8		5162 CE 4910 93 5163 CE 4848 63 5164 CE 4847 63	CE 4845 CE 4844	<b>5167</b> Under 60 construction 50 5168 Z 5666 50	5169 CE 4750 5170 Under 70		5173 X 7057 31 <sup>1</sup> / <sub>4</sub> 5174 Urder 6	<ul> <li>construction</li> <li>5175</li> <li>5176</li> <li>5177</li> <li>5173</li> <li>519</li> <li>510</li> </ul>	: ::	5183 Do. 6

			PA	RT I.	(Ge	'n Ei	RAL)		CE	YL	OŅ		GO.	VE	RI	NM	EN	T.	G	AZE'	TT	C	- M	ARC	H	29,	19	946				{	539	
		1	i	Alteration of area allowed. Area allowed now is Minimum 4.0 Colombo				•	1	- 1	1 1					1	1 1	1	1		I	1	1,1		1	]	ł		In place of X 4789	In place of CE 1840 re-	quisitioned In place of H 1127	11	11	•
	:	::	::	•	:	:	::	•	:	:	:	: :	: :	:	: :	::	: :	:	::	: :	:	: :	: :	::	: :	: ;	:	• : :		:	п .;	:•:	::	
	-	ire	·· esu	I	:	:	· · · · · ·	:	ŀ	:	t use	: :	:	:	:,:	: :	: :	:	::	:;;	931		::	•	•••	:;	:	: :		:	;	::	•	
M		Private Prıvate and hire	Government use Hire		Hire	Privata	Lilvaue Government use Hire		-	Private	Government use	do.	do.		do do	ф,	do. do	do.	op do	· do. Privata	Government, 1186	do.	ę ę	<del>હ</del> ે ક	i di	ල් ල්	do.	op op	Hire	Private	Hire	Private do.	Hire Prıvate	
	:			egala inulla	н :	o.					:	: :	:	:	: :	:	: :	:	::	:		::	::	:	::	: :	:	:::	:		:	-4 ••:	ын ::	
· · ·	:	Nawalapitiya District, and Nawalapitiya to Colombo	and Anuradhapura-Trincomalee and Anuradhapura to	Journe of the second se	ale to Colombo	Matale and Kandy District, N.C. P., and route Matale to Trincomalee	r uveasari, Aurunegaas and Colombo fow 1	In the star of the star of the	N. F., and route Colornoo to Moneragala and Daduna wa Game and Matara	Passara, Badulla, Bandara- to Matara			:		• •		:::	:	::	:		::	::	:	::	::	:	::	cegalla Districts vid Veyangoda and Avissawella	and Sabaragamuwa and route from	:	::	::	
-		iya District, and N	— hapura-Trincoma	istrict north of <b>E</b> negala to Colombo	and Divulations Kandy and Matale Districts and route Matale to Colombo	t, N-C. P., and rot	lombo town inte Kumneale			Matara, Tissa, Wellawaya, Moneragala, Pa wela. Hanutale. Wellawaya and back to			:	:	•	::		:	::	:		::	: :		: :	• :	:	: :	ricts vid Veyango	C. P. and Sabara	Karainagar wa Kandy 9 Jaffna to Colombo	::	t e to Colombo	
			. and Anurad	, Colombo D d route Kuru	apıtıya fatale Distric	Candy Distric	gama and Co District and To		ute Colombo	a, Wellawaya utale. Wellav		: •	-	:	•	: •	::	:	::	:	:	::	: :	:	::	: :	::	: :			o Karainagar ute Jaffna to	C. P., NC. P. and Uva Galle District	S. P. and Colòmbo District Bentota to Galle and Galle to Colombo	
	Rief lorry	W. P. Kandy District,	N. P., N-C. P. Colombo	Colombo City, District and	and Divulapi Kandy and Ma	Matale and F	Velisara, IX Welisara, Ra Kurunarolo I		o. F., and ro Matara	Matara, Tiss wela. Han	All Taland	do.	do.		op P	op ,	ල් දේ	do.	do. do	do. , Colombo eity	All'Teland	do.	do. do	do.	ġ.ġ	ę.ę	ę.	ę ę	Colombo and R	N. P., W. P., I	Volombo to N. P. and rout	C. P., NC. ] Galle Distric	S. P. and Color Bentota to Gal	•
	:		: ::	:	:	:	::	:	:	:	:	: :	Scheme	<b>601110110</b>	:	: :	:	::	Schemes.		: .	: ` \	: :	:	::	::	::	: :	::		:	estate,	::	~
	us Co., Munagaı	la, Kalutara So sion Stores, Na	. Pedro	, Mirigama	:		11K800 	eregann.n	tara	lewatta, Matar	• . :,	: :	 Smmly	Inddam	:	::	: :	:	Supply			::	::	: .	; :	: :	::	: :	Waharaka	Adamally Building, Kayman's	th, Jaffina	road, Kandy bd., Hemadola	godá Bentota	· ·
	Munagama Bı	ıt, Katukurund ain and Provi	 ket lane, Point	Kotadeniyawa,	Matale	 Jihana Kaahat	ennena, Nocno ire, Peradeniya Fadimona Kin	Trautiwawa, Tr.	Pallimulla, Ma	lura road, Medc	<sup>1</sup> orks, Colombo	::	 t and Rimamood		•	::	•	:	t and Firewood	 Raillia etreet.		::	::	:	::	:::	::	: :	alkandé estate,	6, Adamally	Thinnevely Nor	01, Peradeniya ubber Co., Lt	ada, Ambalan Arachchimulla,	۰ . م
	B. D. L. Gunasekera, Munagama Bus Co., Munagama	A. Cooray, Laurant, Katukurunda, Kalutara South. R. J. Ratnam, Grain and Provision Stores, Nawala-	pitiya . P. W., Colombo . Mailvaganam, Market lane, Point Pedro	K. P. Thegis Singho, Kotadeniyawa, Mirigarna	M. Muhuseen & Co., Matale	do. W W Formondo Walibara Koohohiboda	W. W. Fernando, Wennens, nocucinicade Durector of Agriculture, Peradeniya.	D. III C. I. B.	L. B. W. Gunadasa, Falimulla, Matara	K. Charles, Kekenadura road, Meddewatta, Matara	Director of Public Works, Colombo	do.	do. Controller Coconit		do.	C. C. D., Colombo	do. do	do.	ao. Controller, Coconut	Bambalaritiya C. C. D., Colombo E. P. Nazzri 40 9/1 Baillia straat. Colombo	C D Colombo	do.	do. do.	do.	чо. Ф	do.	do.	do.	N. A. Pereira, Maghalkandé estate, Waharaka	S. Arumugam,	Gate, Colombo A. Chanmugam, <sup>T</sup>	S. P. Marickar, 301, Peradeniya road, Kandy he Beau Sejour Rubber Co., Ltd., Hemadola	Udugarna W. K. Silva, Wellamada, Ambalangoda D. N. Kannangara, Arachchimulla, Bentota	) )
	:			•••	:	:.	::	:	:.	:•	:	: :	:	:	::	::	:.:	:	: :			::	::	: :	::	:	::	•	::	Υ.	Ω.	i Ai F	AC :	
CWE.	70		63 40	<b>09</b>	, 60		::		2 i :	70	:	::	70 70	:	102	22 : ::	202 : :	::	::	01 10	,	22 :::	. 70		2 <u>2</u>	70	22 :::	20 20 20	205 :	50		30 or 40	- 10 - 10	3 . :
	··· Under	Do.	CE 4807 Under	CE 4820	Under construction	Do.	V0. X 9622 Under	construction		Do.	CE 4815		CE 5211 CE 3609		CE 3517 CE 3592		CE 5192 CE 5160		CE 5159 Z 8074	1	construction	CE 4974 CE 4974	CE 5026 CE 5026		CE 5049 CE 5051		CE 2076 CE 5077		Under	construction Do.	, C	jåå	Do.	
	5184	5191 5192	5193 5194	5195 :: ,	5196	6197	::	:	1020	5202	5203	5205	5206 (.	:	5208 5900	5210	5211	5213	5214 5215 /.	5216	:	5219	5220 5221	5222 	0223 5224	5225	5227	5228 7 5990	:;	်န်း 5231 º	5232	5233 5234	5235 5236	ر از

	Remarks.	::	Alteration application. Area allowed now is Kegalla District and	Kitulgala.	   	₽ A	 24 26		1	. In place of Z 1323	-	. Ambulance	Alteration application.	Area now allowed is W. F.			1		1	1   -		11
`	£.		• •	:	::	•	::		•	•	. : .		·	:		• •		· · · ·	•			
: 	Purpose for which Lorry will be used.	Hire :	Private	Hire .	Puvate	1	Hire do.		Private	Hire	Hire Private Government use		1	Hire	Private Huro Private and hire	Government use	Hire	··	ł		Private and hire	Government use
		щ ::		:	:	:	₩₽	pitiya, do. 1 Kos.				: : :	:		  ottai,	он ::			:			
	)peration.	Districts Vavuniya and Mullaittivu	listricts tuigala to Colombo <i>via</i> lo	fîns, Town	ge, Kotmale and Hener gastatava	<b>.</b> .	laniya and Hunupitiya. 	olombo, Kelaniya, Hunu Ratnapura to Badulla an	lutara and Colombo	ie Dickoya to Colombo via Avissawella and high level	apura and Kalutara Districts and Colombo to Panadure ra clissra, Ragama	Trincomalea District and Kandy to Kurunegala	andy via Kurunegala	le Districts, Trincomalee and Colombo via Kurunegala		l Akurana to Colombo	abaragamuwa	nd route Kandy to Coloml, C. P., N-W. P., and G	Badulla	lombo and Hunupitiya via o	ura, Badulla, Bibile, Col	1dy^
, ,	Proposed Area of Operation.	Kandy and Nuwara Eliya Districts Colombo, Anuradhapura, Vavuniya	Colombo, Kandy and Kurunegala Districts Kegalla and Norton Bridge and Kitulgala to Colombo via low level road	Withm a radius of 80 miles from Jaffna Town	Nawalapitiya to Kandy, be Doloshage, Kotmale Nawalapitiya to Gampola and Hapugastanawa	and except N. F. and E. L.	W. P. south of Kelani river, and Kelaniya and Hunupitiya. W. P.	Ratnapura District, Ratnapura to Colombo, Kelaniya, Hunuptiya, and Kolonnawa via Avissawella, Ratnapura to Badulla and Kos.	lands, Colombo to Fourpinys On Estate and route to Horana, Kalutara and Colombo	nor pu	Galleond Ratnapura and Kalutara D Province of Uva Colombo to Weissra, Ragama	All Island	Western Province, Nawalapıtıya, Kandy via Kurunegala	Kandy, Matale Districts, Trincomal	Ceylon Kandy District, Kandy to Colombo Kandy District, Kandy to Colombo via Bokkawela and Kegalla Putalam, Antradiapute, Kunegala, Kalputaya, Kadaymo Fottandian (Palaw and Colombo via Colombo	Kandy District, Matale District and Akurana to Colombo	Colombo District and Province of Sabaragarnuwa	Kandy and Kurunegala Districts and route Kandy to Colombo Colombo District, Kegalla District, C. P., N-W. P., and Colombo- Gallo	Colombo District, and Colombo to Badulla	Ratnapura District and route to Colombo and Hunupitiya via Ingiriya and high level road Ratnapura District and to Colombo	imbo to Battucoloa via Ratnap Ioneragala via Galla and Tissa	Matale District and Matale to Kar All felond
•	•	Kanc	Colomb Kegalla road	. With	Nawa	st like 🛛	W.P.	Ratn	and Encorrection	C. P. a	Provi Colon	•	West	Kan	::::	. Kan				Rat Rat	Color	Mai
	Name and Address of Applicant.	H. M. B. Herath, Hanguranketä K. M. Jainulabdeen & Bros., Kilinochchi	R. C. Wijenayake, Nupe, Matara R. M. Pieris, Ktitulgala.	K. Arumugam, 234, Hospital road, Jaffna	U. A. Soysa, M. C. Salgado & Co., Nawalapitiya P. B. A. Lebbo, Mapugastalawa		S Meegahawatte, Latpandura P. James Rodrigo & Co., Neboda	. , R. S. Siriwansa, Potupitiya, Wadduwa	. F. J. Schrader, Neuchatel'estate, Neboda	. A. Supramaniam, Fruithill, Hatton	W. S. Flernando, Kethsiri, Walana, Panadure M. M. A. Cader, Meegahakiula, Badulla Director of Agriculture, Peradeniya	B. M. Bisomenuke, Meda Walauwe, Katugastota road,	D. J. Andrado, 771, Mabole, Wattala	M. B. Appu Singho, General Merchant, Elkaduwa	R. C. C. McDonald, Selegama, Mahawela K. M. D. Pieris Appuharny, Ilukwatta, Kadugannawa K. M. S. Yoosuf, Poojaptitya, Katugastota S. A. M. H. Marikar, Kurunegala road, Puttalam	Director of Public Works, Colombo S. A. C. H. M. A. Alim Saibo, Kurugoda, Akurana .	K. M. Charles, Thiambarawatha, Godakawela	P. Inarmalungam Uneturyar, Unurnasaan P. Mendis Appuhamy, Public Market, Kandy S. A. F. Fernando, 36, Miligriya avenue, Bambalapitiya	U. D. L. Perera, 21, Dutugemunu street, Kalubowila,	Deurwata . S. Y. David Appuhamy, Galatura estate, Kiriella . J A Aconis. Pathakada. Pelmadulla	vella	M. A. Wahab, Nikagolla, Yatawatta, Matalo The Director of Public Works, Colombo
	Carrying Capacity.	20 20	, 30 	40	30 30 30	30	70 70	99 (	30	. 60 .	:::: 2828 ::::	မ္မာ	70	40.		9 :	i	982 ::::	20	40 60	38 :::	ର ଞ :
	Distinctive No.		Z 1787	Under	struction Do. Do.	A 2907	Z 7207 . Under	construction Z 4040 .	Under	Do	Do. Do. CE 3297	Z 3630	construction CE 4537	Under	ÖÖÖÖÖ	CE 4402 Under	construction Do.	Do. CE 4521	Under	construction Do.	ÅÅ	Do. CE 4816
 28ario1 28ario1		: :	5239 5240	5241	5242 cc 5243	: `	5245 5246	5247 <sup>00</sup>	:	ਤ :	:::	::::	5256 (	5257	5258	5262 5263	:	5265 5266 5267	5268	:	6271 ···	5272 5273

			•	Part	<b>I.</b>	(Gen	TERAL)	C	EY.	LON	GOV	ERN	IM.	EN	T	.GA	ZEI	115	M	LAR	08	29,	, 1 	946	<b>,</b>				541		
Remarks.	 ! :	l - :		In place of X 1353	1	In place of X 842	11	, 1 :	1	Alteration application. Area now allowed is Niwara Eliva District	e to Kar 	11	1	::	!	I :::	In place of CE 1169 requisitioned		In place of A 1113	:	,   :.:	::	::	:	::	:		 :	11	-	
Furpose for which worry will be used.	:	:	:	:	:	:	::	:	:	1			:	::	:	::	hire	:	ire	:	I		}	11		1	, , 	11			
rurpose ro	Hire	do.	, do.	do.	Private	Hire	Private do.	Hire	do.		Private		do.	do. do	do.	uu. Private	Private and hire	Private	Private and hire	Private											
,		uttalam, Kalpitiya, Kurunegala, 11'4. ∙ ola, Anuradhapura, Kara- witagara, Havana, Katuneriya, Mo⊥at wa, Kolonnawa, Colombo	and Negombo Colombo District, Kurunegala Distruct, NC. P., Trincomalee Distruct and antic Colombo to Tensonalas and Kuruneeele and Kalmawa	Kurunegala, Hettipola, Anuradhapura, Kara- Katuneriya, Moratuwa, Kolonnawa, Colombo,	and Radawana and	:	::	:	:	s Kandy	o and Veyangoda	R atnapura	: :	: : . :	::	• :	Trincomalee, Jaffina, Kurunegala, Kandy, Colombo $via$	:	:	:	• •	:	: :	:	::	:	:::	:	: : :	:	
Information to party massive	Nuwara Eliya District, Province of Uva and route Colombo to Kandy	runegala, IT-t ola, . tuneriya, Moi at wa,	igala District, N-C. P.	Kurunegala, Hettipola, / Katuneriya, Mogatuwa, ]	nbo to Veyangoda		::	mawa to Colombo	and Haputale to Colombo and Moratuwa	Nuwara Ellya District and route to Colombo via Kandy	Mınuwangoda to Gampaha, Colombo, Negombo and Veyangoda	ticaloa to Anuradhapura, to Colombo and Ratnapura $T_{colomid}$	: :	•	::	::	<sup>9,</sup> Jaffna, Kurunegala	1	olombo to Kandy	:	•	/	: :	:	: •	:	::	•	: : :	•	5
peoriou r	rara Eliya District, Pro	Puttalam, Kalpitiya, Ku witagara, Havana, Ka	and Negombo ombo District, Kurune	Puttalam, Kalpitiya, Ku witagara, Havana, Ka	Negombo Colombo District, Colon	Colombo to Balangoda N. P. and N-C. P.	P	P. and route Kadugannawa to Colombo		rara Eliya District and	uwangoda to Gampah	tticaloa to Anuradhap 1 1.cland	ner	do.	do.	do. Battıcaloa Dıstrict	laittivu,	T UVBIBIT	Western Province and Colombo to Kandy		I ISLAND	do	do.	do	do.	do.	do	do.			
	Nuw	. Put	:	. Put		Nallore, N.	Grand , N. P.	erella- C. P	Uva			· Bati	: :	•	: :	В :::	Mul	ivısion,			TR ::	•	:::	:	1	::	:::	::	Schamas	CONTOTION	
Name and Address of Applicant.	-oya, Labukele	W. W. P. Fernando, Katunenya, Wennappuwa	L. A. Wickramatunga, 8, Main street, Trincomales	W. W. P. Fernando, Katunerya, Wennappuwa	Radawana, Gampaha	Sivalingam, Kaılayarpillaiyar Kovılady, N	Jauna K. Duraisamy, 5th Cross street, Jaffna M. O. M. S. A. Cader, c/o M. O. O. Lebbe & Sons, Grand	Dezeart, otanua D. M. Mutubanda, c/o M. S. Peirrs, Alademya, Werella- 	<sup>7</sup> ista, Haputale	A. V. Hınniappuhamy, Hiniappuhamy & Co., Talawakele	n 'Nadar, 94, Veyangoda, road,	tiyagoda, Kelaniya	::	:	: : ·		W. H. Fernando, 87, Anderson road, Negombo	Peramuna, Ltd., P. O. Box 493, 215, First Division, Marsdana	tarasekera & Co., Princes Gate,	T. S. Merchant, 68, Second Cross street, Colombo	blies, Colombo	•	:	· · ·	:	· · · ·	••••••	::	Trimond Sumly	Andrine	
mame and Add	A. Govindasamy, Kuda-oya, Labukele	W. W. P. Fernando, Ka	L. A. Wickramatunga,	W. W. P. Fernando, K	S. P. R. Karunaratne, Radawana, Gampaha	A. Sivalingam, Kaıla Joffino	Janua K. Duraisamy, 5th Cross M. O. M. S. A. Cader, c/ Borross 1,0000	D. M. Mutubanda, c/o ]	W. C. de Mel, Bouna Vista, Haputale	A. V. Hınniappuhamy,	Y. P. Packiyanathan Nadar, 94,	D. T. A. Suraweera, Petiyagoda, Kelaniya	A. G. A., Damoantous do.	do.	do.	do. M. P. M. H. M. Meerasahıb, Nıntavur	W. H. Fernando, 87, A	· Peramuna, Ltd., P. ( Maradana.	P. Amarasekera, Amarasekera Colombo	T. S. Merchant, 68, Sec	Director of Food Supplies, Colombo.	do.	do.	do.	do.	do.	do.	do.		Controller, Coconut and Firewood Shrubbery Gardens, Bambalapitiya	
Capacity. Cwt.		70	70	60 or 70	60	40	$ \begin{array}{cccccccccccccccccccccccccccccccccccc$	30	70		70	60	: : 20 : :	50	::: 22 :::	30 	1 60	$1, 1, 2\frac{1}{4}$	. 02	. 60/70	:   :	::    ::	- <u>-</u>	: :     :	:: :+ :::	: 1 :	::    ::	;; [] :	     : : :		-
No.	Under	construction Do.	Do.	Do.	Do.	Do.	Do.	. X 3745	Under	construction CE 5034	Under		CE 3150 CE 3148	-	CE 3240 CE 3241	CE 4313 Under	• construction Do.	CE 5400	Under	construction	·	CE 4420 CE 4419		CE 5266	~		CE 5281	CE 5282	CE 5289 CE 5289	CE 2030	
No.	5275	5276	5277	5278	5279	5280 <u>.</u> .	5282	5283	5284	5285	<b>5</b> 286	5287	5288 5280	5290	5291	5293		5296	5297	5908	5299	5300 5301	5302	5303	5305	5306	6308	5309 5310	5311 5312	5313	,

# PART I. (GENERAL) - CEYLON GOVERNMENT GAZETTE - MARCH 29, 1946

٠

•

•

541

| <u></u>                       |   | P.   |   |   |   |   
   
   
   
   |  |  |  |  |   |  |  
   
   
   
   |   |              |  
   
   
   
   |   |   |  |  |   
   
   
  |   |  
   |  |  |  |   |   |  
  |  |   |   |  |  |   
   | •  |  |
|-------------------------------|---|--|---|---|---
--
--
--
--
---|--|--|--|--|---|--
--
--
--
--|---|--------------
--
--
--
--|---|---
--|--
--
--
--
---|--|--|--
--|---|---|---|--|---
---|--|--|---|--
--|
| ` •                           |   |  |   |   |   |   
   
   
   
   |  |  |  |  |   |  |  
   
   
   
   |   |              |  
   
   
   
   |   |   |  |  |   
   
   
  |   |  
   |  |  |  |   |   |  
  |  |   |   |  |  | ,   
   |  |  |
| Remarks.                      | 1 1   | 1  |   | I   | <br>,   | 11  
   
   
   
   | ł  | 11   | ١  |  | 1   |  | 1  
   
   
   
   | ł   |              |  
   
   
   
   |   |   |  | 11   | 1   
   
   
  | 1   | 1  
   | I  | ľ  | I  |   | 1   | I  
  |  | I   | 1   |  | 1  | |
   | I  |  |
|                               |   | •  |   |   |   |   
   
   
   
   |  |  |  |  |   |  |  
   
   
   
   |   |              |  
   
   
   
   |   |   |  |  |   
   
   
  |   |  
   |  |  |  |   |   |  
  |  |   |   |  |  |   
   |  |  |
|                               | :   | ::   | ::  | :   | :   | : :   
   
   
   
   | : :  | : :  | :  | : :  | : :   | ;  | : :  
   
   
   
   | :   | : :          | :  
   
   
   
   | : :   | :   | ::   | :  | ::  
   
   
  | :   | : :  
   | :  | :  | :  | : :   |   | :  
  | :  | : :   | :   | ::   | :  | : :   
   | :  |  |
| Lorry                         |   |  |   |   |   |   
   
   
   
   |  |  |  |  |   |  | •  
   
   
   
   |   |              |  
   
   
   
   |   |   |  |  |   
   
   
  |   |  
   |  |  |  |   |   |  
  |  |   |   |  |  |   
   |  |  |
| or which<br>be used           | I   | :.<br>1.   | ::  | - 1   | ١   | ļ   
   
   
   
   |  |  | ļ  |  |   | 1  |  
   
   
   
   | l   |              | l  
   
   
   
   |   | ١   |  | ł  | 11  
   
   
  | ١   |  
   | 1  | i  | í  |   |   | |
  | ł  | ļ   |   |  | ١  |   
   | 1  |  |
| urpose fi<br>will             |   | te   | , do.   |   |   |   
   
   
   
   |  | •  |  |  |   |  |  
   
   
   
   |   |              |  
   
   
   
   |   |   |  |  |   
   
   
  |   |  
   |  |  |  |   |   | |
  |  |   |   |  |  |   
   | `  |  |
| Ϋ́,                           | _   |  |   |   |   |   
   
   
   
   |  |  |  |  |   |  |  
   
   
   
   |   |              |  
   
   
   
   |   |   |  |  |   
   
   
  |   | •  
   |  |  |  |   |   |  
  |  |   |   |  | • .  |   
   |  |  |
|                               | :   | : •  | •••   | •   | •   | •   
   
   
   
   | • ••   | •  |  | •  | • •   | •  | • •  
   
   
   
   | •••   | •            | ••   
   
   
   
   | • •   |   |  | •  | • •   
   
   
  | ••;   | • •  
   | ••   | •  | •  | •   | •••   | •  
  | •  |   | •   | • •  | •••  | •   
   | •••  |  |
|                               |   |  |   |   |   |   
   
   
   
   |  |  |  |  |   |  |  
   
   
   
   |   |              |  
   
   
   
   |   |   |  |  |   
   
   
  |   | •  
   |  |  |  |   |   | . , •  
  |  |   |   | :  | • •  |   
   |  |  |
| d                             | •   | • •  |   | ·   | •   | ·   
   
   
   
   | • •  | •,   | •••  |  | •   |  | •  
   
   
   
   | •••   | •            |  
   
   
   
   |   | •••   |  | . ,  | ·   
   
   
  |   |  
   |  | -  |  | ·   |   |  
  |  |   |   |  |  | ·   
   |  |  |
| Operatic                      | •   | ivery  |   |   |   | ••  
   
   
   
   |  |  |  | •  | :   | : :  | •  
   
   
   
   | ::  | ·            | ::   
   
   
   
   | :   | : :   | :  |  | :   
   
   
  | ::  | ;  
   | : :  | :  | :  | :   | :   | ::   
  |  |   | ::  | :  | : :  | :   
   | : :  | :  |
| Area of                       | •   | ition del  |   | igathena  | •   | •   
   
   
   
   | •••  | •  |  | •  |   |  | •  
   
   
   
   |   | •            |  
   
   
   
   |   |   | -  |  | •   
   
   
  |   |  
   |  |  |  |   |   |  
  |  |   |   |  |  |   
   |  |  |
| roposed                       |   | d outste   | · .   | via Gin   | •   | •   
   
   
   
   |  |  | : :  | :  | •   | ::   | :  
   
   
   
   | ::  | :            | : :  
   
   
   
   | •   | ::  | :  | ::   | :   
   
   
  | : :   | :  
   | : :  | :  | :  | `:  | :   | : :  
  | :  | :   | : :   | :  | •  |   
   | :  | :  |
| Ч                             | •   | un odmo  | Manna   | Kandy   | •   | ·   
   
   
   
   |  |  |  |  | -   |  |  
   
   
   
   |   |              |  
   
   
   
   |   |   |  |  |   
   
   
  |   |  
   |  |  |  | •   |   |  
  |  |   |   |  |  |   
   |  |  |
|                               | l Island  | do.<br>ithin Col   | do.<br>Mombo te   | olombo te   | l Island  | do.   
   
   
   
   | op<br>do   | do.  | op<br>op   | do.  | 90-<br>90-  | do.  | 99<br>9  
   
   
   
   | do.   | do.          | d<br>d   
   
   
   
   | do.   | do.   | ę.   | đo.  | чо.<br>Чо.  
   
   
  | do.   | do.  
   | do.  | do.  | do.  | do.   | - do  | d d  
  | · do.  | ġ.ę   | do.   | do.  | 90<br>90   | do.   
   | ор<br>Р  | 5°   |
| ,                             |   |  |   |   |   | :   
   
   
   
   | : :  | :  | ::   | :.   |   | ::   | :  
   
   
   
   | : :   | ;            | ::   
   
   
   
   | :   | ::  | :  | ::   | :   
   
   
  | ::  | :  
   | ::   | mes,   |  | ::  | :   | :: :   
  | :  | :`  | ::  |  | :  | ::  
   | ÷  |  |
|                               | 7 Schen   | Mahaj<br>Norris re   | ctor),  | Truit Dri<br>treet, S   | y Scher   |   
   
   
   
   | •  | •  |  |  |   |  |  
   
   
   
   | 0   | •            |  
   
   
   
   |   |   |  |  |   
   
   
  |   |  
   |  |  |  |   |   |  
  |  |   |   |  |  |   
   |  |  |
| cant.                         | Supply<br>a   | Director, 173, 1   | Contra  | Geylon I<br>wson s  | Suppl   | :   
   
   
   
   | ::   | :  | ::   | :  | :   | : :  | :  
   
   
   
   | : ':  | :            | ::   
   
   
   
   | :   | ::  | :  | : :  | :   
   
   
  | ::  | :  
   | : :  |  | ත්   | : :   | :   | :  
  | : :  | :   | :   | : :  | :  | ::  
   | :  |  |
| of Appli                      | irewood<br>balapitiy  | aging I<br>td., 171  | (Fish   | o<br>sr, The<br>130, Da   | lirewood  | מומיקאינ  
   
   
   
   | ,  |  |  |  |   |  | olombo   
   
   
   
   | •   |              | t  
   
   
   
   |   |   |  |  |   
   
   
  |   |  
   |  | irewood  | alapitiy   |   | ,   | |
  |  |   |   |  |  |   
   |  |  |
| Address                       | and F<br>is, Baml   | , Mari   | Singho  | Colomb<br>, Manag<br>a, Co.,  | and V   |   
   
   
   
   | : :  | :  | ::   | :  | :   | ::;  | pplies, C  
   
   
   
   | : :   | :            | ::   
   
   
   
   | :   | : :   | :,   | : :  | : :   
   
   
  | : :   | : :  
   | ;  | and I  | ıs. Baml   | ::  | :   | :  
  | : :  | :   | ;   | : :  | :  | : :   
   | :  |  |
| me and                        | Coconut<br>y Garder   | matilleke<br>rs of Ce  | oraham  | da road,<br>ıkrishna<br>ə Water   | Coconut<br>Coconut  | non man /   
   
   
   
   |  |  |  |  |   | i  | Food Suj   
   
   
   
   |   |              |  
   
   
   
   |   |   |  | ,  |   
   
   
  |   | *  
   |  | Coconut  | y Garder   | •   |   |  
  |  |   |   |  |  |   
   | `  |  |
| Νε                            | troller,<br>hrubber   | do.<br>J. Prei<br>ewspape  | olombo<br>K, Al   | ematago<br>3. Muthi<br>ad Tabl  | land<br>troller,  | do.   
   
   
   
   | 99<br>99   | do.  | og og  | do.  | do.   | do.  | sctor of ]   
   
   
   
   | 0<br>0<br>0   | do.          | පිද  
   
   
   
   | do.   | ę ę   | do.  | ę.   | 99  
   
   
  | do.   | ġ.ġ  
   | - op   | troller,   | hrubber  | 9. 9  | do.   | do.  
  | 9-9  | do.   | do.   | do.  | do.  | do.   
   | do.  | d n  |
| -                             | Ö   | Α,   |   |   |   | ē   
   
   
   
   | .:   | ::   | ·  | •  | :   | `: :   | Dir  
   
   
   
   | :   | ::           | 2  
   
   
   
   | ::  | `;  | ::   | :  | ::  
   
   
  | :   | ::   
   | ::   | Con  | s. / .   | : :   |   | ÷  
  | :  | : :   |   |  |  | •   
   |  |  |
| arrying<br>apacity.<br>. Cwt. |   | . 15   | 60  | . 60  | 60  | . 70  
   
   
   
   | 80   | <br>ເຂົ  | 89<br>89   | ເຂັ  | 11  | 22   | 1  
   
   
   
   | 11  |              | ]  
   
   
   
   |   | {   |  | ۱  | <br>   <br>  .  
   
   
  | 1   | <br>   
   | 1  | 18   | 1  | 02<br>- 20  | ເຂ  | 88   
  | 82   | : <br>:   | 20  | 22   | 22   | 22<br>22  
   | 202  |  |
|                               | sò31  |  |   |   | ~ •   | 3321 .  
   
   
   
   | 2676 .   | 2665   | 2669 .   | 2684   | 3449 .  | 3370 .<br>3407 .   | 3412   
   
   
   
   | 3413 .<br>3497  | 3410 .       | 3409 .   
   
   
   
   | 3400 ·  | 3399 .  | 3397 .   | 3396 .   | 3390 .<br>3394 .  
   
   
  | 3339  | 3338 .   
   | 3138   | 3291 .<br>2636 .   |  | 3472 .<br>3406  | 2691  | 2667   
  | 2649 .   | 3497  | 5540 .  | 3180<br>3181   | 3194   | 3195  
   | 3264   |  |
| Distinc<br>No                 | CE 5  | CE t<br>Und<br>constru   | · 99  |   | ES  |   
   
   
   
   |  |  |  |  |   |  |  
   
   
   
   |   |              |  
   
   
   
   |   |   |  |  |   
   
   
  |   |  
   |  |  | 5  |   |   | |
  |  |   |   |  |  |   
   |  |  |
| Serial I<br>No.               |   | :::•   |   | : 2 }   | •   |   
   
   
   
   | •••  | • •  | •  | • •  | •   | •  | <u>.</u>   
   
   
   
   |   |              | •  
   
   
   
   |   | 1   |  | •  | - S - S   
   
   
  | : :   |  
   | · · ·  |  |  | •   | •. •  | •••  
  | ٠  | • •   |   | •, •   | • •  | - F   
   |  | ٠,   |
|                               | stnotive Carrying Purpose for which Lorry<br>No. Capacity. Name and Address of Applicant. Proposed Area of Operation. Will be used. | Carrying Carrying Name and Address of Applicant. Proposed Area of Operation. Purpose for which Lorry Capacity. Owt | Carrying Name and Address of Applicant. Proposed Area of Operation. Purpose for which Lorry Capacity. Name and Address of Applicant. Proposed Area of Operation. Purpose for which Lorry will be used | Carrying<br>Carrying     Name and Address of Applicant.     Proposed Area of Operation.     Purpose for which Lorry<br>will be used.       Covt.     Controller, Coconut and Firewood Supply Schemes, All Island            70      Controller, Coconut and Firewood Supply Schemes, All Island            70      Shrubbery Gardens, Bambalapitiya     Mithin Colombo and outstation delivery           70      D. J. Prematillake, Markging Director, Mahajama     Within Colombo and outstation delivery            16      Wwwspapens of Ceylon, Ltd., 171-173, Norris road, do.               16      W. K. Abraham Singho (Fish Contractor), 561, Colombo to Mannar | Carrying<br>Capteity.Name and Address of Applicant.Proposed Area of Operation.Purpose for which Lorry<br>will boused.Capteity.Controller, Coconut and Firewood Supply Sohemes, All IslandProposed Area of Operation.Purpose for which Lorry<br>will boused70Controller, Coconut and Firewood Supply Sohemes, All Island70Shrubbery Gardenis, Bambalapitiya<br>aloMithin Colombo and outstation delivery70D. J. Prematillake, Markinging Director, Mahsjana<br>Newspapers of Ceylon, Ltd., 171-173, Norris road,<br>olombo | Carrying<br>CarryingName and Address of Applicant.Proposed Area of Operation.Purpose for which Lorry<br>will boused.Covt.<br>Covt.Controller, Coconut and Firewood Supply Schemes,<br>Shrubbery Gardens, BambalapitiyaAll IslandProposed Area of Operation.Purpose for which Lorry<br>will boused 70 70 Controller, Coconut and Firewood Supply Schemes,<br>Shrubbery Gardens, BambalapitiyaAll Island 70 70 Remastillake,<br>Maryepres of Caylon, Ltd., 171–173, Norris road,<br>Colombo 15 Wewspapers of Caylon, Ltd., 171–173, Norris road,<br>Colombo 16 W. R. Abraham Singho (Fish Contractor), 561,<br>Colombo to Gaylon Fruit Drinks<br>Manageor, The Gaylon Fruit Drinks<br>Colombo to Kandy via Ginigathena 60 Mathukrishna, Manageor, The Gaylon Fruit Drinks<br>and Table Waters, Co., 130, Dawson street, Slave<br>Ialand 60 Controller, Coconut and Friewood Supply Schemes, All Island 60 Mathukrishna, Manageor, The Gaylon Fruit Drinks<br>and Table Waters, Oo., 130, Dawson street, Slave<br>laland <t< td=""><td>Carrying<br/>Carrying<br/>Capacity.       Name and Address of Applicant.       Proposed Area of Operation.       Purpose for which Lorry<br/>will be used.          70        Controller, Coconut and Firewood Supply Sohemes, All Island  </td><td>Carrying<br/>Carrying<br/>Controller, Corout and Address of Applicant.       Proposed Area of Operation.       Purposs for which Lorry<br/>will boused.          70       Controller, Cocount and Firewood Supply Schemes, All Island   </td><td>Carrying<br/>Capacity:Name and Address of Applicant.Proposed Area of Operation.Purpose for which Lorry<br/>will be used70Controller, Coconut and Firewood Supply Schemes, All Island70Controller, Coconut and Firewood Supply Schemes, All Island70Controller, Coconut and Firewood Supply Schemes, All Island70</td></t<> <td>Garaving<br/>CapacityName and Address of Applicant.Proposed Area of Operation.Purpose for which Lorry<br/>will be used7070Purpose for which Lorry<br/>will be used7070Samularying<br/>Burbiery Gardons, Bambulapitiya<br/>and<br/>oho.Mithind70&lt;</td> <td>Garaying<br/>GapedityName and Address of Applicant.Proposed Area of Operation.Purpose for which Lorry<br/>will boused70Controller, Coomut and Firewood Supply Schemes,<br/>Shrubbery Gardens, BarnbalaptikyaAll IslandPurpose for which Lorry<br/>will boused70Controller, Coomut and Firewood Supply Schemes,<br/>Shrubbery Gardens, BarnbalaptikyaAll Island70Controller, Coomut and Firewood Supply Schemes,<br/>all on<br/>obsolvery Schemes, MathemaAll Island700700700</td> <td>Contriving<br/>Own,       Name and Address of Applicant.       Proposed Area of Operation.         0       Controller, Cocount and Firewood Supply Schemes,<br/>Simublery Gardons, Bambalapting.       All Island          1       0       Controller, Cocount and Firewood Supply Schemes,<br/>Simublery Gardons, Bambalapting.       All Island           1       0        0             1       16        Narabigue Director, Mahajana,<br/>Numbery Gardons, Bambalapting.       Within Colombo and outstation delivery           1       16        W. K. Abraham Singho (Fiah Contractor), 561, Colombo and outstation delivery  .</td> <td>Genering<br/>Application         Name and Aidress of Applicant.         Proposed Area of Operation.         Purpose for which Lorry<br/>will be used.           0         Controller. Control and Firewood Supply Schemes,<br/>Down         All faind          Proposed Area of Operation.           10         Controller. Control and Firewood Supply Schemes,<br/>In Purpose for which Lorry         All faind             10         Controller. Control and Firewood Supply Schemes,<br/>I for D. J. Prematiliation.         Managing Director, Matheman<br/>Within Colombo and outstation delivery             11         Newspaperes of Coylon. Lid., 111-173, Norris road,<br/>Optompoores of Coylon. Lid., 111-173, Norris road,<br/>Optompoore and Colombo and outstation delivery              11         Managing Directory, Soll,<br/>Colombo to Kandy via Glumbo                11         Washem Singloo (Fish Contractory), Soll,<br/>Colombo to Kandy via Glumbo                                    <td< td=""><td>Carrying<br/>Conversion         Name and Address of Applicant.         Proposed Area of Operation.         Purpose for which Lorry<br/>will benadd.           0.044.         Own         Controller, Coconut and Firewood Supply Schemes, All Islind          Proposed Area of Operation.         Purpose for which Lorry<br>will benadd.           1.0         Shrubbery Gardoni, Bambulaptivas         Mithind              1.1         D. J. Promatilieko, Managing Director, Mahajana<br>Nonorpo         Within Colombo and outstation delivery              1.1         Nonorpo         Go   </br></br></td><td>Garrying<br>Compute         Name and Address of Applicant.         Proposed Area of Operation.         Purpose for which Lorry<br>will bounded.           70         Controller, Cocourt and Firewood Supply Schemes, All Island          Proposed Area of Operation.         Purpose for which Lorry<br/>will bounded.           70         Simubery Gardens, Barnbalapitys         Within Colombo and outstation delivery          Proposed Area of Operation.           70         Simubery Gardens, Barnbalapitys         Within Colombo and outstation delivery             71         D. J. Permatilloto, Mateleging Direvice, Mateleging Direvice, Mathelean         Within Colombo and outstation delivery               70         Durkt Astron. Olimpio         Mathelean         Mathelean          Private             71         Diamono         16         Dr. Aready vic Glingethema                                    </br></br></td><td>Generities<br/>Construct         Name and Address of Applicant.         Proposed Area of Operation.         Purpose for which Lorry<br/>will bounded.           7         7         Cartroller, Cocount and Brewood Supply Sohemes,<br/>Simubbry, Cardona, Bundhapitiya         All Ialind          Purposed for which Lorry<br/>will bounded.           7          Cartroller, Cocount and Brewood Supply Sohemes,<br/>Simubbry, Cardona, Bundhapitiya         All Ialind          Proposed Area of Operation.           16          D. J. Prematilleleo, Mundging, Director, Mahajama         Writin Colombo and outstation dolvery             16          D. J. Prematilleleo, Mundging, Director, Mahajama         Writin Colombo and outstation dolvery              17          Prematilleleo, Mundging, Director, Solution to Kandy via Gingathena   <td< td=""><td>Garaytis<br/>Description         Name and Address of Applicant.         Proposed Area of Operation.         Purpose for which Lorry<br/>will housed.           7         0         1.         Formutiality.         Proposed Area of Operation.         Purpose for which Lorry<br/>will housed.           7         0         1.         Formutiality.         Proposed Area of Operation.         Purpose for which Lorry<br/>will housed.           16         D.         J.         Formutiality.         Minimum for the constraint of the constraint of the constraint of the constraint of the constraint.         Proposed Area of Operation.         Proposed Area of Operation.           16         D.         J.         Formutiality.         Minimum for the constraint of the constraint.         Proposed Area of Operation.         Proposed Area of Operation.           16         D.         J.         Formutiality.         Minimum for the constraint of the constraint of the constraint of the constraint of the constraint.         Proposed Area of Operation.           18         Within Compose of Coyon.         Fab.         Minimum for the constraint of the constraint of the constraint of the constraint.         Proposed Area of Operation.         Proposed Area of Operation.           18         Within Composed area of Coyon.         Minimum for the constraint of the constraint of the constreactory.         Proposed Area of Cohous the constrain</td><td>Gampting<br/>Construction         Nume and Address of
Applicant,         Propeed faves of Applicant,         Proped fav</td><td>Gravity<br/>Constraint         Name and Address of Applicant.         Proposed Area of Operation.         Purpose for which Lory<br/>will be used.           0.00.         0.00.         Controller, Cocontti and Riverool Supply Schemes. All faint         If and<br/>abbrevious Rambalprives.         Proposed Area of Operation.         Purpose for which Lory<br/>will be used.           0.0         0.0.         The manufallow.         Within Colombo and outstation delivery         If and<br/>abbrevious Rambalprives.         If and<br/>abbrevious Rambalprives.         If and<br/>abbrevious Rambalprives.         If and<br/>abbrevious Rambalprives.         If abbrevious Rambalprives.           11         0.         Riversapense of CoylonLot., 111-113, Nortis road.         Opombo and outstation delivery         If abbrevious Scheme S</td><td>Granying<br/>Devices         Name and Address of Applicant.         Propeed Area of Operation.         Purpose for which Lorry<br/>will be and<br/>abbrevice devices. Banchalpricise.         Proposed Area of Operation.         Purpose for which Lorry<br/>will be another<br/>and the properties. Cocontri and Firewood. Supply Schemes. All Laind         Proposed Area of Operation.         Purpose for which Lorry<br/>will be another<br/>and the properties. Cocontri and Firewood. Supply Schemes. All Laind         Proposed Area of Operation.         Purpose for which Lorry<br/>will be another<br/>and Table Waters, Oo. 130, Dawneon attews, Slaw         Operation.         Purpose for which Lorry<br/>and Table Waters, Oo. 130, Dawneon attews, Slaw         Operation of the another<br/>and Table Waters, Oo. 130, Dawneon attews, Slaw         On the maner         Purpose for which Lorry<br/>and Table Waters, Oo. 130, Dawneon attews, Slaw         On the maner         On the<br/>another<br/>and Table Waters, Oo. 130, Dawneon attews, Slaw         On the family with<br/>the another of the control and with the another<br/>and Table Waters, Oo. 130, Dawneon attews, Slaw         On the family with<br/>the another of the control and with the another<br/>and Table Waters, Oo. 130, Dawneon attews, Slaw         On the control and with the another<br/>and Table Waters, Oo and the another of the observed supply Schemes. All famad         It is an observed to the observed supply Schemes. All famad         It is an observed to the observed supply Schemes. All famad         It is an observed to the observed supply Schemes. All famad         It is an observed to the observed supply Schemes. All famad         It is an observed to the observed supply Schemes. All famad         It is an observed to the observed supply Schemes. All famad         It is an observed to th</td><td>Garayins<br/>Description         Name and Address of Applicact.         Proposed Area of Operation.         Purpose for which Lorry<br/>will be address of Applicact.           0         Runchler, Cocontri, and Firwrood Supply Schemes.         All Ialind             10         Runchler, Cocontri, and Firwrood Supply Schemes.         All Ialind             11         D. J., Threated Strateding, Bunchlenging         Mathema Single         Mathema Single            11         D. J., Threated Strateding, Bunchlenging         Schemes         All Ialind             11         D. J., Threated Strateding, Bunchlenging         Schemes         All Ialind              11         D. J., Threated Strateding, Bunchlenging         Schemes         All Ialind               11         D. J., Schemes         Schemes         Schemes         All Ialind                                 <t< td=""><td>Charactive<br/>Controller,<br/>Controller,<br/>Controller,<br/>Controller,<br/>Controller,<br/>Controller,<br/>Controller,<br/>Controller,<br/>Controller,<br/>Controller,<br/>Controller,<br/>Controller,<br/>Controller,<br/>Controller,<br/>Controller,<br/>Controller,<br/>Controller,<br/>Controller,<br/>Controller,<br/>Controller,<br/>Controller,<br/>Controller,<br/>Controller,<br/>Controller,<br/>Controller,<br/>Controller,<br/>Controller,<br/>Controller,<br/>Controller,<br/>Controller,<br/>Controller,<br/>Controller,<br/>Controller,<br/>Controller,<br/>Controller,<br/>Controller,<br/>Controller,<br/>Controller,<br/>Controller,<br/>Controller,<br/>Controller,<br/>Controller,<br/>Controller,<br/>Controller,<br/>Controller,<br/>Controller,<br/>Controller,<br/>Controller,<br/>Controller,<br/>Controller,<br/>Controller,<br/>Controller,<br/>Controller,<br/>Controller,<br/>Controller,<br/>Controller,<br/>Controller,<br/>Controller,<br/>Controller,<br/>Controller,<br/>Controller,<br/>Controller,<br/>Controller,<br/>Controller,<br/>Controller,<br/>Controller,<br/>Controller,<br/>Controller,<br/>Controller,<br/>Controller,<br/>Controller,<br/>Controller,<br/>Controller,<br/>Controller,<br/>Controller,<br/>Controller,<br/>Controller,<br/>Controller,<br/>Controller,<br/>Controller,<br/>Controller,<br/>Controller,<br/>Controller,<br/>Controller,<br/>Controller,<br/>Controller,<br/>Controller,<br/>Controller,<br/>Controller,<br/>Controller,<br/>Controller,<br/>Controller,<br/>Controller,<br/>Controller,<br/>Controller,<br/>Controller,<br/>Controller,<br/>Controller,<br/>Controller,<br/>Controller,<br/>Controller,<br/>Controller,<br/>Controller,<br/>Controller,<br/>Controller,<br/>Controller,<br/>Controller,<br/>Controller,<br/>Controller,<br/>Controller,<br/>Controller,<br/>Controller,<br/>Controller,<br/>Controller,<br/>Controller,<br/>Controller,<br/>Controller,<br/>Controller,<br/>Controller,<br/>Controller,<br/>Controller,<br/>Controller,<br/>Controller,<br/>Controller,<br/>Controller,<br/>Controller,<br/>Controller,<br/>Controller,<br/>Controller,<br/>Controller,<br/>Controller,<br/>Controller,<br/>Controller,<br/>Controller,<br/>Controller,<br/>Controller,<br/>Controller,<br/>Controller,<br/>Controller,<br/>Controller,<br/>Controller,<br/>Controller,<br/>Controller,<br/>Controller,<br/>Controller,<br/>Controller,<br/>Controller,<br/>Controller,<br/>Controller,<br/>Controller,<br/>Controller,<br/>Controller,<br/>Controller,<br/>Controller,<br/>Controller,<br/>Controller,<br/>Controller,<br/>Controller,<br/>Controller,<br/>Controller,<br/>Controller,<br/>Controller,<br/>Controller,<br/>Controller,<br/>Controller,<br/>Controller,<br/>Controller,<br/>Controle</td><td><math display="block"> \begin{array}{c} \label{eq:post} \mbox{figures} \\ \mbox{functions} \\ func</math></td><td>Controlling.         Name and Address of Applicant.         Proposed Area of Operation.         Purposed for which Low and Address of Applicant.           7         0         Controlling. Concents and Freewood Supply Solutions. All failud         Purposed Area of Operation.         Purposed Area of Operation.           8         0         Controlling. Concents and Freewood Supply Solutions. All failud         Purposed Area of Operation.         Purposed Area of Operation.           10         10         Controlling. Concents and Freewood Supply Solutions.         Mithin Concents and Freewood.         Purposed Area of Operation.           11         20         Concents and Freewood.         Mithin Concents and Purposed Area of Operation.         Purposed Area of Operation.           11         10         Mithin Concents and Purposed Supply Solution.         Purposed Area of Operation.         Purposed Area of Operation.           11         11         Mithin Concents and Purposed Supply Solutions.         Purposed Area of Operation.         Purposed Area of Operation.           11         11         Mithin Concents and Purposed Supply Solutions.         Purposed Area of Operation.         Purposed Area of Operation.           11         11         Purposed Area of Proceed Supply Solutions.         Purposed Area of Operation.         Purposed Area of Operation.           12         11         Purposed Area of Operation and Purposed Ar</td><td>Output         Name and Additions of Applicati,         Proposed Area of Operation.         Purposed for which Learning and Additions of Applicati,         Purposed for which Learning and Additions of Application.         Purposed for which Learning and Additions of Application.         Purposed for which Learning and Additions of Application.         Purposed Addition.         Purposed for which Learning and Additions of Application.         Purposed Additionation.         Purposed Additionat</td><td>Guardial<br/>(anothing)         Rame and Additions of Applicati,<br/>and<br/>an and Additions of Applicati,<br/>and<br/>an and anothing<br/>and anothing<br/>anothing<br/>anothing<br/>anothing<br/>anothing<br/>anothing<br/>anothing<br/>anothing<br/>anothing<br/>anothing<br/>anothing<br/>anothing<br/>anothing<br/>anothing<br/>anothing<br/>anothing<br/>anothing<br/>anothing<br/>anothing<br/>anothing<br/>anothing<br/>anothing<br/>anothing<br/>anothing<br/>anothing<br/>anothing<br/>anothing<br/>anothing<br/>anothing<br/>anothing<br/>anothing<br/>anothing<br/>anothing<br/>anothing<br/>anothing<br/>anothing<br/>anothing<br/>anothing<br/>anothing<br/>anothing<br/>anothing<br/>anothing<br/>anothing<br/>anothing<br/>anothing<br/>anothing<br/>anothing<br/>anothing<br/>anothing<br/>anothing<br/>anothing<br/>anothing<br/>anothing<br/>anothing<br/>anothing<br/>anothing<br/>anothing<br/>anothing<br/>anothing<br/>anothing<br/>anothing<br/>anothing<br/>anothing<br/>anothing<br/>anothing<br/>anothing<br/>anothing<br/>anothing<br/>anothing<br/>anothing<br/>anothing<br/>anothing<br/>anothing<br/>anoothing<br/>anoothing<br/>anothing<br/>anothing<br/>anothing<br/>anoothing<br/>anothing<br/>a</td><td>Characteries<br/>(2000)         Name and Address of Applicant.         Proposed for which<br/>and address of Applicant.         Proposed for which<br/>and address of Applicant.         Proposed for which<br/>and address of Applicant.           10         Controlling. Constant and Firewoord Supply Schemes, All Idatid         In
the intervention of the intervention of the intervention.         Proposed for which formed<br/>and address of the intervention.         Proposed for which formed<br/>and address of the intervention.         Proposed for which formed<br/>address of the intervention.         Proposed for which formed<br/>address of the intervention.         Proposed for which formed<br/>address of the intervention.         Proposed for which for a<br/>difference intervention.         Proposed for which formed<br/>address of the intervention.         Proposed for address of the intervention.         Proposed for address<br/>address of the intervention.         Proposed for address of the interventinterventintervention.         Proposed for intervention.</td><td>Character<br/>(Anti-<br/>tot)         Name and Address of Application.         Proposed Area of Operation.         Purpose for which Lordy<br/>will house.           0         1         Controller, Coronati and Threewood Striply Statemas.         All Halind        </td><td>Characteries         Name and Address of Applicated.         Proposed Area of Operation.         Purpose for which Length           0         0         Characteries         Standard and a start and Address of Applicated.         Purpose for which Length           1         0         Characteries         Standard and Steppib Schemas.         All falind         Purpose for which Length           1         0          Description.         Manual Address of Applicated.         Purpose for which Length           1          Description.         Manual Viewood         Steppib Schemas.         Math Address of Applicated.         Purpose for which Length           1         Manual Viewood         Steppip Schemas.         Math Address of Applicated.         Propose for which Length         Propose for which Length           1         Manual Viewood         Steppip Schemas.         Math Address of Applicated.         Propose for which Length         Propose for which Length           1         Propose for which Length         Propose for which Length         Propose for which Length         Propose for which Length           1         Propose for which Length         Propose for which Length         Propose for which Length         Propose for which Length           1         Propose for which Length         Propose for which Length         Propose for which Le</td><td>Currentian         Name and Address of Applicated.         Proposed Area of Openation.         Purpose for which Lordy will be a service of Application.           10         1         Currents and Address of Applicated.         Proposed and the address of Application.         Purpose for which Lordy will be a service of the address of Application.         Purpose for which Lordy will be ad</td><td>Currentiant         Name and Address of Application.         Proposed Advanced Condition         Purposed Level Advanced Condition         Purposed Lev</td><td>AutomaticationXum and Addraw of Application.Proposed Area of Operation.Purposed Servicial Lordy<math>0</math><math>0</math>Controlling Content and TaylorRegular Stepped ServicesStatistical Stepp</td><td>Matrix         Name and Address of Application.         Prepred Alors of Operation.         Prepred Intervel Matrix (1) and the operation.         Prepreveratintervel Matrix (1) and the</td><td>Matrix         Respond Advances         Expond Advances         Propriotion Advances         Propriotion Advances           0         Control advances         Signably of Control and Streeneds         Signably of Control and Streeneds         Signably of Control and Streeneds         Purpose for which Later will be control and streeneds         Purpose for which Later will be control and streeneds         Purpose for which Later will be control and streeneds         Purpose for which Later will be control and streeneds         Purpose for which Later will be control and streeneds         Purpose for which Later will be control and streeneds         Purpose for which Later will be control and streened advances         Purpose for which Later will be control and streened advances         Purpose for which Later will be control and streened advances         Purpose for which Later will be control and streened advances         Purpose for which Later will be control and streened advances         Purpose for which Later will be control and streened advances         Purpose for which Later will be control advances         Purpose for which Later which Later will be control advances         Purpose for which Later which Later will be control advance</td><td>Matrix         Manual Address of Application.         Propriet Aloue a Contraction.         Propriet Alone a Contraction Contraction a Contraction Contraction a Contractio</td><td>Matrix         Manual Altitude         Proposed for which Lordy           0         Controller         Controller         Controller         Controller         The properties of the propretint of the properties of the properties of the proper</td><td>Methods         Name and Athlenet         Pargonal Isother         Pargonal Isother         Pargonal Isother           0         Controlling         Controlling</td></t<></td></td<></td></td<></td> | Carrying<br>Carrying<br>Capacity.       Name and Address of Applicant.       Proposed Area of Operation.       Purpose for which Lorry<br>will be used.          70        Controller, Coconut and Firewood Supply Sohemes, All Island | Carrying<br>Carrying<br>Controller, Corout and Address of Applicant.       Proposed Area of Operation.       Purposs for which Lorry<br>will boused.          70       Controller, Cocount and Firewood Supply Schemes, All Island | Carrying<br>Capacity:Name and Address of Applicant.Proposed Area of Operation.Purpose for which Lorry<br>will be used70Controller, Coconut and Firewood Supply Schemes, All Island70Controller, Coconut and Firewood Supply Schemes, All Island70Controller, Coconut and Firewood Supply Schemes, All Island70 | Garaving<br>CapacityName and Address of Applicant.Proposed Area of Operation.Purpose for which Lorry<br>will be used7070Purpose for which Lorry<br>will be used7070Samularying<br>Burbiery Gardons, Bambulapitiya<br>and<br>oho.Mithind70< | Garaying<br>GapedityName and Address of Applicant.Proposed Area of Operation.Purpose for which Lorry<br>will boused70Controller, Coomut and Firewood Supply Schemes,<br>Shrubbery Gardens, BarnbalaptikyaAll IslandPurpose for which Lorry<br>will boused70Controller, Coomut and Firewood Supply Schemes,<br>Shrubbery Gardens, BarnbalaptikyaAll Island70Controller, Coomut and Firewood Supply Schemes,<br>all on<br>obsolvery Schemes, MathemaAll Island700700700 | Contriving<br>Own,       Name and Address of Applicant.       Proposed Area of Operation.         0       Controller, Cocount and Firewood Supply Schemes,<br>Simublery Gardons, Bambalapting.       All Island          1       0       Controller, Cocount and Firewood Supply Schemes,<br>Simublery Gardons, Bambalapting.       All Island           1       0        0             1       16        Narabigue Director, Mahajana,<br>Numbery Gardons, Bambalapting.       Within Colombo and outstation delivery           1       16        W. K. Abraham Singho (Fiah Contractor), 561, Colombo and outstation delivery  . | Genering<br>Application         Name and Aidress of Applicant.         Proposed Area of Operation.         Purpose for which Lorry<br>will be used.           0         Controller. Control and Firewood Supply Schemes,<br>Down         All faind          Proposed Area of Operation.           10         Controller. Control and Firewood Supply Schemes,<br>In Purpose for which Lorry         All faind             10         Controller. Control and Firewood Supply Schemes,<br>I for D. J. Prematiliation.         Managing Director, Matheman<br>Within Colombo and outstation delivery             11         Newspaperes of Coylon. Lid., 111-173, Norris road,<br>Optompoores of Coylon. Lid., 111-173, Norris road,<br>Optompoore and Colombo and outstation delivery              11         Managing Directory, Soll,<br>Colombo to Kandy via Glumbo                11         Washem Singloo (Fish Contractory), Soll,<br>Colombo to Kandy via Glumbo <td< td=""><td>Carrying<br/>Conversion         Name and Address of Applicant.         Proposed Area of Operation.         Purpose for which Lorry<br/>will benadd.           0.044.         Own         Controller, Coconut and Firewood Supply Schemes, All Islind          Proposed Area of Operation.         Purpose for which
Lorry<br>will benadd.           1.0         Shrubbery Gardoni, Bambulaptivas         Mithind              1.1         D. J. Promatilieko, Managing Director, Mahajana<br>Nonorpo         Within Colombo and outstation delivery              1.1         Nonorpo         Go   </br></br></td><td>Garrying<br>Compute         Name and Address of Applicant.         Proposed Area of Operation.         Purpose for which Lorry<br>will bounded.           70         Controller, Cocourt and Firewood Supply Schemes, All Island          Proposed Area of Operation.         Purpose for which Lorry<br/>will bounded.           70         Simubery Gardens, Barnbalapitys         Within Colombo and outstation delivery          Proposed Area of Operation.           70         Simubery Gardens, Barnbalapitys         Within Colombo and outstation delivery             71         D. J. Permatilloto, Mateleging Direvice, Mateleging Direvice, Mathelean         Within Colombo and outstation delivery               70         Durkt Astron. Olimpio         Mathelean         Mathelean          Private             71         Diamono         16         Dr. Aready vic Glingethema                                    </br></br></td><td>Generities<br/>Construct         Name and Address of Applicant.         Proposed Area of Operation.         Purpose for which Lorry<br/>will bounded.           7         7         Cartroller, Cocount and Brewood Supply Sohemes,<br/>Simubbry, Cardona, Bundhapitiya         All Ialind          Purposed for which Lorry<br/>will bounded.           7          Cartroller, Cocount and Brewood Supply Sohemes,<br/>Simubbry, Cardona, Bundhapitiya         All Ialind          Proposed Area of Operation.           16          D. J. Prematilleleo, Mundging, Director, Mahajama         Writin Colombo and outstation dolvery             16          D. J. Prematilleleo, Mundging, Director, Mahajama         Writin Colombo and outstation dolvery              17          Prematilleleo, Mundging, Director, Solution to Kandy via Gingathena   <td< td=""><td>Garaytis<br/>Description         Name and Address of Applicant.         Proposed Area of Operation.         Purpose for which Lorry<br/>will housed.           7         0         1.         Formutiality.         Proposed Area of Operation.         Purpose for which Lorry<br/>will housed.           7         0         1.         Formutiality.         Proposed Area of Operation.         Purpose for which Lorry<br/>will housed.           16         D.         J.         Formutiality.         Minimum for the constraint of the constraint of the constraint of the constraint of the constraint.         Proposed Area of Operation.         Proposed Area of Operation.           16         D.         J.         Formutiality.         Minimum for the constraint of the constraint.         Proposed Area of Operation.         Proposed Area of Operation.           16         D.         J.         Formutiality.         Minimum for the constraint of the constraint of the constraint of the constraint of the constraint.         Proposed Area of Operation.           18         Within Compose of Coyon.         Fab.         Minimum for the constraint of the constraint of the constraint of the constraint.         Proposed Area of Operation.         Proposed Area of Operation.           18         Within Composed area of Coyon.         Minimum for the constraint of the constraint of the constreactory.         Proposed Area of Cohous the constrain</td><td>Gampting<br/>Construction         Nume and Address of Applicant,         Propeed faves of Applicant,         Proped fav</td><td>Gravity<br/>Constraint         Name and Address of Applicant.         Proposed Area of Operation.         Purpose for which Lory<br/>will be used.           0.00.         0.00.         Controller, Cocontti and Riverool Supply Schemes. All faint         If and<br/>abbrevious Rambalprives.         Proposed Area of Operation.         Purpose for which Lory<br/>will be used.           0.0         0.0.         The manufallow.         Within Colombo and outstation delivery         If and<br/>abbrevious Rambalprives.         If and<br/>abbrevious Rambalprives.         If and<br/>abbrevious Rambalprives.         If and<br/>abbrevious Rambalprives.         If abbrevious Rambalprives.           11         0.         Riversapense of CoylonLot., 111-113, Nortis road.         Opombo and outstation delivery         If abbrevious Scheme S</td><td>Granying<br/>Devices         Name and Address of Applicant.         Propeed Area of Operation.         Purpose for which Lorry<br/>will be and<br/>abbrevice devices. Banchalpricise.         Proposed Area of Operation.         Purpose for which Lorry<br/>will be another<br/>and the properties. Cocontri and Firewood. Supply Schemes. All Laind         Proposed Area of Operation.         Purpose for which Lorry<br/>will be another<br/>and the properties. Cocontri and Firewood. Supply Schemes. All Laind         Proposed Area of Operation.         Purpose for which Lorry<br/>will be another<br/>and Table Waters, Oo. 130, Dawneon attews, Slaw         Operation.         Purpose for which Lorry<br/>and Table Waters, Oo. 130, Dawneon attews, Slaw         Operation of the another<br/>and Table Waters, Oo. 130, Dawneon attews, Slaw         On the maner         Purpose for which Lorry<br/>and Table Waters, Oo. 130, Dawneon attews, Slaw         On the maner         On the<br/>another<br/>and Table Waters, Oo. 130, Dawneon attews, Slaw         On the family with<br/>the another of the control and with the another<br/>and Table Waters, Oo. 130, Dawneon attews, Slaw         On the family with<br/>the another of the control and with the another<br/>and Table Waters, Oo. 130, Dawneon attews, Slaw         On the control and with the another<br/>and Table Waters, Oo and the another of the observed supply Schemes. All famad         It is an observed to the observed supply Schemes. All famad         It is an observed to the observed supply Schemes. All famad         It is an observed to the observed supply Schemes. All famad         It is an observed to the observed supply Schemes. All famad         It is an observed to the observed supply Schemes. All famad         It is an observed to the observed supply Schemes. All famad         It is an observed to th</td><td>Garayins<br/>Description         Name and Address of Applicact.         Proposed Area of Operation.         Purpose for which Lorry<br/>will be address of Applicact.           0         Runchler, Cocontri, and Firwrood Supply Schemes.         All Ialind             10         Runchler, Cocontri, and Firwrood Supply Schemes.         All Ialind             11         D. J., Threated Strateding, Bunchlenging         Mathema Single         Mathema Single            11         D. J., Threated Strateding, Bunchlenging         Schemes         All Ialind             11         D. J., Threated Strateding, Bunchlenging         Schemes         All Ialind              11         D. J., Threated Strateding, Bunchlenging         Schemes         All Ialind               11         D. J., Schemes         Schemes         Schemes         All Ialind                                 <t<
td=""><td>Charactive<br/>Controller,<br/>Controller,<br/>Controller,<br/>Controller,<br/>Controller,<br/>Controller,<br/>Controller,<br/>Controller,<br/>Controller,<br/>Controller,<br/>Controller,<br/>Controller,<br/>Controller,<br/>Controller,<br/>Controller,<br/>Controller,<br/>Controller,<br/>Controller,<br/>Controller,<br/>Controller,<br/>Controller,<br/>Controller,<br/>Controller,<br/>Controller,<br/>Controller,<br/>Controller,<br/>Controller,<br/>Controller,<br/>Controller,<br/>Controller,<br/>Controller,<br/>Controller,<br/>Controller,<br/>Controller,<br/>Controller,<br/>Controller,<br/>Controller,<br/>Controller,<br/>Controller,<br/>Controller,<br/>Controller,<br/>Controller,<br/>Controller,<br/>Controller,<br/>Controller,<br/>Controller,<br/>Controller,<br/>Controller,<br/>Controller,<br/>Controller,<br/>Controller,<br/>Controller,<br/>Controller,<br/>Controller,<br/>Controller,<br/>Controller,<br/>Controller,<br/>Controller,<br/>Controller,<br/>Controller,<br/>Controller,<br/>Controller,<br/>Controller,<br/>Controller,<br/>Controller,<br/>Controller,<br/>Controller,<br/>Controller,<br/>Controller,<br/>Controller,<br/>Controller,<br/>Controller,<br/>Controller,<br/>Controller,<br/>Controller,<br/>Controller,<br/>Controller,<br/>Controller,<br/>Controller,<br/>Controller,<br/>Controller,<br/>Controller,<br/>Controller,<br/>Controller,<br/>Controller,<br/>Controller,<br/>Controller,<br/>Controller,<br/>Controller,<br/>Controller,<br/>Controller,<br/>Controller,<br/>Controller,<br/>Controller,<br/>Controller,<br/>Controller,<br/>Controller,<br/>Controller,<br/>Controller,<br/>Controller,<br/>Controller,<br/>Controller,<br/>Controller,<br/>Controller,<br/>Controller,<br/>Controller,<br/>Controller,<br/>Controller,<br/>Controller,<br/>Controller,<br/>Controller,<br/>Controller,<br/>Controller,<br/>Controller,<br/>Controller,<br/>Controller,<br/>Controller,<br/>Controller,<br/>Controller,<br/>Controller,<br/>Controller,<br/>Controller,<br/>Controller,<br/>Controller,<br/>Controller,<br/>Controller,<br/>Controller,<br/>Controller,<br/>Controller,<br/>Controller,<br/>Controller,<br/>Controller,<br/>Controller,<br/>Controller,<br/>Controller,<br/>Controller,<br/>Controller,<br/>Controller,<br/>Controller,<br/>Controller,<br/>Controller,<br/>Controller,<br/>Controller,<br/>Controller,<br/>Controller,<br/>Controller,<br/>Controller,<br/>Controller,<br/>Controller,<br/>Controller,<br/>Controller,<br/>Controller,<br/>Controller,<br/>Controller,<br/>Controller,<br/>Controller,<br/>Controller,<br/>Controller,<br/>Controller,<br/>Controller,<br/>Controller,<br/>Controller,<br/>Controller,<br/>Controller,<br/>Controller,<br/>Controller,<br/>Controller,<br/>Controle</td><td><math display="block"> \begin{array}{c} \label{eq:post} \mbox{figures} \\ \mbox{functions} \\ func</math></td><td>Controlling.         Name and Address of Applicant.         Proposed Area of Operation.         Purposed for which Low and Address of Applicant.           7         0         Controlling. Concents and Freewood Supply Solutions. All failud         Purposed Area of Operation.         Purposed Area of Operation.           8         0         Controlling. Concents and Freewood Supply Solutions. All failud         Purposed Area of Operation.         Purposed Area of Operation.           10         10         Controlling. Concents and Freewood Supply Solutions.         Mithin Concents and Freewood.         Purposed Area of Operation.           11         20         Concents and Freewood.         Mithin Concents and Purposed Area of Operation.         Purposed Area of Operation.           11         10         Mithin Concents and Purposed Supply Solution.         Purposed Area of Operation.         Purposed Area of Operation.           11         11         Mithin Concents and Purposed Supply Solutions.         Purposed Area of Operation.         Purposed Area of Operation.           11         11         Mithin Concents and Purposed Supply Solutions.         Purposed Area of Operation.         Purposed Area of Operation.           11         11         Purposed Area of Proceed Supply Solutions.         Purposed Area of Operation.         Purposed Area of Operation.           12         11         Purposed Area of Operation and Purposed Ar</td><td>Output         Name and Additions of Applicati,         Proposed Area of Operation.         Purposed for which Learning and Additions of Applicati,         Purposed for which Learning and Additions of Application.         Purposed for which Learning and Additions of Application.         Purposed for which Learning and Additions of Application.         Purposed Addition.         Purposed for which Learning and Additions of Application.         Purposed Additionation.         Purposed Additionat</td><td>Guardial<br/>(anothing)         Rame and Additions of Applicati,<br/>and<br/>an and Additions of Applicati,<br/>and<br/>an and anothing<br/>and anothing<br/>anothing<br/>anothing<br/>anothing<br/>anothing<br/>anothing<br/>anothing<br/>anothing<br/>anothing<br/>anothing<br/>anothing<br/>anothing<br/>anothing<br/>anothing<br/>anothing<br/>anothing<br/>anothing<br/>anothing<br/>anothing<br/>anothing<br/>anothing<br/>anothing<br/>anothing<br/>anothing<br/>anothing<br/>anothing<br/>anothing<br/>anothing<br/>anothing<br/>anothing<br/>anothing<br/>anothing<br/>anothing<br/>anothing<br/>anothing<br/>anothing<br/>anothing<br/>anothing<br/>anothing<br/>anothing<br/>anothing<br/>anothing<br/>anothing<br/>anothing<br/>anothing<br/>anothing<br/>anothing<br/>anothing<br/>anothing<br/>anothing<br/>anothing<br/>anothing<br/>anothing<br/>anothing<br/>anothing<br/>anothing<br/>anothing<br/>anothing<br/>anothing<br/>anothing<br/>anothing<br/>anothing<br/>anothing<br/>anothing<br/>anothing<br/>anothing<br/>anothing<br/>anothing<br/>anothing<br/>anothing<br/>anothing<br/>anothing<br/>anothing<br/>anoothing<br/>anoothing<br/>anothing<br/>anothing<br/>anothing<br/>anoothing<br/>anothing<br/>a</td><td>Characteries<br/>(2000)         Name and Address of Applicant.         Proposed for which<br/>and address of Applicant.         Proposed for which<br/>and address of Applicant.         Proposed for which<br/>and address of Applicant.           10         Controlling. Constant and Firewoord Supply Schemes, All Idatid         In the intervention of the intervention of the intervention.         Proposed for which formed<br/>and address of the intervention.         Proposed for which formed<br/>and address of the intervention.         Proposed for which formed<br/>address of the intervention.         Proposed for which formed<br/>address of the intervention.         Proposed for which formed<br/>address of the intervention.         Proposed for which for a<br/>difference intervention.         Proposed for which formed<br/>address of the intervention.         Proposed for address of the intervention.         Proposed for address<br/>address of the intervention.         Proposed for address of the interventinterventintervention.         Proposed for intervention.</td><td>Character<br/>(Anti-<br/>tot)         Name and Address of Application.         Proposed Area of Operation.         Purpose for which Lordy<br/>will house.           0         1         Controller, Coronati and Threewood Striply Statemas.         All Halind        </td><td>Characteries         Name and Address of Applicated.         Proposed Area of Operation.         Purpose for which Length           0         0         Characteries         Standard and a start and Address of Applicated.         Purpose for which Length           1         0         Characteries         Standard and Steppib Schemas.         All falind         Purpose for which Length           1         0          Description.         Manual Address of Applicated.         Purpose for which Length           1          Description.         Manual Viewood         Steppib Schemas.         Math Address of Applicated.         Purpose for which Length           1         Manual Viewood         Steppip Schemas.         Math Address of Applicated.         Propose for which Length         Propose for which Length           1         Manual Viewood         Steppip Schemas.         Math Address of Applicated.         Propose for which Length         Propose for which Length           1         Propose for which Length         Propose for which Length         Propose for which Length         Propose for which Length           1         Propose for which Length         Propose for which Length         Propose for which Length         Propose for which Length           1         Propose for which Length         Propose for which Length         Propose for which Le</td><td>Currentian         Name and Address of Applicated.         Proposed Area of Openation.         Purpose for which Lordy will be a service of Application.           10         1         Currents and Address of Applicated.         Proposed and the address of Application.         Purpose for which Lordy will be a service of the address of Application.         Purpose for which Lordy will be address of Application.         Purpose for which Lordy will be address of Application.         Purpose for which Lordy will be address of Application.         Purpose for which Lordy will be address of Application.         Purpose for which Lordy will be address of Application.         Purpose for which Lordy will be address of Application.         Purpose for which Lordy will be address of Application.         Purpose for which Lordy will be address of Application.         Purpose for which Lordy will be address of Application.         Purpose for which Lordy will be address of Application.         Purpose for which Lordy will be address of Application.         Purpose for which Lordy will be address of Application.         Purpose for which Lordy will be address of Application.         Purpose for which Lordy will be address of Application.         Purpose for
which Lordy will be address of Application.         Purpose for which Lordy will be address of Application.         Purpose for which Lordy will be address of Application.         Purpose for which Lordy will be address of Application.         Purpose for which Lordy will be address of Application.         Purpose for which Lordy will be address of Application.         Purpose for which Lordy will be address of Application.         Purpose for which Lordy will be ad</td><td>Currentiant         Name and Address of Application.         Proposed Advanced Condition         Purposed Level Advanced Condition         Purposed Lev</td><td>AutomaticationXum and Addraw of Application.Proposed Area of Operation.Purposed Servicial Lordy<math>0</math><math>0</math>Controlling Content and TaylorRegular Stepped ServicesStatistical Stepp</td><td>Matrix         Name and Address of Application.         Prepred Alors of Operation.         Prepred Intervel Matrix (1) and the operation.         Prepreveratintervel Matrix (1) and the</td><td>Matrix         Respond Advances         Expond Advances         Propriotion Advances         Propriotion Advances           0         Control advances         Signably of Control and Streeneds         Signably of Control and Streeneds         Signably of Control and Streeneds         Purpose for which Later will be control and streeneds         Purpose for which Later will be control and streeneds         Purpose for which Later will be control and streeneds         Purpose for which Later will be control and streeneds         Purpose for which Later will be control and streeneds         Purpose for which Later will be control and streeneds         Purpose for which Later will be control and streened advances         Purpose for which Later will be control and streened advances         Purpose for which Later will be control and streened advances         Purpose for which Later will be control and streened advances         Purpose for which Later will be control and streened advances         Purpose for which Later will be control and streened advances         Purpose for which Later will be control advances         Purpose for which Later which Later will be control advances         Purpose for which Later which Later will be control advance</td><td>Matrix         Manual Address of Application.         Propriet Aloue a Contraction.         Propriet Alone a Contraction Contraction a Contraction Contraction a Contractio</td><td>Matrix         Manual Altitude         Proposed for which Lordy           0         Controller         Controller         Controller         Controller         The properties of the propretint of the properties of the properties of the proper</td><td>Methods         Name and Athlenet         Pargonal Isother         Pargonal Isother         Pargonal Isother           0         Controlling         Controlling</td></t<></td></td<></td></td<> | Carrying<br>Conversion         Name and Address of Applicant.         Proposed Area of Operation.         Purpose for which Lorry<br>will benadd.           0.044.         Own         Controller, Coconut and Firewood Supply Schemes, All Islind          Proposed Area of Operation.         Purpose for which Lorry<br> | Garrying<br> | Generities<br>Construct         Name and Address of Applicant.         Proposed Area of Operation.         Purpose for which Lorry<br>will bounded.           7         7         Cartroller, Cocount and Brewood Supply Sohemes,<br>Simubbry, Cardona, Bundhapitiya         All Ialind          Purposed for which Lorry<br>will bounded.           7          Cartroller, Cocount and Brewood Supply Sohemes,<br>Simubbry, Cardona, Bundhapitiya         All Ialind          Proposed Area of Operation.           16          D. J. Prematilleleo, Mundging, Director, Mahajama         Writin Colombo and outstation dolvery             16          D. J. Prematilleleo, Mundging, Director, Mahajama         Writin Colombo and outstation dolvery              17          Prematilleleo, Mundging, Director, Solution to Kandy via Gingathena <td< td=""><td>Garaytis<br/>Description         Name and Address of Applicant.         Proposed Area of Operation.         Purpose for which Lorry<br/>will housed.           7         0         1.         Formutiality.         Proposed Area of Operation.         Purpose for which Lorry<br/>will housed.           7         0         1.         Formutiality.         Proposed Area of Operation.         Purpose for which Lorry<br/>will housed.           16         D.         J.         Formutiality.         Minimum for the constraint of the constraint of the constraint of the constraint of the constraint.         Proposed Area of Operation.         Proposed Area of Operation.           16         D.         J.         Formutiality.         Minimum for the constraint of the constraint.         Proposed Area of Operation.         Proposed Area of Operation.           16         D.         J.         Formutiality.         Minimum for the constraint of the constraint of the constraint of the constraint of the constraint.         Proposed Area of Operation.           18         Within Compose of Coyon.         Fab.         Minimum for the constraint of the constraint of the constraint of the constraint.         Proposed Area of Operation.         Proposed Area of Operation.           18         Within Composed area of Coyon.         Minimum for the constraint of the constraint of the constreactory.         Proposed Area of Cohous the constrain</td><td>Gampting<br/>Construction         Nume and Address of Applicant,         Propeed faves of Applicant,         Proped fav</td><td>Gravity<br/>Constraint         Name and Address of Applicant.         Proposed Area of Operation.         Purpose for which Lory<br/>will be used.           0.00.         0.00.         Controller, Cocontti and Riverool Supply Schemes. All faint         If and<br/>abbrevious Rambalprives.         Proposed Area of Operation.         Purpose for which Lory<br/>will be used.           0.0         0.0.         The manufallow.         Within Colombo and outstation delivery         If and<br/>abbrevious Rambalprives.         If and<br/>abbrevious Rambalprives.         If and<br/>abbrevious Rambalprives.         If and<br/>abbrevious Rambalprives.         If abbrevious Rambalprives.           11         0.         Riversapense of CoylonLot., 111-113, Nortis road.         Opombo and outstation delivery         If abbrevious Scheme S</td><td>Granying<br/>Devices         Name and Address of Applicant.         Propeed Area of Operation.         Purpose for which Lorry<br/>will be and<br/>abbrevice devices. Banchalpricise.         Proposed Area of Operation.         Purpose for which Lorry<br/>will be another<br/>and the properties. Cocontri and Firewood. Supply Schemes. All Laind         Proposed Area of Operation.         Purpose for which Lorry<br/>will be another<br/>and the properties. Cocontri and Firewood. Supply Schemes. All Laind         Proposed Area of Operation.         Purpose for which Lorry<br/>will be another<br/>and Table Waters, Oo. 130, Dawneon attews, Slaw         Operation.         Purpose for which Lorry<br/>and Table Waters, Oo. 130, Dawneon attews, Slaw         Operation of the another<br/>and Table Waters, Oo. 130, Dawneon attews, Slaw         On the maner         Purpose for which Lorry<br/>and Table Waters, Oo. 130, Dawneon attews, Slaw         On the maner         On the<br/>another<br/>and Table Waters, Oo. 130, Dawneon attews, Slaw         On the family with<br/>the another of the control and with the another<br/>and Table Waters, Oo. 130, Dawneon attews, Slaw         On the family with<br/>the another of the control and with the another<br/>and Table Waters, Oo. 130, Dawneon attews, Slaw         On the control and with the another<br/>and Table Waters, Oo and the another of the observed supply Schemes. All famad         It is an observed to the observed supply Schemes. All famad         It is an observed to the observed supply Schemes. All famad         It is an observed to the observed supply Schemes. All famad         It is an observed to the observed supply Schemes. All famad         It is an observed to the observed supply Schemes. All famad         It is an observed to the observed supply Schemes. All famad         It is an observed to th</td><td>Garayins<br/>Description         Name and Address of Applicact.         Proposed Area of Operation.         Purpose for which Lorry<br/>will be address of Applicact.           0         Runchler, Cocontri, and Firwrood Supply Schemes.         All Ialind             10         Runchler, Cocontri, and Firwrood Supply Schemes.         All Ialind             11         D. J., Threated Strateding, Bunchlenging         Mathema Single         Mathema Single            11         D. J., Threated Strateding, Bunchlenging         Schemes         All Ialind             11         D. J., Threated Strateding, Bunchlenging         Schemes         All Ialind              11         D. J., Threated Strateding, Bunchlenging         Schemes         All Ialind               11         D. J., Schemes         Schemes         Schemes         All Ialind                                 <t<
td=""><td>Charactive<br/>Controller,<br/>Controller,<br/>Controller,<br/>Controller,<br/>Controller,<br/>Controller,<br/>Controller,<br/>Controller,<br/>Controller,<br/>Controller,<br/>Controller,<br/>Controller,<br/>Controller,<br/>Controller,<br/>Controller,<br/>Controller,<br/>Controller,<br/>Controller,<br/>Controller,<br/>Controller,<br/>Controller,<br/>Controller,<br/>Controller,<br/>Controller,<br/>Controller,<br/>Controller,<br/>Controller,<br/>Controller,<br/>Controller,<br/>Controller,<br/>Controller,<br/>Controller,<br/>Controller,<br/>Controller,<br/>Controller,<br/>Controller,<br/>Controller,<br/>Controller,<br/>Controller,<br/>Controller,<br/>Controller,<br/>Controller,<br/>Controller,<br/>Controller,<br/>Controller,<br/>Controller,<br/>Controller,<br/>Controller,<br/>Controller,<br/>Controller,<br/>Controller,<br/>Controller,<br/>Controller,<br/>Controller,<br/>Controller,<br/>Controller,<br/>Controller,<br/>Controller,<br/>Controller,<br/>Controller,<br/>Controller,<br/>Controller,<br/>Controller,<br/>Controller,<br/>Controller,<br/>Controller,<br/>Controller,<br/>Controller,<br/>Controller,<br/>Controller,<br/>Controller,<br/>Controller,<br/>Controller,<br/>Controller,<br/>Controller,<br/>Controller,<br/>Controller,<br/>Controller,<br/>Controller,<br/>Controller,<br/>Controller,<br/>Controller,<br/>Controller,<br/>Controller,<br/>Controller,<br/>Controller,<br/>Controller,<br/>Controller,<br/>Controller,<br/>Controller,<br/>Controller,<br/>Controller,<br/>Controller,<br/>Controller,<br/>Controller,<br/>Controller,<br/>Controller,<br/>Controller,<br/>Controller,<br/>Controller,<br/>Controller,<br/>Controller,<br/>Controller,<br/>Controller,<br/>Controller,<br/>Controller,<br/>Controller,<br/>Controller,<br/>Controller,<br/>Controller,<br/>Controller,<br/>Controller,<br/>Controller,<br/>Controller,<br/>Controller,<br/>Controller,<br/>Controller,<br/>Controller,<br/>Controller,<br/>Controller,<br/>Controller,<br/>Controller,<br/>Controller,<br/>Controller,<br/>Controller,<br/>Controller,<br/>Controller,<br/>Controller,<br/>Controller,<br/>Controller,<br/>Controller,<br/>Controller,<br/>Controller,<br/>Controller,<br/>Controller,<br/>Controller,<br/>Controller,<br/>Controller,<br/>Controller,<br/>Controller,<br/>Controller,<br/>Controller,<br/>Controller,<br/>Controller,<br/>Controller,<br/>Controller,<br/>Controller,<br/>Controller,<br/>Controller,<br/>Controller,<br/>Controller,<br/>Controller,<br/>Controller,<br/>Controller,<br/>Controller,<br/>Controller,<br/>Controller,<br/>Controller,<br/>Controller,<br/>Controller,<br/>Controller,<br/>Controller,<br/>Controller,<br/>Controller,<br/>Controller,<br/>Controller,<br/>Controller,<br/>Controle</td><td><math display="block"> \begin{array}{c} \label{eq:post} \mbox{figures} \\ \mbox{functions} \\ func</math></td><td>Controlling.         Name and Address of Applicant.         Proposed Area of Operation.         Purposed for which Low and Address of Applicant.           7         0         Controlling. Concents and Freewood Supply Solutions. All failud         Purposed Area of Operation.         Purposed Area of Operation.           8         0         Controlling. Concents and Freewood Supply Solutions. All failud         Purposed Area of Operation.         Purposed Area of Operation.           10         10         Controlling. Concents and Freewood Supply Solutions.         Mithin Concents and Freewood.         Purposed Area of Operation.           11         20         Concents and Freewood.         Mithin Concents and Purposed Area of Operation.         Purposed Area of Operation.           11         10         Mithin Concents and Purposed Supply Solution.         Purposed Area of Operation.         Purposed Area of Operation.           11         11         Mithin Concents and Purposed Supply Solutions.         Purposed Area of Operation.         Purposed Area of Operation.           11         11         Mithin Concents and Purposed Supply Solutions.         Purposed Area of Operation.         Purposed Area of Operation.           11         11         Purposed Area of Proceed Supply Solutions.         Purposed Area of Operation.         Purposed Area of Operation.           12         11         Purposed Area of Operation and Purposed Ar</td><td>Output         Name and Additions of Applicati,         Proposed Area of Operation.         Purposed for which Learning and Additions of Applicati,         Purposed for which Learning and Additions of Application.         Purposed for which Learning and Additions of Application.         Purposed for which Learning and Additions of Application.         Purposed Addition.         Purposed for which Learning and Additions of Application.         Purposed Additionation.         Purposed Additionat</td><td>Guardial<br/>(anothing)         Rame and Additions of Applicati,<br/>and<br/>an and Additions of Applicati,<br/>and<br/>an and anothing<br/>and anothing<br/>anothing<br/>anothing<br/>anothing<br/>anothing<br/>anothing<br/>anothing<br/>anothing<br/>anothing<br/>anothing<br/>anothing<br/>anothing<br/>anothing<br/>anothing<br/>anothing<br/>anothing<br/>anothing<br/>anothing<br/>anothing<br/>anothing<br/>anothing<br/>anothing<br/>anothing<br/>anothing<br/>anothing<br/>anothing<br/>anothing<br/>anothing<br/>anothing<br/>anothing<br/>anothing<br/>anothing<br/>anothing<br/>anothing<br/>anothing<br/>anothing<br/>anothing<br/>anothing<br/>anothing<br/>anothing<br/>anothing<br/>anothing<br/>anothing<br/>anothing<br/>anothing<br/>anothing<br/>anothing<br/>anothing<br/>anothing<br/>anothing<br/>anothing<br/>anothing<br/>anothing<br/>anothing<br/>anothing<br/>anothing<br/>anothing<br/>anothing<br/>anothing<br/>anothing<br/>anothing<br/>anothing<br/>anothing<br/>anothing<br/>anothing<br/>anothing<br/>anothing<br/>anothing<br/>anothing<br/>anothing<br/>anothing<br/>anothing<br/>anothing<br/>anoothing<br/>anoothing<br/>anothing<br/>anothing<br/>anothing<br/>anoothing<br/>anothing<br/>a</td><td>Characteries<br/>(2000)         Name and Address of Applicant.         Proposed for which<br/>and address of Applicant.         Proposed for which<br/>and address of Applicant.         Proposed for which<br/>and address of Applicant.           10         Controlling. Constant and Firewoord Supply Schemes, All Idatid         In the intervention of the intervention of the intervention.         Proposed for which formed<br/>and address of the intervention.         Proposed for which formed<br/>and address of the intervention.         Proposed for which formed<br/>address of the intervention.         Proposed for which formed<br/>address of the intervention.         Proposed for which formed<br/>address of the intervention.         Proposed for which for a<br/>difference intervention.         Proposed for which formed<br/>address of the intervention.         Proposed for address of the intervention.         Proposed for address<br/>address of the intervention.         Proposed for address of the interventinterventintervention.         Proposed for intervention.</td><td>Character<br/>(Anti-<br/>tot)         Name and Address of Application.         Proposed Area of Operation.         Purpose for which Lordy<br/>will house.           0         1         Controller, Coronati and Threewood Striply Statemas.         All Halind        </td><td>Characteries         Name and Address of Applicated.         Proposed Area of Operation.         Purpose for which Length           0         0         Characteries         Standard and a start and Address of Applicated.         Purpose for which Length           1         0         Characteries         Standard and Steppib Schemas.         All falind         Purpose for which Length           1         0          Description.         Manual Address of Applicated.         Purpose for which Length           1          Description.         Manual Viewood         Steppib Schemas.         Math Address of Applicated.         Purpose for which Length           1         Manual Viewood         Steppip Schemas.         Math Address of Applicated.         Propose for which Length         Propose for which Length           1         Manual Viewood         Steppip Schemas.         Math Address of Applicated.         Propose for which Length         Propose for which Length           1         Propose for which Length         Propose for which Length         Propose for which Length         Propose for which Length           1         Propose for which Length         Propose for which Length         Propose for which Length         Propose for which Length           1         Propose for which Length         Propose for which Length         Propose for which Le</td><td>Currentian         Name and Address of Applicated.         Proposed Area of Openation.         Purpose for which Lordy will be a service of Application.           10         1         Currents and Address of Applicated.         Proposed and the address of Application.         Purpose for which Lordy will be a service of the address of Application.         Purpose for which Lordy will be address of Application.         Purpose for which Lordy will be address of Application.         Purpose for which Lordy will be address of Application.         Purpose for which Lordy will be address of Application.         Purpose for which Lordy will be address of Application.         Purpose for which Lordy will be address of Application.         Purpose for which Lordy will be address of Application.         Purpose for which Lordy will be address of Application.         Purpose for which Lordy will be address of Application.         Purpose for which Lordy will be address of Application.         Purpose for which Lordy will be address of Application.         Purpose for which Lordy will be address of Application.         Purpose for which Lordy will be address of Application.         Purpose for which Lordy will be address of Application.         Purpose for
which Lordy will be address of Application.         Purpose for which Lordy will be address of Application.         Purpose for which Lordy will be address of Application.         Purpose for which Lordy will be address of Application.         Purpose for which Lordy will be address of Application.         Purpose for which Lordy will be address of Application.         Purpose for which Lordy will be address of Application.         Purpose for which Lordy will be ad</td><td>Currentiant         Name and Address of Application.         Proposed Advanced Condition         Purposed Level Advanced Condition         Purposed Lev</td><td>AutomaticationXum and Addraw of Application.Proposed Area of Operation.Purposed Servicial Lordy<math>0</math><math>0</math>Controlling Content and TaylorRegular Stepped ServicesStatistical Stepp</td><td>Matrix         Name and Address of Application.         Prepred Alors of Operation.         Prepred Intervel Matrix (1) and the operation.         Prepreveratintervel Matrix (1) and the</td><td>Matrix         Respond Advances         Expond Advances         Propriotion Advances         Propriotion Advances           0         Control advances         Signably of Control and Streeneds         Signably of Control and Streeneds         Signably of Control and Streeneds         Purpose for which Later will be control and streeneds         Purpose for which Later will be control and streeneds         Purpose for which Later will be control and streeneds         Purpose for which Later will be control and streeneds         Purpose for which Later will be control and streeneds         Purpose for which Later will be control and streeneds         Purpose for which Later will be control and streened advances         Purpose for which Later will be control and streened advances         Purpose for which Later will be control and streened advances         Purpose for which Later will be control and streened advances         Purpose for which Later will be control and streened advances         Purpose for which Later will be control and streened advances         Purpose for which Later will be control advances         Purpose for which Later which Later will be control advances         Purpose for which Later which Later will be control advance</td><td>Matrix         Manual Address of Application.         Propriet Aloue a Contraction.         Propriet Alone a Contraction Contraction a Contraction Contraction a Contractio</td><td>Matrix         Manual Altitude         Proposed for which Lordy           0         Controller         Controller         Controller         Controller         The properties of the propretint of the properties of the properties of the proper</td><td>Methods         Name and Athlenet         Pargonal Isother         Pargonal Isother         Pargonal Isother           0         Controlling         Controlling</td></t<></td></td<> | Garaytis<br>Description         Name and Address of Applicant.         Proposed Area of Operation.         Purpose for which Lorry<br>will housed.           7         0         1.         Formutiality.         Proposed Area of Operation.         Purpose for which Lorry<br>will housed.           7         0         1.         Formutiality.         Proposed Area of Operation.         Purpose for which Lorry<br>will housed.           16         D.         J.         Formutiality.         Minimum for the constraint of the constraint of the constraint of the constraint of the constraint.         Proposed Area of Operation.         Proposed Area of Operation.           16         D.         J.         Formutiality.         Minimum for the constraint of the constraint.         Proposed Area of Operation.         Proposed Area of Operation.           16         D.         J.         Formutiality.         Minimum for the constraint of the constraint of the constraint of the constraint of the constraint.         Proposed Area of Operation.           18         Within Compose of Coyon.         Fab.         Minimum for the constraint of the constraint of the constraint of the constraint.         Proposed Area of Operation.         Proposed Area of Operation.           18         Within Composed area of Coyon.         Minimum for the constraint of the constraint of the constreactory.         Proposed Area of Cohous the constrain | Gampting<br>Construction         Nume and Address of Applicant,         Propeed faves of Applicant,         Proped fav | Gravity<br>Constraint         Name and Address of Applicant.         Proposed Area of Operation.         Purpose for which Lory<br>will be used.           0.00.         0.00.         Controller, Cocontti and Riverool Supply Schemes. All faint         If and<br>abbrevious Rambalprives.         Proposed Area of Operation.         Purpose for which Lory<br>will be used.           0.0         0.0.         The manufallow.         Within Colombo and outstation delivery         If and<br>abbrevious Rambalprives.         If and<br>abbrevious Rambalprives.         If and<br>abbrevious Rambalprives.         If and<br>abbrevious Rambalprives.         If abbrevious Rambalprives.           11         0.         Riversapense of CoylonLot., 111-113, Nortis road.         Opombo and outstation delivery         If abbrevious Scheme S | Granying<br>Devices         Name and Address of Applicant.         Propeed Area of Operation.         Purpose for which Lorry<br>will be and<br>abbrevice devices. Banchalpricise.         Proposed Area of Operation.         Purpose for which Lorry<br>will be another<br>and the properties. Cocontri and Firewood. Supply Schemes. All Laind         Proposed Area of Operation.         Purpose for which Lorry<br>will be another<br>and the properties. Cocontri and Firewood. Supply Schemes. All Laind         Proposed Area of Operation.         Purpose for which Lorry<br>will be another<br>and Table Waters, Oo. 130, Dawneon attews, Slaw         Operation.         Purpose for which Lorry<br>and Table Waters, Oo. 130, Dawneon attews, Slaw         Operation of the another<br>and Table Waters, Oo. 130, Dawneon attews, Slaw         On the maner         Purpose for which Lorry<br>and Table Waters, Oo. 130, Dawneon attews, Slaw         On the maner         On the<br>another<br>and Table Waters, Oo. 130, Dawneon attews, Slaw         On the family with<br>the another of the control and with the another<br>and Table Waters, Oo. 130, Dawneon attews, Slaw         On the family with<br>the another of the control and with the another<br>and Table Waters, Oo. 130, Dawneon attews, Slaw         On the control and with the another<br>and Table Waters, Oo and the another of the observed supply Schemes. All famad         It is an observed to the observed supply Schemes. All famad         It is an observed to the observed supply Schemes. All famad         It is an observed to the observed supply Schemes. All famad         It is an observed to the observed supply Schemes. All famad         It is an observed to the observed supply Schemes. All famad         It is an observed to the observed supply Schemes. All famad         It is an observed to th | Garayins<br>Description         Name and Address of Applicact.         Proposed Area of Operation.         Purpose for which Lorry<br>will be address of Applicact.           0         Runchler, Cocontri, and Firwrood Supply Schemes.         All Ialind             10         Runchler, Cocontri, and Firwrood Supply Schemes.         All Ialind             11         D. J., Threated Strateding, Bunchlenging         Mathema Single         Mathema Single            11         D. J., Threated Strateding, Bunchlenging         Schemes         All Ialind             11         D. J., Threated Strateding, Bunchlenging         Schemes         All Ialind              11         D. J., Threated Strateding, Bunchlenging         Schemes         All Ialind               11         D. J., Schemes         Schemes         Schemes         All Ialind <t<
td=""><td>Charactive<br/>Controller,<br/>Controller,<br/>Controller,<br/>Controller,<br/>Controller,<br/>Controller,<br/>Controller,<br/>Controller,<br/>Controller,<br/>Controller,<br/>Controller,<br/>Controller,<br/>Controller,<br/>Controller,<br/>Controller,<br/>Controller,<br/>Controller,<br/>Controller,<br/>Controller,<br/>Controller,<br/>Controller,<br/>Controller,<br/>Controller,<br/>Controller,<br/>Controller,<br/>Controller,<br/>Controller,<br/>Controller,<br/>Controller,<br/>Controller,<br/>Controller,<br/>Controller,<br/>Controller,<br/>Controller,<br/>Controller,<br/>Controller,<br/>Controller,<br/>Controller,<br/>Controller,<br/>Controller,<br/>Controller,<br/>Controller,<br/>Controller,<br/>Controller,<br/>Controller,<br/>Controller,<br/>Controller,<br/>Controller,<br/>Controller,<br/>Controller,<br/>Controller,<br/>Controller,<br/>Controller,<br/>Controller,<br/>Controller,<br/>Controller,<br/>Controller,<br/>Controller,<br/>Controller,<br/>Controller,<br/>Controller,<br/>Controller,<br/>Controller,<br/>Controller,<br/>Controller,<br/>Controller,<br/>Controller,<br/>Controller,<br/>Controller,<br/>Controller,<br/>Controller,<br/>Controller,<br/>Controller,<br/>Controller,<br/>Controller,<br/>Controller,<br/>Controller,<br/>Controller,<br/>Controller,<br/>Controller,<br/>Controller,<br/>Controller,<br/>Controller,<br/>Controller,<br/>Controller,<br/>Controller,<br/>Controller,<br/>Controller,<br/>Controller,<br/>Controller,<br/>Controller,<br/>Controller,<br/>Controller,<br/>Controller,<br/>Controller,<br/>Controller,<br/>Controller,<br/>Controller,<br/>Controller,<br/>Controller,<br/>Controller,<br/>Controller,<br/>Controller,<br/>Controller,<br/>Controller,<br/>Controller,<br/>Controller,<br/>Controller,<br/>Controller,<br/>Controller,<br/>Controller,<br/>Controller,<br/>Controller,<br/>Controller,<br/>Controller,<br/>Controller,<br/>Controller,<br/>Controller,<br/>Controller,<br/>Controller,<br/>Controller,<br/>Controller,<br/>Controller,<br/>Controller,<br/>Controller,<br/>Controller,<br/>Controller,<br/>Controller,<br/>Controller,<br/>Controller,<br/>Controller,<br/>Controller,<br/>Controller,<br/>Controller,<br/>Controller,<br/>Controller,<br/>Controller,<br/>Controller,<br/>Controller,<br/>Controller,<br/>Controller,<br/>Controller,<br/>Controller,<br/>Controller,<br/>Controller,<br/>Controller,<br/>Controller,<br/>Controller,<br/>Controller,<br/>Controller,<br/>Controller,<br/>Controller,<br/>Controller,<br/>Controller,<br/>Controller,<br/>Controller,<br/>Controller,<br/>Controller,<br/>Controller,<br/>Controller,<br/>Controller,<br/>Controller,<br/>Controller,<br/>Controller,<br/>Controller,<br/>Controller,<br/>Controller,<br/>Controle</td><td><math display="block"> \begin{array}{c} \label{eq:post} \mbox{figures} \\ \mbox{functions} \\ func</math></td><td>Controlling.         Name and Address of Applicant.         Proposed Area of Operation.         Purposed for which Low and Address of Applicant.           7         0         Controlling. Concents and Freewood Supply Solutions. All failud         Purposed Area of Operation.         Purposed Area of Operation.           8         0         Controlling. Concents and Freewood Supply Solutions. All failud         Purposed Area of Operation.         Purposed Area of Operation.           10         10         Controlling. Concents and Freewood Supply Solutions.         Mithin Concents and Freewood.         Purposed Area of Operation.           11         20         Concents and Freewood.         Mithin Concents and Purposed Area of Operation.         Purposed Area of Operation.           11         10         Mithin Concents and Purposed Supply Solution.         Purposed Area of Operation.         Purposed Area of Operation.           11         11         Mithin Concents and Purposed Supply Solutions.         Purposed Area of Operation.         Purposed Area of Operation.           11         11         Mithin Concents and Purposed Supply Solutions.         Purposed Area of Operation.         Purposed Area of Operation.           11         11         Purposed Area of Proceed Supply Solutions.         Purposed Area of Operation.         Purposed Area of Operation.           12         11         Purposed Area of Operation and Purposed Ar</td><td>Output         Name and Additions of Applicati,         Proposed Area of Operation.         Purposed for which Learning and Additions of Applicati,         Purposed for which Learning and Additions of Application.         Purposed for which Learning and Additions of Application.         Purposed for which Learning and Additions of Application.         Purposed Addition.         Purposed for which Learning and Additions of Application.         Purposed Additionation.         Purposed Additionat</td><td>Guardial<br/>(anothing)         Rame and Additions of Applicati,<br/>and<br/>an and Additions of Applicati,<br/>and<br/>an and anothing<br/>and anothing<br/>anothing<br/>anothing<br/>anothing<br/>anothing<br/>anothing<br/>anothing<br/>anothing<br/>anothing<br/>anothing<br/>anothing<br/>anothing<br/>anothing<br/>anothing<br/>anothing<br/>anothing<br/>anothing<br/>anothing<br/>anothing<br/>anothing<br/>anothing<br/>anothing<br/>anothing<br/>anothing<br/>anothing<br/>anothing<br/>anothing<br/>anothing<br/>anothing<br/>anothing<br/>anothing<br/>anothing<br/>anothing<br/>anothing<br/>anothing<br/>anothing<br/>anothing<br/>anothing<br/>anothing<br/>anothing<br/>anothing<br/>anothing<br/>anothing<br/>anothing<br/>anothing<br/>anothing<br/>anothing<br/>anothing<br/>anothing<br/>anothing<br/>anothing<br/>anothing<br/>anothing<br/>anothing<br/>anothing<br/>anothing<br/>anothing<br/>anothing<br/>anothing<br/>anothing<br/>anothing<br/>anothing<br/>anothing<br/>anothing<br/>anothing<br/>anothing<br/>anothing<br/>anothing<br/>anothing<br/>anothing<br/>anothing<br/>anothing<br/>anothing<br/>anoothing<br/>anoothing<br/>anothing<br/>anothing<br/>anothing<br/>anoothing<br/>anothing<br/>a</td><td>Characteries<br/>(2000)         Name and Address of Applicant.         Proposed for which<br/>and address of Applicant.         Proposed for which<br/>and address of Applicant.         Proposed for which<br/>and address of Applicant.           10         Controlling. Constant and Firewoord Supply Schemes, All Idatid         In the intervention of the intervention of the intervention.         Proposed for which formed<br/>and address of the intervention.         Proposed for which formed<br/>and address of the intervention.         Proposed for which formed<br/>address of the intervention.         Proposed for which formed<br/>address of the intervention.         Proposed for which formed<br/>address of the intervention.         Proposed for which for a<br/>difference intervention.         Proposed for which formed<br/>address of the intervention.         Proposed for address of the intervention.         Proposed for address<br/>address of the intervention.         Proposed for address of the interventinterventintervention.         Proposed for intervention.</td><td>Character<br/>(Anti-<br/>tot)         Name and Address of Application.         Proposed Area of Operation.         Purpose for which Lordy<br/>will house.           0         1         Controller, Coronati and Threewood Striply Statemas.         All Halind        </td><td>Characteries         Name and Address of Applicated.         Proposed Area of Operation.         Purpose for which Length           0         0         Characteries         Standard and a start and Address of Applicated.         Purpose for which Length           1         0         Characteries         Standard and Steppib Schemas.         All falind         Purpose for which Length           1         0          Description.         Manual Address of Applicated.         Purpose for which Length           1          Description.         Manual Viewood         Steppib Schemas.         Math Address of Applicated.         Purpose for which Length           1         Manual Viewood         Steppip Schemas.         Math Address of Applicated.         Propose for which Length         Propose for which Length           1         Manual Viewood         Steppip Schemas.         Math Address of Applicated.         Propose for which Length         Propose for which Length           1         Propose for which Length         Propose for which Length         Propose for which Length         Propose for which Length           1         Propose for which Length         Propose for which Length         Propose for which Length         Propose for which Length           1         Propose for which Length         Propose for which Length         Propose for which Le</td><td>Currentian         Name and Address of Applicated.         Proposed Area of Openation.         Purpose for which Lordy will be a service of Application.           10         1         Currents and Address of Applicated.         Proposed and the address of Application.         Purpose for which Lordy will be a service of the address of Application.         Purpose for which Lordy will be address of Application.         Purpose for which Lordy will be address of Application.         Purpose for which Lordy will be address of Application.         Purpose for which Lordy will be address of Application.         Purpose for which Lordy will be address of Application.         Purpose for which Lordy will be address of Application.         Purpose for which Lordy will be address of Application.         Purpose for which Lordy will be address of Application.         Purpose for which Lordy will be address of Application.         Purpose for which Lordy will be address of Application.         Purpose for which Lordy will be address of Application.         Purpose for which Lordy will be address of Application.         Purpose for which Lordy will be address of Application.         Purpose for which Lordy will be address of Application.         Purpose for
which Lordy will be address of Application.         Purpose for which Lordy will be address of Application.         Purpose for which Lordy will be address of Application.         Purpose for which Lordy will be address of Application.         Purpose for which Lordy will be address of Application.         Purpose for which Lordy will be address of Application.         Purpose for which Lordy will be address of Application.         Purpose for which Lordy will be ad</td><td>Currentiant         Name and Address of Application.         Proposed Advanced Condition         Purposed Level Advanced Condition         Purposed Lev</td><td>AutomaticationXum and Addraw of Application.Proposed Area of Operation.Purposed Servicial Lordy<math>0</math><math>0</math>Controlling Content and TaylorRegular Stepped ServicesStatistical Stepp</td><td>Matrix         Name and Address of Application.         Prepred Alors of Operation.         Prepred Intervel Matrix (1) and the operation.         Prepreveratintervel Matrix (1) and the</td><td>Matrix         Respond Advances         Expond Advances         Propriotion Advances         Propriotion Advances           0         Control advances         Signably of Control and Streeneds         Signably of Control and Streeneds         Signably of Control and Streeneds         Purpose for which Later will be control and streeneds         Purpose for which Later will be control and streeneds         Purpose for which Later will be control and streeneds         Purpose for which Later will be control and streeneds         Purpose for which Later will be control and streeneds         Purpose for which Later will be control and streeneds         Purpose for which Later will be control and streened advances         Purpose for which Later will be control and streened advances         Purpose for which Later will be control and streened advances         Purpose for which Later will be control and streened advances         Purpose for which Later will be control and streened advances         Purpose for which Later will be control and streened advances         Purpose for which Later will be control advances         Purpose for which Later which Later will be control advances         Purpose for which Later which Later will be control advance</td><td>Matrix         Manual Address of Application.         Propriet Aloue a Contraction.         Propriet Alone a Contraction Contraction a Contraction Contraction a Contractio</td><td>Matrix         Manual Altitude         Proposed for which Lordy           0         Controller         Controller         Controller         Controller         The properties of the propretint of the properties of the properties of the proper</td><td>Methods         Name and Athlenet         Pargonal Isother         Pargonal Isother         Pargonal Isother           0         Controlling         Controlling</td></t<> | Charactive<br>Controller,<br>Controller,<br>Controller,<br>Controller,<br>Controller,<br>Controller,<br>Controller,<br>Controller,<br>Controller,<br>Controller,<br>Controller,<br>Controller,<br>Controller,<br>Controller,<br>Controller,<br>Controller,<br>Controller,<br>Controller,<br>Controller,<br>Controller,<br>Controller,<br>Controller,<br>Controller,<br>Controller,<br>Controller,<br>Controller,<br>Controller,<br>Controller,<br>Controller,<br>Controller,<br>Controller,<br>Controller,<br>Controller,<br>Controller,<br>Controller,<br>Controller,<br>Controller,<br>Controller,<br>Controller,<br>Controller,<br>Controller,<br>Controller,<br>Controller,<br>Controller,<br>Controller,<br>Controller,<br>Controller,<br>Controller,<br>Controller,<br>Controller,<br>Controller,<br>Controller,<br>Controller,<br>Controller,<br>Controller,<br>Controller,<br>Controller,<br>Controller,<br>Controller,<br>Controller,<br>Controller,<br>Controller,<br>Controller,<br>Controller,<br>Controller,<br>Controller,<br>Controller,<br>Controller,<br>Controller,<br>Controller,<br>Controller,<br>Controller,<br>Controller,<br>Controller,<br>Controller,<br>Controller,<br>Controller,<br>Controller,<br>Controller,<br>Controller,<br>Controller,<br>Controller,<br>Controller,<br>Controller,<br>Controller,<br>Controller,<br>Controller,<br>Controller,<br>Controller,<br>Controller,<br>Controller,<br>Controller,<br>Controller,<br>Controller,<br>Controller,<br>Controller,<br>Controller,<br>Controller,<br>Controller,<br>Controller,<br>Controller,<br>Controller,<br>Controller,<br>Controller,<br>Controller,<br>Controller,<br>Controller,<br>Controller,<br>Controller,<br>Controller,<br>Controller,<br>Controller,<br>Controller,<br>Controller,<br>Controller,<br>Controller,<br>Controller,<br>Controller,<br>Controller,<br>Controller,<br>Controller,<br>Controller,<br>Controller,<br>Controller,<br>Controller,<br>Controller,<br>Controller,<br>Controller,<br>Controller,<br>Controller,<br>Controller,<br>Controller,<br>Controller,<br>Controller,<br>Controller,<br>Controller,<br>Controller,<br>Controller,<br>Controller,<br>Controller,<br>Controller,<br>Controller,<br>Controller,<br>Controller,<br>Controller,<br>Controller,<br>Controller,<br>Controller,<br>Controller,<br>Controller,<br>Controller,<br>Controller,<br>Controller,<br>Controller,<br>Controller,<br>Controller,<br>Controller,<br>Controller,<br>Controller,<br>Controller,<br>Controller,<br>Controller,<br>Controller,<br>Controller,<br>Controller,<br>Controller,<br>Controller,<br>Controle | $ \begin{array}{c} \label{eq:post} \mbox{figures} \\ \mbox{functions} \\ func$ | Controlling.         Name and Address of Applicant.         Proposed Area of Operation.         Purposed for which Low and Address of Applicant.           7         0         Controlling. Concents and Freewood Supply Solutions. All failud         Purposed Area of Operation.         Purposed Area of Operation.           8         0         Controlling. Concents and Freewood Supply Solutions. All failud         Purposed Area of Operation.         Purposed Area of Operation.           10         10         Controlling. Concents and Freewood Supply Solutions.         Mithin Concents and Freewood.         Purposed Area of Operation.           11         20         Concents and Freewood.         Mithin Concents and Purposed Area of Operation.         Purposed Area of Operation.           11         10         Mithin Concents and Purposed Supply Solution.         Purposed Area of Operation.         Purposed Area of Operation.           11         11         Mithin Concents and Purposed Supply Solutions.         Purposed Area of Operation.         Purposed Area of Operation.           11         11         Mithin Concents and Purposed Supply Solutions.         Purposed Area of Operation.         Purposed Area of Operation.           11         11         Purposed Area of Proceed Supply Solutions.         Purposed Area of Operation.         Purposed Area of Operation.           12         11         Purposed Area of Operation and Purposed Ar | Output         Name and Additions of Applicati,         Proposed Area of Operation.         Purposed for which Learning and Additions of Applicati,         Purposed for which Learning and Additions of Application.         Purposed for which Learning and Additions of Application.         Purposed for which Learning and Additions of Application.         Purposed Addition.         Purposed for which Learning and Additions of Application.         Purposed Additionation.         Purposed Additionat | Guardial<br>(anothing)         Rame and Additions of Applicati,<br>and<br>an and Additions of Applicati,<br>and<br>an and anothing<br>and anothing<br>anothing<br>anothing<br>anothing<br>anothing<br>anothing<br>anothing<br>anothing<br>anothing<br>anothing<br>anothing<br>anothing<br>anothing<br>anothing<br>anothing<br>anothing<br>anothing<br>anothing<br>anothing<br>anothing<br>anothing<br>anothing<br>anothing<br>anothing<br>anothing<br>anothing<br>anothing<br>anothing<br>anothing<br>anothing<br>anothing<br>anothing<br>anothing<br>anothing<br>anothing<br>anothing<br>anothing<br>anothing<br>anothing<br>anothing<br>anothing<br>anothing<br>anothing<br>anothing<br>anothing<br>anothing<br>anothing<br>anothing<br>anothing<br>anothing<br>anothing<br>anothing<br>anothing<br>anothing<br>anothing<br>anothing<br>anothing<br>anothing<br>anothing<br>anothing<br>anothing<br>anothing<br>anothing<br>anothing<br>anothing<br>anothing<br>anothing<br>anothing<br>anothing<br>anothing<br>anothing<br>anothing<br>anothing<br>anoothing<br>anoothing<br>anothing<br>anothing<br>anothing<br>anoothing<br>anothing<br>a | Characteries<br>(2000)         Name and Address of Applicant.         Proposed for which<br>and address of Applicant.         Proposed for which<br>and address of Applicant.         Proposed for which<br>and address of Applicant.           10         Controlling. Constant and Firewoord Supply Schemes, All Idatid         In the intervention of the intervention of the intervention.         Proposed for which formed<br>and address of the intervention.         Proposed for which formed<br>and address of the intervention.         Proposed for which formed<br>address of the intervention.         Proposed for which formed<br>address of the intervention.         Proposed for which formed<br>address of the intervention.         Proposed for which for a<br>difference intervention.         Proposed for which formed<br>address of the intervention.         Proposed for address of the intervention.         Proposed for address<br>address of the intervention.         Proposed for address of the interventinterventintervention.         Proposed for intervention. | Character<br>(Anti-<br>tot)         Name and Address of Application.         Proposed Area of Operation.         Purpose for which Lordy<br>will house.           0         1         Controller, Coronati and Threewood Striply Statemas.         All Halind | Characteries         Name and Address of Applicated.         Proposed Area of Operation.    
    Purpose for which Length           0         0         Characteries         Standard and a start and Address of Applicated.         Purpose for which Length           1         0         Characteries         Standard and Steppib Schemas.         All falind         Purpose for which Length           1         0          Description.         Manual Address of Applicated.         Purpose for which Length           1          Description.         Manual Viewood         Steppib Schemas.         Math Address of Applicated.         Purpose for which Length           1         Manual Viewood         Steppip Schemas.         Math Address of Applicated.         Propose for which Length         Propose for which Length           1         Manual Viewood         Steppip Schemas.         Math Address of Applicated.         Propose for which Length         Propose for which Length           1         Propose for which Length         Propose for which Length         Propose for which Length         Propose for which Length           1         Propose for which Length         Propose for which Length         Propose for which Length         Propose for which Length           1         Propose for which Length         Propose for which Length         Propose for which Le | Currentian         Name and Address of Applicated.         Proposed Area of Openation.         Purpose for which Lordy will be a service of Application.           10         1         Currents and Address of Applicated.         Proposed and the address of Application.         Purpose for which Lordy will be a service of the address of Application.         Purpose for which Lordy will be ad | Currentiant         Name and Address of Application.         Proposed Advanced Condition         Purposed Level Advanced Condition         Purposed Lev | AutomaticationXum and Addraw of Application.Proposed Area of Operation.Purposed Servicial Lordy $0$ $0$ Controlling Content and TaylorRegular Stepped ServicesStatistical Stepp | Matrix         Name and Address of Application.         Prepred Alors of Operation.         Prepred Intervel Matrix (1) and the operation.         Prepreveratintervel Matrix (1) and the | Matrix         Respond Advances         Expond Advances         Propriotion Advances         Propriotion Advances           0         Control advances         Signably of Control and Streeneds         Signably of Control and Streeneds         Signably of Control and Streeneds         Purpose for which Later will be control and streeneds         Purpose for which Later will be control and streeneds         Purpose for which Later will be control and streeneds         Purpose for which Later will be control and streeneds         Purpose for which Later will be control and streeneds         Purpose for which Later will be control and streeneds         Purpose for which Later will be control and streened advances         Purpose for which Later will be control and streened advances         Purpose for which Later will be control and streened advances         Purpose for which Later will be control and streened advances         Purpose for which Later will be control and streened advances         Purpose for which Later will be control and streened advances         Purpose for which Later will be control advances         Purpose for which Later which Later will be control advances         Purpose for which Later which Later will be control advance | Matrix         Manual Address of Application.         Propriet Aloue a Contraction.         Propriet Alone a Contraction Contraction a Contraction Contraction a Contractio | Matrix         Manual Altitude         Proposed for which Lordy           0         Controller         Controller         Controller         Controller         The properties of the propretint of the properties of the properties of the proper | Methods         Name and Athlenet         Pargonal Isother         Pargonal Isother         Pargonal Isother           0         Controlling         Controlling |

		_			P4	AR	T	I	. 1	(G	EN	E.	RA	L)		C	EY		)N		GC	)VE	R	NM	EN	т —	GA		<b>FT</b> .	<u>115</u>		WLA:	RU	<u>н</u>	29	, 1	94	n 		<i>–</i>		543
'ANTIGAT	1	:	!	:	:		:	!		:			!	!			!	In place of IC 252	ı	:	•	In place of F 1522	:	I :	۱ :	!	!	Area now allowed Colombo	District	In place of F 1722		I I : :	1		•	•	:		: : :	Alteration application	:	11
												`																														
will be used.	1	ł	1	{	[	ł	ł	ſ	-	:		:	do	do			Private and hire	Private and hire		do	:	1	;	:		:	:	:		1		:	:	::		:	:		:	I	:.	Private and hire
4									i	elle		<b>Private</b>	0 -	0			Private	rivate		Drivata	DATE ATT	Driveta		Hure		Private	Private	-			Privata		Hire	Private	For hire	Hure	Private		PTIVAU0	- - (	Private	Private Private
	:	:	:	:	:	:	:	:	:	:	•	:	:,	ala,	ya,		:				:	. 5			:	:		::		:			,	::			:	,	::		:	
:	:	:	:	:	•	:	:	:	:	:		•		Colombo District, Kandy District, Puttalam, Dambulla, Moneragala, Transported Folomony Dolemon, Polomoda Polomona	Mullarttivu. Pallai, Point Pedro, Hambantota, Potuvil, Kalpitiya,	:	,	Province of Saharacamuwa and route Ratnapura to Colombo wid low		 ho	0.011	Nuwara Eliya and Kandy Districts and routé Kandy to Colombo		ombo to Nuwara Eliya wa Peradeniya-Kandy and Nuwara Eliya hatrict	o Trincomalee	:	bo			Kandy-Colombo	Control Descripton Month-Central Province and coults to Trincomales	s, Kandy District		; :		Colombo and Ratnapura District and route Colombo to Kandy wa		F	iwa Provinces to and Galle	:	:	vince of Uva and Bandarawela to Tissamaharamaya i.a. District, Jaffna to Kandy, Badulla, Bandarawela and Kandy
	:		:	:	:	:			•	:	, , ;	to Colombo	۲ : : :	strict, Futtalam, L	Pedro, Hambantot		:	and route Ratnanu	4	vince of Sabaragamuwa	Ayagaina w vouu	Estricts and routh	Kirklees-Welimada-Badulla to Bandarawela	ıa Peradeniya-Kaı	All Island but N. P., N.W. P. also Dambulla to Trincomalee	District	gala and to Colom	NUWARA FURY DISTRICT AND FOUCE NUWARA FURY TO WEILINGUA Colombo and Ratnapura Districts (alteration)		Nuwara Eliya and Kandy Districts and route Kandy-Colombo	tral Province and	Venual rovmes, notar-venual rover and rover of District W. P., Sabaragamuwa and Southern Provinces, Kandy District		::		istrict and route (	celatify and colorido to muuruwa and back ombo District		All areas except Central, Uva and Sataragamuwa Frovinces Jaffina District, Jaffina to Kurunezala, Colombo and Galle	a District only	:	Priovince of Uva and Bandarawela to Tissamaharamaya Jaffas District, Jaffna to Kandy, Badulla, Bandarawela
	:	:	:	:		:	:	:	:	strict .		itara District and route to Colombo	، !	istrict, Kandy Dis	vu. Pallai, Point	na, Katunayake'	Province of Sabaragamuwa	i Saharagamuwa a	, ק	Province of Sabaragamuwa	o resumptions and	tya and Kandy D	-Welimada-Badul	o Nuwara Eliya v	but N. P., N.W.	talle and Colombo	Group to Kurune	iya District and r nd Ratnapura Dis	•	iya and Kandy D	Morth-Can	aragamuwa and S	Numene Plize District only	Province	strict only	nd Ratnapura Di	a and colombo w District		trict. Jaffna to K	District, Ratnapur	:	of Uva and Banda trict, Jaffna to K
	All Island	Чo.	do.	do.	do.	, do.	до.	do.	do.	Colombo District	-	Kalutara D	do.	Colombo D	Mullartin	$\operatorname{Ratmala}$	Province of	Province of	level road	Province of	Ayagama u	Nuwara El	Kirklees	Colombo to District	All Island	Colombo-G	Pitakande	Colombo ai		Nuwara El	Ontrol Day	W. P., Sab	Nurse of	Northern ]	Kandy District only	Colombo a	Colombo District		All areas es Jaffna Dist	Colombo L	All Ceylon	Province o Jaffaa Dis
•	Schemes,	:	:	:	:	:	.:	:				:	:	:	• •		ettiar,	. :	; ;		ошсе,	na	6.72 M	;	:	goda.	;	ourth		80		lutara		::: 20	:	:.	Baillie		: 3	adana	Ltd.,	ippeve
A when a sum to be as the provided and	Supply	:	:	:	:		. 6	:	:	M. Simon Perera, K 40, Gothotuwa, Mullawatta, Angoda		Wadduwa	:	north <sup>i</sup>	•		A. Annamalay Chettiar,	•	1.		J. Baltour, Mahahena estate, Ayagama Sub-Fost once, T	H. L. Dionis Appuhamy, Egodakanda, Nildandahinna E. L. Dionis Appuhamy, Egodakanda, Nildandahinna	TAT SPANAS TAN	ıwara Eliya	:	de Silva, Ratna Motor Service, 28, Welagoda,	Mawatagama	G. G. Jayawardene, Meena Ella estate, Hakgala G. N. Perera, Partner, Perera and Munasinghe, 7, Fourth	0	L. Dionis Appuhamy, Egodakanda, Nildandahima	to Wabahatta	F. John Pereira, Moragouoyaye estate, wanakuue N. S. Mohamed Ali & Sons, 30, Main street, Kalutara	-	N. T. Sivagnanam, Kandapota	0.3.	Setahetta	m. Associated Tobacco Co. of Ceylon, Ltd., 16, Baillie	. 1	ad, Borella Karaveddi	M. Kathirgamoo, Laranavai Jourt, Laranavai Maradana	Mendus Surpered Silva, Produce Corporation, Ltd., Dharmadasa de Silva, Produce Corporation, Ltd.,	.: Bandarawew Dotawatege Aniyaratna, Bandarawela 2. S.::Sinoi Valipuram, Karanavai North, Karaveddi
5	Firewood									otuwa,		festiya,		's road			ŵ	•		×	, Ayag	odakano	non constant	otel, Nu	•.	tor Ser	Group,	lla esta a and M		odakanc		1996 esta 1, 30, N	4	aus Pulolv V	attegan	mana, (	. of Cey		catta ro South	nner's r	Produc	ndaraw Karana
	and F	:	:	:	:	:	:	:	:	0, Goth		Ltd., M	:	Skinner			ger, Y.	tnapur		:	l estate	my, Eg	S JODR	rand H	a Eliya	tna Mo	kande	leena E. Perer	po	my, Eg		& Son	-	anoapo	vela, W	ny, Mir	cco Co	po	22, Ka	26. Skii	Silva,	tna, Ba
	Coconut and v Gardens, Bai	5								ra, K 4		illeries,		a, 121,			Rajah, Manager, Y.	ceet, Ka		-	ahanena	Appuha		šilva, G	Nuwa,	va, Ra da	ins, Pits	dene, A Partnei	, Colom	Appuha	;	ra, Mor ed Ali	F	nam, b	Maday	ppuhar	d Tobs	, Colon	de Mel,	100, IA4 inala, 3	asa de	Ariyara Ariyara
i -	Controller, Coconut and Firewood Shmihhery Gardens, Barnbalamitya	dó.	do.	do.	do.	do.	do.	do.	do	M. Simon Pere		Sri Lanka Distilleries, Ltd., Mestiya, Wadduwa	do.	S. Deerasooriya, 121, Skinner's road north			K. K. Rajah, Manager, Y.	42, Main str		· do.	J. Baltour, M.	H. L. Dionis	5. K. 5. M. 4 Flive	S. H. Jan de Silva, Grand Hotel, Nuwara Eliya	Boof	H. S. de Silva, Ambalanooda	C. A. R. Perkins, Pitakande Group, Mawatagama	C. G. Jayawa G. N. Perera.	Cross street, Colombo	H. L. Dionis A	1	F. John Perei N. S. Mohar	South	N. T. Sivagnanam, Kandapota	Murugappad S I. Jawahir	P. K. Peiris A	m. Associate	The Association Colombo	W. Sylvester	M. Kathirgan	M. Dharmad	Totawattage Ariyaratna, Bandarawela Totawattage Ariyaratna, Bandarawela Totawattage Ariyaratna, Karanavai
Cwt.	-	70	. 10	01	01	70	02	70	30	40		50	50	60			. 15	60	:	. 40	. 20/30	. 30		. 10	9	20	09	10	:	50		40 60			60 80	201		:. ∞	10-15	40	;; 9	40
	89	74	2975	2892	2893	2866	2865	2813	3230	ň	tion	:		:			:		:	:	:	:	•						2818	£.	tion			;•	:	3162	r tion.	:			4912 ader	tion
No.	CE 2868		CE 29					CE 28		. Hi	construction	Do.	Å	Do.			Do.	ç		Do.	Ď.	Ď.	ϰ.	Do.	Ę	ÅÅ	۰ ۲	. – .	Z 28	$\mathbf{Under}$	construction	ÅÅ	à	Do,	-	D 31	Under construction	Do.	Ē	ÅÅ	X 491 Under	construction Do.
No.		:		::-	:	:	.:	:		: :	C	7	: :	::			:		:	:			:	`: 		::		: :	;	:	:	<i>,</i> :,	:	`	:	;	;	:	:	::	;::	:
2 A 7	5367	5368	5369	5370	5371	5372	5373	5374	5375	5376		6377	5375	5379			5380		5381	6382	5383	5384	5385	6386	TOP	5388 5388		5390	5391	6392	-	5393	102	5395	5396	5397	0398	6399	5400	5401	5402 5403	5404

## PART I. (GENERAL) - CEYLON GOVERNMENT GAZETTE - MARCH 29, 1946

				Part	1. ((	JENERAL)		EYLO		GOVERI		NT GA			ROH	29,	1946		
Remarks.	1	!	. Replacement Z 2962		1		۱ :	Replacement CE 604	Requistioned in place of IC 238		1	In place of Z 1931		quisttoned	1	۱ :	::	11	1
	·		•		·					• • •		•							
Purpose for which Lorry will be used.	Hire	-	Private	 Private use	Private	For hire Prıvate	Private —	do For hire	For hire	Government use do	Government use	Government use Hire Private and hire	P. W. D. work Private Private and hire Hire and private	1	Private and hire	Hıre	Private and hire	Hırə Government use	Hıre
Proposed Area of Operation.	Ratnapura District and Kahawatta to Colombo via high level road and Kahawatta to Matara	Western, Southern, North-Western, Sabaragamuwa and Central Provinces	N-W. P. and route to Colombo and Kolonnawa	Western, Sabaragamuwa and Central-Provincea	District Colombo-Gampaha, Colombo-Dekatana	Colombo Distruct Colombo Distruct, Kandy Distruct, Puttalam, Dambulla, Monaragala, Hanguranketa, Kalawana, Rakwana, Balangoda, Talaumanar Mullaithyru, Point Pedro, Pallai, Hambantota, Potturul, Kalpituya,			Contral Province, routes Kandy to Colombo viá Kegalla and Kegalla to Polgahawela	All Island	All Island	All Island . Negombo-Puttalam and Anuradhapura Jaffaa, Pour Pedro, Mullantitivu, Mannar viá Vavuniya, Trincomaleo via Horowapotana and Colombo	Colombo South P. W. D. Distruct W. P., NW. P., C. P., NC. P., N. P., and Trucomaleo District Sandalankawa-Kurunegala, Sandalankawa-Puttalam, Sandalankawa- Colombo visa Nagombo and NW. P. Kurunesala and Chilaw Distructs and route Battuluova to Colombo	Kalutara-Colombo, Kalutara-Neboda, Kalutara-Horana, Kalutara-	dureliya, Kalutara-Kalaweliawa awella and high level road and Kalutara	and Retrapture Districts Kurunegala, Kandy and Matale Districts, and route to Colombo <i>vid</i> Alawwa	Hambantota to Matara N.C. P., Kandy District and Colombo, route Colombo-Kandy viá Kegalla	W. P. South of Kelani river and Ratnapura District only All Island	Western Province
Carrying Capacity. Name and Address of Applicant.	D. Cornelis Dissanayake, Atakalampanna, Kahawatta	20 . D. C. Karunaratne, City Stores, Wadduwa	60 T. G. Charles Appuhamy, Sanmuganatha Building, Negombo	Singho, Imbulgoda, Gampaha ad Perera, 265, Nagoda, Kandana a, Raddoluwa, Seeduwa	40 E. D. Charles Appuharny, Namaluwa, Dekatana, Gampaha	27 W. Albi Perera, Hokandara, Pannipitiya 60 Sam Deerasooriya, 125, Skinner's road North	. 60–70 . C. W. J. Abeyasundere, the Manor, Bagatelle road, Colpetty	iis, 23, Dam street, Colombo erakoon Banda, 193, Prince of Wales avenue,		574 Director of Irngation, Colombo	30 The Controller of Animal Foods, The Priory, Union place, Colombo	554 Director of Irrigation, Colombo	<ul> <li>50 S. M. Sebastian, P. W. D., Padukka</li> <li>8 Hunter &amp; Co., 130, Front street, Colombo</li> <li> 60 Tudor Subasinghe, Sandalankawa</li> </ul>	50 A. F. R. de DIVS, MALLYAYS SSGREV, CULANLA	40 D. F. Amarasekera, Puselahena estate, Millawa, Horana	60 D. S. M. Nuhuman, 10, Esplanade street, Kurunegala	60-65 A. Wickramasuriya, Mahawela in Nakulgarnuwa Division 70 H. P. Perera, Proprietor, H. Charles & Son, 133, Ferguson road. Grandpass		Under 60 D. C. Weerasinghe, Honnantara, Kesbewa
Distinctive C	. Under construction	Do.	, Do.	ååå 	До.	W 1295 Under construction	Do.	åå ::	. Do.	CE 5388 CE 5431 Under	CE 4475	CE 4280 CE 5042 Under construction		ULE 0400	construction Do.	. Do.	ů ů ů	. X 3894	Under

.

 $\mathbf{544}$ 

LOCAL GOVERNMENT	NOTICES.			
WATTEGAMA URBAN	COUNCIL.			
First Supplementary Bud	get for 1946.			
EXPENDITURE.		Rs.	c.	
AGeneral expenditure :				
(2) Establishment expenses—			۰	
(e) Legal expenses		62	80	-
(3) Refunds	••	<b>3</b> 0	0	
B.—Thoroughfares :—				
(12) New works	•	700	0	
J.—Electricity department :—				
(4) Management and general expen	ses			
(d) Sundries		214	3	
		1,006	83	
Settled and adopted by the Cour		etings	on	

November 24, 1945, and January 26, 1946.

M. CHELLIAH. Urban Council, Wattegama, February 6, 1946. for Chairman.

Sanctioned by the Executive Committee of Local Administration at its meeting on March 12, 1946.

J. V. DHARMARAJAH, for Commissioner of Local Government. Colombo, March 25, 1946.

#### Election of a Member of the Kuliyapitiya Urban Council, March, 1946.

IT is hereby notified under section 11 (6) of the Urban Councils Ordinance, No. 61 of 1939, that the following candidate has been elected member of the Kuliyapitiya Urban Council for the years 1946–1947 by a majority of votes.

.. A. M. Kiri Banda Electoral Division No. 7

The Kachcheri,	B. F. PERERA,
Kurunegala, March 19, 1946.	Government Agent.

#### TRADE MARK NOTICES.

NOTICE is hereby given that any person who has grounds of objection to the registration of the following Trade Mark may, within two months from the date of this Gazette, lodge Notice of

within two months from the date of this Gazette, lodge Notice of Opposition on Form T. M. No. 7 bearing an uncancelled or impressed stamp of Rs. 20. The period for lodging Notice of Opposition may be enlarged by the Registrar if he thinks fit and upon such terms as he may direct.
(1) Trade Mark No. 8,976. (2) Date of Receipt: October 6, 1945. (3) Applicant (Proprietor of the Trade Mark): ASSOCIATED CHEMICALS, LIMITED (a British company), 6, Duke street, Richmond, Surrey, England, manufacturers.
(4) Address for service in the Island; C/o Julius and Creasy, Colombo. (6) Class: 42. (6) Goods: Substances used as food or as ingredients in food. (7) Representation of the Trade Mark: -Mark : -

#### ORANJIST

To be associated with trade mark No. 8,977, if and when this last-mentioned mark is registered.

R. B. NAISH,

Registrar-General<sup>25</sup> Office, Registrar of Trade Marks. Horetuduwa, Moratuwa, February 27, 1946.

NOTICE is hereby given that any person who has grounds of objection to the registration of the following Trade Mark may, within two months from the date of thus Gazette, lodge Notice of Opposition on Form T. M. No. 7 bearing an uncancelled or impressed stamp of Rs 20. The period for lodging Notice of Opposition may be enlarged by the Registrar if he thinks fit and upon such terms as he may direct.

(1) Trade Mark No. 8.977. (2) Date of Receipt: October
(1) Trade Mark No. 8.977. (2) Date of Receipt: October
(1) Trade Mark): ASSOCIATED CHEMICALS, LIMITED (a British company),
(5) Duke street, Richmond, Surrey, England, manufacturers,
(4) Address for service in the Island: C/o Julius and Creasy,
Colombo. (5) Class: 3. (6) Goods: Chemical substances
prepared for use in medicine and pharmacy. (7) Representation of the Trade Mark :

#### ORÁNJIST

To be associated with trade park No. 8,976, if and when this last-mentioned mark is registered.

R. B. NAISH,

Registrar-General's Office, Registrar of Trade Marks. Horetuduwa, Moratuwa, February 27, 1946.

NOTICE is hereby given that any person who has grounds of objection to the registration of the following Trade Mark Notice of Opposition on Form T. M. No. 7 bearing an uncancelled or impressed stamp of Rs. 20. The period for lodging Notice of Opposition may be enlarged by the Registrar if he thinks fit and upon such terms as he may direct.

(1) Trade Mark No. 9,021. (2) Date of Receipt : November 8, 1945. (3) Applicant (Proprietor of the Trade Mark) : THOMAS KERFOOT & CO., LIMITED (a British company), Bardsley Vale Mills, Oldham Road, Bardsley, Lancashire, England, manufacturers of fine chemicals. (4) Address for service in the Island : C/o Julius and Creasy, Colombo. (5) Class : 3. (6) Goods : Chemical substances prepared for use in medicine and pharmacy. (7) Representation of the Trade Mark : Mark :

#### CALDECIUM

R. B. NAISH, Registrar of Trade Marks. Registrar-General's Office, Colombo, March 22, 1946.

NOTICE is hereby given that any person who has grounds of objection to the registration of the following Trade Mark may, within two months from the date of thus Gazette lodge Notice of Opposition on Form T. M. No. 7 bearing an uncancelled or impressed stamp of Rs. 20. The period for lodging Notice of Opposition may be enlarged by the Registrar if he thinks fit and upon such terms as he may direct.

(1) Trade Mark No. 9,053. (2) Date of Receipt: December
12, 1945. (3) Applicant (Proprietor of the Trade Mark): BRITISH COD LIVER OILS (HULD & GRIMSBY), LIMITED (a British company), St. Andrew's Dock, Hull, England, manufacturers. (4) Address for service in the Island: C/o Julius and Creasy, Colombo. (5) Class: 2.
(6) Goods: Fish oils and by-products thereof prepared for veterinary purposes. (7) Representation of the Trade Mark:

#### SOLVITAX

To be associated with trade marks Nos. 9,052 and 9,054, if and when these last-mentioned marks are registered.

R. B. NAISH,

Registrar-General's Office, Registrar of Trade Marks. Horetuduwa, Moratuwa, February 25, 1946

NOTICE is hereby given that any person who has grounds of objection to the registration of the following Trade Mark may, within two months from the date of this *Gazette*, lodge Notice of Opposition on Form T. M. No. 7 bearing an un-cancelled or impressed stamp of Rs. 20. The period for lodging Notice of Opposition may be enlarged by the Registrar if he thinks of any upper such terms as he may direct. if he thinks fit and upon such terms as he may direct.

(1) Trade Mark No. 9,057. (2) Date of Receipt : December (1) Trade Mark No. 9,057. (2) Date of Receipt: December
12, 1945. (3) Applicant (Proprietor of the Trade Mark): BRITISH COD LIVER OILS (HULL & GRIMSBY), LIMITED (a Britsh company), St. Andrew's Dock, Hull, England, manufacturers. (4) Address for service in the Island: C/o Julius and Creasy, Colombo. (5) Class: 2.
(6) Goods: Fish oils and by-products thereof prepared for voterinary purposes. (7) Representation of the Trade Mark:

#### SEVENSEAS

To be associated with trade marks Nos. 9,055 and 9,056, if and when these last-mentioned marks are registered.

#### R. B. NAISH

Registrar-General's Office, Registrar of Trade Marks. Horetuduwa, Moratuwa, February 25, 1946.

NOTICE is hereby given that any person who has grounds of objection to the registration of the following Trade Mark may, within two months from the date of this *Gazette*, lodge Notice of Opposition on Form T. M. No. 7 bearing an uncancelled or impressed stamp of Rs. 20. The period for lodging Notice of Opposition may be enlarged by the Registrar if he thinks fit and upon such terms as he may direct.

(1) Trade Mark No. 9,060. (2) Date of Receipt : December 20, 1945. (3) Applicant (Proprietor of the Trade Mark): MICHAEL CREEDON, Richmond Place, Portobello Bridge, Dublin, Eire, plastering contractor. (4) Address for service in the Island, C/o Julius and Creasy, Colombo. (5) Class: 17. (6) Goods: Building blocks. (7) Representation of the Trade Mark :

#### LYTOLLO

- when a hard

Registrar-General's Office. Colombo, March 22, 1946.

R. B. NAISH, Registrar of Trade Marks.

NOTICE is hereby given that any person who has grounds NotificE is hereby given that any person who has grounds of objection to the registration of the following Trade Mark gmay, within two months from the date of this *Gazette*, lodge Notice of Opposition on Form T. M. No. 7 bearing an uncancelled on impressed stamp of Rs. 20. The period for lodging Notice of Opposition may be enlarged by the Registrar if he thinks fit and upon such terms as he may direct.

546

.

(1) Trade Mark No. 9,075. (2) Date of Receipt : January (1) If the mark no. 5,010. (2) Date of Receipt . outrary.
 8, 1946. (3) Applicant (Proprietor of the Trade Mark):
 (AUSTIN CHRISTOPHER DE MEL, Lloyd's Buildings,
 Fort, Colombo, merchant. (4) Class 50 : (5) Goods : Cigarette
 Lighters. (6) Representation of the Trade Mark :

# GEIGNEUR

#### R. B. NAISH,

Registrar-General's Office, Registrar of Trade Marks. Horetuduwa, Moratuwa, February 21, 1946.

NOTICE is hereby given that any person who has grounds NOTICE is hereby given that any person who has grounds of objection to the registration of the following Trade Mark imay, within two months from the date of this *Gazette*, lodge Notice of Opposition on Form T. M. No. 7 bearing an uncancelled of impressed stamp of Rs. 20. The period for lodging Notice of Opposition may be enlarged by the Registrar if he thinks fit and upon such terms as he may direct.

Trade Mark No. 9,081. (2) Date of Recoipt : January (3) Jrade mark No. 9,031. (2) Date of Recorpt: January
(3) Applicant (Proprietor of the Trade Mark): THE SHELL COMPANY OF CEYLON, LIMITED (a British company), St. Helen's Courf, Great St. Helen's, London, E.C. 3, merchants. (4) Address for service in the Island: C/o Julius and Creasy, Colombo. (5) Class: 47.
(6) Goods: Lubricants of every description, oils and greases. (7) Representation of the Trade Mark

ASP

R. B. NAISH, Registrar-General's Office, Registrar of Trade Marks. Moratuwa, March 9, 1946.

NOTICE is hereby given that any person who has grounds of objection to the registration of the following Trade Mark may, within two months from the date of this *Gazétte*, lodge Notice of Opposition on Form T. M. No. 7 bearing an uncancelled or impressed stamp of Rs. 20. The period for lodging Notice of Opposition may be enlarged by the Registrar is that high fit and arow such tames as he must direct and arow. if he thinks fit and upon such terms as he may direct.

a binks in and upon such counts as no may direct.
a)Trade Mark No. 9,082. (2) Date of Receipt: January 9, 1246. (3) Applicant (Proprietor of the Trade Mark): THE SHELL COMPANY OF CEYLON; LIMITED (a British company), St. Helen's Court, Great St. Helen's, London, E.C. 3, merchants. (4) Address for service in the Island: c/o Julius and Creasy, Colombó. (5) Class: 47.
(6) Goods: Lubricants of every description, oils and greases.
(7) Remeantation of the Trade Mark. (7) Representation of the Trade Mark : 14

AXINUS

Registrar-General's Office, R. B. NAISH Registrar of Trade Marks. Colombo, March 15, 1946.

NOTICE is hereby given that any person who has grounds of objection to the registration of the following Trade Mark may, within two months from the date of this Gazette, lodge Notice of Opposition on Form T. M. No. 7 bearing an uncancelled or impressed stamp of Rs. 20. The period for lodging Notice of Opposition may be enlarged by the Registrar if he thinks fit and upon such terms as he may direct.

(1) Irade Mark No. 9,087. (2) Date of Receipt : January 9, 1946. (3) Applicant (Proprietor of the Trade Mark): THE SHELL COMPANY OF CEYLON LIMITED (a Britsh company), St. Helen's Court, Great St. Helen's, London, E.C. 3, merchants. (4) Address for service in the Island: C/o Julius, and Creasy, Colombo. (5) Class: 47. (6) Goods: Lubricants of every description, oils and greases. (7) Re-presentation of the Trade Mark: (1) Trade Mark No. 9,087. (2) Date of Receipt : January

#### CAPSA

Registrar-General's Office, Colombo, March 22, 1946.

R. B. NAISH, Registrar of Trade Marks. NOTICE is hereby given that any person who has grounds of objection to the registration of the following Trade Mark may, within two months from the date of thus *Gazette*, lodgo Notice of Opposition on Form T. M. No. 7 bearing an uncancelled or impressed stamp of Rs. 20. The period for lodging Notice of Opposition may be onlarged by the Registrar if he thinks fit and upon such terms as he may direct.

(I) Trade Mark No. 9,090. (2) Date of Receipt : January 9 . (1) Trade Mark No. 9,090. (2) Date of Receipt : January 9, 1946. (3) Applicant (Proprietor of the Trade Mark): THE SHELL COMPANY OF CEYLON, LIMITIED (a British company), St. Helen's Court, Great St. Helen's, London, E.C. 3, merchants. (4) Address for service in the Island : C/o Julius and Creasy, Colombo. (5) Class: 47. (6) Goods : Lubricants of every description, oils and greases. (7) Re-presentation of the Trade Mark :

#### ÇARNEA

Registrar-General's Office, Colombo, March 22, 1946. Registrar of Trade Marks.

NOTICE is hereby given that any person who has grounds of objection to the registration of the following Trade Mark may, willin two months from the data of the following Trade Mark may, willin two months from the data of this Gozeite, lodge Notice of Opposition on Form T. M. No. 7 bearing an uncancelled or impressed stamp of Rs. 20. The period for loding Notice of Opposition may be enlarged by the Registrar if he thinks fit and uncon such terms as he refer durat and upon such terms as he may direct.

(1) Trade-Mark No. 9,0914 (2) Date of Receipt : January 9, 1946.
(3) Applicant (Proprietor of the Trade Mark): THE SHELL COMPANY OF CEYLON, LIMITED (a British company), St. Helen's Court, Great St. Helen's, London, E.C. 3, merchants. (4), Address for service in Island : C/o Julius and Creasy, Colombo. (5) Class: 47. (6) Goods : Lubricants of every description, oils and greases. (7) Representation of the Trade Mark :

CASSIS

Registrar-General's Office. Colombo, March 22, 1946.

R. B. NAISH, Registrar of Trade Marks.

R. B. NAISH,

NOTICE is hereby given that any person who has grounds of objection to the registration of the following Trade Mark may, within two months from the date of this *Gazette*, lodge Notice of Opposition on Form T. M. No. 7 bearing an uncancelled or impressed stamp of Rs. 20. The geniod for lodging Notice of Opposition may be enlarged by the Registrar if he thinks fit and uncan such terms as he may direct and upon such terms as he may direct.

and upon such terms as he may direct.
(1) Trade Mark No. 9,092. (2) Date of Receipt : January 9, 1946. (3) Applicant (Proprietor) of the Trade Mark): THE SHELL COMPANY OF CEYLON, LIMITED (a British company), St. Helen's Court, Creat St. Helen's, London, E.C. 3, merchants. (4) Address for service in the Island: C/o Julius and Creasy, Colombo. (5) Class: 47. (6) Goods: Lubricants of every description, oils and greases. (7) Representation of the Trade Mark.

#### CHAMA

Registrar-General's Office, Colombo, March 22, 1946.

R. B. NAISH, Registrar of Trade Marks.

<sup>1</sup>NOTICE is hereby given that any person who has grounds of <u>objection</u> to the registration of the following Trade Mark may, within two months from the date of this *Gazette*, lodge Notice of Opposition on Form T. M. No. 7 bearing an uncancelled or impressed stamp of Rs. 20. The period for lodging Notice of Opposition may be enlarged by the Registrar if he thinks fit and upon such terms as he may direct.

(1) Trade Mark No. 9,093. (2) Date of Receipt : January 9, 1946. (3) Applicant (Propriotor of the Trade Mark): THE SHELL COMPANY OF CEYLON, LIMITED (a British company), St. Helen's Court, Great St. Helen's, London, E.C. 3, merchants. (4) Address for solvice in the Island: C/o Julius and Creasy, Colombo. (5) [Class: 47. (6) Goods: Lubricants of every description, oils and greases. (7) Re-presentation of the Trade Mark:

#### CLAVUS

Registrar-General's Office, Čolombo, March 22, 1946.

R. B. NAISH, Registrar of Trade Marks. NOTICE is hereby given that any person who has grounds of objection to the registration of the following Trade Mark may, within twomonths from the date of this *Gazette*, lodge Notice of Opposition on Form T. M. No. 7 bearing an uncancelled or impressed stamp of Rs. 20. The period for lodging Notice of Opposition may be enlarged by the Registrar if he thinks fit and upon such terms as he may direct.

and upon such terms as he may direct.
(1) Trade Mark No. 9,094. (2) Date of Receipt : January 9, 1946. (3) Applicant (Propriotor of the Trade Mark) : THE SHELL COMPANY OF CEVLON, LIMITED (a British company), St. Helen's Court; Great St. Helen's, London, E.C. 3, merchants. (4) Address for service in the Island : C/o Julius and Creasy, Colombo. (5) Class: 47. (6) Goods: Lubricants of every description, oils and greases. (7) Representation of the Trade Mark :

## CORBULA

Registrar-General's Office, R. B. NAISH, Colombo, March 22, 1946. Registrar of Trade Marks.

NOTICE is hereby given that any person who has grounds of objection to the registration of the following Trade Mark may, within two months from the date of this *Gazette*, lodge Notice of Opposition on Form T. M. No. 7 bearing an uncancelled or impressed stamp of Rs. 20. The period for lodging Notice of Opposition may be enlarged by the Registrar if he thinks fit and upon such terms as he may direct.

(1) Trade Mark No. 9,095. (2) Date of Receipt : January 9, 1946. (3) Applicant (Proprietor of the Trade Mark): THE SHELL COMPANY OF CEYLON, LIMITED (a British company), St. Helen's Court, Great St. Helen's, London, E.C. 3, merchants. (4) Address for service in the Island : C/o Julius and Creasy, Colombo. (5) Class: 47. (6) Goods: Lubricants of every description, oils and greases. (7) Representation of the Trade Mark : in the second

#### CYMBA

#### Registrar-General's Office, R. B. NAISH, Colombo, March 22, 1946: Registrar of Trade Marks.

NOTICE is hereby given that any person who has grounds NOTICE is hereby given that any person who has grounds of objection to the registration of the following Trade Mark may, within two months from the date of this *Gazette*, lodge Notice of Opposition on Form T. M. No. 7 bearing an uncancelled or impressed stamp of Rs. 20. The period for lodging Notice of Opposition may be enlarged by the Registrar if he thinks fit and upon such terms as he may direct.

(1) Trade Mark No. 9,096. (2) Date of Receipt: January 9, 1946. (3) Applicant (Proprietor of the Trade Mark): THE SHELL COMPANY OF CEYLON, LIMITED (a British company), St. Helon's Court, Great St. Helen's, London, E.C. 3, merchants. (4) Address for service in the Island: c/o Julius and Creasy, Colombo. (5) Class: 47. (6) Goods: Lubricants of every description, oils and greases. (7) Representation of the Trade Mark:

# CYPRINA

Registrar-General's Office Colombo, March 22, 1946.

R. B. NAISH, Registrar of Trade Marks.

NOTICE is hereby given that any person who has grounds of objection to the registration of the following Trade Mark may, within two months from the date of this *Gazette*, lodge Notice of Opposition on Form, Y. M. No. 7 bearing an uncancelled or mipressed stamp of Rs. 20. The period for lodging Notice of Opposition may be enlarged by the Registrar if he thinks fit and upon such terms as he may direct.

(1) Trade Mark No. 9,099. (2) Date of Receipt : January (1) Trade Mark No. 9,099. (2) Date of Receipt: January 9, 1946. (3) Applicant (Proprietor of the Trade Mark): THE SHELL COMPANY OF CEYLON, LIMITED (a British company), St. Helen's Court, Great St. Helen's, London, E.C. 3, merchants. (4) Address for service in the Island: c/o Julius and Creasy, Colombo. (5) Class: 47. (6) Goods: Lubricants of every description, oils and greases. (7) Representation of the Trade Mark:

Registrar-General's Office, R. B. NAISH, Colombo, March 15, 1946. Registrar of Trade Marks.

NOTICE is hereby given that any person who has grounds of objection to the registration of the following Trade Mark may, within two months from the date of this *Gazette*, lodge Notice of Opposition from  $T_{i_1}^*M$ . No. 7 bearing an uncancelled or impressed staring of Bs. 20. The period for lodging Notice of Opposition may be enlarged by the Registrar if he thinks fit and upon such terms as he may direct.

(1) Trade Mark No. 9,100. (2) Date of Receipt : January (1) Trade Mark No. 9,100. (2) Date of Receipt : January
 9, 1946. (3) Applicant (Proprietor of the Trade Mark): THE SHELL COMPANY OF CEYLON, LIMITED (a British company), St. Helen's Court, Great St. Helen's, London, E.C. 3, merchants. (4) Address for service in the Island: C/o Julius and Creasy, Colombo. (5) Class: 47.
 (6) Goods: Lubricants of every description, oils and greases.
 (7) Representation of the Trade Mark :

#### DROMUS

R. B. NAISH, Registrar of Trade Marks. Registrar-General's Office, Colombo, March 15, 1946

NOTICE is hereby given that any person who has grounds of objection to the registration of the following Trade Mark

of objection to the registration of the following Trade Mark may, within two months from the date of the Gazette, lodge Notice of Opposition on Form T. M. No. 7 bearing an uncancelled or impressed stamp of Rs. 20. The period for lodging Notice of Opposition may be enlarged by the Registrar if he that sfit and upon such terms as he may direct. (1) Trade Mark No. 9,101. (2) Date of Roceipt : January 9, 1946. (3) Appleant (Proprietor of the Trade Mark): THE SHELL COMPANY OF CEYLON, LIMITED (8 British company), St. Helen's Court, Great St. Helen's, London, E.C. 3, merchants. (4) Address for service in the Island: C/o Julius and Creasy, Colombo. (5) Class : 47. (6) Goods : Lubricants of every description, oils and greases. (7) Representation of the Trade Mark :

#### ENIDA

Registrar-General's Office, Colombo, March 15, 1946.

R. B. NAISH, Registrar of Trade Marks.

NOTICE is hereby given that any person who has grounds of objection to the registration of the following Trade Mark may, within two months from the date of this Gazette, lodge Notice of Opposition on Form T. M. No. 7 bearing an uncancelled or impressed stamp of Rs. 20. The period for lodging Notice of Opposition may be enlarged by the Registrar if he thinks fit and upon such terms as he may direct. (1) Trade Mark No. 9,102. (2) Date of Receipt : January 9, 1946. (3) Applicant (Proprietor of the Trade Mark): THE SHELL COMPANY OF CEYLON, LIMITED (a British company), St. Helen's, Court, Great St. Helen's, London, E.C. 3, merchants. (4) Address for service in the Island : C/o Julius and Creasy, Colombo. (5) Class : 47. (6) Goods : Lubricants of every description, oils and greases. (7) Representation of the Trade Mark :

#### The second ENSIS

Registrar-General's Office, R. B. NAISH, Colombo, March 15, 1946. Registrar of Trade Marks.

NOTICE is hereby given that any person who has grounds of objection to the registration of the following Trade Mark may, within two months from the date of this *Gazette*, lodge Notice of Opposition on Form T. M. No. 7 bearing an ungencelled of impressed stamp of Rs. 20. The period for lodging Notice of Opposition may be enlarged by the Registrar if he thinks fitsand upon such terms as he may direct.

(1) Trade Mark No. 9,147. (2) Date of Receipt : January 9, (1) Irade Mark No. 9,147. (2) Date of Receipt : January 9, 1946. (3) Applicant (Proprietor of the Trade Mark): MAY & BAKER, LIMITED (a British company), Dagenham, Essex, England, manufacturing chemists. (4) Address for service in the Island: C/o Julius and Creasy, Colombo. (5) Class: 3. (6) Goods: Chemical substances prepared for use in medicine and pharmacy. (7) Representation of the Trade Mark:

## QUINACRINE

Registrar General's Office, R. B. NAISH, Colombo, March 22, 1946. Registrar of Trade Marks.

\_\_\_\_

NOTICE is hereby given that any person who has grounds of objection to the registration of the following Trade Mark max, within two months from the date of this Gazette, lodge Notice of Opposition on Form T. M. No. 7 bearing an uncancelled or impressed stamp of Rs. 20. The period for lodging Notice of Opposition may be endarged by the Registrar if he thinks fit and upon such terms at he may direct.

(1) Trade Mark No. 9.151. (2) Date of Receipt : January 9, 1946. - (3) Applicant (Proprietor of the Trade Mark) : GUY R. FOUNTAIN LIMITED (a British company), Tannoy Works,

Canterbury Grove, West Norwood, London S.E. 27, England, manufacturers. (4) Address for service in the Island: C/o Julius and Creasy, Colombo. (5) Class: 8. (6) Goods: All goods included in Class 8. (7) Representation of the Trade Mark:

TANNOY

Registrar-Genoral's Offico, Colombo, March 22, 1946. Registrar of Trade Marks.

NOTICE is hereby given that any person who has grounds of objection to the registration of the following Trade Mark may, within two months from the date of this Gazette, lodge Notice of Opposition 'on, Form T. M. No. 7 bearing an untangelled, or impressed stamp of Rs. 20. The period for lodging Notice of Opposition may be enlarged by the Registrar if he bunks fit and upon such terms as he may direct. (L) Trade Mark No. 9,181. (2) Date of Receipt : January 21, 1946. (3) Applicant (Propriotor of the Trade Mark): RICHARD HUDNUT (a corporation organized and existing under the laws of the State of New York, United States of America), 113, West 18th Street, City and State of New York, United States of America, manufacturers. (4) Address for

(1) Trade Mark No. 9,181. (2) Date of Receipt : January 21, 1946. (3) Applicant (Propriotor of the Trade Mark): RICHARD HUDNUT (a corporation organized and existing under the laws of the State of New York, United States of America), 113, West 18th Street, City and State of New York, United States of America, manufacturers. (4) Address for service in the Island : C<sup>1</sup>o Julius and Creasy, Colombo. (5) Class : 48. (6) Goods : Perfumory, toilet water, toilet creams, eau do cologne, toilet lotions, face powder, talcum powder, dusting powder, body powder, dentifrico, sachet, almond meal, rouge, lipstick, cold cream, cleansing cream, vanishing cream, foundation lotion, cream rouge, makeup, baso, astringent, freshener, suntan lotion, leg makeup, brilliantine, bath soap, toilet soap, nail preparations, dedorants, cye makeup, and a general lino of cosmetics, all being toilet goods included in Class 48. (7) Representation of the Trade Mark :

#### THREE' FLOWERS.

Registrar-Goneral's Office, Colombo, March 23, 1946. R. B. NAISH, Registrar of Trade Marks.

NOTICE is hereby given that any person who has grounds of objection to the registration of the fellowing Trade Mark may, within two months from the dato of this *Gazette*, lodge Notice of Opposition on Form T. M. No. 7 bearing an uncancelled, or impressed stamp of Rs. 20. The period for lodging Notice of Opposition may be enlarged by the Registrar if her thinks fit and upon such terms as he may direct.

(1) Trade Mark No. 9,182. (2) Date of Receipt: January 21, 1946. (3) Applicant (Proprictor of the Trade Mark): RICHARD HUDNUT (a corporation organized and existing under the laws of the State of Now York, United States of America), 113, West 18th Street, City and State of New York, United States of America, manufacturers. (4) Address for service in the Island: C/o Julius and Creasy, Colombo. (5) Class: 48. (6) Goods: Perfumes, toilet water, cau de cologne, rouge, lipstick, face powder, tale sachet, tale powder, bath powder, dusting powder, foundation and powder bases, skin cleansing preparations of liquid ercam and powder type, such as cleansing cream, lubricating creams, tissue soft+ning creams, foundation oreams, skin cream, hand cream, eye ercam, rose cream mask, astringents, skin frshcher, foundation lotion, beauty lotion, skin firming lotion, special preparations for blackheads, masks and skin turting preparations such as cream rouge, makeup preparations, such as eye pencil, lash beauty, eye makeup preparations, such as eye pencil, lash beauty, eye shadow, deodorants of liquid and cream type, dentifices, smelling salts, bath salts, bath soap, toilet soap, brilliantine, nail treating preparations necessary for specific skin treatments and containers of rouge, powder, and lipsticks, all being articles of perfumery and toilet goods meluded in Class 48. (7) Representation of the Trade Mark:

#### LEDEBUT

Registrar-General's Office, Colombo, March 21, 1946. R. B. NAISH, Registrar of Trade Marks.

NOTICE is hereby given that any person who has grounds of objection to the registration of the following Trade Mark may, within two months from the date of this *Gazette*, lodge Notice of Opposition on Form T. M. No. 7 bearing an uncancelled or impressed stamp of Rs. 20. The period for lodging Notice of Opposition may be enlarged by the Registrar if he thinks fit and upon such terms as he may direct:

(1) Trade Mark No. 9,183. (2) Date of Receipt: January 21, 1946. (3) Applicant (Proprietor of the Trade Mark): RICHARD HUDNUT (a corporation organized and existing under the laws of the State of New York, United States of America), 113, West 18th Street, City and State of New York, United States of America, manufacturers. (4) Address for service in the Island: C/o Julius and Creasy, Colombo. (5 Class: 48. (6) Goods: Porfumery, toilet water, toilet creams, eau de cologno, toilet lotions, face powder, talcum powder, dusting powder, body powdor, dontifrice, sachet, almond meal, rouge, lipstick, cold cream, cleansing cream, vanishing cream, foundation lotion, cream rougo, makeup base, astringent, freshener, suntan lotion, leg makeup, brilliantine, bath soap, toilet soap, nail proparations, deodorants, eye makeup, and a general line of cosmetics, all being articles of perfumery and toilet goods included in Class 48. (7) Representation of the Trade Mark:

#### GEMEY

R. B. NAISH, Registrar-General's Office, Horetuduwa, Moratuwa, March 8, 1946.

NOTICE is hereby given that any person who has grounds of objection to the registration of the following Trade Mark may, within two months from the date of this *Gazette*, lodge Notice of Opposition on Form T. M. No. 7 bearing an uncancelled or impressed stamp of Rs. 20. The period for lodging Nonceoff Opposition may be enlarged by the Registrar if he thinks fit and upon such terms as he may direct.

(1) Trade Mark No. 9.242.<sup>4</sup> (2) Date of Receipt : February 19, 1946. (3) Applicant (Proprietor of the Trade Mark): THE CHLORIDE ELECTRICAL STORAGE COMPANY, LIMITED (a British company), Exide Works, Clifton Junction, near Manchester, Lanchashure, England, manufacturers. (4) Address for service in the Island : c/o Julius and Creasy, Colombo. <sup>4</sup> (5) Class : 8. (6) Goods : Electric accumulators and parts thereof. (7) Representation of the Trade Mark :



Registrar-Goneral's Office, Colombo, March 22, 1946.

> NOTIFICATIONS UNDER "THE PATENTS ORDINANCE, 1906."

THE following Specification has been accepted :---

No. 3,239 of August 16, 1943.

Richard Alexander Solomons.

"Lubricating oil for motor and like engines".

Abstract.—The inventor states that the following composition is suitable for the purpose mentioned.

To 75 parts of oil extracted from the kernels of dry rubber seed 20 parts of coconut oil and 5 parts of castor oil are added and mixed thoroughly. The mixture is strained and then bottled for use.

There is one claim. Rajagiri, March 21, 1946. Registrar of Patents.

\_\_\_\_\_

R. B. NAISH

Registrar of Trade Marks.

## NOTICES CALLING FOR TENDERS.

(Continued from page 522.)

THE Tender Board, P. W. D. Head Office, Colombo, will receive fresh tenders up to 11 A.M., on Wednesday, April 17, 1946, for the construction of Maternity Ward, Medagama hospital.

2. Tenders should be made on forms obtainable on application from the Executive Engineer, P. W. D., Badulla, from whom all particulars on the subject can be obtained.

3. Tender forms will be issued up to 4.30 P.M., on Friday, April 12, 1946, only to those whose names appear in the P. W. D. Register of Contractors registered for Building Works.

R. G. LEEMBRUGGEN,March 26, 1946.for Director of Public Works.

THE Chairman, Tender Board, General Treasury, P. O. Box 500, Colombo, will receive tenders up to 12 noon on Tuesday, April 23, 1946, for the collection and delivery of all goods between Matara Railway Station and the Government Rice Mill, Ambalantota, until September 30, 1946. Tenders should be made on forms obtainable on application from the Commissioner for Development of Agricultural Marketing, Ceylon Products, Chatham street, Colombo, from whom all particulars on the subject can be obtained.

Colombo, March 25, 1946.

R. H. BASSETT, Commissioner for Development of Agricultural Marketing.

#### Transport of Salt from the Hambantota Lewayas to Haputale Railway Station.

TENDERS are invited for the transport of salt from the Hambantota Lewayas and delivering into Railway wagons at Haputale Railway Station at the rate of 480 cwts. (320 bags) per day.

- Closing date : 12 noon on Tuesday, April 16, 1946. 2.
- 3.
- 4.
- Tender Deposit : Rs. 200. Security Deposit : Rs. 1,000. Period of Service : May 1 to September 30, 1946. 5.
- Tender Notices and Forms could be obtained from-6.
  - (a) G. A., Uva, Badulla.

  - (a) G. A., Ova, Baduna.
    (b) A. G. A., Hambantota.
    (c) A. G. A., Matara.
    (d) A. G. A. (E), Haputale.
    (e) A. G. A. (E), Tangalla.
    (f) Salt Superintendent, Hambantota.
    (g) Salt Commissioner, 37, Lauries road, Bambala-nitiva
    - pitiya.

E. B. TISSEVERASINGHE,

Acting Salt Commissioner.

Salt Department, P. O. Box 539, Colombo, March 27, 1946.

#### Transport of Salt from the Hambantota Lewayas to Matara Railway Station and Salt Store.

TENDERS are invited for the transport of salt from the Hambantota Lewayas and delivering into Railway Wagons at Matara Railway Station or into the Salt Store at the rate 1,200 cwts. (800 bags) per day.

Closing date : 12 noon on Tuesday, April 16, 1946. 2.

- 3. Tender Deposit : Rs. 200.
- 4.
- Security Deposit : Rs. 1,000. Period of Service : May 1 to September 30, 1946. 5.
- Tender Notices and Forms could be obtained from-
  - (a) A. G. A., Hambantota.

  - (b) A. G. A., Matara.
    (c) A. G. A. (E), Tangalla.

  - (d) Salt Superintendent, Hambantota.
     (e) Salt Commissioner, 37, Lauries road, Bambalapitiya.

E. B. TISSEVERASINGHE,

Acting Salt Commissioner.

Salt Department, P. O. Box 539, Colombo, March 27, 1946.

}

SEALED tenders marked "Tender for the supply of Coco-nuts &c., at the Agricultural Corps Camps" will be received by the Chairman, Tender Board, General Treasury, P. O. Box 500, Colombo, up to 12 noon on Tuesday, April 9, 1946, for the supply of the under-mentioned commodities for the period April 16, 1946 to December 31, 1946, to the Agricultural Corps Camps at—

Puliyankulama,
Kagama,
Bakamuna,
Walpita,
Ridiyagama,
Wirawila,

Anuradhapura Ipologama Naula Kotadeniyawa Ambalantota Tissa.

#### Commodities.

1.	Coconuts	6.	$\mathbf{Rampe}$
2.	Coconut oil	7.	Karapincha
3.	<b>R</b> ipe plantains	8.	Ginger
			- · ·

4. Lime 9. Goraka

Green chillies 10. Vinegar. 5.

Tenders should be on forms obtainable from this office. A deposit of Rs. 100 in respect of each tender should be made at the nearest Kachcheri and the receipt forwarded to this office when a tender form will be issued. The successful tenderer will be required to furnish security in a sum not exceeding Rs. 1,000.

#### A. WEERASINGHE,

171, General's Lake road, Commissioner, Agricultural Corps. Colombo, March 25, 1946.

THE Agricultural Officer, Northern Division, Kilinochchi, will receive tenders up to 12 noon on April 8, 1946, for the supply of bricks for the Cattle Farm, Kilinochchi, and for Lady Ramanathan's Farm, Kilinochchi.

2. Particulars can be obtained from the Agricultural Officer, Northern Division, Kılinochchi.

Agricultural Officer, Northern Division. Kilinochchi, March 12, 1946.